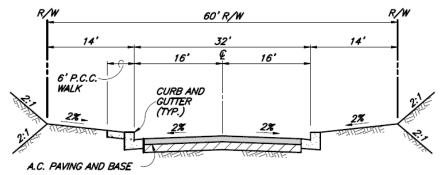




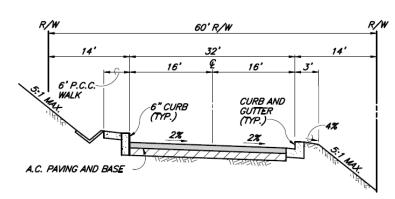
**ROADWAY CROSS-SECTIONS - FIGURE II-2a** 



TYPICAL SECTION ~ CALISTOGA DRIVE

STA. 33+50.00 TO 38+50.00

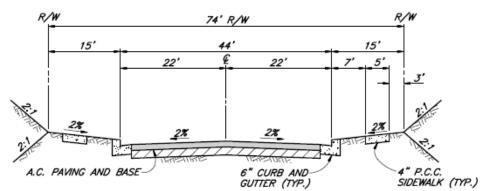
NOT TO SCALE



TYPICAL SECTION ~ CALISTOGA DRIVE

STA. 39+00.00 TO 43+50.00

NOT TO SCALE

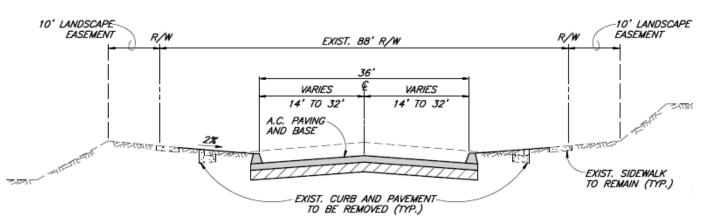


TYPICAL SECTION ~ CALISTOGA DRIVE

STA. 10+00.00 TO 32+50.00

NOT TO SCALE

See Figures IV-65a through IV-65c for Plan Views and Sections

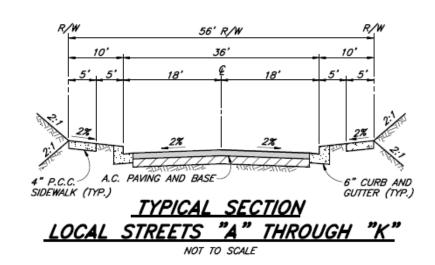


TYPICAL SECTION ~ PROMONTORY PARKWAY

STA. 43+50.00 TO 45+00.00

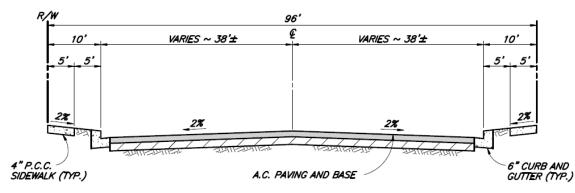
NOT TO SCALE

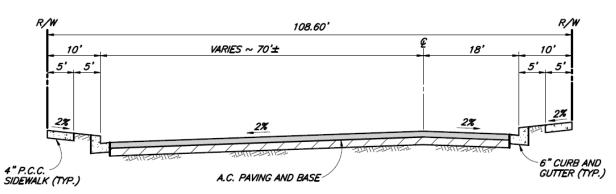
See Figure IV-66 for Plan View and Section



See Figure IV-67 for Plan View and Section







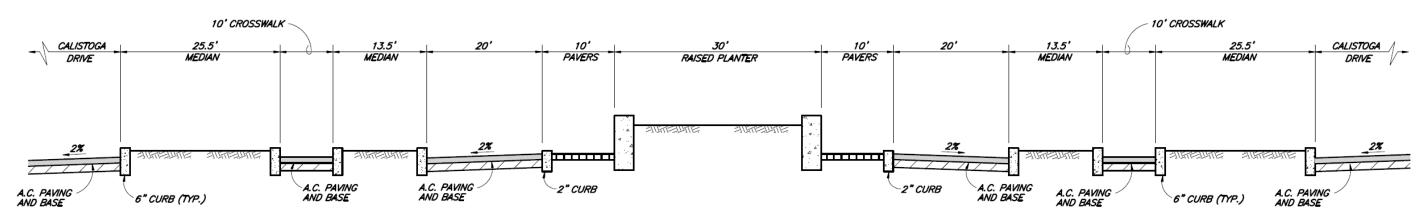
TYPICAL SECTION ~ STREET "I" CUL-DE-SAC

TYPICAL SECTION ~ STREET "A" BULB

NOT TO SCALE

See Figure IV-71 for Plan View and Section

See Figure IV-70 for Plan View and Section



TYPICAL SECTION ~ CALISTOGA DRIVE "ROUND—A—BOUT"

See Figure IV-68 for Plan View and Section

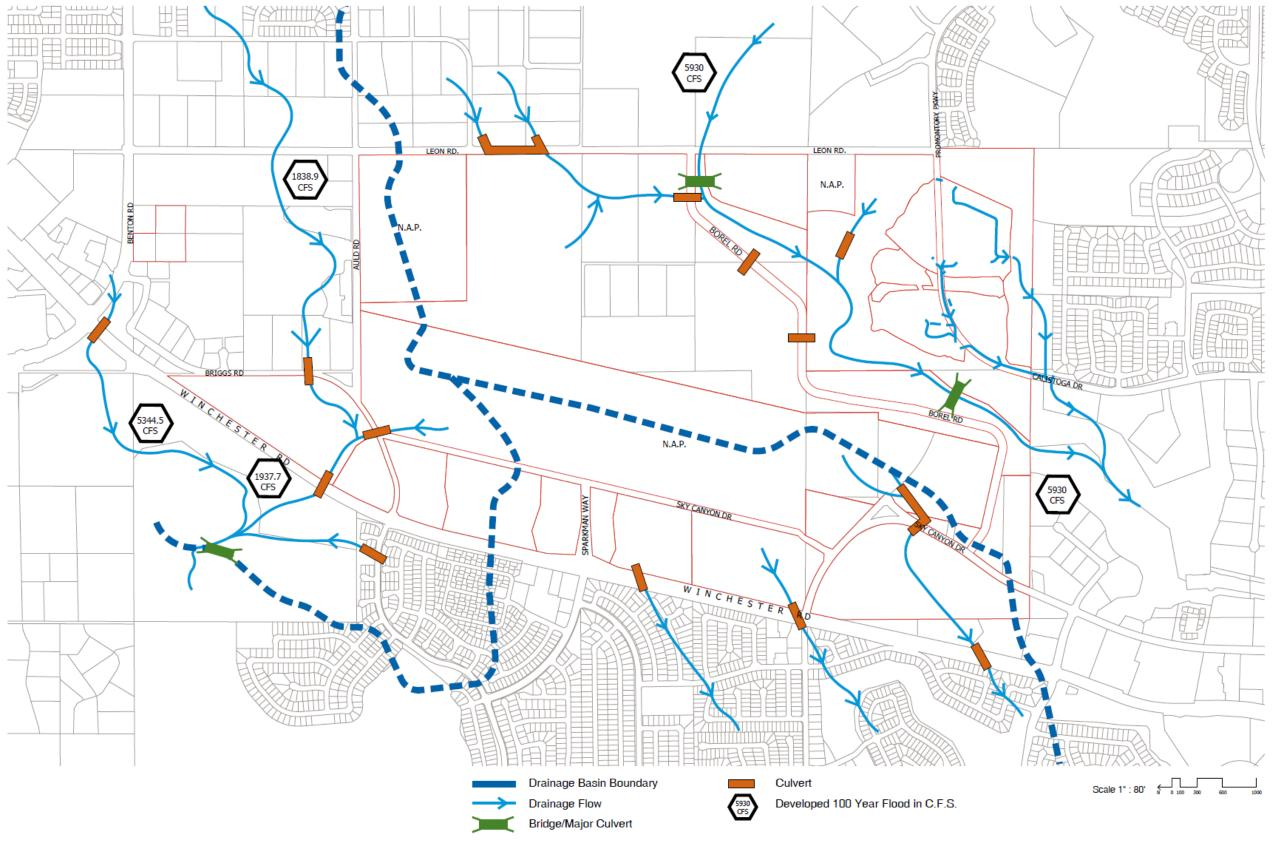






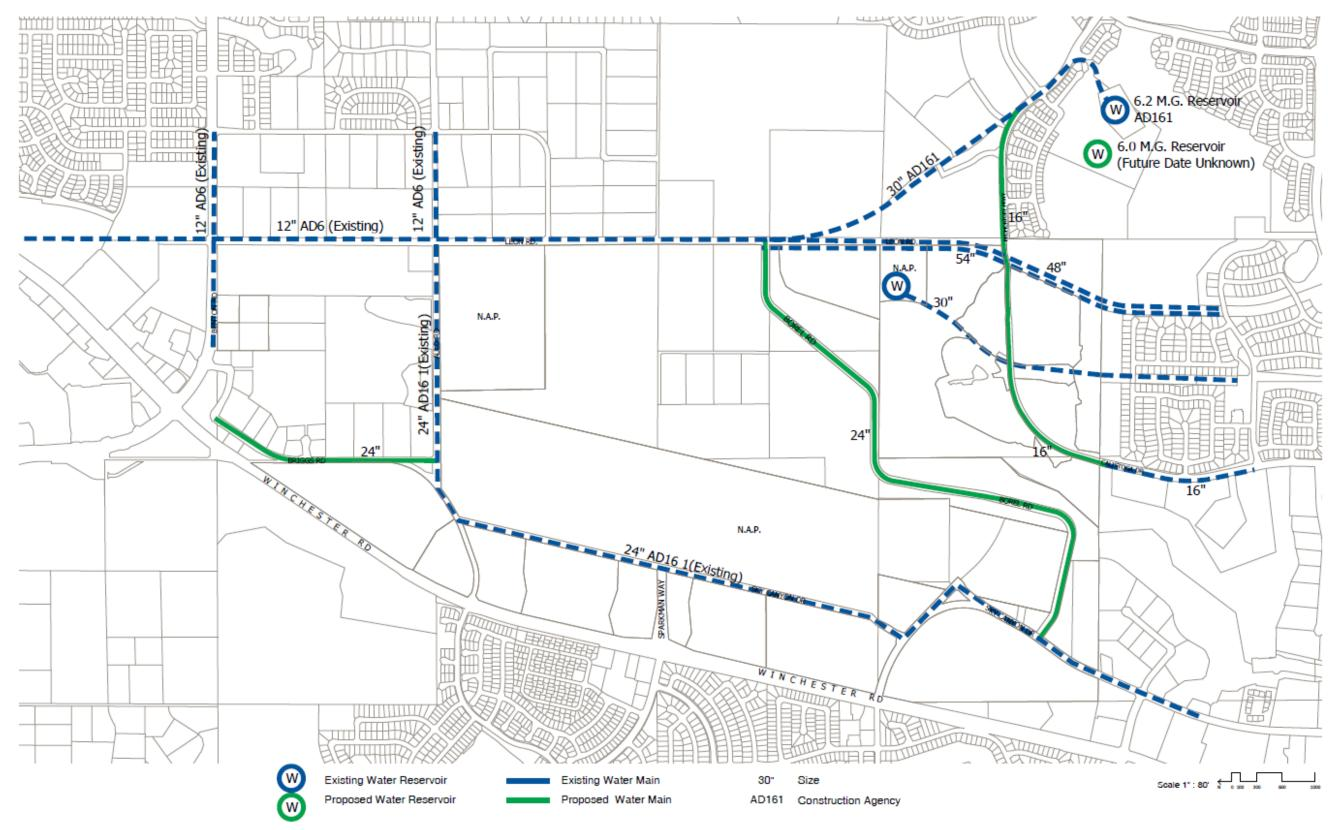




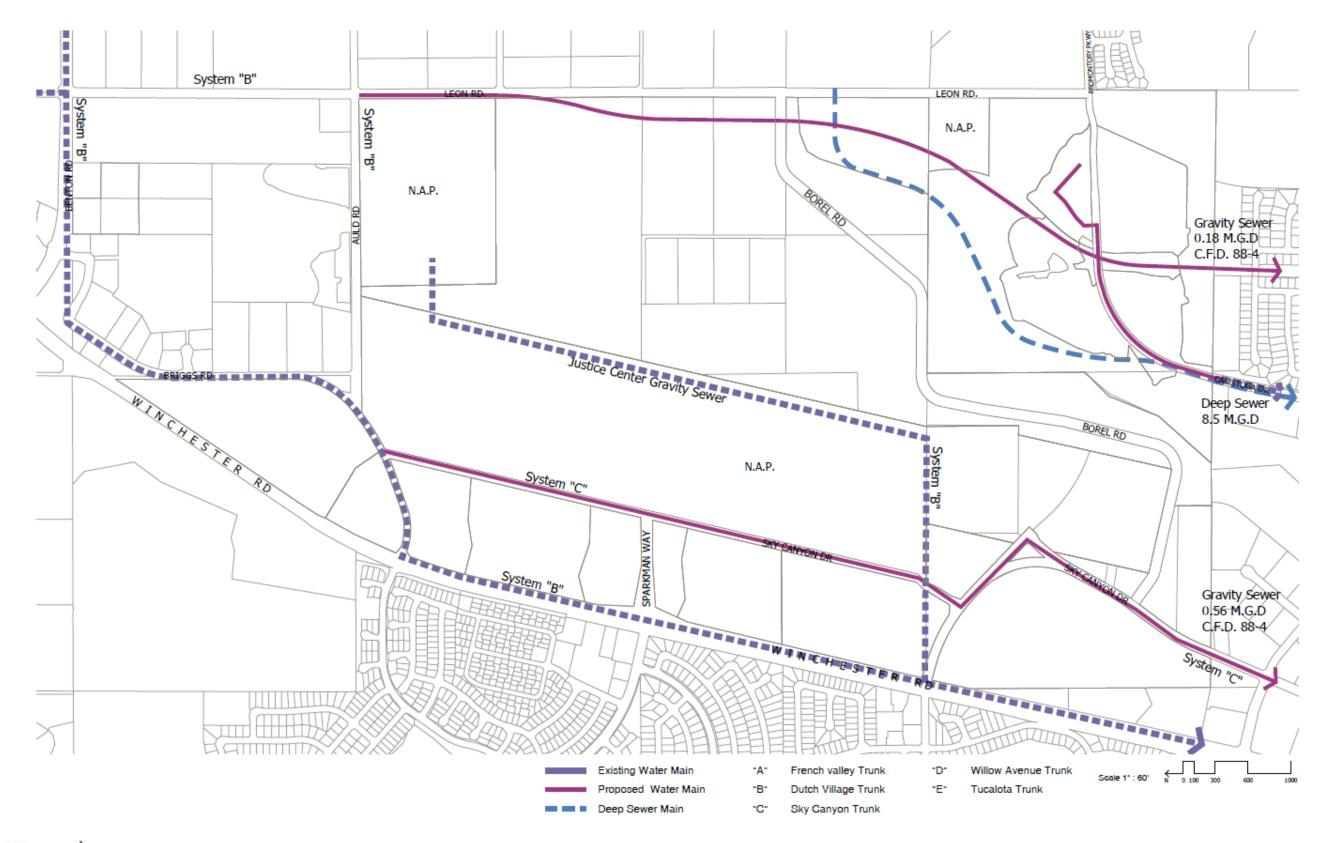




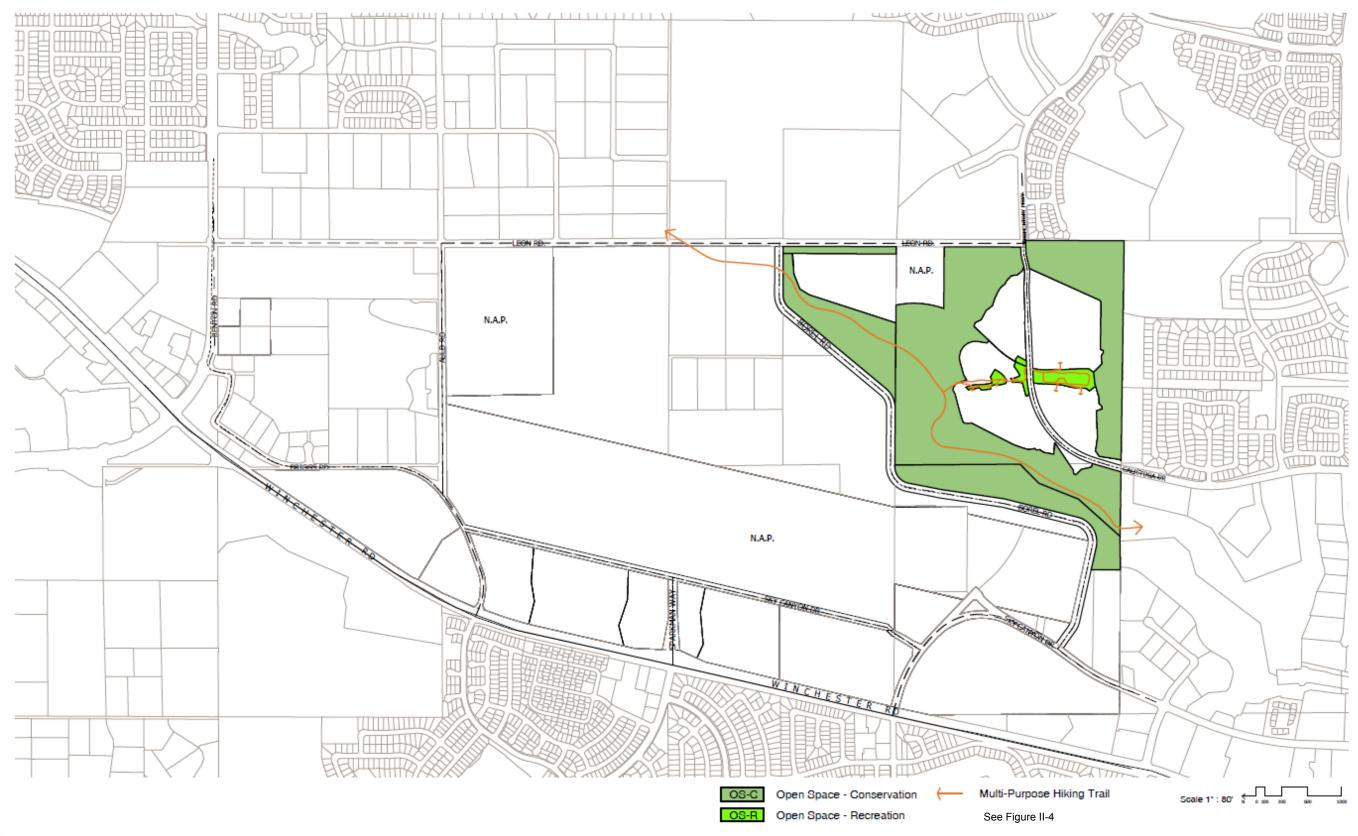
**MASTER DRAINAGE PLAN - FIGURE II-5** 



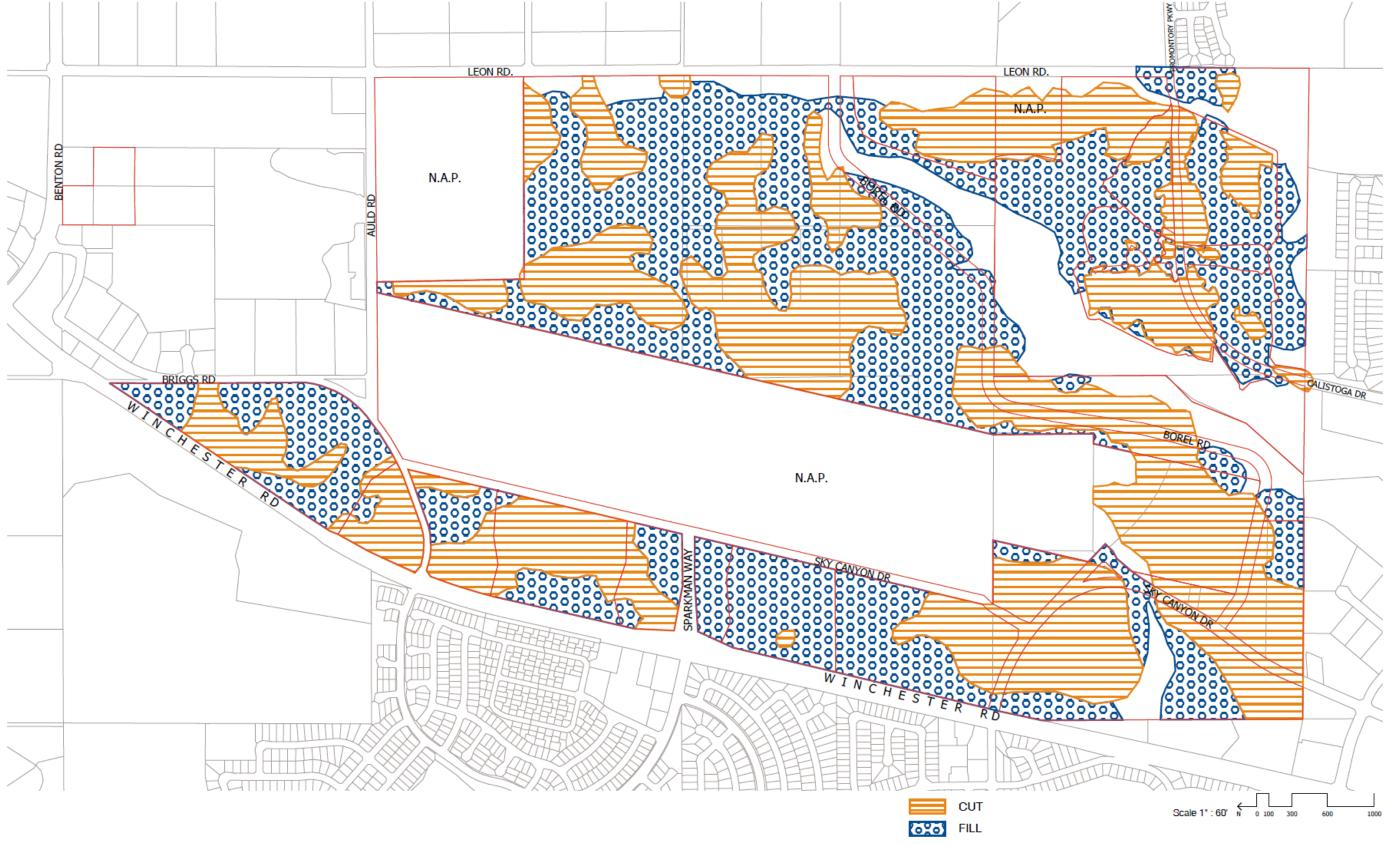






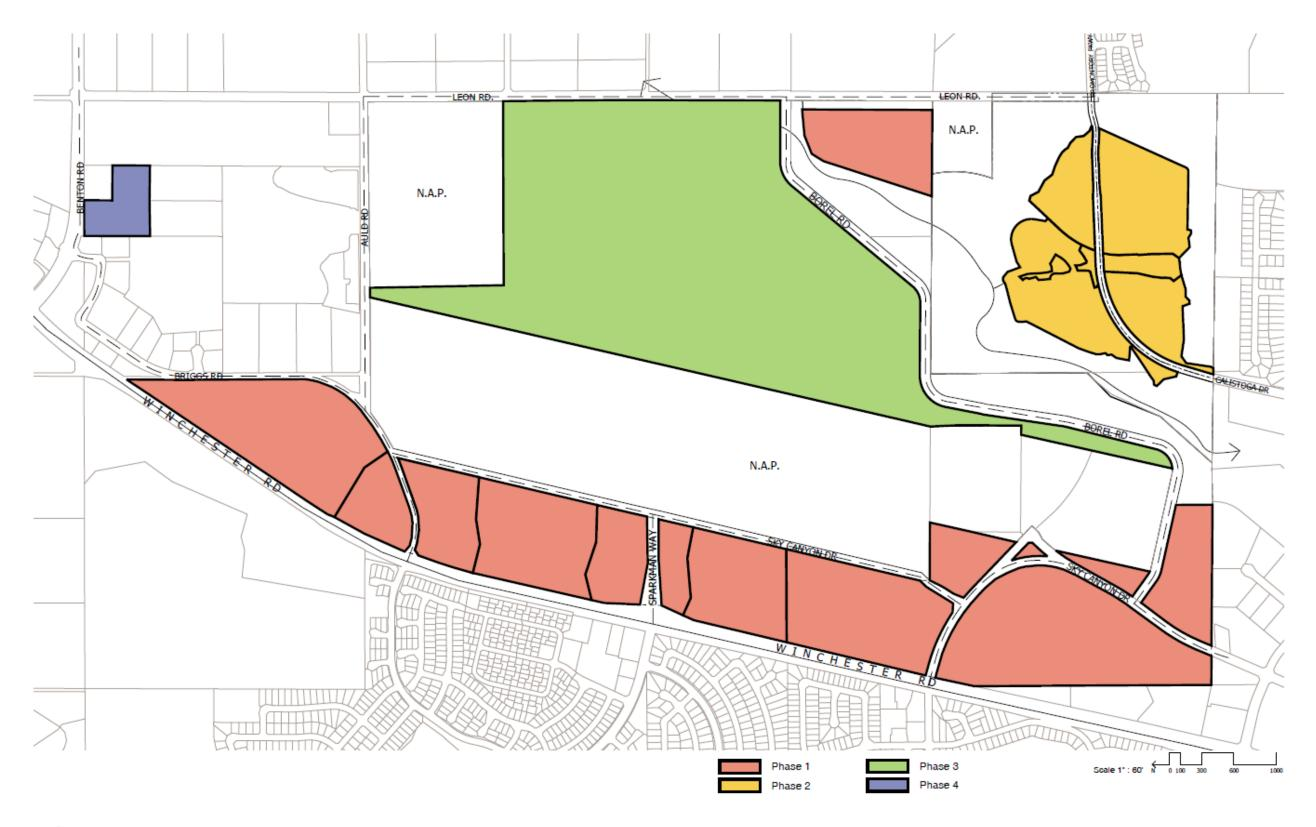








**CONCEPTUAL GRADING PLAN - FIGURE II-9** 





**CONCEPTUAL PHASING PLAN - FIGURE II-10** 



