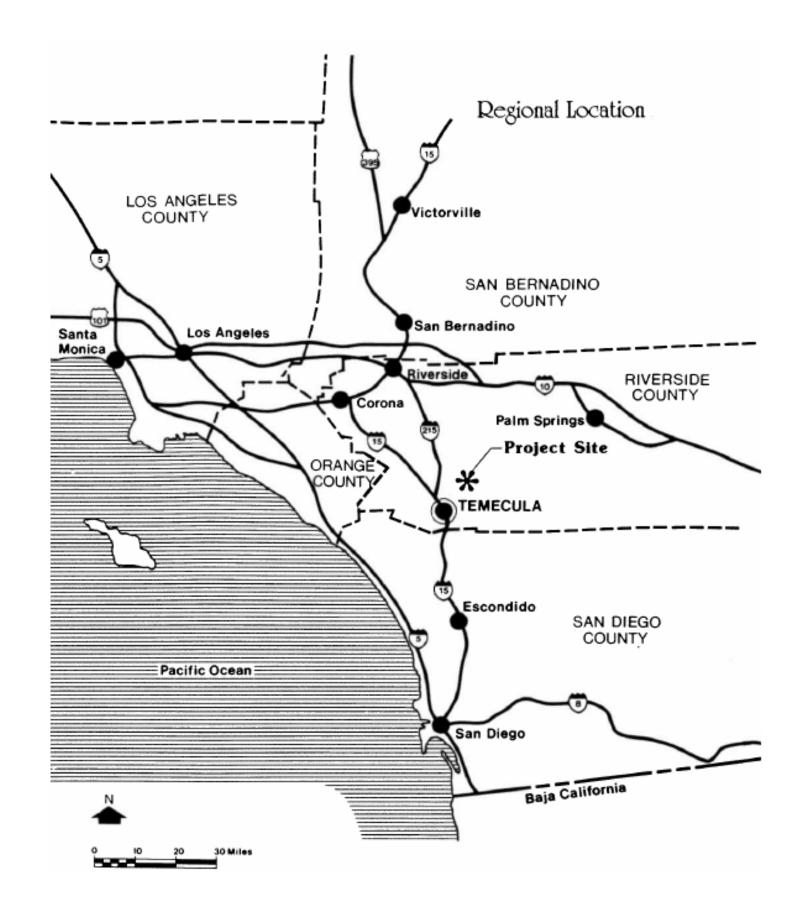




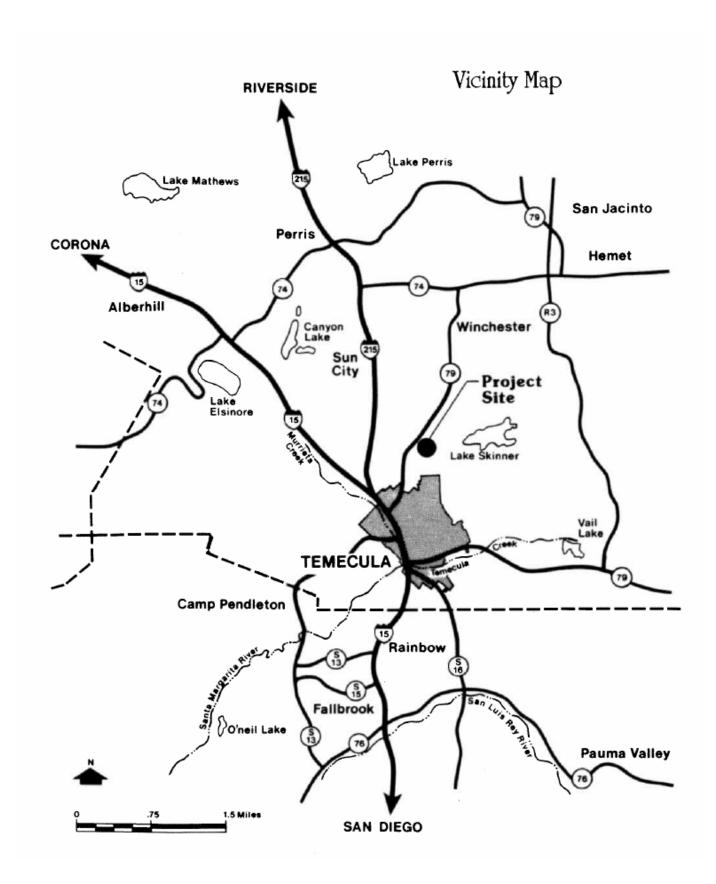
LAND USE PLAN, SPA265, A1 - FIGURE I-1 Page I-4

Section I - Executive Summary






REGIONAL MAP - FIGURE I-2 Page I-6



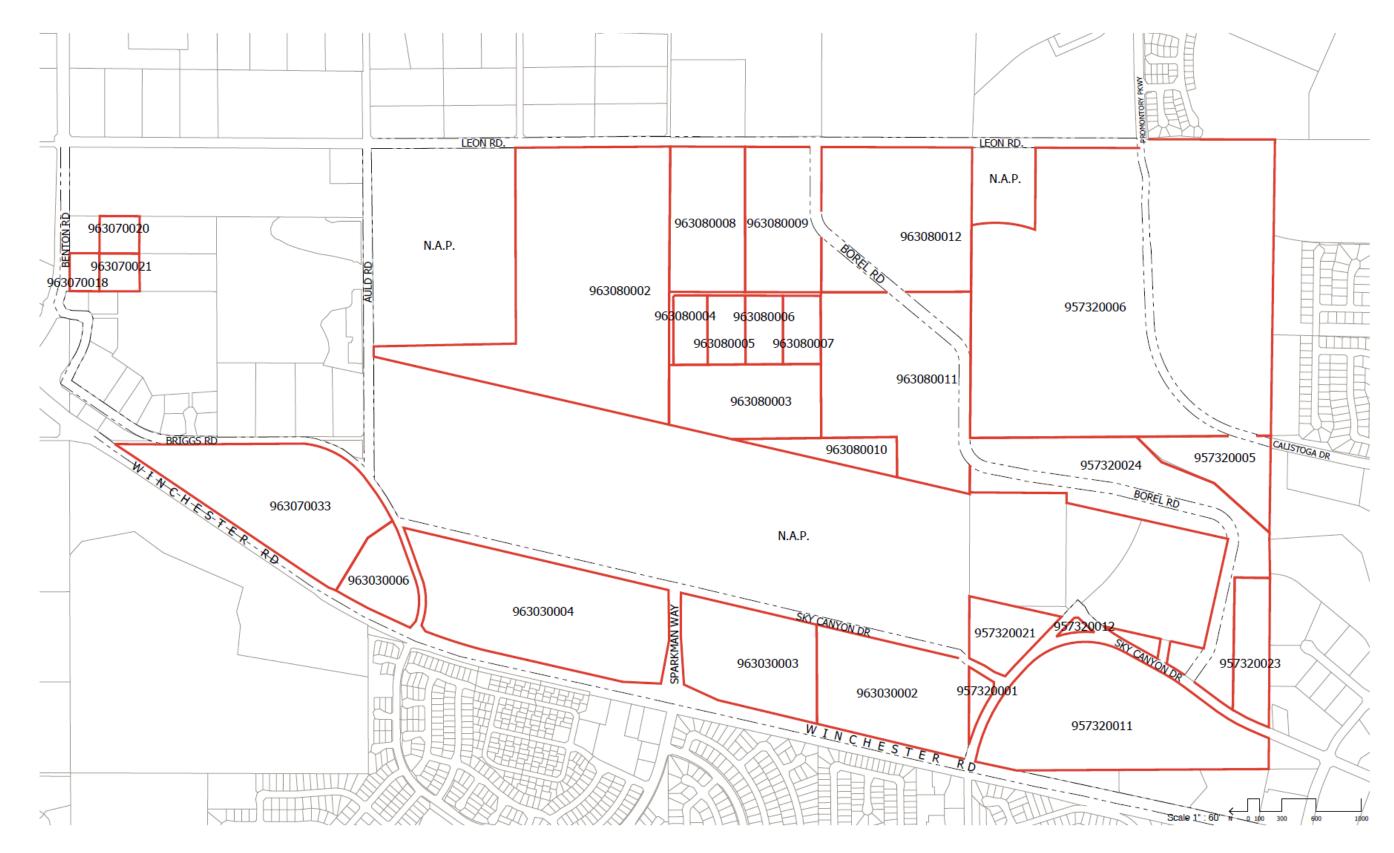


VICINITY MAP - FIGURE I-3 Page I-7



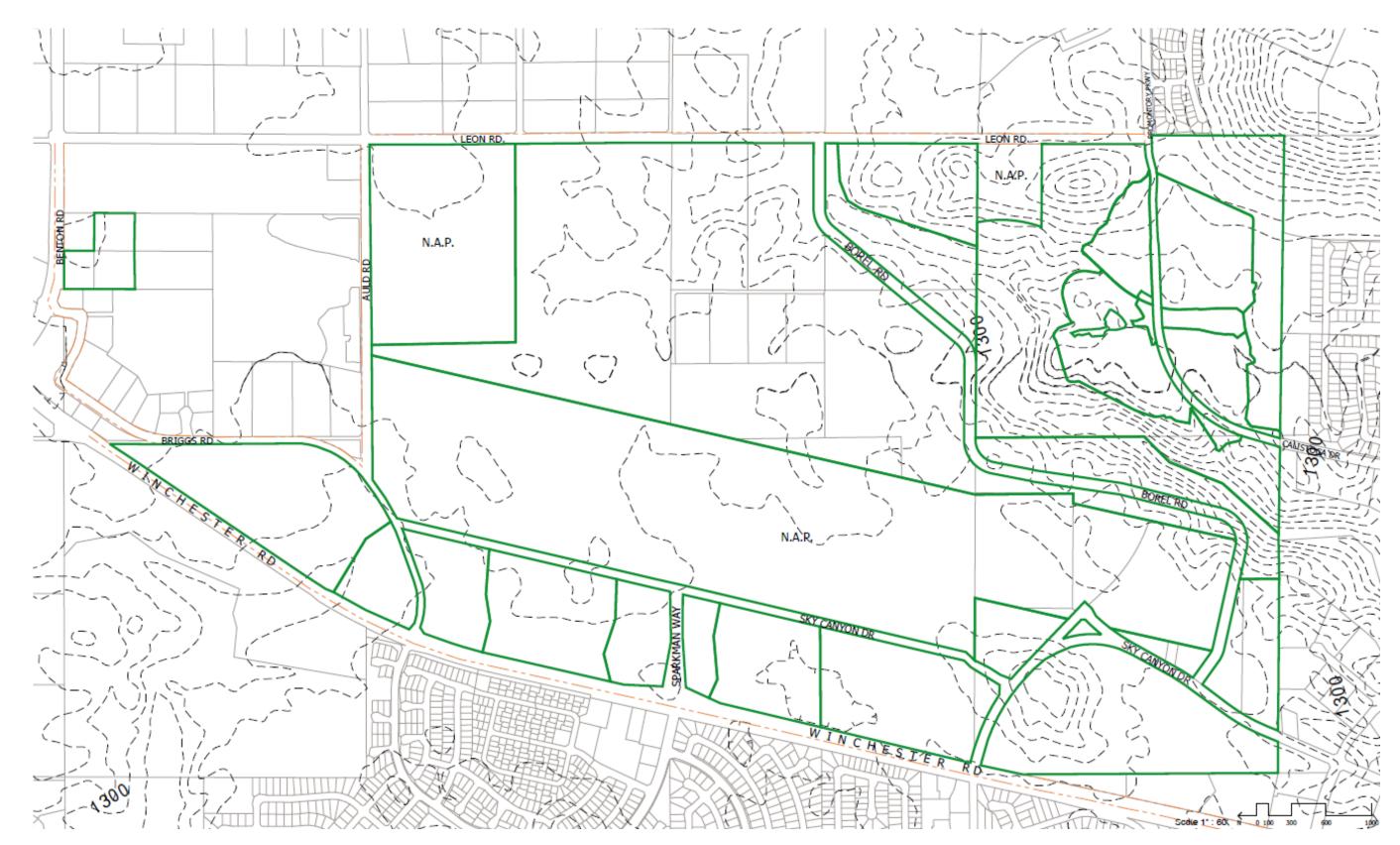
BOREL CENTER

AERIAL PHOTOGRAPH - FIGURE I-4





ASSESSOR'S PARCEL NUMBER MAP - FIGURE I-5

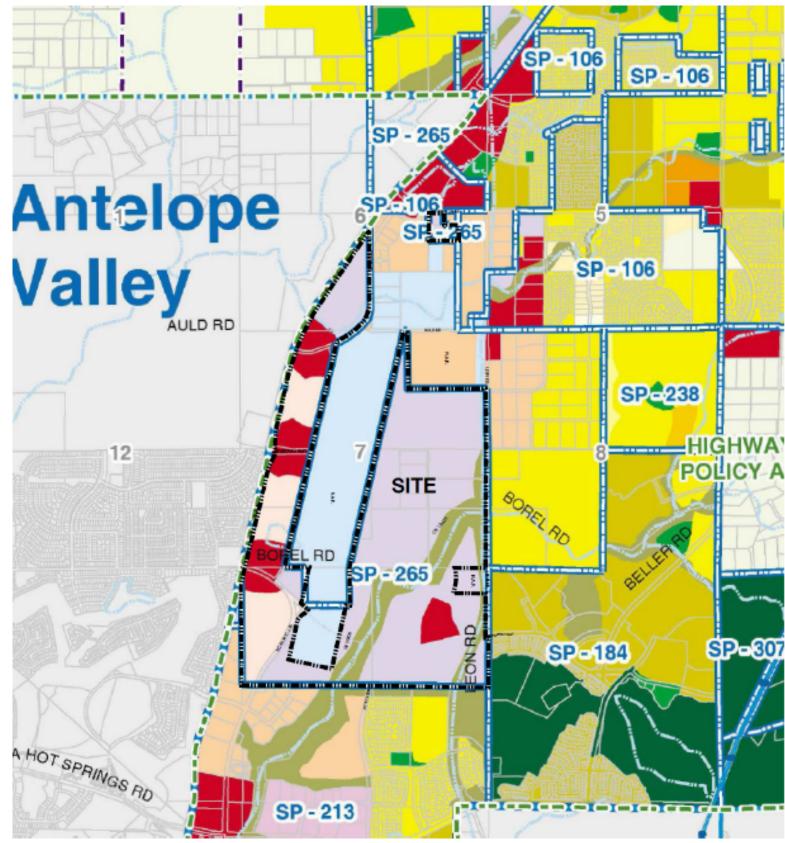




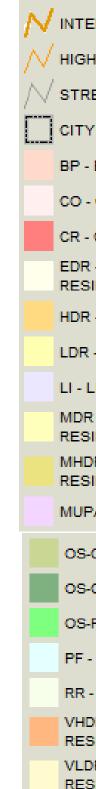
Page I-10

TOPOGRAPHIC MAP - FIGURE I-6

Section I - Executive Summary







 n en	<u>г а т</u>	
KO I	I A I	TES.

HIGHWAYS

STREETS

BP - BUSINESS PARK

CO - COMMERCIAL OFFICE

CR - COMMERCIAL RETAIL

EDR - ESTATE DENSITY RESIDENTIAL

HDR - HIGH DENSITY RESIDENTIAL

LDR - LOW DENSITY RESIDENTIAL

LI - LIGHT INDUSTRIAL

MDR - MEDIUM DENSITY RESIDENTIAL

MHDR - MEDIUM HIGH DENSITY RESIDENTIAL

MUPA - MIXED USE PLANNING AREA

OS-C - CONSERVATION

OS-CH - CONSERVATION HABITAT

OS-R - OPEN SPACE RECREATION

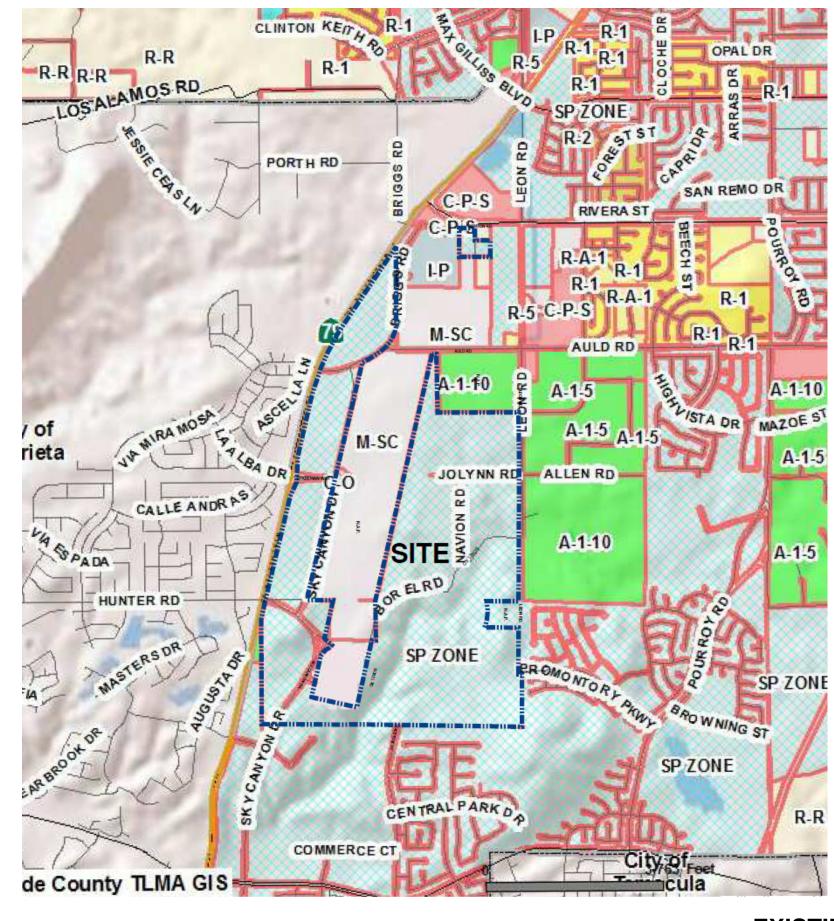
PF - PUBLIC FACILITIES

RR - RURAL RESIDENTIAL

VHDR - VERY HIGH DENSITY RESIDENTIAL

VLDR - VERY LOW DENSITY RESIDENTIAL

GENERAL PLAN LAND USE MAP - FIGURE I-7





INTERSTATES
HIGHWAYS
STREETS
CITY
A-1-1, A-1-10, A-1-2 1/2, A-1-5
C-1/C-P, C-P-S
I-P
M-SC
R-1, R-1-20000
R-2
R-5
R-A-1, R-A-2 1/2, R-A-5
R-R, R-R-2 1/2
SP ZONE

EXISTING ZONING DESIGNATIONS - FIGURE I-8