# Phase I Environmental Site Assessment

Building 17 Site
Majestic Freeway Business Center
Perris, California 92570
Assessor Parcel Numbers (APNs): 314-100-082 and -084

Majestic Realty Co. 13191 Crossroads Parkway North – 6<sup>th</sup> Floor City of Industry, California 91746 (562) 948-4336

# SCS ENGINEERS

Project No. 01222155.00 | July 5, 2022

3900 Kilroy Airport Way, Suite 100 Long Beach, California 90806 (562) 426-9544

# Table of Contents

Sec	ction	Page
EXE	CUTIVE SUMMARY	iv
1	INTRODUCTION	1
2	PURPOSE	1
3	SCOPE OF SERVICES	1
4	SPECIAL TERMS AND CONDITIONS	2
5	LIMITATIONS AND ASSUMPTIONS	2
6	GENERAL SITE CHARACTERISTICS	3
	Site Location	3
	General Site Description	3
	Adjoining Property Use	3
7	PHYSICAL SETTING	4
	Physiographic Setting	4
	Geology and Soils	4
	Groundwater	4
	Radon	4
8	SITE INSPECTION	4
	Hazardous Substances	5
	Natural Drainage	5
	Disturbed Areas	5
	Elevators and Other Hydraulic Equipment	5
	Wells	
	Electrical Equipment	
	Wastewater	
	Drinking Water	
	Storage Tanks	
	Visual Inspection of Adjoining Sites	
9	INTERVIEWS	
10	SITE HISTORY	
	Historical Use Summary	
	Historical Use of Adjoining Sites	
11	COMMONLY KNOWN OR REASONABLY ASCERTAINABLE INFORMATION	
	Previous Environmental Reports	
	SCS Engineers	
	Regulatory Agency Records	
	California Environmental Protection Agency Files	
	Santa Ana Regional Water Quality Control Board Files	
	Department of Toxic Substances Control Files	
	South Coast Air Quality Management District Files	
	Riverside County Department of Environmental Health Files	
12	REVIEW OF FEDERAL, STATE, TRIBAL, AND LOCAL GOVERNMENT DATABASES	13

	Property	Listings	14
	Adjacent	Site ListingS	14
	Other Da	tabase Sites	14
	Unmappa	able or Orphan Sites	15
		·	
		ias Wells	
		Pipeline Mapping System	
13		OVIDED INFORMATION	
	Title Rec	ords	16
	Environn	nental Liens or Activity and Use Limitations	17
		ed Knowledge	
		Reduction for Environmental Issues	
14	DEGREE	OF OBVIOUSNESS OF THE PRESENCE/LIKELY PRESENCE OF CONTAMINATION	ON
		PERTY	
<b>1</b> 5	DATA GA	PS	17
16	FINDING	S AND OPINIONS	17
17	REFEREN	NCES	19
18	GLOSSAF	RY/DEFINITIONS	20
		Appendices	
	ndix A	Figures 1 through 3	
	ndix B	Site Photographs	
	ndix C	Historical Site Use Information	
	ndix D ndix E	Previous Environmental Reports and Regulatory Agency Review Information EDR Database Report	
Appe		Resumes of Project Personnel	
Appe	IIUIA I	Resulties of Froject Fersoniter	

This Phase I Environmental Site Assessment Report for the undeveloped Building 17 site located at the Majestic Freeway Business Center in Perris, California, dated July 5, 2022, was prepared by Tyler Watkins and reviewed by Justin Rauzon.

We declare that, to the best of our professional knowledge and belief, we meet the definition of Environmental Professional as defined in §312.10 of 40 CFR 312. The resumes for the individuals below are included in **Appendix F**. We have the specific qualifications based on education, training, and experience to assess a property of the nature, history, and setting of the subject property. We have developed and performed the all appropriate inquiries in conformance with the standards and practices set forth in 40 CFR Part 312.

Tyler Watkins

Senior Project Professional

yler Watkins

**SCS ENGINEERS** 

Justin Rauzon, R.E.P.A. Senior Project Manager

**SCS ENGINEERS** 

# **EXECUTIVE SUMMARY**

SCS Engineers (SCS) was retained by Majestic Realty Co. (Majestic) to prepare a Phase I Environmental Site Assessment (Phase I ESA) of the undeveloped Building 17 Site located at the Majestic Freeway Business Center in Perris, California (the "Property"). This assessment was performed in conformance with 40 CFR 312, Standards for Conducting All Appropriate Inquiries, and in general conformance with ASTM E1527-13.

The Property encompasses 14.54 acres of largely undeveloped land located east of Harvill Avenue and north of an unnamed, short, dead-end cul-de-sac. The 215 Freeway borders the Property to the east. The Property is located within the Majestic Freeway Business Center.

The Property was undeveloped or agricultural land from the late-1800s. By 1901, a small structure, likely a rural residence, was located on the southwestern portion of the Property (18240 Seaton Avenue). By 1942, three small structures were present on the southwestern portion of the Property. Building permits for the installation of manufactured homes on the Property were issued in the late 1970s. By 1985, four buildings were located on the Property, in different locations than previous buildings, likely the manufactured homes and detached garage mentioned in building permits. Between 1980 and 1990, Atchley Trucking was listed as the occupant of the Property. By 1990, some of the buildings on the Property were removed, and by 2006 no structures remained on the Property. The Property has been vacant and undeveloped since 2006.

SCS reviewed previous environmental reports provided by Majestic. In 2004 and 2005, SCS performed a Phase I ESA and Phase I ESA update that included nearby areas and portions of the Property, totaling approximately 250 acres, which was to become the Majestic Freeway Business Center. At the time of the 2005 inspection, the general area was largely vacant, undeveloped, and overgrown with natural vegetation. Much of the area had been historically used for agricultural purposes. During the 2005 site inspection, SCS identified residences on several parcels along Harvill Avenue between Old Oleander Avenue and Nance, in the area of the Property.

Regulatory database information identified few known and suspected contamination sites in the area surrounding the Property. Based on a review of the available information, it is unlikely that any of these sites has negatively affected the environmental condition of the Property.

#### Conclusions

In summary, SCS performed a Phase I Environmental Site Assessment of the Building 17 site located in Perris, California, in conformance with the scope and limitations of 40 CFR 312 and ASTM E1527-13. Any exceptions to, or deletions from, this practice are described in Section 5 of this report.

In the opinion of the Environmental Professionals, this assessment has revealed no evidence of conditions indicative of recognized environmental conditions. Further investigation is not recommended.

# 1 INTRODUCTION

SCS Engineers (SCS) was retained by Majestic Realty Co. (Majestic or the "User") to prepare a Phase I Environmental Site Assessment (Phase I ESA) of the undeveloped Building 17 Site located at the Majestic Freeway Business Center in Perris, California (the "Property"). A location map for the Property is presented as **Figure 1** in **Appendix A**. This assessment was performed in conformance with 40 CFR 312, Standards for Conducting All Appropriate Inquiries (AAI), and in general conformance with ASTM E1527-13.

# 2 PURPOSE

This Phase I ESA is intended to constitute appropriate inquiry into the previous ownership and uses of the Property, as required to support the assertion of the innocent landowner, contiguous property owner, and/or bona fide prospective purchaser defenses to liability (collectively the landowner liability protections, or LLPs) under the Comprehensive Environmental Response, Compensation, and Liability Act of 1980 (CERCLA a.k.a. Superfund), as amended by the Superfund Amendments and Reauthorization Act of 1986 (SARA), and the Small Business Liability Relief and Brownfields Revitalization Act of 2002.

The purpose of this investigation was to identify conditions indicative of releases or threatened releases of hazardous substances as defined in CERCLA Section 101, and petroleum products, on, at, in, or to the Property.

If known or suspected contamination is identified, Users seeking to maintain LLPs have responsibilities in addition to completion of an AAI-compliant Phase I ESA. These "continuing obligations" include taking "appropriate care" and "reasonable steps" with respect to known or suspected releases of hazardous substances during the term of property ownership. In addition to these requirements under federal law, there are different requirements under state law with respect to liability protections. On request, SCS can provide support for clients with continuing obligations, as appropriate.

# 3 SCOPE OF SERVICES

This Phase I ESA is based on:

- Interviews with past and/or present owners, operators, and/or occupants of the Property.
- Reviews of federal, tribal, state, and local government records.
- Visual inspections of the Property and adjoining properties performed on June 17, 2022.
- Review of historical Property use information (topographic maps, aerial photographs, fire insurance maps, existing reports, etc.).
- Commonly known or reasonably ascertainable information about the Property (e.g., interviews with appropriate regulatory agency personnel and review of agency files review of available documents, interviews with other knowledgeable persons).
- Degree of obviousness of the presence or likely presence of contamination at the Property, and the ability to detect the contamination by appropriate investigation.
- Information provided as a result of the additional inquiries conducted by the User.

# 4 SPECIAL TERMS AND CONDITIONS

This Phase I ESA for the Building 17 Site, located in Perris, California, has been prepared specifically for Majestic Realty Co. The report has been prepared in accordance with the care and skill generally exercised by reputable professionals, under similar circumstances, in this or similar localities. No other warranty, express or implied, is made as to the professional opinions presented herein.

No other party, known or unknown to SCS, is intended as a beneficiary of this work product, its content, or information embedded therein. Third parties use this report at their own risk. Third party reliance letters may be issued on request to SCS subject to approval of Majestic Realty Co. and payment to SCS of a fee for such letters.

# 5 LIMITATIONS AND ASSUMPTIONS

The investigation focuses on releases and threatened releases of hazardous substances or petroleum products that could be considered a recognized environmental condition (REC) and/or a liability due to their possible presence in significant concentrations (e.g., above acceptable limits set by the federal or state government) or due to the potential for contaminant migration through exposure pathways (e.g., soil vapor migration or groundwater ingestion). Materials that may contain substances which are not currently deemed hazardous by the U.S. Environmental Protection Agency (EPA) or California Environmental Protection Agency (CalEPA) were not considered as part of this study.

Unless specifically included in our scope of services, formal surveys for asbestos-containing materials, lead-based paints, fire safety, vapor intrusion, indoor air quality, mold, and similar matters were not part of this assessment. The Property was not evaluated for compliance with land use, zoning, wetlands, or similar laws. This report is not intended to be an environmental compliance audit.

Hazardous substances naturally occurring in plants, soils, and rocks (e.g., heavy metals, naturally occurring asbestos, or radon) are not typically considered in these investigations. Similarly, construction debris (e.g., discarded concrete, asphalt, etc.) is not considered to be of concern unless observations suggest that hazardous substances are likely to be present in significant concentrations.

Unless otherwise noted, sampling and laboratory analyses of soil, water, air, building materials, or other media, were not performed as part of this investigation. Positive identification of hazardous substances can only be accomplished through sampling and appropriate laboratory analysis.

SCS Engineers assumes no responsibility for the accuracy of information obtained from, compiled by, or provided by third-party sources, such as regulatory agency listings. Unless obviously inaccurate or if information exists to the contrary, SCS Engineers assumes that information collected during this environmental site assessment is accurate and correct. Unless warranted, information collected has not been independently validated as part of this assessment.

The following information is the responsibility of the User (40 CFR 312.22) and is not included in this Phase I ESA:

• Specialized knowledge or experience of the User.

The relationship of the purchase price to the fair market value of the Property. The
purchaser of a Property is required to consider whether any differential between the
purchase price and the fair market value of the Property is due to the presence of
releases or potential releases of hazardous substances at the Property.

Certain other limitations could affect the accuracy and completeness of this report, as follows:

- Site Access Limitations None.
- Physical Obstructions to Observations None.
- Outstanding Information Requests SCS submitted a record request for RCDEH files related to 18240 Seaton Avenue, the only known historical address associated with the Property. As of the time this report was prepared, that request remains pending. RCDEH has had slow response times since the onset of the COVID-19 pandemic. Based on the other information reviewed, including previous environmental reports, SCS does not consider this a significant data gap.
- Historical Data Sources Failure None.
- Other Limitations None.

# **6 GENERAL SITE CHARACTERISTICS**

# SITE LOCATION

The Property is located east of Harvill Avenue and north of an unnamed, short, dead-end road. The 215 Freeway borders the Property to the east. The Property is located within the Majestic Freeway Business Center. It has been assigned San Bernardino County tax assessor parcel numbers (APNs): 314-100-082 and -084. An APN map is provided as **Figure 2** in **Appendix A**.

#### GENERAL SITE DESCRIPTION

The Property encompasses 14.54 acres of largely undeveloped land, mostly covered with dry vegetation. Historical address 18240 Seaton Avenue is associated with the Property.

#### **ADJOINING PROPERTY USE**

- North AOC LLC, a styrene distribution facility, adjoins the Property to the north (18080 Harvill Avenue). Several truck tankers were observed on the AOC facility during the site inspection.
- South A warehouse occupied by Exel Worksite, a home goods distribution center, adjoins the Property to the south (18310 Harvill Avenue).
- East A railroad right-of-way and the Interstate 215 Freeway (I-215 Freeway) adjoin the Property to the east. Various industrial businesses, including iQ Power Tools (4635 Wade Avenue), West Tow Inc. (4615 Wade Avenue), So Cal Manufactured Housing (4605 Wade Avenue), and Timmons Wood Products (4675 Wade Avenue) are located east of the I-215 Freeway.
- West Harvill Avenue adjoins the Property to the west. Undeveloped land is located west of Harvill Avenue. Historical address 18131 Harvill Avenue is associated with the adjoining site to the west.

# 7 PHYSICAL SETTING

# PHYSIOGRAPHIC SETTING

According to the U.S. Geological Survey (USGS), Steele Peak, California 7.5-minute topographic maps, the Property is located in the northern portion of the Moreno Valley (also known as the Perris Valley) at an elevation of approximately 1,525 feet above mean sea level. Site topography is generally flat with a slight regional slope to the east.

# **GEOLOGY AND SOILS**

According to the Dibblee Geologic Map of the Steele Peak Quadrangle (2003), the Property is underlain by unconsolidated Quaternary alluvial surficial sediments and older surficial sediments consisting of sand that is commonly pebbly and alluvial fan gravel at the base of hill terranes. The Moreno Valley is filled with alluvium to an average depth of 1,500 feet below ground surface (bgs). The alluvium consists of alternating layers of impermeable, fine-grained, clay-rich strata and permeable zones of sand and gravel, which represent buried stream channels. These permeable zones occur as lenses and stringers that are not laterally or vertically continuous over extensive areas.

# **GROUNDWATER**

The Property lies within the Perris North Groundwater Basin. The alluvial deposits in the Moreno Valley contain large quantities of aquifer water that is widely used as a water supply. Based on review of recent data contained in the March Air Reserve Base Groundwater Monitoring Program Report, groundwater is estimated to be approximately 120 feet bgs in the vicinity of the Property. Direction of groundwater flow is anticipated to be to the east-southeast.

# **RADON**

According to the California Department of Public Health's February 2016 Radon Program report, screening in the area of the Property (92570 zip code) found no locations (out of five tested) where buildings had radon levels greater than or equal to 4 picocuries per liter (pCi/L), the EPA action level (Appendix D). The maximum radon result for the Property's zip code was 1.7 pCi/L. Note that elevated radon levels may also be attributed to other radon sources such as leaking natural gas or numerous building products such as drywall, cinderblock, concrete floors, brick, or stone products. Based on the available information, elevated radon gas is not expected in the area of the Property.

#### 8 SITE INSPECTION

Christopher Virgen and Justin Rauzon of SCS conducted an inspection of the Property and surrounding area on June 17, 2022. An aerial image showing the Property is provided as **Figure 3** in **Appendix A**. Photographs of the Property are provided in **Appendix B**.

Access to the Property was authorized by Ms. Linda Casey of Majestic. At the time of the site inspection, the Property was largely vacant and undeveloped. It is mostly covered with dry, brushy vegetation. A few trees are located on the central and western portions of the Property.

A degraded asphalt driveway was present on the southwestern portion of the Property. Concrete foundation remnants of two former structures are located on the western-southwestern portions of the Property. An abandoned natural gas conduit and electrical utility box were observed near one of

the foundations. A hardpan area of compacted sand without vegetation was noted to the southeast of the southern building foundation.

# **HAZARDOUS SUBSTANCES**

One empty 5-gallon motor oil container was observed along the western edge of the Property. A small area of stained soil was present near the container. The stained area was approximately 10 feet by 2 feet and staining penetrated only the top inch of soil. This stain is considered *de minimis*. No other hazardous substances or hazardous wastes were observed at the Property.

# NATURAL DRAINAGE

Natural waterways are not currently located on the Property. Stormwater infiltrates into the ground at unpaved areas or flows overland to the adjoining streets or a concrete-lined flood control channel offsite to the southeast of the Property.

#### **DISTURBED AREAS**

Small amounts of windblown trash were observed across the Property, but there was no evidence of landfilled materials. SCS observed small pieces of cardboard, food cans, plastic hoses, gaskets, etc. at the northwestern and southeastern corners of the Property.

## **ELEVATORS AND OTHER HYDRAULIC EQUIPMENT**

No elevators or other hydraulic equipment were observed at the Property.

#### WELLS

No monitoring or water supply wells were observed on the Property or in the immediately surrounding area.

#### **ELECTRICAL EQUIPMENT**

No electrical transformers or other equipment that likely contains polychlorinated biphenyls (PCBs) were observed at the Property.

#### WASTEWATER

Sanitary and industrial wastewaters are not currently generated at the Property.

#### **DRINKING WATER**

Drinking water is not currently supplied to the Property.

# STORAGE TANKS

No evidence (fill ports, vent lines, or dispensers) of underground storage tanks (USTs) was observed on the Property. No aboveground storage tanks (ASTs) were observed on the Property.

# VISUAL INSPECTION OF ADJOINING SITES

No obvious evidence of a REC or indications of contamination (e.g. remediation equipment, staining, USTs, etc.), were observed on adjoining sites during the site inspection.

# 9 INTERVIEWS

SCS interviewed Ms. Linda Cassey of Majestic about the Property by telephone. She referred SCS to the previous environmental reports discussed in Section 11 of this report.

# 10 SITE HISTORY

Site history was evaluated from the following sources:

- Historical USGS topographic maps provided by Environmental Data Resources (EDR) (June 10, 2022).
- Historical aerial photographs provided by EDR (June 11, 2022).
- A search was made of EDR-Sanborn collection and no maps of the Property were found (June 10, 2022).
- Riverside County Building Permits, accessed on the online Riverside County Public Land Use System (RIVCO PLUS).
- A City Directory review report provided by EDR (June 15, 2022).

Copies of historical topographic maps, historical aerial photographs, city directories, building permit information, and the EDR Sanborn map report showing no coverage are included in **Appendix C**.

Year	Description	Source
Pre-1900	The general area of the Property was part of Rancho El Sobrante de San Jacinto during the Spanish/Mexican periods and the early 19 <sup>th</sup> Century. During that time, the land was likely used for sheep and cattle grazing. In 1881, when the Southern California Railroad decided to build a railroad through the valley, Fredrick Perris was charged with surveying and constructed the route. Following the construction of the railroad line and rail stop, the City of Perris grew up around the depot.	Online history

Year	Description	Source
1901	The Property was primarily undeveloped land with a small structure, likely a rural farmhouse, located on the southwestern corner.  Dirt roads were located to the north, west, and south	Topographic
	of the Property. Railroad tracks were located along the eastern border of the Property. The surrounding area was predominantly undeveloped land.	map
	Most of the Property was undeveloped or agricultural land. A rural farmhouse was located on the southwestern portion of the Property.	
1938	Dirt pathways were present north and west of the Property. With the exception of another small, rural farmhouse to the west, the adjoining sites were also undeveloped or agricultural land.	Aerial photo
	Three small structures were present on the southern portion of the Property.	
1942	Two small structures were depicted across a dirt road to the northwest of the Property. A 4-lane road was depicted east of the railroad tracks (east of the Property).	Topographic map
1943	The Property and immediately surrounding areas were not depicted on the 1943 topographic map.	Topographic map
1947	No significant changes from the 1942 topographic map were noted on the Property or adjoining sites.	Topographic
1747	The 4-lane road east of the Property was identified as the 395 Freeway.	map
	Trees and grass areas were present on the southwestern portion of the Property. At least two small structures were present on the southwestern corner of the Property.	
1949	A small structure was depicted across a dirt road to the west of the Property. Agricultural land and a few small buildings were located east of the Property. The surrounding areas were predominantly undeveloped or agricultural land.	Aerial photo

Year	Description	Source
1953	Three small structures were present on the southwestern portion of the Property. Small areas of vegetation were present throughout the Property.  Two structures were located to the northwest of the Property. Small rural buildings were located to the east of the Property. The road immediately west of the	Aerial photo and Topographic map
	Property was identified as Seaton Avenue.  No significant changes from the 1953 aerial photo	
1959	were noted on the Property.  Additional buildings and parking areas were present northeast of the Property.	Aerial photo
1961	No significant changes from the 1959 aerial photo were noted on the Property or adjoining sites.	Aerial photo
1967	No significant changes from the 1961 aerial photo were noted on the Property.  An additional residential structure was built to the northwest of the Property.	Aerial photo and Topographic map
1973	One small structure was depicted on the southwestern portion of the Property, however based on aerial photos from 1967 and 1978, there were likely at least three buildings located on the southwestern portion of the Property.  A new small structure was depicted to the northwest of	Topographic map
	the Property. A new large structure was shown to the east of the Property.	
1975	A building permit for site preparation for a manufactured home was issued for historical Property address 18240 Seaton Avenue.	Building permits
1976	A building permit for the installation of a manufactured home was issued for historical Property address 18240 Seaton Avenue.	Building permits
1977	A building permit for "agricultural registration" was issued for historical Property address 18240 Seaton Avenue.	Building permits

Year	Description	Source
1978	At least three buildings were shown on the Property, in different locations than previously depicted. Material storage and trailer parking was located throughout the southwestern portion of the Property. Building permits for site preparation and set up of a manufactured home were issued for historical Property address 18240 Seaton Avenue.	Aerial photo, Topographic map, and
	Seven buildings were located to the west of the Property. The adjoining sites to the north and south were undeveloped land. Various commercial/industrial buildings were constructed to the east of the Property, across the 395 Freeway.	Building permits
1980	A building permit for the construction of a detached garage was issued for historical Property address 18240 Seaton Avenue.	Building permits and City
1700	Atchley Trucking and Maude McKnight were listed as the occupants of historical Property address 18240 Seaton Avenue.	directories
1985	At least one additional structure was located on the Property. Atchley Trucking was listed as the occupant of historical Property address 18240 Seaton Avenue.	Aerial photo
	No significant changes from the 1978 aerial photo were noted on the adjoining sites.	
1989	No significant changes from the 1985 aerial photo were noted on the Property or adjoining sites.	Aerial photo
1990	At least two of the buildings previously depicted on the Property were no longer present. Atchley Trucking, Debra Renfro, and Shelley Vickery were listed as the occupants of historical Property address 18240 Seaton Avenue.	Aerial photo and City directories
	No significant changes from the 1989 aerial photo were noted on the adjoining sites.	
1994	No significant changes from the 1990 aerial photo were noted on the Property or adjoining sites.	Aerial photo
1995	An individual was listed as the occupant of historical Property address 18240 Seaton Avenue.	City directory
2000	An individual was listed as the occupant of historical Property address 18240 Seaton Avenue.	City directory

Year	Description	Source
2002	Some of the buildings previously noted on the Property were no longer present.  Harvill Avenue west of the Property was paved. A rail spur and facility were constructed north of the Property (18080 Harvill Avenue). The industrial sites east of the Property were paved and development expanded. One of the rural buildings previously located east of the Property was no longer present.	Aerial photo
2006	All of the structures on the Property were removed.  Riverside County issued a demolition permit for structures at the adjoining site to the west (18131 Harvill Avenue). All residential structures and detached garages were demolished and removed from the Property. Truck parking was located northwest of the Property.	Aerial photo and Building permits
2009	Trees were no longer present on the Property.  Truck trailers were located to the north of the Property.  An additional industrial/commercial building was constructed to the east of the Property. A tubular structure was located to the south of the Property.	Aerial photo
2010	An individual was listed as the occupant of historical Property address 18240 Seaton Avenue.	City directories
2012	The 2012 topographic map does not include site-specific details. No significant changes from the 2009 aerial photo or 1978 topographic map were noted on the Property.  The road immediately west of the Property was paved and separated from the southern section of Seaton Avenue. The road, now identified as Harvill Avenue, turns toward the southeast approximately 720 feet south of the Property.	Aerial photo and Topographic map
2014	An individual was listed as the occupant of historical Property address 18240 Seaton Avenue.	City directories
2015	The 2015 topographic map does not include site- specific details. No significant changes from the 2012 topographic map were noted on the Property or surrounding areas.	Topographic map

Year	Description	Source
2016	No significant changes from the 2012 aerial photo were noted on the Property.  An industrial building was developed south of the Property (18310 Harvill Avenue).	Aerial photo
2017	An individual was listed as the occupant of historical Property address 18240 Seaton Avenue.  Americas Tire was listed as the occupant of the adjoining site to the south (18310 Harvill Avenue).	City directories
2018	The 2018 topographic map does not include site- specific details. No significant changes from the 2015 topographic map were noted on the Property or surrounding areas.	Aerial photo

#### HISTORICAL USE SUMMARY

The Property was undeveloped or agricultural land from the late-1800s. By 1901, a small structure, likely a rural residence, was located on the southwestern portion of the Property (18240 Seaton Avenue). By 1942, three small structures were present on the southwestern portion of the Property. Building permits for the installation of manufactured homes on the Property were issued in the late 1970s. By 1985, four buildings were located on the Property, in different locations than previous buildings, likely the manufactured homes and detached garage mentioned in building permits. Between 1980 and 1990, Atchley Trucking was listed as the occupant of the Property. By 1990, some of the buildings on the Property were removed, and by 2006 no structures remained on the Property. The Property has been vacant and undeveloped since 2006.

The existence of past agricultural activities on the Property and in adjacent areas indicates a potential for pesticide and/or heavy metal (associated with dusting powders) contamination. In SCS's experience, it is not uncommon to find trace levels of pesticides in soils at former agricultural areas in Southern California. However, these trace concentrations are rarely cause for environmental concern. It is our opinion that, without specific evidence of pesticide storage or mismanagement on the Property, past use for agricultural purposes does not represent a significant environmental concern and collection and analysis of soil samples for pesticides is unwarranted.

#### HISTORICAL USE OF ADJOINING SITES

Most of the adjoining sites were also undeveloped or agricultural land from the late-1800s through 1901. By 1938, a rural residence was located to the west of the Property. Additional rural residential-type structures were added and removed to the west between the 1940s and 1980s. By 1978 various industrial/commercial buildings were located to the east. Development in this area continued to grow through the 2000s. An industrial building was constructed to the north by 2002, and to the south by 2016.

# 11 COMMONLY KNOWN OR REASONABLY ASCERTAINABLE INFORMATION

In order to identify commonly known or reasonably ascertainable information about the Property, SCS attempted to review previous environmental reports and various regulatory agency files and interviewed regulatory agency personnel. The following information was identified.

# PREVIOUS ENVIRONMENTAL REPORTS

Majestic Realty provided a previous site investigation report for review:

- SCS Engineers, November 2004. Phase I Environmental Assessment: Majestic Freeway Business Center, 88-8 Bond Property, Perris, California. SCS Project No. 01204204.00.
- SCS Engineers, November 2004 (Updated to February 2005). *Phase I Environmental Assessment: Majestic Freeway Business Center, 88-8 Bond Property, Perris, California*. SCS Project No. 01204204.00.

Copies of these reports are provided in **Appendix D**.

# **SCS** Engineers

The November 2004 Phase I ESA conducted by SCS did not include the Property, but covered 108 parcels of nearby areas. In February 2005, SCS performed an updated Phase I ESA on an expanded area encompassing 150 parcels, including portions of the Property, comprising approximately 250 acres. At the time of the 2005 inspection, the general area was largely vacant, undeveloped, and overgrown with natural vegetation. Much of the area had been historically used for agricultural purposes. During the 2005 site inspection, SCS identified residences on several parcels along Harvill Avenue between Old Oleander Avenue and Nance, in the area of the Property.

# REGULATORY AGENCY RECORDS

Local regulatory agencies and other sources were contacted in an effort to identify any known or suspected contamination sites or incidents of hazardous waste storage or disposal, which might have resulted in soil and/or groundwater contamination, or volatile organic compound (VOC) vapor migration to the Property. Generally, this includes records for the Property and adjacent parcels, although relevant information for other sites of possible interest in the area (up to one mile) may also be included. Within the City of Perris, the Riverside County Department of Environmental Health (RCDEH) generally acts as the lead enforcement agency for UST compliance. If a tank has leaked and groundwater contamination is suspected, the Santa Ana Regional Water Quality Control Board (SARWQCB) generally becomes the lead agency in supervising contaminant characterization and cleanup.

# California Environmental Protection Agency Files

The Property is not a listed site on the California Environmental Protection Agency (CalEPA) Regulated Site Portal website (**Appendix D**).

# Santa Ana Regional Water Quality Control Board Files

The Property does not appear as a listed site on the State Water Resources Control Board (SWRCB) GeoTracker website. Recent SARWQCB case files, if any, would be listed on this website (**Appendix D**).

# Department of Toxic Substances Control Files

The Property does not appear as a listed site on the California Department of Toxic Substances Control (DTSC) EnviroStor website. Recent DTSC case files, if any, would be listed on this website (**Appendix D**).

# South Coast Air Quality Management District Files

The Property does not appear as a listed facility on the South Coast Air Quality Management District (AQMD) online Facility INformation Detail (FIND) website (**Appendix D**).

# Riverside County Department of Environmental Health Files

SCS submitted a record request for RCDEH files related to 18240 Seaton Avenue, the only known historical address associated with the Property. As of the time this report was prepared, that request remains pending. RCDEH has had slow response times since the onset of the COVID-19 pandemic. Based on the other information reviewed, including the UST closure report and laboratory data, SCS does not consider this a significant data gap.

# 12 REVIEW OF FEDERAL, STATE, TRIBAL, AND LOCAL GOVERNMENT DATABASES

A database search for sites listed on various federal, state, tribal, and local databases in the area around the Property was obtained from EDR (June 10, 2022). A description of each of the databases searched is included in the report, which is attached as **Appendix E**. Among the databases included in the EDR report are NPL (federal, tribal, and state-equivalent), proposed and delisted NPL, CORRACTS (RCRA facilities subject to corrective actions), hazardous waste sites identified for investigation or remediation (SEMS [Superfund Enterprise Management System, formerly known as CERCLIS], State CERCLIS, VCP, Brownfields Calsites, etc.), LUST, sites with engineering controls, former CERCLIS (NFRAP), RCRA and state hazardous waste generators, ERNS, SWLF, USTs, and Toxic Pits.

Review of these records satisfies all requirements as set forth in 40 CFR Section 312.26 (b) and (c) with regard to the review of federal, tribal, and state government records of databases of such government records and local government records and databases of such records pertaining to both the Property and the nearby or adjoining properties. Further, the search distances for each particular database are as specified in 40 CFR 312.26 and ASTM E1527-13.

Any known or suspected contaminated sites included on these lists within 0.25 miles of the Property are discussed in the following text. As a general rule, sites beyond 0.25 miles are not anticipated to impact a site significantly. Any sites beyond 0.25 miles with a high potential to impact the Property are also discussed. (Please note: the distances and directions listed in this report have been field verified and might not always match those in the EDR report.)

Sites such as TSD facilities, hazardous waste generators, HAZNET, FINDS, SQGs, LQGs, USTs, HIST UST, RCRA violations, and TRIS facilities with toxic chemical releases (generally in accordance with permitting requirements - into the air, water, or land as reported under SARA Title III) use or store hazardous materials and thus may pose a potential problem in the event of a spill or leak. However, unless these sites also appear in an agency list of contaminated sites, there is no evidence of any problems at this time. Therefore, sites on these lists will not be discussed unless on or in close proximity to the Property.

Please refer to **Appendix E** for further information on these sites.

# **PROPERTY LISTINGS**

The Property is not listed in any of the databases searched by EDR.

# ADJACENT SITE LISTINGS

The following adjoining site was listed in the EDR database report:

**AOC, LLC**, 18080 Harvill Avenue (adjoining to the north) – CERS HAZ WASTE, HAZNET, CIWQS, CERS, RCRA NonGen/NLR, and HWTS – AOC is a chemical storage facility that registered as a generator of hazardous waste. HAZNET records indicate that, in 2012 and 2013, the facility generated other inorganic solid waste and unspecific solvents. AOC is also associated with activate and terminated stormwater permits. RCDEH has issued administrative violations to AOC for issues related to its hazardous materials business plan (HMBP). Inspection records summarized in the EDR report did not contain indications of past chemical releases. Based on the absence of violations and other information reviewed, this site is not expected to negatively affect the environmental condition of the Property.

**West Tow Inc.,** 4615 Wade Avenue (adjoining to the east) – RCRA NONGEN/NLR – West Tow Inc. is a hazardous waste handler and identified as an automotive repair and maintenance facility. The facility has been active since at least 2002. No violations were identified for the facility on the RCRA NONGEN/NLR database. Based on the absence of violations, location across the 215 Freeway, and other information reviewed, this site is not expected to negatively affect the environmental condition of the Property.

# OTHER DATABASE SITES

The EDR report provides a summary table of regulatory database sites within specified distances of the Property, including standard environmental records, additional environmental records, high risk historical records, and recovered governmental records. This summary table is provided beginning on Page 4 of the EDR report (**Appendix E**). In addition to the adjacent site listing discussed above, SCS identified the following site of concern within 0.25 miles of the Property:

Bell Grain and Milling, 17971 Highway 215 (approximately 650 feet north) – LUST, Cortese, HIST CORTESE, and CERS – This facility, mapped on the northern side of Old Oleander Avenue, previously had 500- and 3,000-gallon gasoline USTs and a 10,000-gallon diesel UST. The company reported a leak from a gasoline UST in December 1990 that affected soil only. The GeoTracker case file (GeoTracker ID: T0606500208) indicates that the case was also closed in 1990. Files reviewed on the GeoTracker website support the finding that the release was minor and that affected soil was excavated and removed along with the USTs. Based on the available information, this site is not expected to negatively affect the environmental condition of the Property.

In addition to the sites discussed above, SCS reviewed information on the EnviroStor and GeoTracker websites for March Air Reserve Base (ARB) Superfund (NPL) site.

March Air Force Base/March ARB (approximately 0.5 mile north and northeast of the Property) – DOD, NPL, SEMS, RCRA-LQG, UST ENG CONTROLS, US INST CONTROLS, ROD, and PRP – March ARB has been used for aircraft maintenance and repair, refueling operations, and training activities since 1918. Beginning in 1980, efforts began to identify and clean-up hazardous waste sites on the base. Eventually, forty-four separate sites within the base were identified as contaminated sites. These included fire training areas, landfills, underground tank installations, an engine test cell, and recorded spills. The identified areas of contamination included three zones of groundwater contamination. Continued investigations determined that the contamination had migrated off base and impacted private wells downgradient (southeast) of the base. Groundwater supply wells on the base and contaminated wells off base were shut down in the late 1980s.

By the early 1990s, most of the source areas of the contamination had been remediated. The most recent information suggests that attempts to remediate groundwater beneath the base and prevent its continued migration off base have been largely successful through a groundwater extraction and treatment system (GETS) installed in the early 1990s to remove VOCs such as trichloroethene (TCE) and tetrachloroethene (PCE). Based on this information, the results indicate that the March ARB extraction well treatment program has been effective.

Remedial efforts are ongoing. The system was expanded (EGETS) between 1996 and 1997 with the installation of additional groundwater extraction wells, injection wells, and system monitoring wells. The EGETS was expanded (EGETS2) once again from April through August 2020 (AECOM, 2020). However, no attempt has been made to clean-up contaminated groundwater off base. A risk assessment determined the off-base downgradient VOC plume is within an acceptable cancer risk level. The selected remedy for the off-base plume is through natural attenuation. Based on a review of groundwater maps, groundwater plumes at the main base are located cross- and downgradient of the Property.

March ARB Operable Unit 2 (OU-2) comprised the western portion of the base, situated at least 0.5 miles north of the Property. Records of Decision (RODs) have been issued for various areas within OU-2, some requiring no further action and some with institutional controls and continued groundwater monitoring. Groundwater flow direction at Camp Y, the area nearest to the Property, is consistently shown to migrate towards the east and sometimes to the east-northeast. This makes the OU-2 area cross-gradient relative to the Property. Based on a review of March ARB information, including plume maps, reported groundwater flow direction, and distance, the March ARB NPL site is not anticipated to negatively affect the environmental condition of the Property.

Other sites situated beyond 0.25 miles are also not anticipated to have a negative effect on the environmental condition of the Property.

#### UNMAPPABLE OR ORPHAN SITES

Three unmappable sites were identified in the EDR report. Unmappable sites cannot be plotted due to inaccurate or incomplete addresses. Based on review of the provided data, including the estimated locations of the unmappable sites in relation to the Property, it appears unlikely that the unmappable sites have adversely affected the environmental condition of the Property.

# **LANDFILLS**

According to the EDR-provided review of the California Department of Resources Recycling and Recovery (CalRecycle) Solid Waste Information System, no active or inactive landfills were identified within 0.5 miles of the Property. Based on the available information, it is unlikely that landfills have adversely affected the environmental condition of the Property.

# OIL AND GAS WELLS

Available oil and gas well maps from the California Department of Conservation, Geologic Energy Management Division (CalGEM) were reviewed to identify oil and gas wells on the Property or in the nearby area. According to the CalGEM Well Finder online database, the property is not located within the boundaries of a delineated oil and gas field.

A map showing the location of the Property relative to nearby oil and gas wells is provided in **Appendix D**. No oil and gas wells are located on the Property or within one mile of the Property.

#### NATIONAL PIPELINE MAPPING SYSTEM

SCS reviewed the National Pipeline Mapping System (NPMS) website for the Property and surrounding area to identify any hazardous materials pipelines. The NPMS is a geographic information system (GIS) created by the U.S. Department of Transportation, Pipeline and Hazardous Materials Safety Administration (PHMSA), and Office of Pipeline Safety (OPS) in cooperation with other federal and state governmental agencies and the pipeline industry. The NPMS consists of geospatial data, attribute data, public contact information, and metadata pertaining to the interstate and intrastate hazardous liquid trunklines and hazardous liquid low-stress lines as well as gas transmission pipelines, liquefied natural gas (LNG) plants, and hazardous liquid breakout tanks (tanks that receive and store liquids transported by pipeline) jurisdictional to PHMSA. The nominal accuracy of geospatial data in the NPMS is +/-500 feet. The NPMS does not contain information on interconnects, pump and compressor stations, valves, direction of flow, capacity, throughput, or operating pressure. In addition, distribution and gathering pipelines are not included in the NPMS.

The NPMS is built from data submitted by pipeline, LNG plant, and breakout tank facility operators. Since 2002, transmission pipeline and LNG plant facility operators are required to submit mapping information to the NPMS and to update their submissions annually. Breakout tank operators are able to submit data to the NPMS on a voluntary basis.

Based on review of the NPMS website, there are no hazardous materials pipelines within one mile of the Property.

# 13 USER PROVIDED INFORMATION

A User Questionnaire was not returned to SCS for inclusion in the report. The User provided no information beyond what is discussed above.

# TITLE RECORDS

No title report was provided to SCS for review.

# **ENVIRONMENTAL LIENS OR ACTIVITY AND USE LIMITATIONS**

No information regarding environmental liens or activity and use limitations was provided to SCS. No environmental liens or activity/use limitations were identified by SCS during the course of this assessment.

## SPECIALIZED KNOWLEDGE

No specialized knowledge regarding the Property was provided to SCS by the User.

# VALUATION REDUCTION FOR ENVIRONMENTAL ISSUES

No property valuation information was provided to SCS.

# 14 DEGREE OF OBVIOUSNESS OF THE PRESENCE/LIKELY PRESENCE OF CONTAMINATION ON THE PROPERTY

As discussed above, the Property was historically developed with a few rural residential structures. All of the structures were removed by 2006. Based on the information reviewed as part of this Phase I ESA, SCS identified no evidence of the presence or likely presence of contamination at the Property.

# 15 DATA GAPS

A data gap represents an inability on the part of the environmental professional to obtain information required by the standards and practices of 40 CFR 312 to fully identify conditions indicative of releases or threatened releases of hazardous substances on, at, in, or to the Property.

SCS submitted a record request for RCDEH files related to 18240 Seaton Avenue, the only known historical address associated with the Property. As of the time this report was prepared, that request remains pending. RCDEH has had slow response times since the onset of the COVID-19 pandemic. Based on the other information reviewed, including previous environmental reports, SCS does not consider this a significant data gap.

# 16 FINDINGS AND OPINIONS

Based on the scope of work performed, SCS finds the following:

The Property encompasses 14.54 acres of largely undeveloped land located east of Harvill Avenue and north of an unnamed, short, dead-end cul-de-sac. The 215 Freeway borders the Property to the east. The Property is located within the Majestic Freeway Business Center.

The Property was undeveloped or agricultural land from the late-1800s. By 1901, a small structure, likely a rural residence, was located on the southwestern portion of the Property (18240 Seaton Avenue). By 1942, three small structures were present on the southwestern portion of the Property. Building permits for the installation of manufactured homes on the Property were issued in the late 1970s. By 1985, four buildings were located on the Property, in different locations than previous buildings, likely the manufactured homes and detached garage mentioned in building permits. Between 1980 and 1990, Atchley Trucking was listed as the occupant of the Property. By 1990, some of the buildings on the Property were removed, and by 2006 no structures remained on the Property. The Property has been vacant and undeveloped since 2006.

SCS reviewed previous environmental reports provided by Majestic. In 2004 and 2005, SCS performed a Phase I ESA and Phase I ESA update that included nearby areas and portions of the Property, totaling approximately 250 acres, which was to become the Majestic Freeway Business Center. At the time of the 2005 inspection, the general area was largely vacant, undeveloped, and overgrown with natural vegetation. Much of the area had been historically used for agricultural purposes. During the 2005 site inspection, SCS identified residences on several parcels along Harvill Avenue between Old Oleander Avenue and Nance, in the area of the Property.

Regulatory database information identified few known and suspected contamination sites in the area surrounding the Property. Based on a review of the available information, it is unlikely that any of these sites has negatively affected the environmental condition of the Property.

In summary, SCS performed a Phase I Environmental Site Assessment of the Building 17 site located in Perris, California, in conformance with the scope and limitations of 40 CFR 312 and ASTM E1527-13. Any exceptions to, or deletions from, this practice are described in Section 5 of this report.

In the opinion of the Environmental Professionals, this assessment has revealed no evidence of conditions indicative of recognized environmental conditions. Further investigation is not recommended.

# 17 REFERENCES

- ASTM International, November 1, 2013. Standard Practice for Environmental Site Assessments: Phase I Environmental Site Assessment Process, Designation: E1527-13.
- California Department of Conservation, Geologic Energy Management Division (CalGEM) Website: <a href="http://www.conservation.ca.gov/dog/Pages/Index.aspx">http://www.conservation.ca.gov/dog/Pages/Index.aspx</a>.
- California Department of Health Services (CDHS), Updated February 2016. California Indoor Radon Test Results:

  <a href="https://www.cdph.ca.gov/Programs/CEH/DRSEM/CDPH%20Document%20Library/EMB/Radon/Radon%20Test%20Results.pdf">https://www.cdph.ca.gov/Programs/CEH/DRSEM/CDPH%20Document%20Library/EMB/Radon/Radon%20Test%20Results.pdf</a>
- California Department of Toxic Substance Control (DTSC) EnviroStor Website: https://www.envirostor.dtsc.ca.gov/public/.
- California Environmental Protection Agency (CalEPA), Site Portal Website: <a href="https://siteportal.calepa.ca.gov/nsite/">https://siteportal.calepa.ca.gov/nsite/</a>.
- California Environmental Protection Agency, State Water Resources Control Board (SWRCB), GeoTracker Website: <a href="http://geotracker.waterboards.ca.gov/">http://geotracker.waterboards.ca.gov/</a>.
- Dibblee, T.W., December 2003. Geologic Map of the Steele Peak Quadrangle.
- Environmental Data Resources, Inc. (EDR), www.edrnet.com, (800) 352-0050.
- Federal Register, The Daily Journal of the United States Government, November 1, 2005. Part III, Environmental Protection Agency, 40 CFR Part 312, Standards and Practices for All Appropriate Inquiry. Volume 70, No. 210. Amended December 30, 2013, Volume 78, No. 250.
- National Pipeline Mapping System (NPMS) Website: <a href="https://www.npms.phmsa.dot.gov/PublicViewer/">https://www.npms.phmsa.dot.gov/PublicViewer/</a>.
- Riverside County Department of Environmental Health, 4065 County Circle Drive, Room 104, Riverside, California 92503. (951) 358-5055.
- Riverside County Department of Environmental Health, RivcoPLUS website: <a href="https://rivcoplus.org/EnerGov\_Prod/SelfService#/register">https://rivcoplus.org/EnerGov\_Prod/SelfService#/register</a>.
- SCS Engineers, November 2004. Phase I Environmental Assessment: Majestic Freeway Business Center, 88-8 Bond Property, Perris, California. SCS Project No. 01204204.00.
- SCS Engineers, November 2004 (Updated to February 2005). Phase I Environmental Assessment: Majestic Freeway Business Center, 88-8 Bond Property, Perris, California. SCS Project No. 01204204.00.
- South Coast Air Quality Management District (AQMD), Facility INformation Detail (FIND) website: <a href="http://www3.aqmd.gov/webappl/fim/prog/search.aspx">http://www3.aqmd.gov/webappl/fim/prog/search.aspx</a>.
- United States Geological Survey (USGS). Steele Peak, California 7.5 Minute Topographic Maps.

# 18 GLOSSARY/DEFINITIONS

- AAI -- All Appropriate Inquiry
- AUL -- Activity and Use Limitations
- <u>BER</u> A business environmental risk is a risk which can have a material environmental or environmentally-driven impact on the business associated with the current or planned use of a parcel of commercial real estate, not necessarily limited to those environmental issues required to be investigated in this practice.
- BTEX -- Benzene, toluene, ethylbenzene, and total xylenes
- CERCLA -- Comprehensive, Environmental Response, Compensation, and Liability Act
- <u>CERCLIS</u> -- Comprehensive Environmental Response, Compensation, and Liability Information System
- CFR -- Code of Federal Regulations
- **CORRACTS** -- Corrective Action Against Responsible Parties at a RCRA site
- <u>CREC</u> Controlled Recognized Environmental Condition: A recognized environmental condition resulting from a past release of hazardous substances or petroleum products that has been addressed to the satisfaction of the applicable regulatory authority (for example, as evidenced by the issuance of a no further action letter or equivalent, or meeting risk-based criteria established by regulatory authority), with hazardous substances or petroleum products allowed to remain in place subject to the implementation of required controls (e.g., property use restrictions, AULs, or institutional or engineering controls).
- **DOGGR** -- Department of Oil, Gas, and Geothermal Resources
- <u>De Minimis Condition</u> -- A condition that generally does not present a threat to human health or the environment and that generally would not be the subject of an enforcement action if brought to the attention of appropriate governmental agencies. Conditions determined to be *de minimis conditions* are not RECs or CRECs.
- DTSC -- California EPA Department of Toxic Substances Control
- EDR -- Environmental Data Resources, Inc.
- **EPA** -- Environmental Protection Agency
- **ERNS** -- Emergency Response Notification System
- ESA -- Environmental Site Assessment
- FINDS -- Facility Index System
- HAZNET -- California EPA Hazardous Waste Facility and Manifest Data

HREC -- Historical Recognized Environmental Condition: A past release of any hazardous substances or petroleum products that has occurred in connection with the property and has been addressed to the satisfaction of the applicable regulatory authority or meeting unrestricted use criteria established by a regulatory authority, without subjecting the property to any required controls

**LQG** -- Large Quantity Hazardous Waste Generator

**LUST** -- Leaking Underground Storage Tank

MCL -- Maximum contaminant level

MTBE -- Methyl-tert-butyl-ether

NFA -- No Further Action determination

NFRAP -- No Further Remedial Action Planned

NPL -- National Priority List (Superfund)

PAHs -- Polynuclear aromatic hydrocarbons

PCBs -- Polychlorinated biphenyls

RCRA -- Resource Conservation and Recovery Act

**RCRIS** -- Resource Conservation and Recovery Information System

REC – Recognized environmental condition is defined by ASTM E 1527-13 as: "The presence or likely presence of any hazardous substances or petroleum products in, on, or at a property: (1) due to release to the environment; (2) under conditions indicative of a release to the environment; or (3) under conditions that pose a material threat of a future release to the environment. De minimis conditions are not recognized environmental conditions."

ROD -- Record of Decision

RBSLs -- Risk-based Screening Levels

RSLs - Regional Screening Levels

RWQCB -- Regional Water Quality Control Board

SARA -- Superfund Amendments and Reauthorization Act

SLIC -- Spills, Leaks, Investigations, and Cleanups database

SQG -- Small Quantity Hazardous Waste Generator

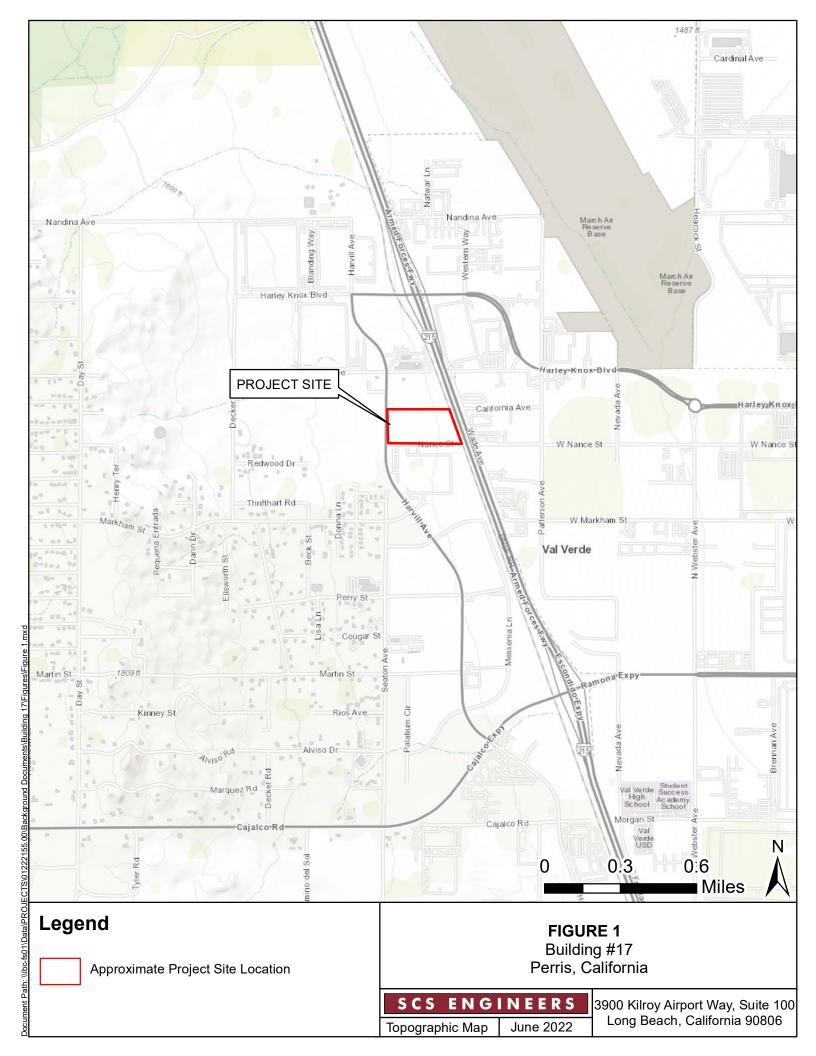
SWIS -- Solid Waste Information System

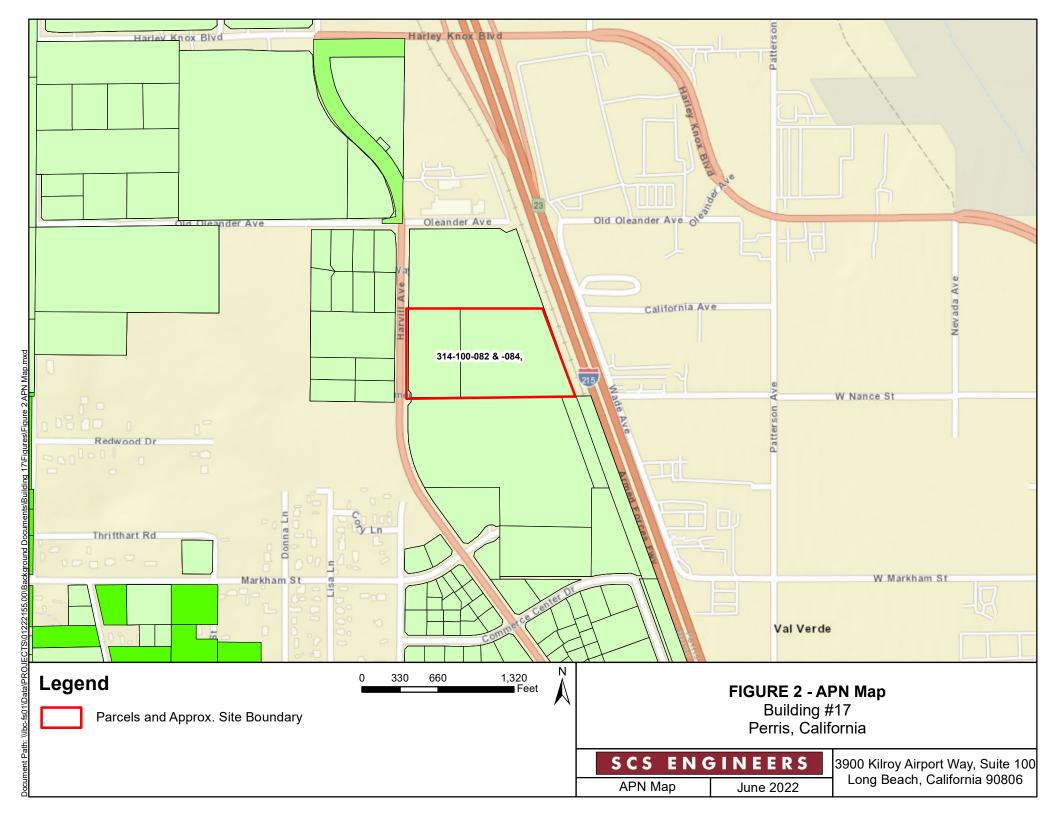
SWLF -- Solid Waste Facility/Landfills

- <u>TPH</u> -- Total Petroleum Hydrocarbons
- TRIS -- Toxic Release Inventory System
- TSD Treatment, Storage, and/or Disposal Facility
- <u>User</u> -- The person or persons seeking to establish the innocent landowner defense, bona fide prospective purchaser liability protection, and/or contiguous property owner liability protection pursuant to CERCLA sections 101 and 107.
- **USGS** -- United States Geologic Survey
- <u>UST</u> -- Underground Storage Tank
- VCP -- Voluntary Cleanup Program
- **VOCs** -- Volatile organic compounds

# Appendix A

# Figures 1 through 3







# Appendix B

# Site Photographs



Photo 1 – View from northwestern corner of the Property towards the east.



Photo 2 – View from northwestern corner of the Property towards the adjoining site to the north.



Photo 3 – View from northwestern corner of Property towards the south, along Harvill Avenue.




Photo 4 – Pole-mounted electrical transformer along the northwestern Property boundary.



Photo 5 – Windblown trash, cardboard, and some metal food cans at northwestern portion of the Property.



Photo 6 – View from central-northern side of Property towards the south.



Photo 7 – Sign on fence between Property and adjoining site to the north.



Photo 8 – View to the south across the eastern side of the Property.



Photo 9 – View from the northeastern portion of the Property towards the west.



Photo 10 – Railroad tracks and the Interstate 215 Freeway adjoin the Property to the east.



 ${\bf Photo}~{\bf 11}-{\bf Billboard~along~eastern~edge~of~Property}.$ 



Photo 12 – View from southeastern corner of Property towards the north.



Photo 13 – View to the west across the southern side of the Property.



Photo 14 – Flood control channel to the south of the southeastern corner of the Property.



Photo 15 – Small amount of trash at southeastern corner, including automobile hoses, gaskets, and metal pieces.



Photo 16 – View from central-eastern portion of Property towards the west.



Photo 17 – View from near center of Property towards the south.



Photo 18 – Adjoining site to the south.



Photo 19 – Remnant of a degraded asphalt driveway on southwestern portion of the Property.



Photo 20 – Hardpan area with compacted sand at southwestern portion of Property.



Photo 21 – View from southwestern corner of Property towards the north.



Photo 22 – View across Harvill Avenue to the west.



Photo 23 – Old gas infrastructure near foundation at southwestern portion of the Property.



Photo 24 – Foundation remnant at southwestern portion of the Property.



Photo 25 – Second concrete foundation remnant among small trees at western-central side of Property.



Photo 26 – De minimis oil stain at western edge of Property.

# Appendix C

# **Historical Site Use Information**

Majestic Fwy Business Center Building #17 Perris, CA 92570

Inquiry Number: 7015351.4

June 10, 2022

# **EDR Historical Topo Map Report**

with QuadMatch™



# **EDR Historical Topo Map Report**

06/10/22

Site Name: Client Name:

Majestic Fwy Business Center SCS Engineers

Building #17 3900 Kilroy Airport Way
Perris, CA 92570 Long Beach, CA 90806
EDR Inquiry # 7015351.4 Contact: Kim Braun



EDR Topographic Map Library has been searched by EDR and maps covering the target property location as provided by SCS Engineers were identified for the years listed below. EDR's Historical Topo Map Report is designed to assist professionals in evaluating potential liability on a target property resulting from past activities. EDRs Historical Topo Map Report includes a search of a collection of public and private color historical topographic maps, dating back to the late 1800s.

ts:	Coordinates:	
NA	Latitude:	33.856395 33° 51' 23" North
01222155.00 T4	Longitude:	-117.259468 -117° 15' 34" West
	UTM Zone:	Zone 11 North
	UTM X Meters:	475998.42
	<b>UTM Y Meters:</b>	3746263.80
	Elevation:	1524.25' above sea level
	NA	NA Latitude: 01222155.00 T4 Longitude: UTM Zone: UTM X Meters: UTM Y Meters:

#### Maps Provided:

2018	1947
2015	1943
2012	1942
1979, 1980	1901
1978	
1973	
1967	
1953	

#### **Disclaimer - Copyright and Trademark Notice**

This Report contains certain information obtained from a variety of public and other sources reasonably available to Environmental Data Resources, Inc. It cannot be concluded from this Report that coverage information for the target and surrounding properties does not exist from other sources. NO WARRANTY EXPRESSED OR IMPLIED, IS MADE WHATSOEVER IN CONNECTION WITH THIS REPORT. ENVIRONMENTAL DATA RESOURCES, INC. SPECIFICALLY DISCLAIMS THE MAKING OF ANY SUCH WARRANTIES, INCLUDING WITHOUT LIMITATION, MERCHANTABILITY OR FITNESS FOR A PARTICULAR USE OR PURPOSE. ALL RISK IS ASSUMED BY THE USER. IN NO EVENT SHALL ENVIRONMENTAL DATA RESOURCES, INC. BE LIABLE TO ANYONE, WHETHER ARISING OUT OF ERRORS OR OMISSIONS, NEGLIGENCE, ACCIDENT OR ANY OTHER CAUSE, FOR ANY LOSS OF DAMAGE, INCLUDING, WITHOUT LIMITATION, SPECIAL, INCIDENTAL, CONSEQUENTIAL, OR EXEMPLARY DAMAGES. ANY LIABILITY ON THE PART OF ENVIRONMENTAL DATA RESOURCES, INC. IS STRICTLY LIMITED TO A REFUND OF THE AMOUNT PAID FOR THIS REPORT. Purchaser accepts this Report "AS IS". Any analyses, estimates, ratings, environmental risk levels or risk codes provided in this Report are provided for illustrative purposes only, and are not intended to provide, nor should they be interpreted as providing any facts regarding, or prediction or forecast of, any environmental risk for any property. Only a Phase I Environmental Site Assessment performed by an environmental professional can provide information regarding the environmental risk for any property. Additionally, the information provided in this Report is not to be construed as legal advice.

Copyright 2022 by Environmental Data Resources, Inc. All rights reserved. Reproduction in any media or format, in whole or in part, of any report or map of Environmental Data Resources, Inc., or its affiliates, is prohibited without prior written permission.

EDR and its logos (including Sanborn and Sanborn Map) are trademarks of Environmental Data Resources, Inc. or its affiliates. All other trademarks used herein are the property of their respective owners.

## Topo Sheet Key

This EDR Topo Map Report is based upon the following USGS topographic map sheets.

#### 2018 Source Sheets



Steele Peak 2018 7.5-minute, 24000



Perris 2018 7.5-minute, 24000



Riverside East 2018 7.5-minute, 24000



Sunnymead 2018 7.5-minute, 24000

#### 2015 Source Sheets



Steele Peak 2015 7.5-minute, 24000



Perris 2015 7.5-minute, 24000



Riverside East 2015 7.5-minute, 24000



Sunnymead 2015 7.5-minute, 24000

## 2012 Source Sheets



Steele Peak 2012 7.5-minute, 24000



Perris 2012 7.5-minute, 24000



Riverside East 2012 7.5-minute, 24000



Sunnymead 2012 7.5-minute, 24000

#### 1979, 1980 Source Sheets



Perris 1979 7.5-minute, 24000 Aerial Photo Revised 1978



Sunnymead 1980 7.5-minute, 24000 Aerial Photo Revised 1978



Riverside East 1980 7.5-minute, 24000 Aerial Photo Revised 1978

## Topo Sheet Key

This EDR Topo Map Report is based upon the following USGS topographic map sheets.

#### 1978 Source Sheets



Steele Peak 1978 7.5-minute, 24000 Aerial Photo Revised 1978

#### 1973 Source Sheets



Sunnymead 1973 7.5-minute, 24000 Aerial Photo Revised 1973



Steele Peak 1973 7.5-minute, 24000 Aerial Photo Revised 1973



Perris 1973 7.5-minute, 24000 Aerial Photo Revised 1973

#### 1967 Source Sheets



Riverside East 1967 7.5-minute, 24000 Aerial Photo Revised 1966



Steele Peak 1967 7.5-minute, 24000 Aerial Photo Revised 1966



Sunnymead 1967 7.5-minute, 24000 Aerial Photo Revised 1966



Perris 1967 7.5-minute, 24000 Aerial Photo Revised 1966

#### 1953 Source Sheets



Steele Peak 1953 7.5-minute, 24000 Aerial Photo Revised 1951



Perris 1953 7.5-minute, 24000 Aerial Photo Revised 1951



Riverside East 1953 7.5-minute, 24000 Aerial Photo Revised 1951



Sunnymead 1953 7.5-minute, 24000 Aerial Photo Revised 1951

## Topo Sheet Key

This EDR Topo Map Report is based upon the following USGS topographic map sheets.

## 1947 Source Sheets



RIVERSIDE 1947 15-minute, 50000

#### 1943 Source Sheets



PERRIS 1943 15-minute, 62500

### 1942 Source Sheets



Perris 1942 15-minute, 62500 Aerial Photo Revised 1939

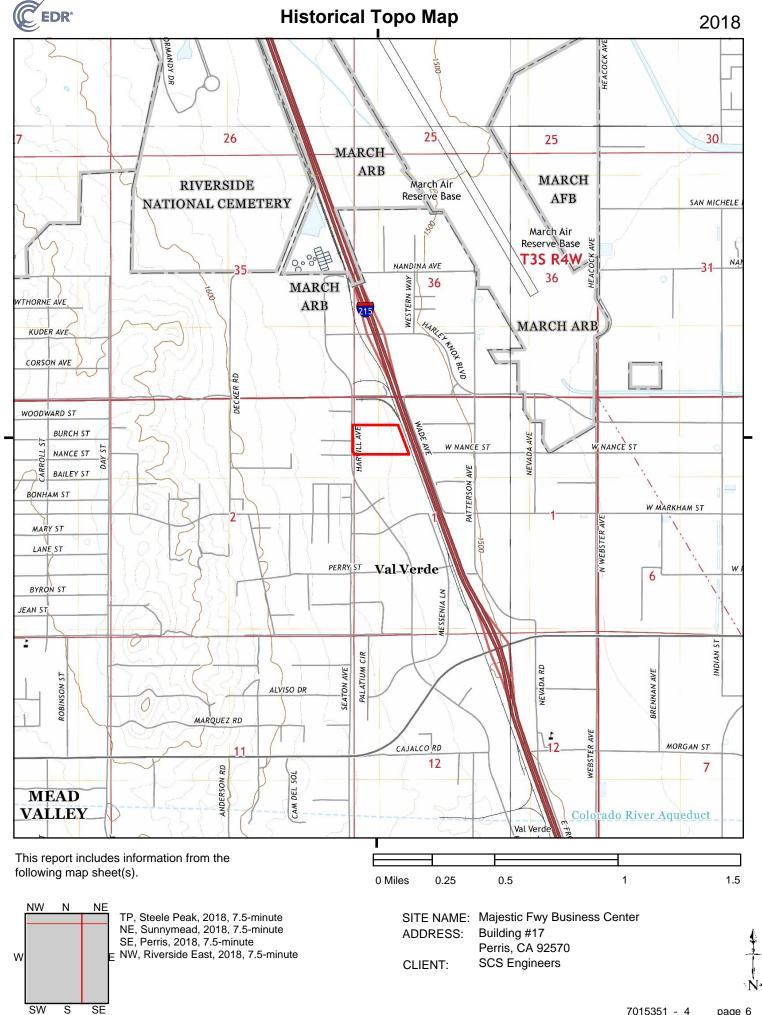


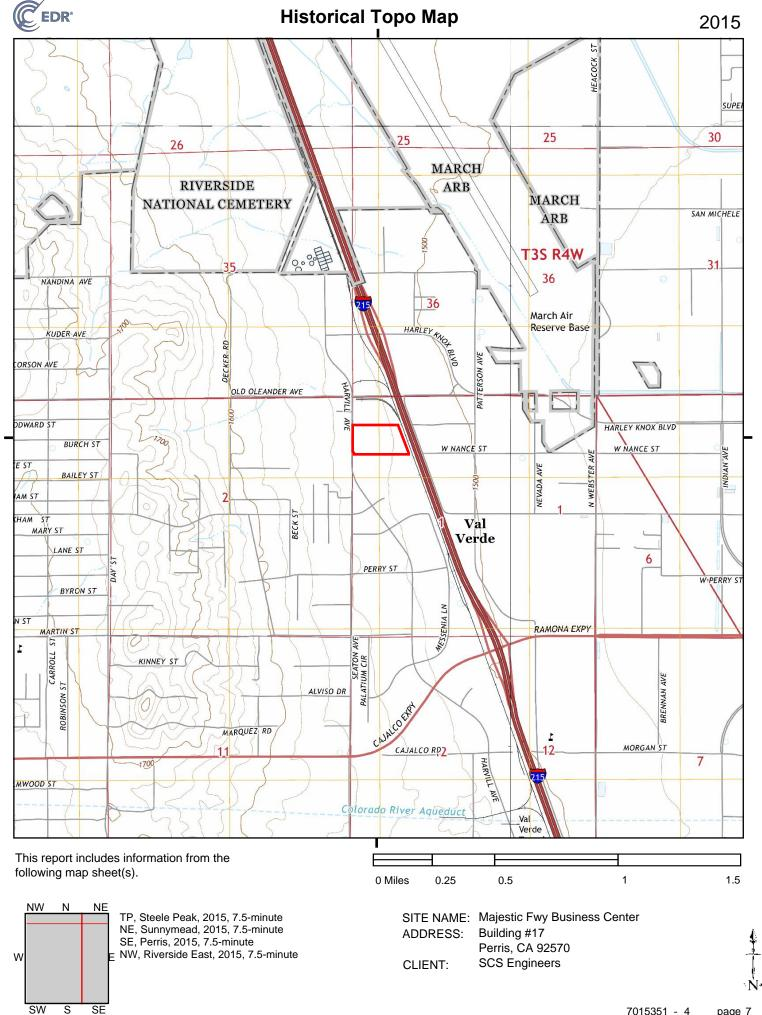
Riverside 1942 15-minute, 62500 Aerial Photo Revised 1939

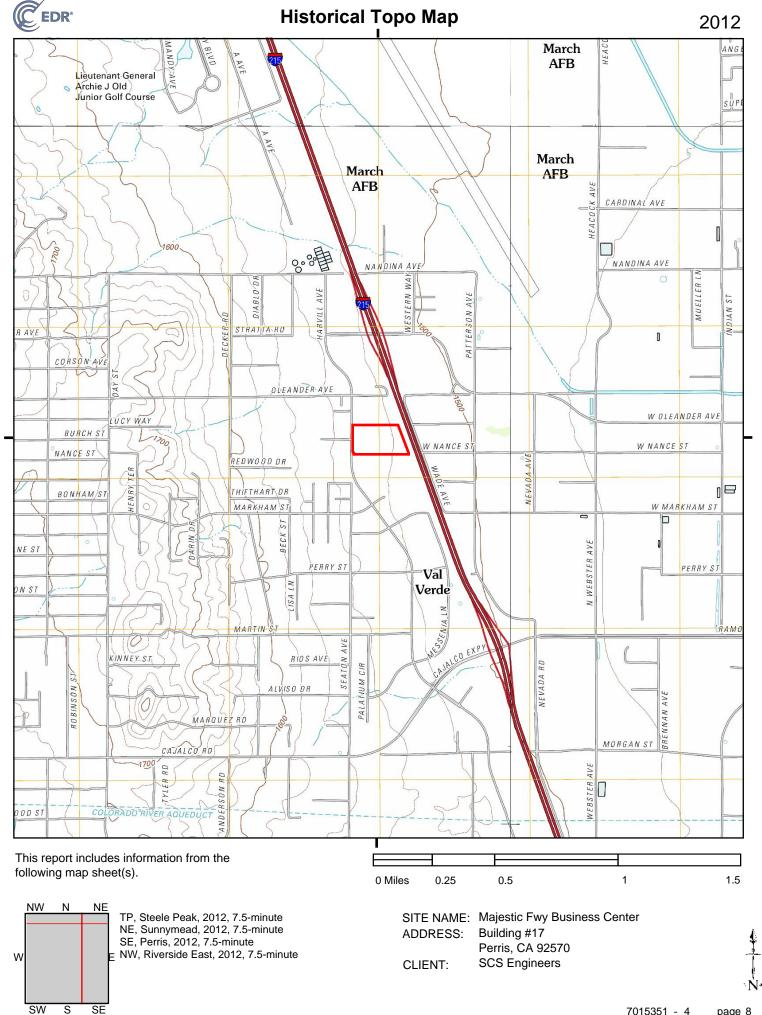
#### 1901 Source Sheets

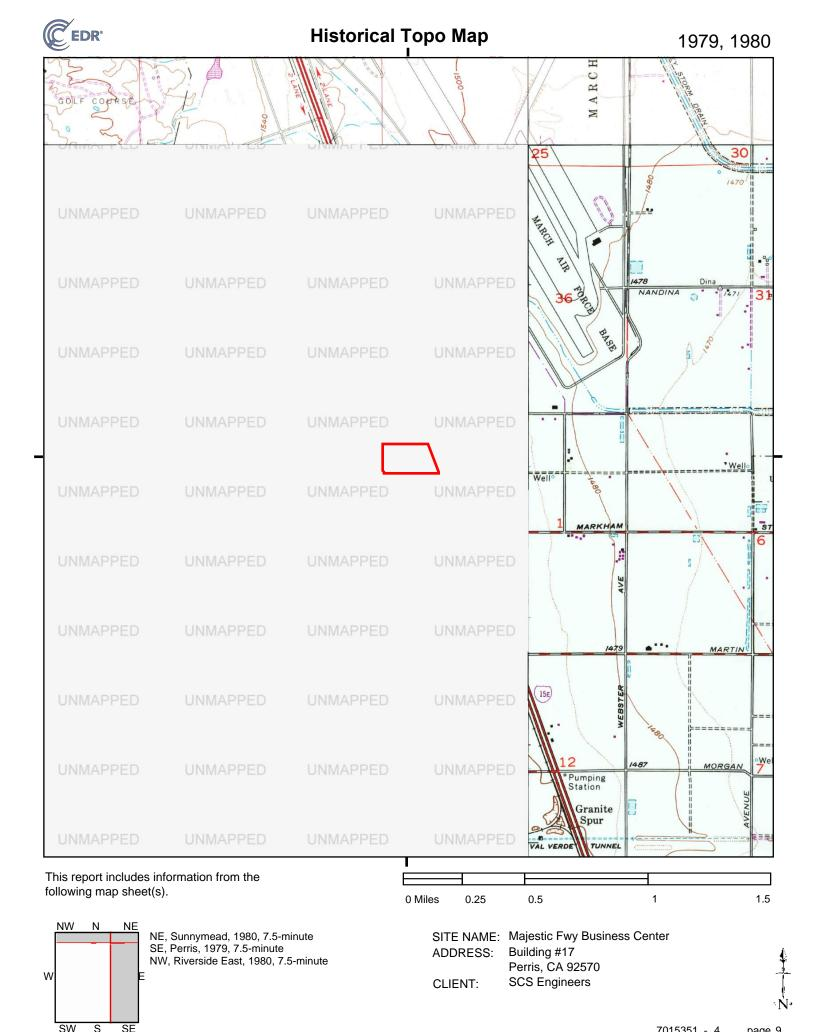


Riverside 1901 15-minute, 62500



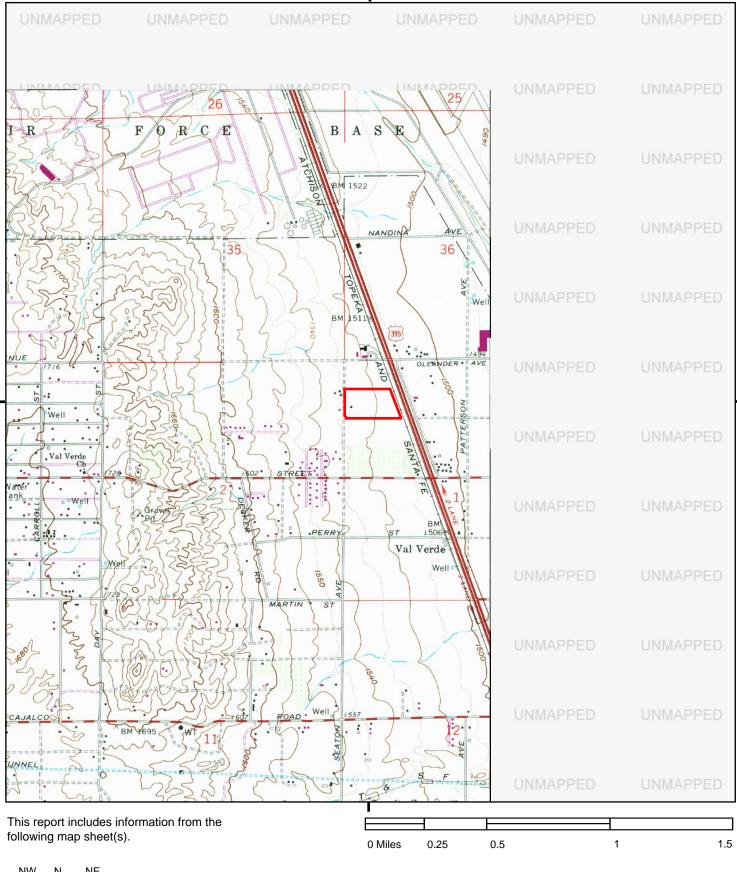


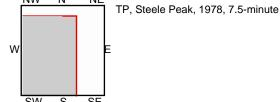






# **Historical Topo Map**





SITE NAME: Majestic Fwy Business Center

ADDRESS: Building #17

Perris, CA 92570

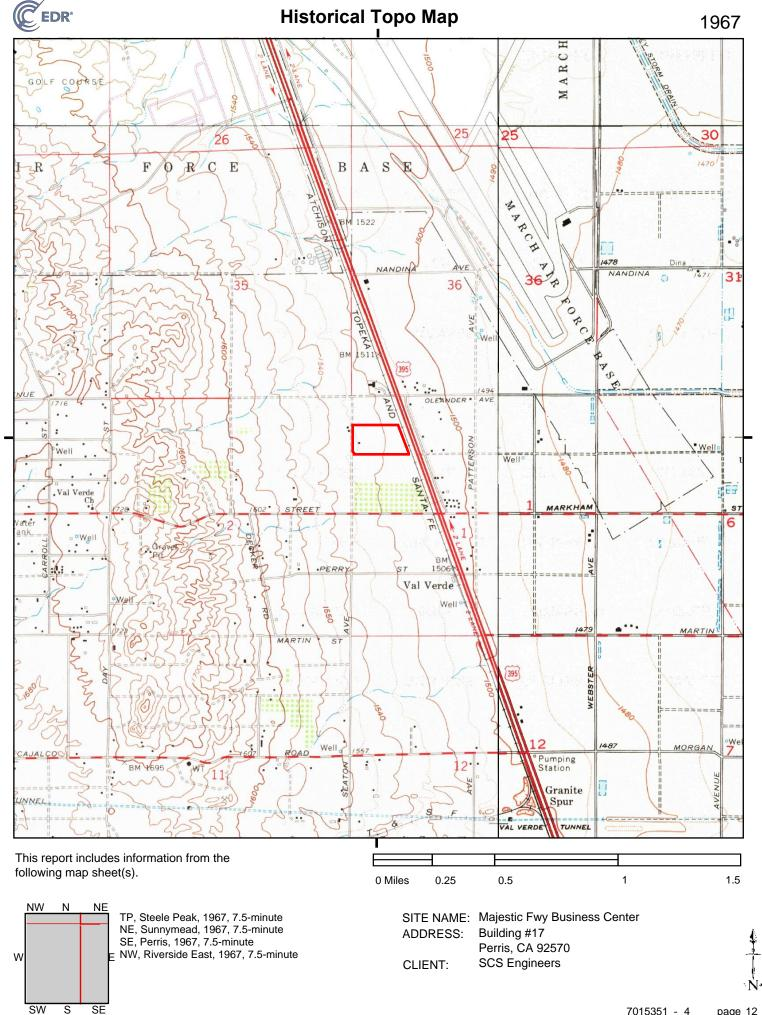
CLIENT: SCS Engineers

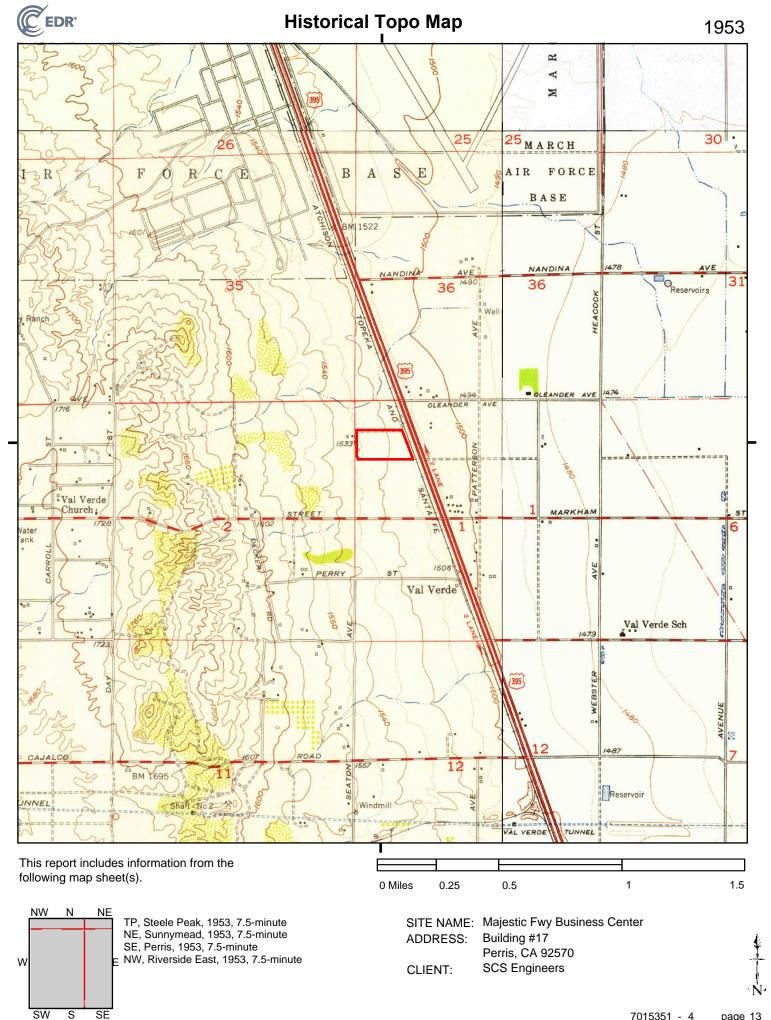


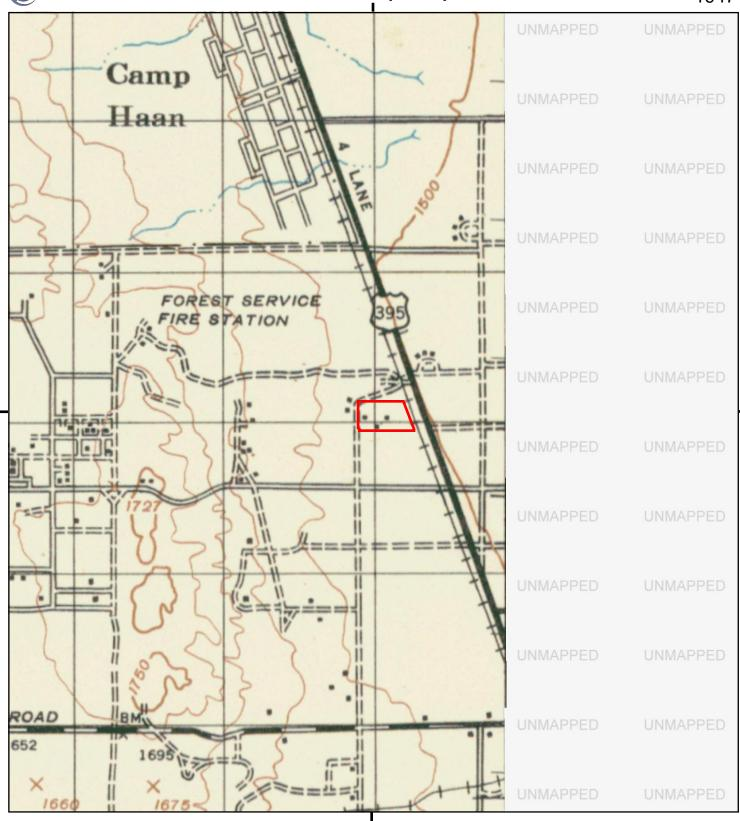
W

SCS Engineers

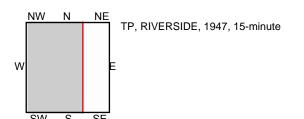
CLIENT:







This report includes information from the following map sheet(s).



0 Miles 0.25 0.5 1 1.5

SITE NAME: Majestic Fwy Business Center

ADDRESS: Building #17

Perris, CA 92570

CLIENT: SCS Engineers

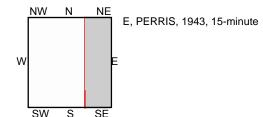





# Historical Topo Map

	ACOCK	UNMAPPED	UNMAPPED	UNMAPPED	UNMAPPED
	HE	UNMAPPED	UNMAPPED	UNMAPPED	UNMAPPED
INDIAN		UNMAPPED	UNMAPPED	UNMAPPED	UNMAPPED
	r====	UNMAPPED	UNMAPPED	UNMAPPED	UNMAPPED
		UNMAPPED	UNMAPPED	UNMAPPED	UNMAPPED
#===== <u>#</u>	====	UNMAPPED	UNMAPPED	UNMAPPED	UNMAPPED
}======{     	======	UNMAPPED	UNMAPPED	UNMAPPED	UNMAPPED
		UNMAPPED	UNMAPPED	UNMAPPED	UNMAPPED
Val Verde Seh	}	UNMAPPED	UNMAPPED	UNMAPPED	UNMAPPED
BM	15000	UNMAPPED	UNMAPPED	UNMAPPED	UNMAPPED
× 1467	1:	UNMAPPED	UNMAPPED	UNMAPPED	UNMAPPED
	A STATE	UNMAPPED	UNMAPPED	UNMAPPED	UNMAPPED

This report includes information from the following map sheet(s).





SITE NAME: Majestic Fwy Business Center

ADDRESS: Building #17

Perris, CA 92570

CLIENT: SCS Engineers



SCS Engineers

CLIENT:

· N ·

Perris, CA 92570 SCS Engineers

CLIENT:

# **Majestic Fwy Business Center**

Building #17

Perris, CA 92570

Inquiry Number: 7015351.8

June 11, 2022

# The EDR Aerial Photo Decade Package



# **EDR Aerial Photo Decade Package**

06/11/22

Site Name: Client Name:

Majestic Fwy Business Center SCS Engineers

Building #17 3900 Kilroy Airport Way
Perris, CA 92570 Long Beach, CA 90806
EDR Inquiry # 7015351.8 Contact: Kim Braun



Environmental Data Resources, Inc. (EDR) Aerial Photo Decade Package is a screening tool designed to assist environmental professionals in evaluating potential liability on a target property resulting from past activities. EDR's professional researchers provide digitally reproduced historical aerial photographs, and when available, provide one photo per decade.

#### Search Results:

<u>Year</u>	<u>Scale</u>	<u>Details</u>	Source
2016	1"=500'	Flight Year: 2016	USDA/NAIP
2012	1"=500'	Flight Year: 2012	USDA/NAIP
2009	1"=500'	Flight Year: 2009	USDA/NAIP
2006	1"=500'	Flight Year: 2006	USDA/NAIP
2002	1"=500'	Acquisition Date: January 01, 2002	USGS/DOQQ
1994	1"=500'	Acquisition Date: January 01, 1994	USGS/DOQQ
1990	1"=500'	Flight Date: September 06, 1990	USDA
1989	1"=500'	Flight Date: August 15, 1989	USDA
1985	1"=500'	Flight Date: July 28, 1985	USDA
1978	1"=500'	Flight Date: September 20, 1978	USDA
1967	1"=500'	Flight Date: May 15, 1967	USDA
1961	1"=500'	Flight Date: June 14, 1961	USDA
1959	1"=500'	Flight Date: October 15, 1959	USDA
1953	1"=500'	Flight Date: September 22, 1953	USDA
1949	1"=500'	Flight Date: May 06, 1949	USDA
1938	1"=500'	Flight Date: June 14, 1938	USDA

When delivered electronically by EDR, the aerial photo images included with this report are for ONE TIME USE ONLY. Further reproduction of these aerial photo images is prohibited without permission from EDR. For more information contact your EDR Account Executive.

#### **Disclaimer - Copyright and Trademark Notice**

This Report contains certain information obtained from a variety of public and other sources reasonably available to Environmental Data Resources, Inc. It cannot be concluded from this Report that coverage information for the target and surrounding properties does not exist from other sources. NO WARRANTY EXPRESSED OR IMPLIED, IS MADE WHATSOEVER IN CONNECTION WITH THIS REPORT. ENVIRONMENTAL DATA RESOURCES, INC. SPECIFICALLY DISCLAIMS THE MAKING OF ANY SUCH WARRANTIES, INCLUDING WITHOUT LIMITATION, MERCHANTABILITY OR FITNESS FOR A PARTICULAR USE OR PURPOSE. ALL RISK IS ASSUMED BY THE USER. IN NO EVENT SHALL ENVIRONMENTAL DATA RESOURCES, INC. BE LIABLE TO ANYONE, WHETHER ARISING OUT OF ERRORS OR OMISSIONS, NEGLIGENCE, ACCIDENT OR ANY OTHER CAUSE, FOR ANY LOSS OF DAMAGE, INCLUDING, WITHOUT LIMITATION, SPECIAL, INCIDENTAL, CONSEQUENTIAL, OR EXEMPLARY DAMAGES. ANY LIABILITY ON THE PART OF ENVIRONMENTAL DATA RESOURCES, INC. IS STRICTLY LIMITED TO A REFUND OF THE AMOUNT PAID FOR THIS REPORT. Purchaser accepts this Report "AS IS". Any analyses, estimates, ratings, environmental risk levels or risk codes provided in this Report are provided for illustrative purposes only, and are not intended to provide, nor should they be interpreted as providing any facts regarding, or prediction or forecast of, any environmental risk for any property. Only a Phase I Environmental Site Assessment performed by an environmental professional can provide information regarding the environmental risk for any property. Additionally, the information provided in this Report is not to be construed as legal advice.


Copyright 2022 by Environmental Data Resources, Inc. All rights reserved. Reproduction in any media or format, in whole or in part, of any report or map of Environmental Data Resources, Inc., or its affiliates, is prohibited without prior written permission.

EDR and its logos (including Sanborn and Sanborn Map) are trademarks of Environmental Data Resources, Inc. or its affiliates. All other trademarks used herein are the property of their respective owners.

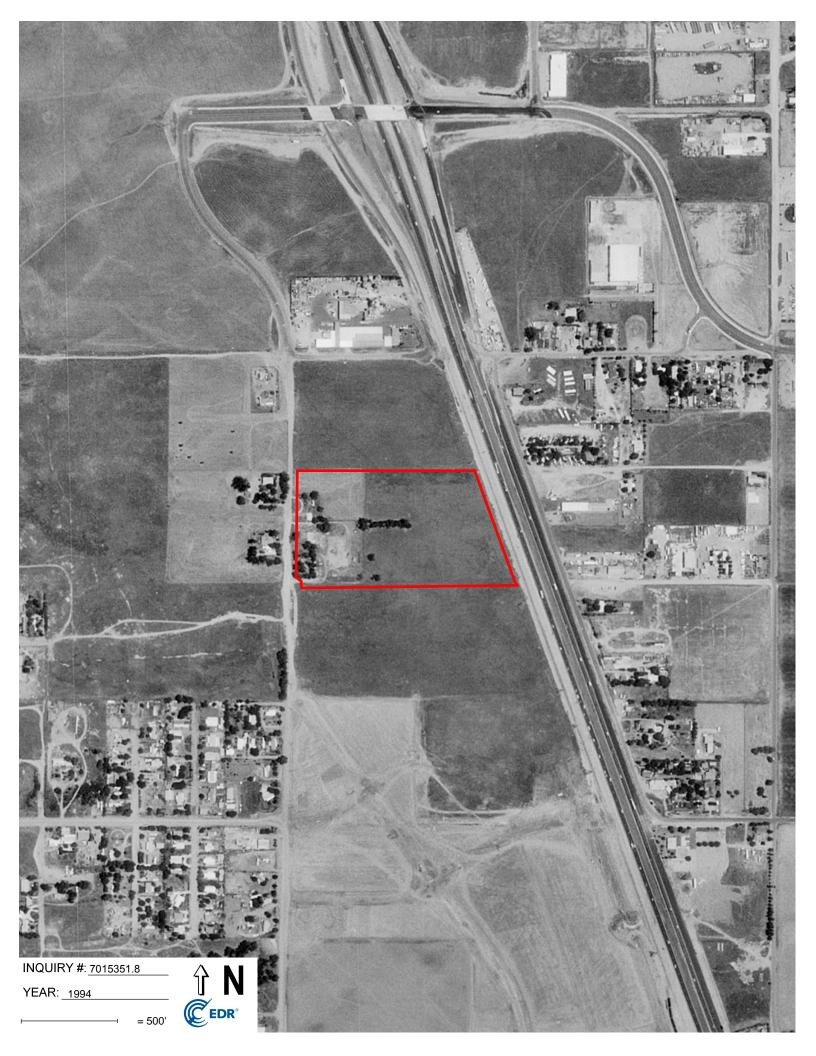


































6/30/22, 11:39 AM BZ265445

=	RiversideCountyCAProd	
Pe	ermit Number: BZ265445	
	Permit cannot be printed at this time. You do not have access to it.	
Pe	ermit Details ()   Tab Elements ()   Main Menu ()	
		^ (.multi-collapse)
•	Туре:	
	Building Historical - BZ - Old Build	
:	Status:	
	Final	
ļ	Project Name:	
	Applied Date:	
(	08/08/1975	
١	Issue Date:	
(	08/08/1975	
1	District:	
	N/A	
	Assigned To:	
	Expire Date:	
1	Finalized Date:	
(	03/19/1976	
ļ	Description:	

6/30/22, 11:40 AM BZH04990

=	RiversideCountyCAProd	
Pe	ermit Number: BZH04990	
	Permit cannot be printed at this time. You do not have access to it.	
Pe	ermit Details ()   Tab Elements ()   Main Menu ()	
		^ (.multi-collapse)
•	Туре:	
I	Building Historical - BZ - Old Build	
	Status:	
ı	Final	
ļ	Project Name:	
,	Applied Date:	
(	03/05/1976	
ı	Issue Date:	
(	03/05/1976	
ļ	District:	
ļ	N/A	
,	Assigned To:	
İ	Expire Date:	
ŀ	Finalized Date:	
(	03/09/1976	
ļ	Description:	

6/30/22, 11:40 AM BZ326994

<b>■</b> RiversideCountyCA	AProd		
Permit Number: BZ32	26994		
Permit cannot be	printed at this time. You do	not have access to it.	
Permit Details ()   Tab Elen	nents ()   Main Menu ()		
			^ (.multi-collapse)
Type:			
Building Historical - BZ	- Old Build		
Status:			
Final			
Project Name:			
Applied Date:			
03/10/1978			
Issue Date:			
03/10/1978			
District:			
N/A			
Assigned To:			
Expire Date:			
Finalized Date:			
06/25/1978			
Description:			

6/30/22, 11:41 AM BZ292589

<b>=</b>	RiversideCountyCAProd	
Perr	mit Number: BZ292589	
	Permit cannot be printed at this time. You do not have access to it.	
Perm	nit Details ()   Tab Elements ()   Main Menu ()	
		^ (.multi-collapse)
Тур	ре:	
Bu	uilding Historical - BZ - Old Build	
Sta	atus:	
Fin	nal	
Pro	oject Name:	
Ар	oplied Date:	
02	/10/1977	
lss	sue Date:	
02	/10/1977	
Dis	strict:	
N/	Ά	
As	signed To:	
Ex	pire Date:	
Fir	nalized Date:	
07	//18/1977	
De	escription:	

6/30/22, 11:41 AM BZA000382

RiversideCountyCAProd	
Permit Number: BZA000382	
Permit cannot be printed at this time. You do not have access to it.	
Permit Details ()   Tab Elements ()   Main Menu ()	
	↑ (.multi-collapse)
Type:	
Building Historical - BZ - Old Build	
Status:	
Final	
Project Name:	
Applied Date:	
04/05/1978	
Issue Date:	
04/05/1978	
District:	
N/A	
Assigned To:	
Expire Date:	
Finalized Date:	
04/11/1978	
Description:	

6/30/22, 11:41 AM BZ396015

=	RiversideCountyCAProd	
Pe	ermit Number: BZ396015	
	Permit cannot be printed at this time. You do not have access to it.	
Pe	ermit Details ()   Tab Elements ()   Main Menu ()	
		^ (.multi-collapse)
•	Type:	
	Building Historical - BZ - Old Build	
;	Status:	
	Final	
	Project Name:	
	Applied Date:	
(	05/14/1980	
	Issue Date:	
(	05/14/1980	
	District:	
	N/A	
	Assigned To:	
	Expire Date:	
	Finalized Date:	
	11/12/1980	
	Description:	

#### **Majestic Fwy Business Center**

Building #17 Perris, CA 92570

Inquiry Number: 7015351.5

June 15, 2022

# **The EDR-City Directory Image Report**



#### **TABLE OF CONTENTS**

#### **SECTION**

**Executive Summary** 

**Findings** 

**City Directory Images** 

Thank you for your business.

Please contact EDR at 1-800-352-0050 with any questions or comments.

#### **Disclaimer - Copyright and Trademark Notice**

This Report contains certain information obtained from a variety of public and other sources reasonably available to Environmental Data Resources, Inc. It cannot be concluded from this Report that coverage information for the target and surrounding properties does not exist from other sources. NO WARRANTY EXPRESSED OR IMPLIED, IS MADE WHATSOEVER IN CONNECTION WITH THIS REPORT. ENVIRONMENTAL DATA RESOURCES, INC. SPECIFICALLY DISCLAIMS THE MAKING OF ANY SUCH WARRANTIES, INCLUDING WITHOUT LIMITATION, MERCHANTABILITY OR FITNESS FOR A PARTICULAR USE OR PURPOSE. ALL RISK IS ASSUMED BY THE USER. IN NO EVENT SHALL ENVIRONMENTAL DATA RESOURCES, INC. BE LIABLE TO ANYONE, WHETHER ARISING OUT OF ERRORS OR OMISSIONS, NEGLIGENCE, ACCIDENT OR ANY OTHER CAUSE, FOR ANY LOSS OR DAMAGE, INCLUDING, WITHOUT LIMITATION, SPECIAL, INCIDENTAL, CONSEQUENTIAL, OR EXEMPLARY DAMAGES. ANY LIABILITY ON THE PART OF ENVIRONMENTAL DATA RESOURCES, INC. IS STRICTLY LIMITED TO A REFUND OF THE AMOUNT PAID FOR THIS REPORT. Purchaser accepts this Report "AS IS". Any analyses, estimates, ratings, environmental risk levels or risk codes provided in this Report are provided for illustrative purposes only, and are not intended to provide, nor should they be interpreted as providing any facts regarding, or prediction orforecast of, any environmental risk for any property. Only a Phase I Environmental Site Assessment performed by an environmental professional can provide information regarding the environmental risk for any property. Additionally, the information provided in this Report is not to be construed as legal advice.

Copyright 2020 by Environmental Data Resources, Inc. All rights reserved. Reproduction in any media or format, in whole or in part, of any report or map of Environmental Data Resources, Inc. or its affiliates is prohibited without prior written permission.

EDR and its logos (including Sanborn and Sanborn Map) are trademarks of Environmental Data Resources, Inc. or its affiliates. All other trademarks used herein are the property of their respective owners.

#### **EXECUTIVE SUMMARY**

#### **DESCRIPTION**

Environmental Data Resources, Inc.'s (EDR) City Directory Report is a screening tool designed to assist environmental professionals in evaluating potential liability on a target property resulting from past activities. EDR's City Directory Report includes a search of available city directory data at 5 year intervals.

#### **RECORD SOURCES**

EDR's Digital Archive combines historical directory listings from sources such as Cole Information and Dun & Brad street. These standard sources of property information complement and enhance each other to provide a more comprehensive report.

EDR is licensed to reproduce certain City Directory works by the copyright holders of those works. The purchaser of this EDR City Directory Report may include it in report(s) delivered to a customer. Reproduction of City Directories without permission of the publisher or licensed vendor may be a violation of copyright.



#### **RESEARCH SUMMARY**

The following research sources were consulted in the preparation of this report. A check mark indicates where information was identified in the source and provided in this report.

<u>Year</u>	Target Street	Cross Street	<u>Source</u>
2017		$\overline{\checkmark}$	EDR Digital Archive
2014		$\overline{\checkmark}$	EDR Digital Archive
2010		$\overline{\checkmark}$	EDR Digital Archive
2005		$\overline{\checkmark}$	EDR Digital Archive
2000		$\overline{\checkmark}$	EDR Digital Archive
1995		$\overline{\checkmark}$	EDR Digital Archive
1992		$\overline{\checkmark}$	EDR Digital Archive
1990		$\overline{\checkmark}$	Haines Criss-Cross Directory
1985		$\overline{\checkmark}$	Haines Criss-Cross Directory
1980		$\overline{\checkmark}$	Haines Criss-Cross Directory
1976		$\overline{\checkmark}$	Haines Criss-Cross Directory
1971			Haines Criss-Cross Directory

#### **FINDINGS**

#### TARGET PROPERTY STREET

Building #17 Perris, CA 92570

No Addresses Found

7015351-5 Page 2

#### **FINDINGS**

#### **CROSS STREETS**

<u>Year</u>	CD Image	<u>Source</u>	
HARVILL AVE			
2017	ng A1	EDD Digital Arabiya	
2017	pg. A1 pg. A3	EDR Digital Archive  EDR Digital Archive	
2014	pg. A5	EDR Digital Archive	
2010	pg. A7	EDR Digital Archive	
2000	pg.A	EDR Digital Archive	Target and Adjoining not listed in Source
1995	-	EDR Digital Archive	Target and Adjoining not listed in Source
1993	-	EDR Digital Archive	Target and Adjoining not listed in Source
1992	-	Haines Criss-Cross Directory	Street not listed in Source
1985	-	Haines Criss-Cross Directory	Street not listed in Source
1980		Haines Criss-Cross Directory	Street not listed in Source
1976	-	Haines Criss-Cross Directory	Street not listed in Source
1970	-	Haines Criss-Cross Directory	Street not listed in Source
1971		Traines Chas-Cross Dilectory	Street not hated in Source
<u>SEATON AVE</u>			
2017	pg.A2	EDR Digital Archive	
2014	pg. <del>A4</del>	EDR Digital Archive	
2010	pg.A6	EDR Digital Archive	
2005	pg. A8	EDR Digital Archive	
2000	pg. A9	EDR Digital Archive	
1995	pg. A10	EDR Digital Archive	
1992	pg.A11	EDR Digital Archive	
1990	pg. A12	Haines Criss-Cross Directory	
1990	pg. A13	Haines Criss-Cross Directory	
1985	pg. A14	Haines Criss-Cross Directory	
1980	pg. A15	Haines Criss-Cross Directory	
1976	pg. A16	Haines Criss-Cross Directory	
1971	-	Haines Criss-Cross Directory	Street not listed in Source

7015351-5 Page 3



### HARVILL AVE 2017

17789	MENASHA CORPORATION
18310	AMERICAS TIRE
19052	UNIVERSAL SPECIALTY VECHICLE
19248	76
	CIRCLE K
	EL MUCHACHO ALEGRE
	JACK IN THE BOX
20281	STEARNS PRODUCTS
21366	ALL STARS SKILLS FACILITY INC
	CHUTE SYSTEMS
21414	A & S INSTALLATIONS INC
	CROSSFIT PERRIS
	WEST COAST MARINE INTERIORS LLC
21446	CARTIER CONSTRUCTION
	CARTIER CONSTRUCTION MOBILE HOME & R
	MENDOZA, ANNETTE
	MPIRE FASTENERS
	VARNER CONSTRUCTION
21462	SWEDISH SPEED

18240	,
18399	PERALEZ, LORI A
18431	RAYMOND, KEN D
18605	MAGALLON, SANDRA
18775	SANDOVAL, AGUSTIN U
18795	PADILLA, MARIA
18890	DESIGNER SASH & DOOR
18916	UNIVERSAL WASTE SYSTEMS INC
	WHITE HOUSE SANITATION
	WHITE HOUSE SEPTIC TANK PUMPING & SP
19081	RAMIREZ, FRANCISCO
19091	VANOEL, JASON J
19101	BORNT, JAMES F
19111	ZACARIAS, BASILIO
19165	VELO, LORENA
19195	EZ TAX BOOKEEPING
	FLORES, JUVENAL
19201	SILVA, MANUEL L
19249	HOROWITZ, MIMI
	WARNER WATER WORKS
19355	FUERSTENBERG, CARLOTTA A
19580	GUEVARA, RAYMUNDO
19600	PEREZ, SONIA
19701	PEREZ, RUBEN J
19991	ALPHA OWENS CORNING
	AOC LLC

### HARVILL AVE 2014

19052	UNIVERSAL SPECIALTY VEHICLE
19248	JOE 76 & CIRCLE K
	MI RANCHO TACOS & PIZZA
20281	STEARNS PRODUCTS
20343	PREMIER LAMINATING
21366	ALL STARS SKILLS FACILITY INC
	CHUTE SYSTEMS
21382	OCCUPANT UNKNOWN,
21398	OCCUPANT UNKNOWN,
21414	ATLAS D CONSOLIDATED INC
	OCCUPANT UNKNOWN,
21446	CARTIER CONSTRUCTION
	MENDOZA, ANNETTE
	MPIRE FASTENERS
	VARNER CONSTRUCTION
21462	RIVERSIDE PAINT CO
	SWEDISH SPEED
21478	OCCUPANT UNKNOWN.

	,
18399	,
18431	,
18463	TODOROVITCH, JIM
18605	MAGALLON, SANDRA
18775	SANDOVAL, AGUSTIN U
18795	PADILLA, MARIA
18890	DESIGNER SASH & DOOR
18901	OCCUPANT UNKNOWN,
18910	INCE, GINNY
18916	UNIVERSAL WASTE SYSTEMS INC
	WHITE HOUSE SANITATION
	WHITE HOUSE SEPTIC TANK PUMPING & SP
19081	RAMIREZ, FRANCISCO
19091	VANOEL, JASON J
19101	BORNT, JAMES F
19111	ZACARIAS, BASILIO
19121	LIERENA, FRANCES M
19165	AGUIRRE, ARMANDO
19195	EZ TAX BOOKEEPING
	OCCUPANT UNKNOWN,
19201	SILVA, MANUEL L
19249	OCCUPANT UNKNOWN,
	WARNER WATER WORKS
19351	OCCUPANT UNKNOWN,
19355	FUERSTENBERG, CARLOTTA A
19600	PEREZ, SONIA
19641	TREVINO, PAZ
19683	PORRAS, JAMES
19691	DEALBA, MAYRA
19701	PEREZ, RUBEN J
19783	OCCUPANT UNKNOWN,
19865	PHAM, NGOC D
19991	AOC LLC

HARVILL AVE 2010

19052 UNIVERSAL SPECIALTY VEHICLE
19248 CIRCLE K
JACK IN THE BOX
MI RANCHO TACOS & PIZZA
20281 STEARNS PRODUCTS
20343 PREMIER LAMINATING

18240	WILSON, SANDRA M
18391	MARTINEZ, PETE G
18399	•
18431	RAYMOND, KEN
18463	TODOROVITCH, JIM G
18775	SANDOVAL, AGUSTIN U
18795	PADILLA, MARIA
18890	
18901	,
18910	INCE, GINNY
19053	SMITH, FLETCHER E
19081	MAGANA, REYNALDO C
19083	SMITH, JIMMIE L
19091	
19101	BORNT, JAMES F
19111	ZACARIAS, BASILIO
19121	OCCUPANT UNKNOWN,
19165	OCCUPANT UNKNOWN,
19195	ZELEDON, GILMA
19201	SILVA, MANUEL L
19249	KELLEY, ERIC J
19351	TRUJILLO, WAYNE S
19355	FUERSTENBERG, CARLOTTA
19580	GUEVARA, ULISES
19600	PEREZ, SONIA
19641	TREVINO, PAZ
19654	OCCUPANT UNKNOWN,
19683	OCCUPANT UNKNOWN,
19691	DEALBA, MAYRA
19701	PEREZ, JOSHUA
19783	PLUMMER BROTHERS & FAMILY
	ROGERS, ANGEL
19991	AOCLLC

#### HARVILL AVE 2005

17800 AUCTION CO
19248 JOE 76 & CIRCLE K
20281 REO METAL FABRICATORS INC
REO MOBILE SYSTEMS
20343 PREMIER LAMINATING SERVICES INC

10101	DUOGELL CAMELLE
18131	•
18221	JONES, ROBERT E
18391	MARTINEZ, PETE G
18399	HUFF, HARRY
18431	RAYMOND, KEN A
18463	TODOROVITCH, JIM A
18605	OCCUPANT UNKNOWN,
18775	SANDOVAL, AGUSTIN U
18795	PADILLA, MARIA
18890	DESIGNER SASH & DOOR
18901	OCCUPANT UNKNOWN,
18910	INCE, GINNY
18916	WHITE HO ANITATION
	WHITE HO EPTIC TANK PUMPING & SPEED
19053	SMITH, JIMMIE L
19081	HARTMAN, JAY L
19091	HURTADO, DEBBIE A
19101	BORNT, JAMES F
19111	CORTEZ, JOE M
19121	PEDREGON, ROBERT
19165	OCCUPANT UNKNOWN,
19195	- /
19201	
19249	OCCUPANT UNKNOWN,
	WARNER WATER WORKS INC
19351	MINARCIN, PHYLLIS J
19355	FUERSTENBERG, CARLOTTA
19580	OCCUPANT UNKNOWN,
19641	OCCUPANT UNKNOWN,
19654	OCCUPANT UNKNOWN,
19691	OCCUPANT UNKNOWN,
19701	OCCUPANT UNKNOWN,
19783	PLUMMER, GILBERT
19865	PLUMMER, GILBERT
19991	ALPHA CORP OF TENNSS
	AOC LLC

18221	JONES, EARL
18240	WILSON, SANDRA
18391	MARTINEZ, PETE G
18399	HUFF, HARRY
18431	OCCUPANT UNKNOWN,
18445	OCCUPANT UNKNOWN,
18463	BUSTAMANTE, EMILIO
19053	SMITH, JIMMY
	TYLER, WILLIE
19081	MALINOSKY, JOSEPH R
19091	OCCUPANT UNKNOWN,
19101	BORNT, ALICIA
19111	CORTEZ, JOE
19121	PEDREGON, ROBERT
19165	OCCUPANT UNKNOWN,
19201	SILVA, MANUEL
19351	PECK, PHYLLIS J
19355	FUERSTENBERG, C
19580	VILLEGAS, MARIA
19600	GEORGE, T
19641	OCCUPANT UNKNOWN,
19654	KRETZSCHMAR, HANS
19991	ALPHA OWENS CORNING LLC

18131	PORTER, ODESSA
18240	PASILLAS, MIKE
18391	MARTINEZ, ABELINA S
18399	HUFF, HARRY
18445	CORY, DEAN R
18463	BOYD, WILLIE
18890	DESIGNER SASH & DOOR SYSTEMS
18901	STEINER CONSTRUCTION
19019	VANOEL, JERRIE
19053	SMITH, JIMMY
19081	OCCUPANT UNKNOWNN
19091	OCCUPANT UNKNOWNN
19101	OCCUPANT UNKNOWNN
19121	MOYA, M H
19165	KYLES, JOHN
19201	OCCUPANT UNKNOWNN
19249	ROSALES, ROBERTO
19351	OCCUPANT UNKNOWNN
19355	FUERSTENBERG, C
19580	GUEVARA, ROSA
19600	OCCUPANT UNKNOWNN
19641	OCCUPANT UNKNOWNN
19654	KRETZSCHMAR, HANS
19671	BARCENA, DAN J
19691	BARCENA, DAN
19701	MARAMBA, DANIEL
19783	PLUMMER, GILBERT
19991	ALPHA RESIN CORP

40404	DODTED ODECCA
18131	PORTER, ODESSA
18399	HUFF, HARRY
18445	CORY, DEAN R
18463	BOYD, WILLIE
18890	DESIGNER SSH&DR SYS
	OAK DOOR THE
18901	STEINER CONSTR
18916	PRICE ROOF&BLDG CO
19053	SMITH, JIMMY
19165	DOVENPORT, SHIRLEY
19201	HODDICK, AMY
19249	ROSALES, ROBERTO
19355	FUERSTENBERG, C
19580	MARTONI, JOSEPH A
19654	KRETZSCHMAR, HANS
19691	BARCENA, DAN
19701	MARAMBA, DANIEL
19783	PLUMMER, GILBERT
19991	ALPHA RESIN CORP

6 6		TON AV 92370 RRIS		
5		PORTER Odeasa	657-4563	
		JONES Earl	657-3551 653-4493	1
5	18240	*ATCHLEY TRUCKING RENFRO Debra	000	+0
0		VICKERY Shelley	657-5302	6
0	18391	MARTINEZ Pete G	00	5
7		HUFF Harry	00	4
C		WILLIAMS Jay D	00	7
Н	18445	CORY Dean R	657-5557	
П	18463	PECK J D	657-1670	
		URENA Agustin S	00	4
		OROSCO Alfredo A	00	5
	18890	*DESIGNER SSHADR SYS		
		*OAK DOOR THE	657-5579	9
		RAMSEY Michael S	00	
3	18901		00	0
3	18966		00	6
9	19081		00	+0
3	10001	WILLIAMS Lloyd	943-3638	5
0	19091	JOHNSON H	657-8522	
ונ		JOHNSON N	657-8522	

Haines Criss-Cross Directory

1	SEATO	ON AV		92370 CONT	4.6
	19101	BORNT Jan	nes F	00	4
	19121	KENDALL R	osalie A	00	4
	19201	HODDICK C	atherine	657-9602	
		HODDICK K	enneth	657-9602	
	19249	JOHNSON .	James H	00	
	19351	XXXX		00	
	19355	FUERSTEN	BERG C	657-1004	9
	19399	*HOWARD E	NTRPRS	657-1666	
	19429	XXXX		00	
	19641	SANCHEZ F	Robert A	00	4
	19654	KRETZSCH	MAR Hans	657-3891	
	19691	BARCENA [	Dan	657-2668	
1	19701	MARAMBA	Danl	657-4253	
	19750	XXXX		00	
	19783	PLUMMER	Gilbert	657-8390	
		PLUMMER I	Maxine	657-8390	
1	19991	*ALPHA RES	IN CORP	657-5161	
	1	5 BUS	33 RES	3 NEW	

SEAT	ON AV 92370	PERRIS
18131	PORTER ODESSA	657-4563
18221	JONES EARL	657-3551 1
18240	ATCHLEY TRUCKING	653-4493 0
18399	XXXX	00
18431	LIVEZEY PAULINE A	657-2807 9
18445	CORY DEAN R	657-5557 7
18463	PECK J D	657-1670 0
18901	XXXX	00
19081	COWIE WM A	943-3638 +5
	WILLIAMS LLOYD V	943-3638 +5
19201	HODDICK KENNETH	657-9602 +5
19249	XXXX	00
19351	CRARY DENNIS	657-8211 +5
19399	HOWARD ENTRPRS	657-1666 9
19641	XXXX	00
19654	KRETZSCHMAR HANS	657-3891
19691	BARCENA DAN	657-2668
19701	MARAMBA DANL	657-4253
19750	HARPER MONROE H	657-0424 2
19783	PLUMMER GILBERT	657-8390 7
19991	ALPHA RESIN CORP	657-5161
*	3 BUS 18 RES	4 NEW

Haines Criss-Cross Directory

SEAT	ON AV 92370 F	PERRIS
18131	PORTER ODESSA	657-4563
18221	XXXX	00
18240★	ATCHLEY TRUCKING	653-4493+0
	MCKNIGHT MAUDE	653-9190+0
18399	ADAMS L MAY	657-4924 6
18431	LIVEZEY PAULINE A	657-2807 9
18445	CORY DEAN R	657-5557 7
18463	PECK J D	657-1670+0
19201	XXXX	00
19249	HERNANDEZ JOHN	657-8515+0
19399*	HOWARD ENTERPRISES	657-1666 9
19641	TOY ROBERT C	657-8769 9
19654	KRETZSCHMAR HANS	657-3891
19691	BARCENA DAN	657-2668 5
19701	MARAMBA DANL	657-4253 5
19783	PLUMMER GILBERT	657-8390 7
19991*	ALPHA RESIN CORP	657-5161 5
*	3 BUS 14 RES	4 NEW

## SEATON AVE 1976

5	SEATON AV 92370 PERR	IS
5	19783 PLUMMER GILBERT 19991*ALPHA RESIN CORP	

Majestic Fwy Business Center Building #17 Perris, CA 92570

Inquiry Number: 7015351.3

June 10, 2022

# **Certified Sanborn® Map Report**



## **Certified Sanborn® Map Report**

06/10/22

Site Name: Client Name:

Majestic Fwy Business Center SCS Engineers

Building #17 3900 Kilroy Airport Way
Perris, CA 92570 Long Beach, CA 90806
EDR Inquiry # 7015351.3 Contact: Kim Braun



The Sanborn Library has been searched by EDR and maps covering the target property location as provided by SCS Engineers were identified for the years listed below. The Sanborn Library is the largest, most complete collection of fire insurance maps. The collection includes maps from Sanborn, Bromley, Perris & Browne, Hopkins, Barlow, and others. Only Environmental Data Resources Inc. (EDR) is authorized to grant rights for commercial reproduction of maps by the Sanborn Library LLC, the copyright holder for the collection. Results can be authenticated by visiting www.edrnet.com/sanborn.

The Sanborn Library is continually enhanced with newly identified map archives. This report accesses all maps in the collection as of the day this report was generated.

#### Certified Sanborn Results:

Certification # F1A6-4080-89C4

PO# NA

**Project** 01222155.00 T4

#### **UNMAPPED PROPERTY**

This report certifies that the complete holdings of the Sanborn Library, LLC collection have been searched based on client supplied target property information, and fire insurance maps covering the target property were not found.



Sanborn® Library search results

Certification #: F1A6-4080-89C4

The Sanborn Library includes more than 1.2 million fire insurance maps from Sanborn, Bromley, Perris & Browne, Hopkins, Barlow and others which track historical property usage in approximately 12,000 American cities and towns. Collections searched:

✓ Library of Congress

University Publications of America

▼ EDR Private Collection

The Sanborn Library LLC Since 1866™

#### **Limited Permission To Make Copies**

SCS Engineers (the client) is permitted to make up to FIVE photocopies of this Sanborn Map transmittal and each fire insurance map accompanying this report solely for the limited use of its customer. No one other than the client is authorized to make copies. Upon request made directly to an EDR Account Executive, the client may be permitted to make a limited number of additional photocopies. This permission is conditioned upon compliance by the client, its customer and their agents with EDR's copyright policy; a copy of which is available upon request.

#### **Disclaimer - Copyright and Trademark Notice**

This Report contains certain information obtained from a variety of public and other sources reasonably available to Environmental Data Resources, Inc. It cannot be concluded from this Report that coverage information for the target and surrounding properties does not exist from other sources. NO WARRANTY EXPRESSED OR IMPLIED, IS MADE WHATSOEVER IN CONNECTION WITH THIS REPORT. ENVIRONMENTAL DATA RESOURCES, INC. SPECIFICALLY DISCLAIMS THE MAKING OF ANY SUCH WARRANTIES, INCLUDING WITHOUT LIMITATION, MERCHANTABILITY OR FITNESS FOR A PARTICULAR USE OR PURPOSE. ALL RISK IS ASSUMED BY THE USER. IN NO EVENT SHALL ENVIRONMENTAL DATA RESOURCES, INC. BE LIABLE TO ANYONE, WHETHER ARISING OUT OF ERRORS OR OMISSIONS, NEGLIGENCE, ACCIDENT OR ANY OTHER CAUSE, FOR ANY LOSS OF DAMAGE, INCLUDING, WITHOUT LIMITATION, SPECIAL, INCIDENTAL, CONSEQUENTIAL, OR EXEMPLARY DAMAGES. ANY LIABILITY ON THE PART OF ENVIRONMENTAL DATA RESOURCES, INC. IS STRICTLY LIMITED TO A REFUND OF THE AMOUNT PAID FOR THIS REPORT. Purchaser accepts this Report "AS IS". Any analyses, estimates, ratings, environmental risk levels or risk codes provided in this Report are provided for illustrative purposes only, and are not intended to provide, nor should they be interpreted as providing any facts regarding, or prediction or forecast of, any environmental risk for any property. Only a Phase I Environmental Site Assessment performed by an environmental professional can provide information regarding the environmental risk for any property. Additionally, the information provided in this Report is not to be construed as legal advice.

Copyright 2022 by Environmental Data Resources, Inc. All rights reserved. Reproduction in any media or format, in whole or in part, of any report or map of Environmental Data Resources, Inc., or its affiliates, is prohibited without prior written permission.

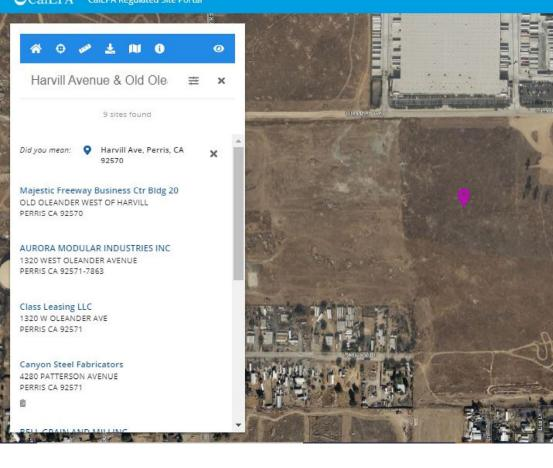
EDR and its logos (including Sanborn and Sanborn Map) are trademarks of Environmental Data Resources, Inc. or its affiliates. All other trademarks used herein are the property of their respective owners.

## Appendix D

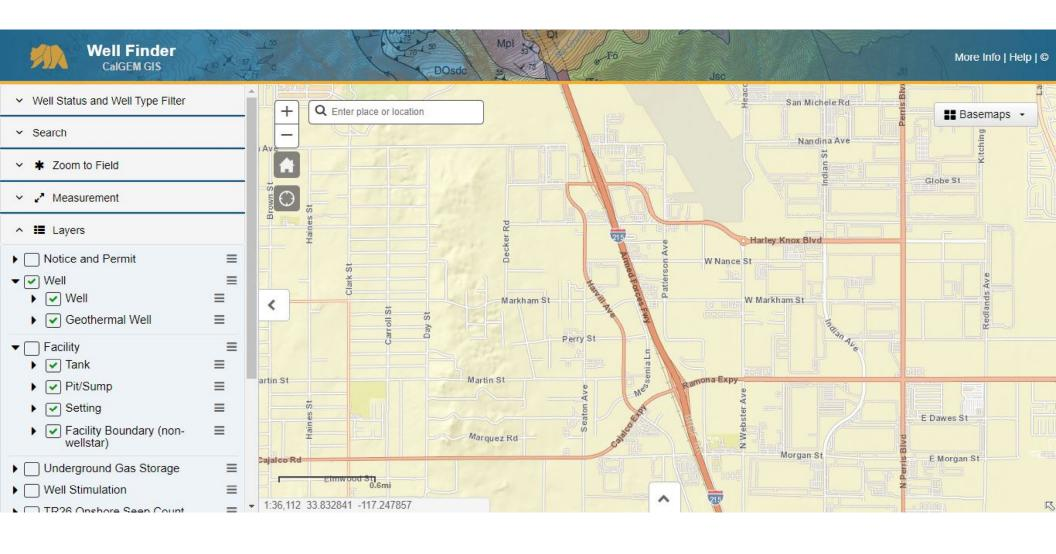
Previous Environmental Reports and Regulatory Agency Review Information



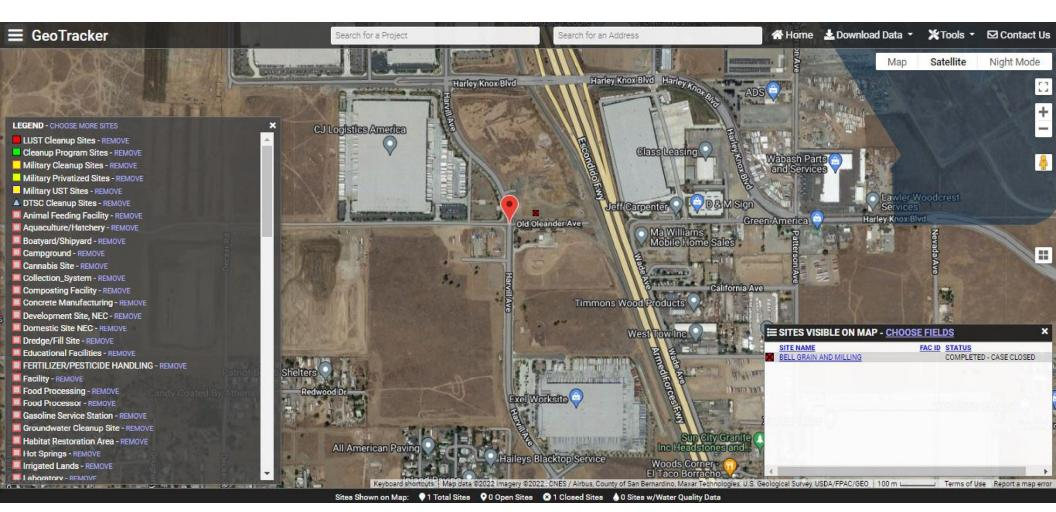
SCalEPA CalEPA Regulated Site Portal

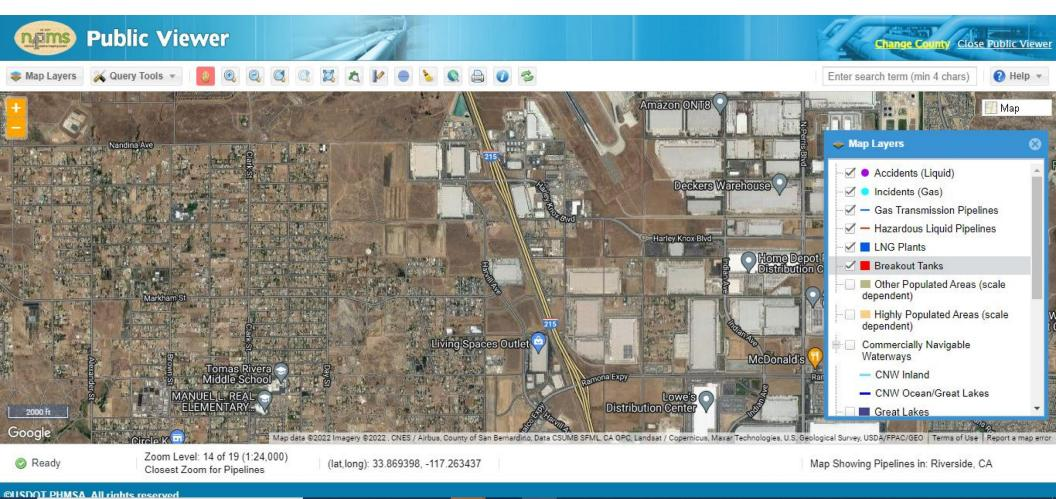












92539	2	0		3.6
92543	10	0		2.2
92544	23	0		1.8
92545	6	0		1.6
92546	1	0		1.2
92548	1	0		0.4
92549	9	2	22.2%	4.7
92551	4	0		1
92553	13	0		2.1
92555	7	1	14.3%	4.5
92556	1	0		2.6
92557	20	0		3.1
92561	3	0		1.2
92562	38	1	2.6%	17.1
92563	29	2	6.9%	17.2
92567	2	0		0
92570	5	0		1.7
92571	1	0		2.8
92582	9	2	22.2%	4.5
92583	13	0		2.3
92584	11	1	9.1%	5.1
92585	6	0		0.9
92586	12	0		1.9
92587	20	4	20.0%	9.6
92589	1	1	100.0%	47.2
92590	3	0		1.3
92591	13	0		1.5
92592	18	0		1.6
92595	12	0		3.3

## Appendix E

## **EDR Database Report**

**Majestic Fwy Business Center** 

Building #17 Perris, CA 92570

Inquiry Number: 07015351.2r

June 10, 2022

# The EDR Radius Map™ Report with GeoCheck®



6 Armstrong Road, 4th floor Shelton, CT 06484 Toll Free: 800.352.0050 www.edrnet.com

## **TABLE OF CONTENTS**

SECTION	PAGE
Executive Summary.	ES1
Overview Map.	<b>2</b>
Detail Map.	3
Map Findings Summary	4
Map Findings.	9
Orphan Summary.	118
Government Records Searched/Data Currency Tracking	GR-1
GEOCHECK ADDENDUM	
Physical Setting Source Addendum	A-1
Physical Setting Source Summary	A-2
Physical Setting SSURGO Soil Map.	A-5
Physical Setting Source Map.	A-17
Physical Setting Source Map Findings.	<b>A-19</b>
Physical Setting Source Records Searched	PSGR-1

**Thank you for your business.**Please contact EDR at 1-800-352-0050 with any questions or comments.

#### **Disclaimer - Copyright and Trademark Notice**

This Report contains certain information obtained from a variety of public and other sources reasonably available to Environmental Data Resources, Inc. It cannot be concluded from this Report that coverage information for the target and surrounding properties does not exist from other sources. NO WARRANTY EXPRESSED OR IMPLIED, IS MADE WHATSOEVER IN CONNECTION WITH THIS REPORT. ENVIRONMENTAL DATA RESOURCES, INC. SPECIFICALLY DISCLAIMS THE MAKING OF ANY SUCH WARRANTIES, INCLUDING WITHOUT LIMITATION, MERCHANTABILITY OR FITNESS FOR A PARTICULAR USE OR PURPOSE. ALL RISK IS ASSUMED BY THE USER. IN NO EVENT SHALL ENVIRONMENTAL DATA RESOURCES, INC. BE LIABLE TO ANYONE, WHETHER ARISING OUT OF ERRORS OR OMISSIONS, NEGLIGENCE, ACCIDENT OR ANY OTHER CAUSE, FOR ANY LOSS OF DAMAGE, INCLUDING, WITHOUT LIMITATION, SPECIAL, INCIDENTAL, CONSEQUENTIAL, OR EXEMPLARY DAMAGES. ANY LIABILITY ON THE PART OF ENVIRONMENTAL DATA RESOURCES, INC. IS STRICTLY LIMITED TO A REFUND OF THE AMOUNT PAID FOR THIS REPORT. Purchaser accepts this Report "AS IS". Any analyses, estimates, ratings, environmental risk levels or risk codes provided in this Report are provided for illustrative purposes only, and are not intended to provide, nor should they be interpreted as providing any facts regarding, or prediction or forecast of, any environmental risk for any property. Only a Phase I Environmental Site Assessment performed by an environmental professional can provide information regarding the environmental risk for any property. Additionally, the information provided in this Report is not to be construed as legal advice.

Copyright 2020 by Environmental Data Resources, Inc. All rights reserved. Reproduction in any media or format, in whole or in part, of any report or map of Environmental Data Resources, Inc., or its affiliates, is prohibited without prior written permission.

EDR and its logos (including Sanborn and Sanborn Map) are trademarks of Environmental Data Resources, Inc. or its affiliates. All other trademarks used herein are the property of their respective owners.

A search of available environmental records was conducted by Environmental Data Resources, Inc (EDR). The report was designed to assist parties seeking to meet the search requirements of EPA's Standards and Practices for All Appropriate Inquiries (40 CFR Part 312), the ASTM Standard Practice for Environmental Site Assessments (E1527-21), the ASTM Standard Practice for Environmental Site Assessments for Forestland or Rural Property (E 2247-16), the ASTM Standard Practice for Limited Environmental Due Diligence: Transaction Screen Process (E 1528-14) or custom requirements developed for the evaluation of environmental risk associated with a parcel of real estate.

#### TARGET PROPERTY INFORMATION

#### **ADDRESS**

BUILDING #17 PERRIS, CA 92570

#### **COORDINATES**

Latitude (North): 33.8563950 - 33<sup>51</sup> 23.02" Longitude (West): 117.2594680 - 117<sup>15</sup> 34.08"

Universal Tranverse Mercator: Zone 11 UTM X (Meters): 475997.9 UTM Y (Meters): 3746069.8

Elevation: 1525 ft. above sea level

#### USGS TOPOGRAPHIC MAP ASSOCIATED WITH TARGET PROPERTY

Target Property Map: 12015925 STEELE PEAK, CA

Version Date: 2018

Southeast Map: 12015907 PERRIS, CA

Version Date: 2018

#### **AERIAL PHOTOGRAPHY IN THIS REPORT**

Portions of Photo from: 20140603 Source: USDA

#### MAPPED SITES SUMMARY

Target Property Address: BUILDING #17 PERRIS, CA 92570

Click on Map ID to see full detail.

MAP ID	SITE NAME	ADDRESS	DATABASE ACRONYMS	RELATIVE ELEVATION	DIST (ft. & mi.) DIRECTION
Reg	MARCH ARB	ADDITEOU	DOD	Same	4985, 0.944, ENE
Reg	MARCH ARB		DOD	Same	2487, 0.471, ENE
Reg	MARCH AIR FORCE BASE	22 CSG/CC	NPL, SEMS, RCRA-LQG, US ENG CONTROLS, US INST.	Same	3005, 0.569, ENE
A1	AOC, LLC	18080 HARVILL AVE	CERS HAZ WASTE, HAZNET, CIWQS, CERS, HWTS	Higher	31, 0.006, WNW
A2	AOC LLC	18080 HARVILL AVE	RCRA NonGen / NLR	Higher	31, 0.006, WNW
3	WEST TOW INC	4615 WADE AVE	RCRA NonGen / NLR	Lower	330, 0.062, ESE
4	PERRIS CAMPER SHELL	4783 WADE AVE	EDR Hist Auto	Lower	444, 0.084, NE
5	BELL GRAIN AND MILLI	17971 HWY 215	LUST, Cortese, HIST CORTESE, CERS	Higher	703, 0.133, NNW
6	KNOX LOGISTICS VI, L	23120 OLEANDER AVENU	RCRA NonGen / NLR	Lower	749, 0.142, North
B7	ONSITE KRUSHING CO.	4517 WADE AVENUE	US MINES, ABANDONED MINES	Lower	756, 0.143, SE
B8	GARCIA JUAREZ CONSTR	4517 WADE AVE	AST	Lower	756, 0.143, SE
B9	GRFCO, INC.	4517 WADE AVE	CERS HAZ WASTE, CERS TANKS, HAZNET, CERS, HW	TS Lower	756, 0.143, SE
B10	GRFCO INC.	4517 WADE AVE	RCRA NonGen / NLR	Lower	756, 0.143, SE
C11	JEFF CARPENTER, INC	1380 W OLEANDER AVE	CERS HAZ WASTE, CERS TANKS, CERS	Lower	871, 0.165, NE
C12	JEFF CARPENTER, INC	1380 W OLEANDER AVE	AST	Lower	872, 0.165, NE
B13	HIGH REACH EQUIPMENT	4461 WADE AVE	RCRA NonGen / NLR	Lower	1013, 0.192, SE
14	NEW CINGULAR WIRELES	4441 WADE AVE	RCRA NonGen / NLR	Lower	1281, 0.243, SE
15	CAMP HAAN (J09CA0279	WEST AND NORTH OF TH	RESPONSE, ENVIROSTOR	Higher	4305, 0.815, NNW

#### TARGET PROPERTY SEARCH RESULTS

The target property was not listed in any of the databases searched by EDR.

#### **DATABASES WITH NO MAPPED SITES**

No mapped sites were found in EDR's search of available ("reasonably ascertainable ") government records either on the target property or within the search radius around the target property for the following databases:

#### STANDARD ENVIRONMENTAL RECORDS

Lists of Federal NPL (Superfund) sites

Proposed NPL	Proposed National Priority List Sites
NPL LIENS	Federal Superfund Liens
	·

#### Lists of Federal Delisted NPL sites

Delisted NPL..... National Priority List Deletions

#### Lists of Federal sites subject to CERCLA removals and CERCLA orders

FEDERAL FACILITY	Federal Facility Site Information listing
SEMS	Superfund Enterprise Management System

#### Lists of Federal CERCLA sites with NFRAP

SEMS-ARCHIVE..... Superfund Enterprise Management System Archive

#### Lists of Federal RCRA facilities undergoing Corrective Action

CORRACTS..... Corrective Action Report

#### Lists of Federal RCRA TSD facilities

RCRA-TSDF...... RCRA - Treatment, Storage and Disposal

#### Lists of Federal RCRA generators

RCRA-SQGRCRA - Small Quantity Generators RCRA-VSQGRCRA - Very Small Quantity Generators (Formerly Conditionally Exempt Small Quantity Generators)	
RCRA-VOQO RCRA - VEIV ƏHIƏLI QUAHLILIV GEHELALDIS (FUHHELIV CUHULUDIALIV EXEMIDL ƏHIƏLI QUA	antity
Generators)	

#### Federal institutional controls / engineering controls registries

LUCIS	Land Use Control Information System
US ENG CONTROLS	Engineering Controls Sites List

US INST CONTROLS...... Institutional Controls Sites List

Federal ERNS list

ERNS..... Emergency Response Notification System

Lists of state and tribal landfills and solid waste disposal facilities

SWF/LF..... Solid Waste Information System

Lists of state and tribal leaking storage tanks

INDIAN LUST..... Leaking Underground Storage Tanks on Indian Land

CPS-SLIC..... Statewide SLIC Cases

Lists of state and tribal registered storage tanks

FEMA UST...... Underground Storage Tank Listing

UST..... Active UST Facilities

INDIAN UST...... Underground Storage Tanks on Indian Land

Lists of state and tribal voluntary cleanup sites

VCP..... Voluntary Cleanup Program Properties

INDIAN VCP..... Voluntary Cleanup Priority Listing

Lists of state and tribal brownfield sites

BROWNFIELDS..... Considered Brownfieds Sites Listing

ADDITIONAL ENVIRONMENTAL RECORDS

Local Brownfield lists

US BROWNFIELDS..... A Listing of Brownfields Sites

Local Lists of Landfill / Solid Waste Disposal Sites

WMUDS/SWAT...... Waste Management Unit Database

SWRCY..... Recycler Database

HAULERS...... Registered Waste Tire Haulers Listing

INDIAN ODI...... Report on the Status of Open Dumps on Indian Lands

ODI...... Open Dump Inventory

DEBRIS REGION 9..... Torres Martinez Reservation Illegal Dump Site Locations

IHS OPEN DUMPS..... Open Dumps on Indian Land

Local Lists of Hazardous waste / Contaminated Sites

US HIST CDL..... Delisted National Clandestine Laboratory Register

HIST Cal-Sites..... Historical Calsites Database

SCH..... School Property Evaluation Program

US CDL...... National Clandestine Laboratory Register

#### Local Lists of Registered Storage Tanks

SWEEPS UST...... SWEEPS UST Listing

HIST UST..... Hazardous Substance Storage Container Database

CA FID UST..... Facility Inventory Database

#### Local Land Records

LIENS...... Environmental Liens Listing
LIENS 2...... CERCLA Lien Information
DEED....... Deed Restriction Listing

#### Records of Emergency Release Reports

HMIRS...... Hazardous Materials Information Reporting System CHMIRS..... California Hazardous Material Incident Report System

LDS......Land Disposal Sites Listing
MCS.....Military Cleanup Sites Listing
SPILLS 90.....SPILLS 90 data from FirstSearch

#### Other Ascertainable Records

FUDS..... Formerly Used Defense Sites

SCRD DRYCLEANERS...... State Coalition for Remediation of Drycleaners Listing

US FIN ASSUR..... Financial Assurance Information

EPA WATCH LIST..... EPA WATCH LIST

TSCA..... Toxic Substances Control Act

TRIS...... Toxic Chemical Release Inventory System

RAATS......RCRA Administrative Action Tracking System

ICIS...... Integrated Compliance Information System

FTTS......FIFŘA/ TSCA Tracking System - FIFŘA (Federal Insecticide, Fungicide, & Rodenticide

Act)/TSCA (Toxic Substances Control Act)

COAL ASH EPA..... Coal Combustion Residues Surface Impoundments List

PCB TRANSFORMER...... PCB Transformer Registration Database

RADINFO...... Radiation Information Database

HIST FTTS..... FIFRA/TSCA Tracking System Administrative Case Listing

DOT OPS..... Incident and Accident Data

CONSENT...... Superfund (CERCLA) Consent Decrees

INDIAN RESERV..... Indian Reservations

FUSRAP..... Formerly Utilized Sites Remedial Action Program

UMTRA..... Uranium Mill Tailings Sites

LEAD SMELTERS..... Lead Smelter Sites

US AIRS..... Aerometric Information Retrieval System Facility Subsystem

FINDS\_\_\_\_\_\_Facility Index System/Facility Registry System
DOCKET HWC\_\_\_\_\_\_Hazardous Waste Compliance Docket Listing

ECHO..... Enforcement & Compliance History Information

UXO..... Unexploded Ordnance Sites

FUELS PROGRAM..... EPA Fuels Program Registered Listing CA BOND EXP. PLAN...... Bond Expenditure Plan

DRYCLEANERS..... Cleaner Facilities

EMI..... Emissions Inventory Data ENF..... Enforcement Action Listing

Financial Assurance Information Listing

HAZNET..... Facility and Manifest Data

ICE.....ICE

HWP..... EnviroStor Permitted Facilities Listing

HWT...... Registered Hazardous Waste Transporter Database

MINES..... Mines Site Location Listing

MWMP..... Medical Waste Management Program Listing

NPDES...... NPDES Permits Listing

PEST LIC..... Pesticide Regulation Licenses Listing

PROC..... Certified Processors Database

Notify 65..... Proposition 65 Records

UIC...... UIC Listing

UIC GEO...... UIC GEO (GEOTRACKER) WASTEWATER PITS..... Oil Wastewater Pits Listing WDS..... Waste Discharge System

WIP..... Well Investigation Program Case List MILITARY PRIV SITES..... MILITARY PRIV SITES (GEOTRACKER)

PROJECT.....PROJECT (GEOTRACKER)

WDR...... Waste Discharge Requirements Listing CIWQS...... California Integrated Water Quality System

CERS..... CERS

NON-CASE INFO...... NON-CASE INFO (GEOTRACKER) OTHER OIL GAS..... OTHER OIL & GAS (GEOTRACKER) PROD WATER PONDS...... PROD WATER PONDS (GEOTRACKER) SAMPLING POINT..... SAMPLING POINT (GEOTRACKER) WELL STIM PROJ...... Well Stimulation Project (GEOTRACKER)

MINES MRDS..... Mineral Resources Data System HWTS\_\_\_\_\_ Hazardous Waste Tracking System

#### **EDR HIGH RISK HISTORICAL RECORDS**

#### **EDR Exclusive Records**

EDR MGP..... EDR Proprietary Manufactured Gas Plants

EDR Hist Cleaner EDR Exclusive Historical Cleaners

#### **EDR RECOVERED GOVERNMENT ARCHIVES**

#### Exclusive Recovered Govt. Archives

RGA LF...... Recovered Government Archive Solid Waste Facilities List

RGA LUST...... Recovered Government Archive Leaking Underground Storage Tank

#### **SURROUNDING SITES: SEARCH RESULTS**

Surrounding sites were identified in the following databases.

Elevations have been determined from the USGS Digital Elevation Model and should be evaluated on a relative (not an absolute) basis. Relative elevation information between sites of close proximity should be field verified. Sites with an elevation equal to or higher than the target property have been differentiated below from sites with an elevation lower than the target property.

Page numbers and map identification numbers refer to the EDR Radius Map report where detailed data on individual sites can be reviewed.

Sites listed in **bold italics** are in multiple databases.

Unmappable (orphan) sites are not considered in the foregoing analysis.

#### STANDARD ENVIRONMENTAL RECORDS

#### Lists of Federal NPL (Superfund) sites

NPL: Also known as Superfund, the National Priority List database is a subset of CERCLIS and identifies over 1,200 sites for priority cleanup under the Superfund program. The source of this database is the U.S. EPA.

A review of the NPL list, as provided by EDR, and dated 04/27/2022 has revealed that there is 1 NPL site within approximately 1 mile of the target property.

Equal/Higher Elevation	Address	Direction / Distance	Map ID	Page
MARCH AIR FORCE BASE	22 CSG/CC	ENE 1/2 - 1 (0.569 mi.)	0	9
Cerclis ID:: 902761				
EPA Id: CA4570024527				

#### Lists of state- and tribal (Superfund) equivalent sites

RESPONSE: Identifies confirmed release sites where DTSC is involved in remediation, either in a lead or oversight capacity. These confirmed release sites are generally high-priority and high potential risk.

A review of the RESPONSE list, as provided by EDR, has revealed that there is 1 RESPONSE site within approximately 1 mile of the target property.

Equal/Higher Elevation	Address	Direction / Distance	Map ID	Page
CAMP HAAN (J09CA0279	WEST AND NORTH OF TH	NNW 1/2 - 1 (0.815 mi.)	15	113
Database: RESPONSE, Date of Government Version: 01/24/2022				

Status: Inactive - Needs Evaluation

Facility Id: 71000062

#### Lists of state- and tribal hazardous waste facilities

ENVIROSTOR: The Department of Toxic Substances Control's (DTSC's) Site Mitigation and Brownfields Reuse Program's (SMBRP's) EnviroStor database identifies sites that have known contamination or sites for which there may be reasons to investigate further. The database includes the following site types: Federal Superfund sites (National Priorities List (NPL)); State Response, including Military Facilities and State Superfund; Voluntary Cleanup; and School sites. EnviroStor provides similar information to the information

that was available in CalSites, and provides additional site information, including, but not limited to, identification of formerly-contaminated properties that have been released for reuse, properties where environmental deed restrictions have been recorded to prevent inappropriate land uses, and risk characterization information that is used to assess potential impacts to public health and the environment at contaminated sites.

A review of the ENVIROSTOR list, as provided by EDR, and dated 01/24/2022 has revealed that there is 1 ENVIROSTOR site within approximately 1 mile of the target property.

Equal/Higher Elevation	Address	Direction / Distance	Map ID	Page
<b>CAMP HAAN (J09CA0279</b> Facility Id: 71000062	WEST AND NORTH OF TH	NNW 1/2 - 1 (0.815 mi.)	15	113

Status: Inactive - Needs Evaluation

#### Lists of state and tribal leaking storage tanks

LUST: Leaking Underground Storage Tank (LUST) Sites included in GeoTracker. GeoTracker is the Water Boards data management system for sites that impact, or have the potential to impact, water quality in California, with emphasis on groundwater.

A review of the LUST list, as provided by EDR, has revealed that there is 1 LUST site within approximately 0.5 miles of the target property.

Equal/Higher Elevation	Address	Direction / Distance	Map ID	Page
BELL GRAIN AND MILLI	17971 HWY 215	NNW 1/8 - 1/4 (0.133 mi.)	5	61

Database: LUST REG 8, Date of Government Version: 02/14/2005

Database: RIVERSIDE CO. LUST. Date of Government Version: 03/31/2022

Database: LUST, Date of Government Version: 05/23/2022

Status: Completed - Case Closed Facility Status: Case Closed

Facility Id: 90793 Global Id: T0606500208 Facility Status: 9 Global ID: T0606500208

#### Lists of state and tribal registered storage tanks

AST: A listing of aboveground storage tank petroleum storage tank locations.

A review of the AST list, as provided by EDR, has revealed that there are 2 AST sites within approximately 0.25 miles of the target property.

Lower Elevation	Address	Direction / Distance	Map ID	Page
GARCIA JUAREZ CONSTR Database: AST, Date of Government Ve	4517 WADE AVE rsion: 07/06/2016	SE 1/8 - 1/4 (0.143 mi.)	B8	74
JEFF CARPENTER, INC Database: AST, Date of Government Ve	1380 W OLEANDER AVE rsion: 07/06/2016	NE 1/8 - 1/4 (0.165 mi.)	C12	107

#### ADDITIONAL ENVIRONMENTAL RECORDS

#### Local Lists of Hazardous waste / Contaminated Sites

CERS HAZ WASTE: List of sites in the California Environmental Protection Agency (CalEPA) Regulated Site Portal which fall under the Hazardous Chemical Management, Hazardous Waste Onsite Treatment, Household Hazardous Waste Collection, Hazardous Waste Generator, and RCRA LQ HW Generator programs.

A review of the CERS HAZ WASTE list, as provided by EDR, and dated 01/18/2022 has revealed that there are 3 CERS HAZ WASTE sites within approximately 0.25 miles of the target property.

Equal/Higher Elevation	Address	Direction / Distance	Map ID	Page
AOC, LLC	18080 HARVILL AVE	WNW 0 - 1/8 (0.006 mi.)	A1	48
Lower Elevation	Address	Direction / Distance	Map ID	Page
GRFCO, INC.	4517 WADE AVE	SE 1/8 - 1/4 (0.143 mi.)	<b>B</b> 9	<i>7</i> 5
JEFF CARPENTER, INC	1380 W OLEANDER AVE	NE 1/8 - 1/4 (0.165 mi.)	C11	94

#### Local Lists of Registered Storage Tanks

CERS TANKS: List of sites in the California Environmental Protection Agency (CalEPA) Regulated Site Portal which fall under the Aboveground Petroleum Storage and Underground Storage Tank regulatory programs.

A review of the CERS TANKS list, as provided by EDR, and dated 01/18/2022 has revealed that there are 2 CERS TANKS sites within approximately 0.25 miles of the target property.

Lower Elevation	Address	<b>Direction / Distance</b>	Map ID	Page
GRFCO, INC.	4517 WADE AVE	SE 1/8 - 1/4 (0.143 mi.)	B9	<b>75</b>
JEFF CARPENTER. INC	1380 W OLEANDER AVE	NE 1/8 - 1/4 (0.165 mi.)	C11	94

#### Other Ascertainable Records

RCRA NonGen / NLR: RCRAInfo is EPA's comprehensive information system, providing access to data supporting the Resource Conservation and Recovery Act (RCRA) of 1976 and the Hazardous and Solid Waste Amendments (HSWA) of 1984. The database includes selective information on sites which generate, transport, store, treat and/or dispose of hazardous waste as defined by the Resource Conservation and Recovery Act (RCRA). Non-Generators do not presently generate hazardous waste.

A review of the RCRA NonGen / NLR list, as provided by EDR, and dated 02/28/2022 has revealed that there are 6 RCRA NonGen / NLR sites within approximately 0.25 miles of the target property.

Equal/Higher Elevation	Address	Direction / Distance	Map ID	Page
AOC LLC EPA ID:: CAL000343094	18080 HARVILL AVE	WNW 0 - 1/8 (0.006 mi.)	A2	55
Lower Elevation	Address	Direction / Distance	Map ID	Page
WEST TOW INC	4615 WADE AVE	ESE 0 - 1/8 (0.062 mi.)	3	58

EPA ID:: CAL000452698

KNOX LOGISTICS VI, L	23120 OLEANDER AVENU	N 1/8 - 1/4 (0.142 mi.)	6	64
GRFCO INC.	4517 WADE AVE	SE 1/8 - 1/4 (0.143 mi.)	B10	91
HIGH REACH EQUIPMENT	4461 WADE AVE	SE 1/8 - 1/4 (0.192 mi.)	B13	108
NEW CINGULAR WIRELES	4441 WADE AVE	SE 1/8 - 1/4 (0.243 mi.)	14	110
EPA ID:: CAL000442756				

DOD: Consists of federally owned or administered lands, administered by the Department of Defense, that have any area equal to or greater than 640 acres of the United States, Puerto Rico, and the U.S. Virgin Islands.

A review of the DOD list, as provided by EDR, and dated 06/07/2021 has revealed that there are 2 DOD sites within approximately 1 mile of the target property.

Equal/Higher Elevation	Address	<b>Direction / Distance</b>	Map ID	Page
MARCH ARB		ENE 1/2 - 1 (0.944 mi.)	0	9
MARCH ARB		ENE 1/4 - 1/2 (0.471 mi.)	0	9

ROD: Record of Decision. ROD documents mandate a permanent remedy at an NPL (Superfund) site containing technical and health information to aid the cleanup.

A review of the ROD list, as provided by EDR, and dated 04/27/2022 has revealed that there is 1 ROD site within approximately 1 mile of the target property.

Equal/Higher Elevation	Address	Direction / Distance	Map ID	Page
MARCH AIR FORCE BASE EPA ID:: CA4570024527	22 CSG/CC	ENE 1/2 - 1 (0.569 mi.)	0	9

US MINES: Mines Master Index File. The source of this database is the Dept. of Labor, Mine Safety and Health Administration.

A review of the US MINES list, as provided by EDR, has revealed that there is 1 US MINES site within approximately 0.25 miles of the target property.

Lower Elevation	Address	Direction / Distance	Map ID	Page
ONSITE KRUSHING CO.	4517 WADE AVENUE	SE 1/8 - 1/4 (0.143 mi.)	B7	67
Database: MINES VIOLATIONS, Da	ate of Government Version: 03/21/202	22		

ABANDONED MINES: An inventory of land and water impacted by past mining (primarily coal mining) is maintained by OSMRE to provide information needed to implement the Surface Mining Control and Reclamation Act of 1977 (SMCRA). The inventory contains information on the location, type, and extent of AML impacts, as well as, information on the cost associated with the reclamation of those problems. The inventory is based upon field surveys by State, Tribal, and OSMRE program officials. It is dynamic to the extent that it is modified as new problems are identified and existing problems are reclaimed.

A review of the ABANDONED MINES list, as provided by EDR, and dated 12/14/2021 has revealed that

there is 1 ABANDONED MINES site within approximately 0.25 miles of the target property.

Lower Elevation	Address	Direction / Distance	Map ID	Page
ONSITE KRUSHING CO.	4517 WADE AVENUE	SE 1/8 - 1/4 (0.143 mi.)	B7	67

Cortese: The sites for the list are designated by the State Water Resource Control Board (LUST), the Integrated Waste Board (SWF/LS), and the Department of Toxic Substances Control (Cal-Sites).

A review of the Cortese list, as provided by EDR, and dated 12/16/2021 has revealed that there is 1 Cortese site within approximately 0.5 miles of the target property.

Equal/Higher Elevation	Address	Direction / Distance	Map ID	Page
BELL GRAIN AND MILLI	17971 HWY 215	NNW 1/8 - 1/4 (0.133 mi.)	5	61
Cleanup Status: COMPLETED - CASE	E CLOSED			

HIST CORTESE: The sites for the list are designated by the State Water Resource Control Board [LUST], the Integrated Waste Board [SWF/LS], and the Department of Toxic Substances Control [CALSITES]. This listing is no longer updated by the state agency.

A review of the HIST CORTESE list, as provided by EDR, and dated 04/01/2001 has revealed that there is 1 HIST CORTESE site within approximately 0.5 miles of the target property.

Equal/Higher Elevation	Address	Direction / Distance	Map ID	Page
BELL GRAIN AND MILLI Reg Id: 083301648T	17971 HWY 215	NNW 1/8 - 1/4 (0.133 mi.)	5	61

#### **EDR HIGH RISK HISTORICAL RECORDS**

#### **EDR Exclusive Records**

EDR Hist Auto: EDR has searched selected national collections of business directories and has collected listings of potential gas station/filling station/service station sites that were available to EDR researchers. EDR's review was limited to those categories of sources that might, in EDR's opinion, include gas station/filling station/service station establishments. The categories reviewed included, but were not limited to gas, gas station, gasoline station, filling station, auto, automobile repair, auto service station, service station, etc. This database falls within a category of information EDR classifies as "High Risk Historical Records", or HRHR. EDR's HRHR effort presents unique and sometimes proprietary data about past sites and operations that typically create environmental concerns, but may not show up in current government records searches.

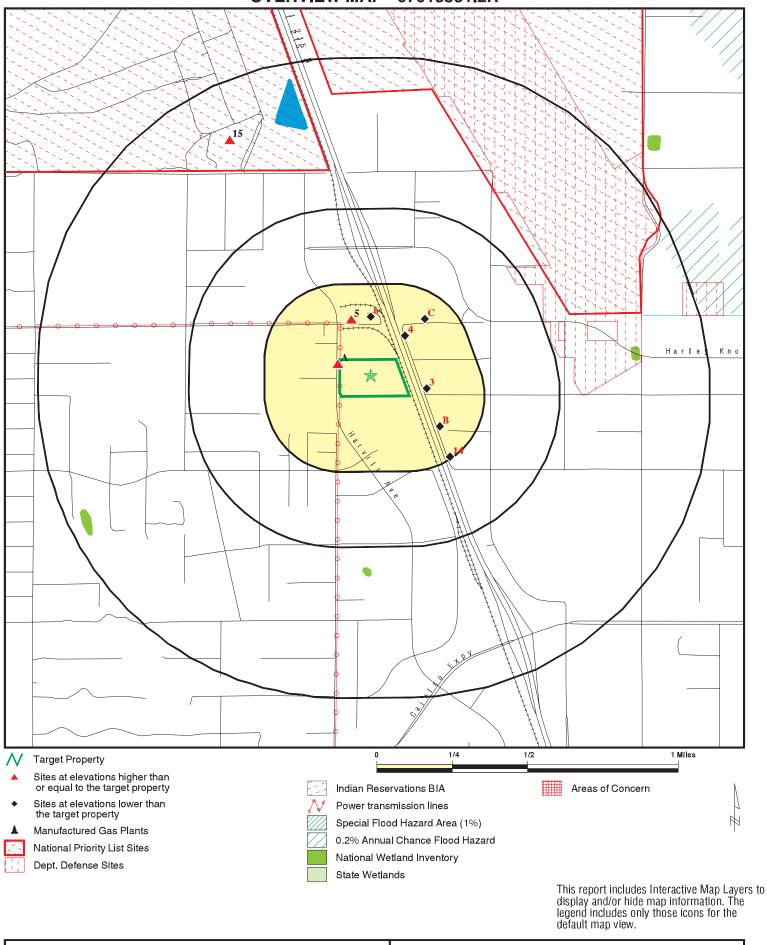
A review of the EDR Hist Auto list, as provided by EDR, has revealed that there is 1 EDR Hist Auto site within approximately 0.125 miles of the target property.

Lower Elevation	Address	Direction / Distance	Map ID	Page
PERRIS CAMPER SHELL	4783 WADE AVE	NE 0 - 1/8 (0.084 mi.)	4	60

Due to poor or inadequate address information, the following sites were not mapped. Count: 3 records.

Site Name	Database(s)
MAJESTIC FREEWAY CENTER PHASE 1	CIWQS CDI
FUTURE TRUCK TERMINAL	CPS-SLIC

## **OVERVIEW MAP - 07015351.2R**



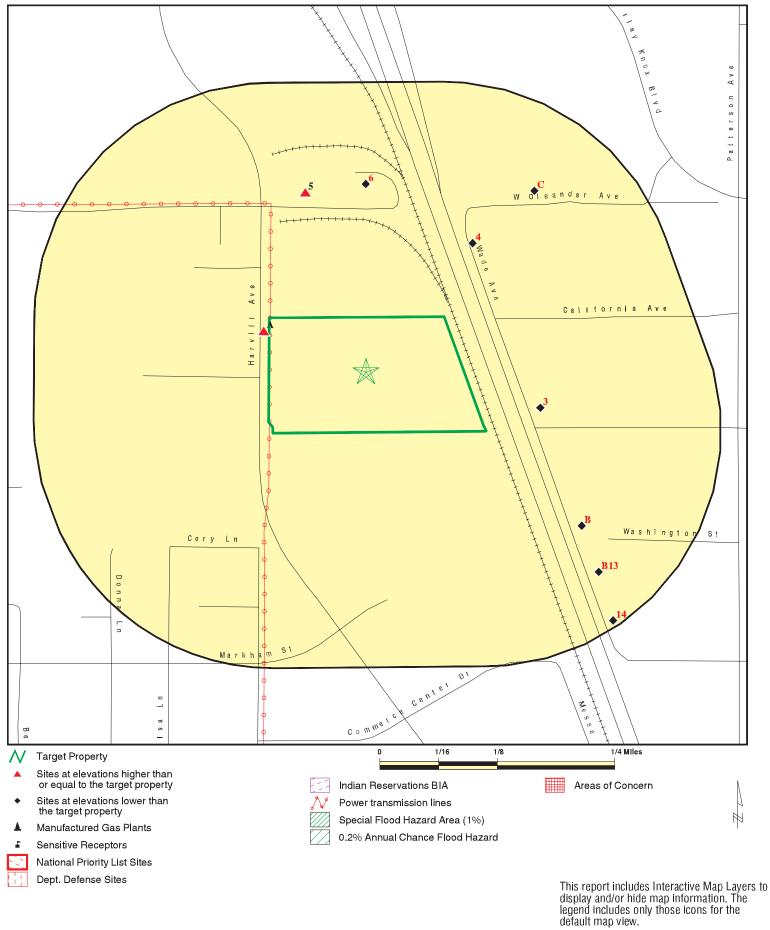
 SITE NAME:
 Majestic Fwy Business Center
 CLIENT:
 SCS Engineers

 ADDRESS:
 Building #17
 CONTACT:
 Kim Braun

 Perris CA 92570
 INQUIRY #:
 07015351.2r

 LAT/LONG:
 33.856395 / 117.259468
 DATE:
 June 10, 2022 6:13 pm

## **DETAIL MAP - 07015351.2R**



SITE NAME: Majestic Fwy Business Center

ADDRESS: Building #17
Perris CA 92570

LAT/LONG: 33.856395 / 117.259468

CLIENT: SCS Engineers
CONTACT: Kim Braun
INQUIRY #: 07015351.2r
DATE: June 10, 2022 6:14 pm

Copyright © 2022 EDR, Inc. © 2015 TomTom Rel. 2015.

Database	Search Distance (Miles)	Target Property	< 1/8	1/8 - 1/4	1/4 - 1/2	1/2 - 1	> 1	Total Plotted
STANDARD ENVIRONMENT	TAL RECORDS							
Lists of Federal NPL (Su	perfund) site:	s						
NPL Proposed NPL NPL LIENS	1.000 1.000 1.000		0 0 0	0 0 0	0 0 0	1 0 0	NR NR NR	1 0 0
Lists of Federal Delisted	NPL sites							
Delisted NPL	1.000		0	0	0	0	NR	0
Lists of Federal sites sur CERCLA removals and C		rs						
FEDERAL FACILITY SEMS	0.500 0.500		0 0	0 0	0	NR NR	NR NR	0 0
Lists of Federal CERCLA	A sites with N	FRAP						
SEMS-ARCHIVE	0.500		0	0	0	NR	NR	0
Lists of Federal RCRA facilities undergoing Corrective Action								
CORRACTS	1.000		0	0	0	0	NR	0
Lists of Federal RCRA To	SD facilities							
RCRA-TSDF	0.500		0	0	0	NR	NR	0
Lists of Federal RCRA g	enerators							
RCRA-LQG RCRA-SQG RCRA-VSQG	0.250 0.250 0.250		0 0 0	0 0 0	NR NR NR	NR NR NR	NR NR NR	0 0 0
Federal institutional con engineering controls reg								
LUCIS US ENG CONTROLS US INST CONTROLS	0.500 0.500 0.500		0 0 0	0 0 0	0 0 0	NR NR NR	NR NR NR	0 0 0
Federal ERNS list								
ERNS	TP		NR	NR	NR	NR	NR	0
Lists of state- and tribal (Superfund) equivalent s	sites							
RESPONSE	1.000		0	0	0	1	NR	1
Lists of state- and tribal hazardous waste facilities								
ENVIROSTOR	1.000		0	0	0	1	NR	1
Lists of state and tribal landfills and solid waste disposal facilities								
SWF/LF	0.500		0	0	0	NR	NR	0

Database	Search Distance (Miles)	Target Property	< 1/8	1/8 - 1/4	1/4 - 1/2	1/2 - 1	> 1	Total Plotted
Lists of state and tribal l	eaking storag	ge tanks						
LUST INDIAN LUST CPS-SLIC	0.500 0.500 0.500		0 0 0	1 0 0	0 0 0	NR NR NR	NR NR NR	1 0 0
Lists of state and tribal registered storage tanks								
FEMA UST UST AST INDIAN UST	0.250 0.250 0.250 0.250		0 0 0 0	0 0 2 0	NR NR NR NR	NR NR NR NR	NR NR NR NR	0 0 2 0
Lists of state and tribal v	oluntary clea	anup sites						
VCP INDIAN VCP	0.500 0.500		0 0	0 0	0	NR NR	NR NR	0
Lists of state and tribal k	prownfield sit	es						
BROWNFIELDS	0.500		0	0	0	NR	NR	0
ADDITIONAL ENVIRONMEN	ITAL RECORD	<u>s</u>						
Local Brownfield lists								
US BROWNFIELDS	0.500		0	0	0	NR	NR	0
Local Lists of Landfill / S Waste Disposal Sites	Solid							
WMUDS/SWAT SWRCY HAULERS INDIAN ODI ODI DEBRIS REGION 9 IHS OPEN DUMPS	0.500 0.500 TP 0.500 0.500 0.500 0.500		0 0 NR 0 0 0	0 0 NR 0 0 0	0 0 NR 0 0 0	NR NR NR NR NR NR	NR NR NR NR NR NR	0 0 0 0 0 0
Local Lists of Hazardous waste / Contaminated Sites								
US HIST CDL HIST Cal-Sites SCH CDL Toxic Pits CERS HAZ WASTE US CDL AQUEOUS FOAM PFAS	TP 1.000 0.250 TP 1.000 0.250 TP TP 0.500		NR 0 0 NR 0 1 NR NR 0	NR 0 0 NR 0 2 NR NR 0	NR 0 NR NR 0 NR NR NR	NR 0 NR NR 0 NR NR NR	NR NR NR NR NR NR NR	0 0 0 0 0 3 0 0
Local Lists of Registered	_	nks						
SWEEPS UST HIST UST CA FID UST	0.250 0.250 0.250		0 0 0	0 0 0	NR NR NR	NR NR NR	NR NR NR	0 0 0

Database	Search Distance (Miles)	Target Property	< 1/8	1/8 - 1/4	1/4 - 1/2	1/2 - 1	> 1	Total Plotted
CERS TANKS	0.250		0	2	NR	NR	NR	2
Local Land Records								
LIENS LIENS 2 DEED	TP TP 0.500		NR NR 0	NR NR 0	NR NR 0	NR NR NR	NR NR NR	0 0 0
Records of Emergency F	Release Repo	rts						
HMIRS CHMIRS LDS MCS SPILLS 90	TP TP TP TP TP		NR NR NR NR NR	NR NR NR NR NR	NR NR NR NR NR	NR NR NR NR NR	NR NR NR NR NR	0 0 0 0
Other Ascertainable Rec	ords							
RCRA NonGen / NLR FUDS DOD SCRD DRYCLEANERS US FIN ASSUR EPA WATCH LIST 2020 COR ACTION TSCA TRIS SSTS ROD RMP RAATS PRP PADS ICIS FTTS MLTS COAL ASH DOE COAL ASH EPA PCB TRANSFORMER RADINFO HIST FTTS DOT OPS CONSENT INDIAN RESERV FUSRAP UMTRA LEAD SMELTERS	0.250 1.000 1.000 0.500 TP TP TP 0.250 TP TP TP 1.000 TP		2 0 0 0 RR 0 RR NR 0 RR NR	4 0 0 0 RR ORR O R R N N N N N N N N N N N N N	NO 1 O R R R R R O R R R R R R R R O R R R R O O O O R I	NO 1 RR RR RR R 1 RR RR RR RR RR RR RR RR	NR R R R R R R R R R R R R R R R R R R	602000000000000000000000000000000000000
US AIRS US MINES ABANDONED MINES FINDS DOCKET HWC ECHO UXO	TP 0.250 0.250 TP TP TP 1.000		NR 0 0 NR NR NR 0	NR 1 1 NR NR NR NR	NR NR NR NR NR NR	NR NR NR NR NR NR	NR NR NR NR NR NR	0 1 1 0 0 0

Database	Search Distance (Miles)	Target Property	< 1/8	1/8 - 1/4	1/4 - 1/2	1/2 - 1	> 1	Total Plotted
FUELS PROGRAM CA BOND EXP. PLAN Cortese CUPA Listings DRYCLEANERS EMI ENF Financial Assurance HAZNET ICE HIST CORTESE HWP HWT MINES MWMP NPDES PEST LIC PROC Notify 65 UIC UIC GEO WASTEWATER PITS WDS WIP MILITARY PRIV SITES PROJECT WDR CIWQS CERS NON-CASE INFO OTHER OIL GAS PROD WATER PONDS SAMPLING POINT WELL STIM PROJ	0.250 1.000 0.500 0.250 0.250 TP TP TP TP TP 0.500 1.000 0.250 0.250 TP TP 0.500 1.000 TP TP 0.500 TP TP 0.500 TP	Property		1/8 - 1/4 0 0 1 0 0 NR NR NR NR 1 0 0 0 0 NR NR O NR	1/4 - 1/2  NR	1/2 - 1  NR O NR NR NR NR NR O R NR N	1	Plotted  0 0 1 0 0 0 0 0 0 0 0 0 0 0 0 0 0 0 0
MINES MRDS HWTS	TP TP		NR NR	NR NR	NR NR	NR NR	NR NR	0
EDR HIGH RISK HISTORICA	L RECORDS							
EDR Exclusive Records								
EDR MGP EDR Hist Auto EDR Hist Cleaner	1.000 0.125 0.125		0 1 0	0 NR NR	0 NR NR	0 NR NR	NR NR NR	0 1 0
EDR RECOVERED GOVERNMENT ARCHIVES								
Exclusive Recovered Go	vt. Archives							
RGA LF RGA LUST	TP TP		NR NR	NR NR	NR NR	NR NR	NR NR	0 0
- Totals		0	4	15	1	5	0	25

Search

Distance (Miles)

Target Property

< 1/8 1/8 - 1/4

1/4 - 1/2

1/2 - 1

> 1

Total Plotted

NOTES:

Database

TP = Target Property

NR = Not Requested at this Search Distance

Sites may be listed in more than one database

MAP FINDINGS Map ID

Direction Distance

**EDR ID Number** Elevation Site Database(s) **EPA ID Number** 

DOD **MARCH ARB** DOD CUSA401268 Region N/A

ENE , CA 1/2-1 4985 ft.

DOD:

MARCH ARB Site Name: DOD Component: AF Reserve Joint Base: N/A

Operating Status: ACT (Active): Site has an on-going operational/support mission (s).

DOD **MARCH ARB** DOD CUSA401259 Region N/A

**ENE** , CA 1/4-1/2 2487 ft.

DOD:

Site Name: MARCH ARB DOD Component: AF Reserve Joint Base: N/A

Operating Status: ACT (Active): Site has an on-going operational/support mission (s).

NPL MARCH AIR FORCE BASE NPL 1000169261 22 CSG/CC SEMS CA4570024527 Region

**ENE** RIVERSIDE, CA 92518 **RCRA-LQG US ENG CONTROLS** 1/2-1 **US INST CONTROLS** 3005 ft.

ROD **PRP** 

NPL:

EPA Region: 9

EPA ID: CA4570024527 Site ID: 902761

MARCH AIR FORCE BASE Name:

Address: 22 CSG/CC

City,State,Zip: RIVERSIDE, CA 92518

Federal:

Final Date: 1989-11-21 00:00:00

Latitude: 33.906389 Longitude: -117.2557

Site Score: 31.940000000000001 NAI: Not reported

Native American Entity: Not reported

NPL:

NPL Status: Currently on the Final NPL

Substance ID: Not reported CAS Number: Not reported Substance: Not reported Not reported Pathway: Scoring: Not reported

NPL Status: Currently on the Final NPL

A046 Substance ID:

1336-36-3 CAS Number:

POLYCHLORINATED BIPHENYLS Substance:

Map ID MAP FINDINGS

Direction Distance Elevation

Site Database(s) EPA ID Number

#### MARCH AIR FORCE BASE (Continued)

1000169261

**EDR ID Number** 

Pathway: GROUND WATER PATHWAY

Scoring: 3

NPL Status: Currently on the Final NPL

Substance ID: U210 CAS Number: 127-18-4

Substance: TETRACHLOROETHENE Pathway: GROUND WATER PATHWAY

Scoring: 2

NPL Status: Currently on the Final NPL

Substance ID: U228 CAS Number: 79-01-6

Substance: TRICHLOROETHYLENE (TCE)
Pathway: GROUND WATER PATHWAY

Scoring: 2

#### Summary Details:

Conditions at proposal July 14, 1989): March Air Force Base MAFB) covers approximately 7,000 acres near Riverside in the Moreno Valley in Riverside County, California. MAFB is adjacent to light industrial, agricultural, and residential areas. Established in 1918 as the Alessandro Aviation Field, MAFB has served as a training base and refueling operations base. Industrial operations including aircraft maintenance and repair) involved use of solvents and disposal of solvent wastes. MAFB is participating in the Installation Restoration Program IRP), established in 1978. Under this program, the Department of Defense seeks to identify, investigate, and clean up contamination from ha ardous materials. As part of IRP, the Air Force investigated 28 potentially contaminated disposal areas. MAFB Well No. 1 on-base was found to be contaminated with trichloroethylene, tetrachloroethylene, and cis-1,2-dichloroethylene at levels that exceed State drinking water standards. It was taken out of service. Soils on the base are contaminated with toluene and ben ene. An estimated 11,600 people obtain drinking water from municipal wells within 3 miles of ha ardous substances on MAFB. The Air Forceis conducting a remedial investigation/ feasibility study RI/FS) to determine the type and extent of contamination at the base and identify alternatives for remedial action. Status November 21, 1989): Field work continues on the RI/FS.

NPL:

NPL Status: Currently on the Final NPL

Category Description: Depth To Aquifer-> 50 And <= 100 Feet

Category Value: 65

NPL Status: Currently on the Final NPL

Category Description: Distance To Nearest Population-> 0 And <= 1/4 Mile

Category Value: 10

NPL:

NPL Name: MARCH AIR FORCE BASE

NPL:

 EPA Region:
 09

 Site ID:
 0902761

 Site Status:
 F

Map ID MAP FINDINGS

Direction Distance

Elevation Site Database(s) EPA ID Number

#### MARCH AIR FORCE BASE (Continued)

1000169261

**EDR ID Number** 

Federal Site: Y

Date Deleted: Not reported
Date Finalized: 11/21/89
Date Proposed: 07/14/89

NPL:

Proposed Date: 07/14/1989
Final Date: 11/21/1989
Deleted Date: Not reported
NPL Status: Final

SEMS:

 Site ID:
 0902761

 EPA ID:
 CA4570024527

 Name:
 MARCH AIR FORCE BASE

Address: 22 CSG/CC Address 2: Not reported

City,State,Zip: RIVERSIDE, CA 92518

 Cong District:
 41,43

 FIPS Code:
 06065

 Latitude:
 33.906389

 Longitude:
 -117.255700

FF:

NPL: Currently on the Final NPL

Non NPL Status: Not reported

SEMS Detail:

 Region:
 09

 Site ID:
 0902761

 EPA ID:
 CA4570024527

Site Name: MARCH AIR FORCE BASE

 NPL:
 F

 FF:
 Y

 OU:
 00

 Action Code:
 HR

 Action Name:
 HAZRANK

SEQ:

 Start Date:
 1987-06-01 04:00:00

 Finish Date:
 1987-06-01 04:00:00

 Qual:
 Not reported

 Current Action Lead:
 EPA Perf

 Region:
 09

 Site ID:
 0902761

 EPA ID:
 CA4570024527

Site Name: MARCH AIR FORCE BASE

 NPL:
 F

 FF:
 Y

 OU:
 00

 Action Code:
 NP

Action Name: PROPOSED

SEQ:

 Start Date:
 1989-07-14 04:00:00

 Finish Date:
 1989-07-14 04:00:00

 Qual:
 Not reported

 Current Action Lead:
 EPA Perf

Direction Distance

Elevation Site Database(s) EPA ID Number

## MARCH AIR FORCE BASE (Continued)

1000169261

**EDR ID Number** 

 Region:
 09

 Site ID:
 0902761

 EPA ID:
 CA4570024527

 Site Name:
 MARCH AIR FORCE BASE

 NPL:
 F

 FF:
 Y

 OU:
 00

 Action Code:
 AR

Action Name: ADMIN REC

SEQ:

Start Date: 2000-10-24 04:00:00
Finish Date: Not reported
Qual: Not reported
Current Action Lead: EPA Perf

 Region:
 09

 Site ID:
 0902761

 EPA ID:
 CA4570024527

Site Name: MARCH AIR FORCE BASE

 NPL:
 F

 FF:
 Y

 OU:
 00

 Action Code:
 NF

 Action Name:
 NPL FINL

SEQ:

 Start Date:
 1989-11-21 05:00:00

 Finish Date:
 1989-11-21 05:00:00

 Qual:
 Not reported

 Current Action Lead:
 EPA Perf

 Region:
 09

 Site ID:
 0902761

 EPA ID:
 CA4570024527

Site Name: MARCH AIR FORCE BASE

 NPL:
 F

 FF:
 Y

 OU:
 02

 Action Code:
 RO

 Action Name:
 ROD

 SEQ:
 4

 Start Date:
 2004-05-11 04:00:00

 Finish Date:
 2004-05-11 04:00:00

 Qual:
 Not reported

Current Action Lead: Fed Fac

 Region:
 09

 Site ID:
 0902761

 EPA ID:
 CA4570024527

Site Name: MARCH AIR FORCE BASE

 NPL:
 F

 FF:
 Y

 OU:
 01

 Action Code:
 RO

 Action Name:
 ROD

 SEQ:
 1

Start Date: 1996-06-20 04:00:00 Finish Date: 1996-06-20 04:00:00

Direction Distance

**EDR ID Number** Elevation Site Database(s) **EPA ID Number** 

## MARCH AIR FORCE BASE (Continued)

1000169261

Qual: Not reported Current Action Lead: Fed Fac

Region: 09 Site ID: 0902761 EPA ID: CA4570024527

Site Name: MARCH AIR FORCE BASE

NPL: FF: Υ OU: 00 Action Code: PΑ Action Name: PΑ SEQ:

Start Date: 1987-02-01 05:00:00 Finish Date: 1987-02-01 05:00:00

Qual:

**Current Action Lead:** Fed Fac

Region: 09 Site ID: 0902761 EPA ID: CA4570024527

Site Name: MARCH AIR FORCE BASE

NPL: FF: Υ OU: 01 Action Code: LW Action Name: FF RI/FS

SEQ:

Start Date: 1990-09-27 04:00:00 1996-06-20 04:00:00 Finish Date: Qual: Not reported **Current Action Lead:** Fed Fac

Region: 09 Site ID: 0902761 EPA ID: CA4570024527

Site Name: MARCH AIR FORCE BASE

NPL: F FF: Υ OU: 01 Action Code: LY Action Name: FF RA SEQ:

Start Date: 1996-03-05 05:00:00 Finish Date: Not reported Qual: Not reported **Current Action Lead:** Fed Fac

Region: 09 Site ID: 0902761 EPA ID: CA4570024527

Site Name: MARCH AIR FORCE BASE

NPL: FF: Υ OU: 00 Action Code: SI Action Name: SI

Direction Distance

**EDR ID Number** Elevation Site Database(s) **EPA ID Number** 

MARCH AIR FORCE BASE (Continued)

1000169261

SEQ:

1987-06-01 04:00:00 Start Date: Finish Date: 1987-06-01 04:00:00

Qual:

Current Action Lead: Fed Fac

Region: 09 Site ID: 0902761 EPA ID: CA4570024527

Site Name: MARCH AIR FORCE BASE

NPL: FF: Υ OU: 01 Action Code: LX FF RD Action Name: SEQ:

Start Date: 1996-04-07 05:00:00 Finish Date: 1996-04-18 04:00:00 Qual: Not reported Current Action Lead: Fed Fac

09 Region: Site ID: 0902761 EPA ID: CA4570024527

MARCH AIR FORCE BASE Site Name:

NPL: F FF: Υ OU: 04 Action Code: LW Action Name: FF RI/FS SEQ:

Start Date: 1990-09-27 04:00:00 Finish Date: 2005-09-29 04:00:00 Qual: Not reported

Fed Fac Current Action Lead:

Region: 09 Site ID: 0902761 EPA ID: CA4570024527

MARCH AIR FORCE BASE Site Name:

NPL: FF: OU: 02 Action Code: LW Action Name: FF RI/FS

SEQ:

Start Date: 1992-01-24 05:00:00 1995-04-30 04:00:00 Finish Date: Qual: Not reported Fed Fac **Current Action Lead:** 

Region: 09 0902761 Site ID: EPA ID: CA4570024527

Site Name: MARCH AIR FORCE BASE

NPL: Υ FF:

Direction Distance

**EDR ID Number** Elevation Site Database(s) **EPA ID Number** 

## MARCH AIR FORCE BASE (Continued)

1000169261

OU: 04 Action Code: RO Action Name: ROD SEQ: 3

Start Date: 2005-09-29 04:00:00 2005-09-29 04:00:00 Finish Date: Not reported Qual: Current Action Lead: Fed Fac

Region: 09 Site ID: 0902761 EPA ID: CA4570024527

Site Name: MARCH AIR FORCE BASE

NPL: FF: OU: 02 Action Code: RO Action Name: ROD SEQ:

2005-09-30 04:00:00 Start Date: Finish Date: 2005-09-30 04:00:00 Not reported Qual: **Current Action Lead:** Fed Fac

09 Region: Site ID: 0902761 EPA ID: CA4570024527

Site Name: MARCH AIR FORCE BASE

NPL: F FF: Υ OU: 05 Action Code: LW Action Name: FF RI/FS SEQ:

2005-10-30 04:00:00 Start Date: Finish Date: 2015-05-21 05:00:00 Qual: Not reported **Current Action Lead:** Fed Fac

09 Region: Site ID: 0902761 EPA ID: CA4570024527

Site Name: MARCH AIR FORCE BASE

NPL: F FF: Υ OU: 05 Action Code: RO Action Name: ROD SEQ:

Start Date: 2019-04-22 05:00:00 Finish Date: 2019-04-22 05:00:00

Qual: Current Action Lead: Fed Fac

Region: 09 Site ID: 0902761 EPA ID: CA4570024527

Direction Distance

**EDR ID Number** Elevation Site Database(s) **EPA ID Number** 

## MARCH AIR FORCE BASE (Continued)

1000169261

Site Name: MARCH AIR FORCE BASE

NPL: F FF: Υ OU: 00 Action Code: DS Action Name: **DISCVRY** 

SEQ: Start Date: 1985-02-01 06:00:00

Finish Date: 1985-02-01 06:00:00 Qual: Not reported

**Current Action Lead:** Fed Fac

09 Region: Site ID: 0902761 EPA ID: CA4570024527

Site Name: MARCH AIR FORCE BASE

NPL: FF: Υ OU: 02 Action Code: LW FF RI/FS Action Name:

SEQ:

Start Date: 1995-07-01 04:00:00 Finish Date: 1997-07-01 04:00:00 Qual: Not reported Fed Fac Current Action Lead:

Region: 09 Site ID: 0902761 EPA ID: CA4570024527

Site Name: MARCH AIR FORCE BASE

NPL: FF: OU: 02 Action Code: RO Action Name: ROD SEQ:

2004-04-01 05:00:00 Start Date: Finish Date: 2004-04-01 05:00:00 Qual: Not reported

Current Action Lead: Fed Fac

Region: 09 Site ID: 0902761 EPA ID: CA4570024527

Site Name: MARCH AIR FORCE BASE

NPL: FF: Υ OU: 01 Action Code: EE Action Name: EE/CA SEQ:

Start Date: 2018-11-12 06:00:00 Finish Date: 2018-11-12 06:00:00 Not reported Qual:

Current Action Lead: Fed Fac

Direction Distance

**EDR ID Number** Elevation Site Database(s) **EPA ID Number** 

#### MARCH AIR FORCE BASE (Continued)

Universal Waste Indicator:

Universal Waste Destination Facility:

1000169261

RCRA-LQG:

Date Form Received by Agency: 20200708

MARCH AIR RESERVE BASE Handler Name:

Handler Address: 610 MEYER DR Handler City, State, Zip: MARCH ARB, CA 92518 EPA ID: CA4570024527

SEAN LEE Contact Name: Contact Address: MEYER DR

Contact City, State, Zip: MARCH ARB, CA 92518

Contact Telephone: 951-655-5082 Contact Fax: Not reported

Contact Email: SEAN.LEE.19@US.AF.MIL

Contact Title: HAZARDOUS MATERIALS / WASTE MANAGER

EPA Region: Land Type: Federal

Federal Waste Generator Description: Large Quantity Generator

Non-Notifier: Not reported Biennial Report Cycle: 2019 Accessibility: Not reported Active Site Indicator: Handler Activities State District Owner: Not reported State District: Not reported Mailing Address: MEYER DR

MARCH ARB, CA 92518 Mailing City, State, Zip:

Owner Name: **US AIR FORCE** Owner Type: Federal

Operator Name: BRIG. GEN MELISSA COBURN

Operator Type: Federal Short-Term Generator Activity: No Importer Activity: No Mixed Waste Generator: Nο Transporter Activity: No Transfer Facility Activity: No Recycler Activity with Storage: No Small Quantity On-Site Burner Exemption: No Smelting Melting and Refining Furnace Exemption: Nο **Underground Injection Control:** No Off-Site Waste Receipt: No

Federal Universal Waste: No Active Site Fed-Reg Treatment Storage and Disposal Facility: Not reported Active Site Converter Treatment storage and Disposal Facility: Not reported Active Site State-Reg Treatment Storage and Disposal Facility: Not reported

Active Site State-Reg Handler:

Federal Facility Indicator: The land is federally-owned, The site is federally-owned, The site is

No

No

federally-operated

Hazardous Secondary Material Indicator: Ν

Not reported Sub-Part K Indicator:

Commercial TSD Indicator: No

Treatment Storage and Disposal Type: Not reported 2018 GPRA Permit Baseline: Not on the Baseline 2018 GPRA Renewals Baseline: Not on the Baseline Permit Renewals Workload Universe: Not reported Permit Workload Universe: Not reported Permit Progress Universe: Not reported Post-Closure Workload Universe: Not reported

Map ID MAP FINDINGS
Direction

Distance Elevation Site

Site Database(s) EPA ID Number

MARCH AIR FORCE BASE (Continued)

1000169261

**EDR ID Number** 

Closure Workload Universe: Not reported

202 GPRA Corrective Action Baseline:

Corrective Action Workload Universe:

No
Subject to Corrective Action Universe:

No
Non-TSDFs Where RCRA CA has Been Imposed Universe:

No
TSDFs Potentially Subject to CA Under 3004 (u)/(v) Universe:

No
TSDFs Only Subject to CA under Discretionary Auth Universe:

No

Corrective Action Priority Ranking: No NCAPS ranking

Environmental Control Indicator:

Institutional Control Indicator:

No
Human Exposure Controls Indicator:

N/A
Groundwater Controls Indicator:

N/A

Operating TSDF Universe:

Full Enforcement Universe:

Not reported
Not reported

Significant Non-Complier Universe: No Unaddressed Significant Non-Complier Universe: No Addressed Significant Non-Complier Universe: No Significant Non-Complier With a Compliance Schedule Universe: No

Financial Assurance Required:
Handler Date of Last Change:

Recognized Trader-Importer:

No

Recognized Trader-Exporter:

Importer of Spent Lead Acid Batteries:

No
Exporter of Spent Lead Acid Batteries:

No
Recycler Activity Without Storage:

No
Manifest Broker:

No
Sub-Part P Indicator:

No

Biennial: List of Years

Year: 2019

Click Here for Biennial Reporting System Data: Year: 2015

Click Here for Biennial Reporting System Data: Year: 2013

Click Here for Biennial Reporting System Data: Year: 2011

Click Here for Biennial Reporting System Data: Year: 2009

Click Here for Biennial Reporting System Data: Year: 2007

Click Here for Biennial Reporting System Data: Year: 2005

Click Here for Biennial Reporting System Data: Year: 2003

Click Here for Biennial Reporting System Data: Year: 2001

Click Here for Biennial Reporting System Data:

Map ID MAP FINDINGS
Direction

Distance Elevation Site

tion Site Database(s) EPA ID Number

#### MARCH AIR FORCE BASE (Continued)

1000169261

**EDR ID Number** 

Hazardous Waste Summary:

Waste Code: D001

Waste Description: IGNITABLE WASTE

Waste Code: D002

Waste Description: CORROSIVE WASTE

Waste Code: D003

Waste Description: REACTIVE WASTE

Waste Code: D004
Waste Description: ARSENIC
Waste Code: D005

Waste Description: BARIUM

Waste Code: D006
Waste Description: CADMIUM

Waste Code: D007
Waste Description: CHROMIUM

Waste Code: D008
Waste Description: LEAD

Waste Code: D009
Waste Description: MERCURY

Waste Code: D011
Waste Description: SILVER

Waste Code: D018
Waste Description: BENZENE

Waste Code: D021

Waste Description: CHLOROBENZENE

Waste Code: D035

Waste Description: METHYL ETHYL KETONE

Waste Code: D039

Waste Description: TETRACHLOROETHYLENE

Waste Code: D040

Waste Description: TRICHLORETHYLENE

Waste Code: F001

Waste Description: THE FOLLOWING SPENT HALOGENATED SOLVENTS USED IN DEGREASING:

TETRACHLOROETHYLENE, TRICHLORETHYLENE, METHYLENE CHLORIDE, 1,1,1-TRICHLOROETHANE, CARBON TETRACHLORIDE AND CHLORINATED

FLUOROCARBONS; ALL SPENT SOLVENT MIXTURES/BLENDS USED IN DEGREASING CONTAINING, BEFORE USE, A TOTAL OF TEN PERCENT OR MORE (BY VOLUME) OF ONE OR MORE OF THE ABOVE HALOGENATED SOLVENTS OR THOSE SOLVENTS LISTED

IN F002, F004, AND F005; AND STILL BOTTOMS FROM THE RECOVERY OF THESE

SPENT SOLVENTS AND SPENT SOLVENT MIXTURES.

Waste Code: F002

Direction Distance

Elevation Site Database(s) EPA ID Number

## MARCH AIR FORCE BASE (Continued)

1000169261

**EDR ID Number** 

Waste Description: THE FOLLOWING SPENT HALOGENATED SOLVENTS: TETRACHLOROETHYLENE,

METHYLENE CHLORIDE, TRICHLOROETHYLENE, 1,1,1-TRICHLOROETHANE,

CHLOROBENZENE, 1,1,2-TRICHLORO-1,2,2-TRIFLUOROETHANE,

ORTHO-DICHLOROBENZENE, TRICHLOROFLUOROMETHANE, AND 1,1,2,

TRICHLOROETHANE; ALL SPENT SOLVENT MIXTURES/BLENDS CONTAINING, BEFORE USE, A TOTAL OF TEN PERCENT OR MORE (BY VOLUME) OF ONE OR MORE OF THE ABOVE HALOGENATED SOLVENTS OR THOSE SOLVENTS LISTED IN F001, F004, AND F005; AND STILL BOTTOMS FROM THE RECOVERY OF THESE SPENT SOLVENTS AND

SPENT SOLVENT MIXTURES.

Waste Code: F003

Waste Description: THE FOLLOWING SPENT NONHALOGENATED SOLVENTS: XYLENE, ACETONE, ETHYL

ACETATE, ETHYL BENZENE, ETHYL ETHER, METHYL ISOBUTYL KETONE, N-BUTYL

ALCOHOL, CYCLOHEXANONE, AND METHANOL; ALL SPENT SOLVENT MIXTURES/BLENDS CONTAINING, BEFORE USE, ONLY THE ABOVE SPENT NONHALOGENATED SOLVENTS; AND ALL SPENT SOLVENT MIXTURES/BLENDS CONTAINING, BEFORE USE, ONE OR MORE OF THE ABOVE NONHALOGENATED SOLVENTS, AND A TOTAL OF TEN PERCENT OR MORE (BY VOLUME) OF ONE OR MORE OF THOSE SOLVENTS LISTED IN F001, F002, F004, AND F005; AND STILL

BOTTOMS FROM THE RECOVERY OF THESE SPENT SOLVENTS AND SPENT SOLVENT

MIXTURES.

Waste Code: F005

Waste Description: THE FOLLOWING SPENT NONHALOGENATED SOLVENTS: TOLUENE, METHYL ETHYL

KETONE, CARBON DISULFIDE, ISOBUTANOL, PYRIDINE, BENZENE,

2-ETHOXYETHANOL, AND 2-NITROPROPANE; ALL SPENT SOLVENT MIXTURES/BLENDS CONTAINING, BEFORE USE, A TOTAL OF TEN PERCENT OR MORE (BY VOLUME) OF ONE OR MORE OF THE ABOVE NONHALOGENATED SOLVENTS OR THOSE SOLVENTS LISTED IN F001, F002, OR F004; AND STILL BOTTOMS FROM THE RECOVERY OF

THESE SPENT SOLVENTS AND SPENT SOLVENT MIXTURES.

Waste Code: P098

Waste Description: POTASSIUM CYANIDE (OR) POTASSIUM CYANIDE K(CN)

Waste Code: U188
Waste Description: PHENOL

Waste Code: U227

Waste Description: 1,1,2-TRICHLOROETHANE (OR) ETHANE, 1,1,2-TRICHLORO-

Handler - Owner Operator:

Owner/Operator Indicator: Owner

Owner/Operator Name:

Legal Status:

Date Became Current:

Date Ended Current:

Owner/Operator Address:

Owner/Operator City, State, Zip:

US AIR FORCE
Federal
19450101

Not reported
2145 GRAEBER
MARCH ARB, CA 92518

Owner/Operator Telephone: 951-655-4665
Owner/Operator Telephone Ext: Not reported
Owner/Operator Fax: Not reported
Owner/Operator Email: Not reported

Owner/Operator Indicator: Operator

Owner/Operator Name: MULTIPLE OPS - ALL USAF COMMANDS

Legal Status: Federal
Date Became Current: Not reported

Distance
Elevation Site Database(s)

MARCH AIR FORCE BASE (Continued)

1000169261

**EDR ID Number** 

**EPA ID Number** 

Date Ended Current: Not reported Owner/Operator Address: 22 CSG/CC

Owner/Operator City, State, Zip: CITY NOT REPORTED, CA 99999

Owner/Operator Telephone: 714-655-4735
Owner/Operator Telephone Ext: Not reported
Owner/Operator Fax: Not reported
Owner/Operator Email: Not reported

Owner/Operator Indicator: Operator

Owner/Operator Name: COL. RUSSELL A MUNCY

Legal Status: Federal Date Became Current: 20131101 Date Ended Current: Not reported Owner/Operator Address: Not reported Owner/Operator City, State, Zip: Not reported Owner/Operator Telephone: Not reported Owner/Operator Telephone Ext: Not reported Owner/Operator Fax: Not reported Owner/Operator Email: Not reported

Owner/Operator Indicator: Owner

Owner/Operator Name: UNITED STATES AIR FORCE

Legal Status: Private
Date Became Current: 19180101
Date Ended Current: Not reported

Owner/Operator Address: 2145 GRAEBER STREET, ST 117
Owner/Operator City, State, Zip: MARCH AIR RESERVE BASE, CA 92518

Owner/Operator Telephone:

Owner/Operator Telephone Ext:

Owner/Operator Fax:

Owner/Operator Email:

Not reported

Not reported

Not reported

Owner/Operator Indicator: Operator

Owner/Operator Name: COLONEL JAMES T. RUBEOR

Legal Status: Federal Date Became Current: 20030719 Date Ended Current: Not reported Owner/Operator Address: Not reported Owner/Operator City, State, Zip: Not reported Owner/Operator Telephone: Not reported Owner/Operator Telephone Ext: Not reported Owner/Operator Fax: Not reported Owner/Operator Email: Not reported

Owner/Operator Indicator: Operator

Owner/Operator Name: GENERAL JAMES L. MELIN

Legal Status: Private Date Became Current: 20060723 Date Ended Current: Not reported Owner/Operator Address: Not reported Owner/Operator City, State, Zip: Not reported Owner/Operator Telephone: Not reported Owner/Operator Telephone Ext: Not reported Owner/Operator Fax: Not reported Owner/Operator Email: Not reported

Owner/Operator Indicator: Owner

Direction Distance Elevation

tance EDR ID Number vation Site Database(s) EPA ID Number

## MARCH AIR FORCE BASE (Continued)

1000169261

Owner/Operator Name: USAF RESERVE COMMAND

Legal Status:FederalDate Became Current:19180101Date Ended Current:Not reported

Owner/Operator Address: 2145 GRABER STREET SUITE 117 Owner/Operator City, State, Zip: MARCH ARB, CA 92518-2166

Owner/Operator Telephone: 951-655-4520
Owner/Operator Telephone Ext: Not reported
Owner/Operator Fax: Not reported
Owner/Operator Email: Not reported

Owner/Operator Indicator: Operator

Owner/Operator Name: BRIG. GEN MELISSA COBURN

Legal Status:FederalDate Became Current:20190101Date Ended Current:Not reported

Owner/Operator Address: 2145 GRAEBER ST., STE 117

Owner/Operator City, State, Zip: MARCH AIR RESERVE BASE, CA 92518

Owner/Operator Telephone: 951-655-4520
Owner/Operator Telephone Ext: Not reported
Owner/Operator Fax: Not reported

Owner/Operator Email: MELISSA.COBURN@US.AF.MIL

Owner/Operator Indicator: Operator

Owner/Operator Name: GEN. RUSSELL A. MUNCY

Legal Status: Federal Date Became Current: 20131101 Date Ended Current: Not reported Owner/Operator Address: Not reported Owner/Operator City, State, Zip: Not reported Owner/Operator Telephone: Not reported Owner/Operator Telephone Ext: Not reported Owner/Operator Fax: Not reported Owner/Operator Email: Not reported

Owner/Operator Indicator: Operator

Owner/Operator Name: GENERAL JAMES T. RUBEOR

Legal Status: Federal Date Became Current: 20030719 Date Ended Current: Not reported Owner/Operator Address: Not reported Owner/Operator City, State, Zip: Not reported Owner/Operator Telephone: Not reported Owner/Operator Telephone Ext: Not reported Owner/Operator Fax: Not reported Owner/Operator Email: Not reported

Owner/Operator Indicator:
Owner/Operator Name:
COL MARY ARB
Legal Status:
Federal
Date Became Current:
Date Ended Current:
Not reported

Owner/Operator Address: 2145 GRABER STREET SUITE 117
Owner/Operator City, State, Zip: MARCH ARB, CA 92518-2166

Owner/Operator Telephone:

Owner/Operator Telephone Ext:

Owner/Operator Fax:

Not reported

Not reported

Direction Distance Elevation

Site Database(s) EPA ID Number

Not reported

## MARCH AIR FORCE BASE (Continued)

1000169261

**EDR ID Number** 

Owner/Operator Email:

Owner/Operator Indicator: Owner

Owner/Operator Name:

Legal Status:

Date Became Current:

Date Ended Current:

Not reported

Owner/Operator Address: 2145 GRAEBER ST, BLDG 470 Owner/Operator City,State,Zip: MARCH ARB, CA 92518

Owner/Operator Telephone: 951-655-4665
Owner/Operator Telephone Ext: Not reported
Owner/Operator Fax: Not reported
Owner/Operator Email: Not reported

Owner/Operator Indicator: Owner

Owner/Operator Name:

Legal Status:

Date Became Current:

Date Ended Current:

Owner/Operator Address:

Owner/Operator City, State, Zip:

US AIR FORCE
Federal
19450101

Not reported
2145 GRAEBER
MARCH ARB, CA 92518

Owner/Operator Telephone: 951-655-4665
Owner/Operator Telephone Ext: Not reported
Owner/Operator Fax: Not reported
Owner/Operator Email: Not reported

Owner/Operator Indicator: Owner

Owner/Operator Name: USAF RESERVE COMMAND

Legal Status:FederalDate Became Current:20060723Date Ended Current:Not reported

Owner/Operator Address: 2145 GRAEBER STREET, ST 117
Owner/Operator City, State, Zip: MARCH AIR RESERVE BASE, CA 92518

Owner/Operator Telephone: 951-655-4520
Owner/Operator Telephone Ext: Not reported
Owner/Operator Fax: Not reported
Owner/Operator Email: Not reported

Owner/Operator Indicator: Operator

Owner/Operator Name: GENERAL JAMES L. MELIN

Legal Status: Federal Date Became Current: 20060723 Date Ended Current: Not reported Owner/Operator Address: Not reported Owner/Operator City, State, Zip: CA 92518 Owner/Operator Telephone: Not reported Owner/Operator Telephone Ext: Not reported Owner/Operator Fax: Not reported Owner/Operator Email: Not reported

Owner/Operator Indicator:
Owner/Operator Name:
USAF
Legal Status:
Pederal
Date Became Current:
Not reported
Date Ended Current:
Not reported
Owner/Operator Address:
452 SPTG CEV

Owner/Operator City, State, Zip: MARCH ARB, CA 92518-2166

Distance
Elevation Site Database(s)

MARCH AIR FORCE BASE (Continued)

1000169261

**EDR ID Number** 

**EPA ID Number** 

Owner/Operator Telephone: 909-655-5069
Owner/Operator Telephone Ext: Not reported
Owner/Operator Fax: Not reported
Owner/Operator Email: Not reported

Owner/Operator Indicator: Owner

Owner/Operator Name:

Legal Status:

Date Became Current:

Date Ended Current:

Not reported

Owner/Operator Address: 2145 GRAEBER ST., SUITE 117

Owner/Operator City, State, Zip: MARCH AIR RESERVE BASE, CA 92518-1667

Owner/Operator Telephone:

Owner/Operator Telephone Ext:

Owner/Operator Fax:

Owner/Operator Email:

Not reported

Not reported

Not reported

Owner/Operator Indicator: Owner

Owner/Operator Name: UNITED STATES AIR FORCE

Legal Status: Federal
Date Became Current: 19180101
Date Ended Current: Not reported

Owner/Operator Address: 2145 GRAEBER STREET, SUITE 117
Owner/Operator City, State, Zip: MARCH AIR RESERVE BASE, CA 92518

Owner/Operator Telephone:

Owner/Operator Telephone Ext:

Owner/Operator Fax:

Owner/Operator Email:

Not reported

Not reported

Not reported

Historic Generators:

Receive Date: 20100715

Handler Name: MARCH AIR RESERVE BASE

Federal Waste Generator Description: Large Quantity Generator

State District Owner: Not reported

Large Quantity Handler of Universal Waste: No Recognized Trader Importer: No Recognized Trader Exporter: No Spent Lead Acid Battery Importer: No Spent Lead Acid Battery Exporter: No Current Record: No

Non Storage Recycler Activity: Not reported Electronic Manifest Broker: Not reported

Receive Date: 20130320

Handler Name: MARCH AIR RESERVE BASE

Federal Waste Generator Description: Large Quantity Generator

State District Owner: Not reported

Large Quantity Handler of Universal Waste: No Recognized Trader Importer: No Recognized Trader Exporter: No Spent Lead Acid Battery Importer: No Spent Lead Acid Battery Exporter: No Current Record: No

Non Storage Recycler Activity:

Electronic Manifest Broker:

Not reported

Not reported

Receive Date: 20141022

Direction Distance

Elevation Site Database(s) EPA ID Number

MARCH AIR FORCE BASE (Continued)

DAGE

**EDR ID Number** 

1000169261

Handler Name: MARCH AIR RESERVE BASE

Federal Waste Generator Description: Large Quantity Generator

State District Owner: Not reported

Large Quantity Handler of Universal Waste:

Recognized Trader Importer:

No
Recognized Trader Exporter:

No
Spent Lead Acid Battery Importer:

No
Spent Lead Acid Battery Exporter:

No
Current Record:

No

Non Storage Recycler Activity: Not reported Electronic Manifest Broker: Not reported

Receive Date: 20160229

Handler Name: MARCH AIR RESERVE BASE

Federal Waste Generator Description: Large Quantity Generator

State District Owner: Not reported

Large Quantity Handler of Universal Waste:

Recognized Trader Importer:

No
Recognized Trader Exporter:

No
Spent Lead Acid Battery Importer:

No
Spent Lead Acid Battery Exporter:

No
Current Record:

No

Non Storage Recycler Activity: Not reported Electronic Manifest Broker: Not reported

Receive Date: 20200708

Handler Name: MARCH AIR RESERVE BASE

Federal Waste Generator Description: Large Quantity Generator

State District Owner: Not reported

Large Quantity Handler of Universal Waste: No Recognized Trader Importer: No Recognized Trader Exporter: No Spent Lead Acid Battery Importer: No Spent Lead Acid Battery Exporter: No Current Record: Yes Non Storage Recycler Activity: No Electronic Manifest Broker: No

Receive Date: 19960901

Handler Name: MARCH AIR RESERVE BASE

Federal Waste Generator Description: Large Quantity Generator

State District Owner: Not reported

Large Quantity Handler of Universal Waste:

Recognized Trader Importer:

No
Recognized Trader Exporter:

No
Spent Lead Acid Battery Importer:

No
Spent Lead Acid Battery Exporter:

No
Current Record:

No

Non Storage Recycler Activity:

Electronic Manifest Broker:

Not reported
Not reported

Receive Date: 20000714

Handler Name: MARCH AIR RESERVE BASE

Federal Waste Generator Description: Large Quantity Generator

State District Owner: Not reported

Large Quantity Handler of Universal Waste: No Recognized Trader Importer: No

Distance Elevation Site

Site Database(s) EPA ID Number

MARCH AIR FORCE BASE (Continued)

1000169261

**EDR ID Number** 

Recognized Trader Exporter:

No
Spent Lead Acid Battery Importer:

No
Spent Lead Acid Battery Exporter:

No
Current Record:

No

Non Storage Recycler Activity: Not reported Electronic Manifest Broker: Not reported

Receive Date: 19920330

Handler Name: MARCH AIR FORCE BASE

Federal Waste Generator Description: Large Quantity Generator

State District Owner: Not reported

Large Quantity Handler of Universal Waste:

Recognized Trader Importer:

No
Recognized Trader Exporter:

No
Spent Lead Acid Battery Importer:

No
Spent Lead Acid Battery Exporter:

No
Current Record:

No

Non Storage Recycler Activity: Not reported Electronic Manifest Broker: Not reported

Receive Date: 19940331

Handler Name: MARCH AIR FORCE BASE, CA

Federal Waste Generator Description: Large Quantity Generator

State District Owner: Not reported

Large Quantity Handler of Universal Waste:

Recognized Trader Importer:

No
Recognized Trader Exporter:

No
Spent Lead Acid Battery Importer:

No
Spent Lead Acid Battery Exporter:

No
Current Record:

No

Non Storage Recycler Activity: Not reported Electronic Manifest Broker: Not reported

Receive Date: 19960326

Handler Name: MARCH AFB, CA

Federal Waste Generator Description: Large Quantity Generator

State District Owner: Not reported

Large Quantity Handler of Universal Waste: No Recognized Trader Importer: No Recognized Trader Exporter: No Spent Lead Acid Battery Importer: No Spent Lead Acid Battery Exporter: No Current Record: No

Non Storage Recycler Activity: Not reported Electronic Manifest Broker: Not reported

Receive Date: 19990304

Handler Name: MARCH ARB, CA

Federal Waste Generator Description: Large Quantity Generator

State District Owner: Not reported

Large Quantity Handler of Universal Waste:

Recognized Trader Importer:

No
Recognized Trader Exporter:

No
Spent Lead Acid Battery Importer:

No
Spent Lead Acid Battery Exporter:

No
Current Record:

No

Non Storage Recycler Activity: Not reported

Distance

Elevation Site Database(s) EPA ID Number

MARCH AIR FORCE BASE (Continued)

1000169261

**EDR ID Number** 

Electronic Manifest Broker: Not reported

Receive Date: 20001012

Handler Name: MARCH ARB CA

Federal Waste Generator Description: Large Quantity Generator

State District Owner: Not reported

Large Quantity Handler of Universal Waste:

Recognized Trader Importer:

No
Recognized Trader Exporter:

No
Spent Lead Acid Battery Importer:

No
Spent Lead Acid Battery Exporter:

No
Current Record:

No

Non Storage Recycler Activity: Not reported Electronic Manifest Broker: Not reported

Receive Date: 20020410

Handler Name: MARCH AIR RESERVE BASE

Federal Waste Generator Description: Large Quantity Generator

State District Owner: Not reported

Large Quantity Handler of Universal Waste: Yes
Recognized Trader Importer: No
Recognized Trader Exporter: No
Spent Lead Acid Battery Importer: No
Spent Lead Acid Battery Exporter: No
Current Record: No

Non Storage Recycler Activity: Not reported Electronic Manifest Broker: Not reported

Receive Date: 20040225

Handler Name: MARCH AIR RESERVE BASE

Federal Waste Generator Description: Large Quantity Generator

State District Owner: Not reported

Large Quantity Handler of Universal Waste: Yes
Recognized Trader Importer: No
Recognized Trader Exporter: No
Spent Lead Acid Battery Importer: No
Spent Lead Acid Battery Exporter: No
Current Record: No

Non Storage Recycler Activity: Not reported Electronic Manifest Broker: Not reported

Receive Date: 20060208

Handler Name: MARCH AIR RESERVE BASE

Federal Waste Generator Description: Large Quantity Generator

State District Owner: Not reported

Non Storage Recycler Activity: Not reported Electronic Manifest Broker: Not reported

Receive Date: 20080326

Handler Name: MARCH AIR RESERVE BASE

Federal Waste Generator Description: Large Quantity Generator

Distance Elevation Site

Database(s) EPA ID Number

Not reported

## MARCH AIR FORCE BASE (Continued)

1000169261

**EDR ID Number** 

State District Owner: Not reported

Large Quantity Handler of Universal Waste:

Recognized Trader Importer:

No
Recognized Trader Exporter:

No
Spent Lead Acid Battery Importer:

No
Spent Lead Acid Battery Exporter:

No
Current Record:

No

Non Storage Recycler Activity: Not reported Electronic Manifest Broker: Not reported

List of NAICS Codes and Descriptions:

NAICS Code: 92811

NAICS Description: NATIONAL SECURITY

NAICS Code: 92812

NAICS Description: INTERNATIONAL AFFAIRS

Facility Has Received Notices of Violation:

Agency Which Determined Violation:

Found Violation: No

Violation Short Description: Not reported Date Violation was Determined: Not reported Actual Return to Compliance Date: Not reported Return to Compliance Qualifier: Not reported Violation Responsible Agency: Not reported Scheduled Compliance Date: Not reported Enforcement Identifier: Not reported Date of Enforcement Action: Not reported Not reported Enforcement Responsible Agency: Enforcement Docket Number: Not reported **Enforcement Attorney:** Not reported Corrective Action Component: Not reported Appeal Initiated Date: Not reported Not reported Appeal Resolution Date: Disposition Status Date: Not reported Disposition Status: Not reported Disposition Status Description: Not reported

Consent/Final Order Sequence Number:Not reported

Consent/Final Order Respondent Name: Not reported Consent/Final Order Lead Agency: Not reported

Enforcement Type: Not reported

Enforcement Responsible Person: Not reported

Enforcement Responsible Sub-Organization: Not reported

SEP Sequence Number: Not reported

SEP Expenditure Amount: Not reported SEP Scheduled Completion Date: Not reported SEP Actual Date: Not reported SEP Defaulted Date: Not reported SEP Type: Not reported SEP Type Description: Not reported Proposed Amount: Not reported Final Monetary Amount: Not reported Paid Amount: Not reported Final Count: Not reported Final Amount: Not reported

MAP FINDINGS Map ID Direction

**EDR ID Number** Distance Elevation Site Database(s) **EPA ID Number** 

#### MARCH AIR FORCE BASE (Continued)

1000169261

Found Violation: No Not reported Agency Which Determined Violation: Violation Short Description: Not reported Date Violation was Determined: Not reported Actual Return to Compliance Date: Not reported Return to Compliance Qualifier: Not reported Violation Responsible Agency: Not reported Not reported Scheduled Compliance Date: Enforcement Identifier: Not reported Date of Enforcement Action: Not reported Enforcement Responsible Agency: Not reported Enforcement Docket Number: Not reported **Enforcement Attorney:** Not reported Corrective Action Component: Not reported Appeal Initiated Date: Not reported Appeal Resolution Date: Not reported Not reported Disposition Status Date: Disposition Status: Not reported Disposition Status Description: Not reported Consent/Final Order Sequence Number:Not reported

Consent/Final Order Respondent Name: Not reported Consent/Final Order Lead Agency: Not reported

**Enforcement Type:** Not reported

Enforcement Responsible Person: Not reported Enforcement Responsible Sub-Organization: Not reported

SEP Sequence Number: Not reported

SEP Expenditure Amount: Not reported SEP Scheduled Completion Date: Not reported SEP Actual Date: Not reported Not reported SEP Defaulted Date: SEP Type: Not reported SEP Type Description: Not reported Proposed Amount: Not reported Final Monetary Amount: Not reported Paid Amount: Not reported Final Count: Not reported Final Amount: Not reported

Found Violation: Yes Agency Which Determined Violation: **EPA** 

Violation Short Description: Generators - General

Date Violation was Determined: 19950427 Actual Return to Compliance Date: 20000427 Return to Compliance Qualifier: Not Resolved

Violation Responsible Agency: **EPA** Scheduled Compliance Date: Not reported Enforcement Identifier: 002 19950428 Date of Enforcement Action:

Enforcement Responsible Agency: **EPA Enforcement Docket Number:** Not reported **Enforcement Attorney:** Not reported Corrective Action Component:

Appeal Initiated Date: Not reported Appeal Resolution Date: Not reported Disposition Status Date: Not reported Disposition Status: Not reported Disposition Status Description: Not reported

Map ID MAP FINDINGS
Direction

Distance Elevation Site EDR ID Number

Database(s) EPA ID Number

MARCH AIR FORCE BASE (Continued)

1000169261

Consent/Final Order Sequence Number:Not reported

Consent/Final Order Respondent Name: Not reported Consent/Final Order Lead Agency: Not reported Enforcement Type: WRITTEN INFORMAL Enforcement Responsible Person: R9STA

Enforcement Responsible Sub-Organization: Not reported

SEP Sequence Number: Not reported

SEP Expenditure Amount: Not reported SEP Scheduled Completion Date: Not reported SEP Actual Date: Not reported SEP Defaulted Date: Not reported Not reported SEP Type: SEP Type Description: Not reported Proposed Amount: Not reported Final Monetary Amount: Not reported Paid Amount: Not reported Not reported Final Count: Final Amount: Not reported

Found Violation: Yes Agency Which Determined Violation: EPA

Violation Short Description: Generators - General

19840305 Date Violation was Determined: Actual Return to Compliance Date: 19950404 Return to Compliance Qualifier: Unverifiable Violation Responsible Agency: **EPA** Scheduled Compliance Date: Not reported Enforcement Identifier: 001 Date of Enforcement Action: 19840518 Enforcement Responsible Agency: **EPA** Enforcement Docket Number: Not reported

Enforcement Attorney: Not reported

Corrective Action Component: No

Appeal Initiated Date:

Appeal Resolution Date:

Disposition Status Date:

Disposition Status:

Not reported

Consent/Final Order Sequence Number:Not reported

Consent/Final Order Respondent Name: Not reported Consent/Final Order Lead Agency: Not reported

Enforcement Type: WRITTEN INFORMAL
Enforcement Responsible Person: R9EPA
Enforcement Responsible Sub-Organization: Not reported

SEP Sequence Number: Not reported

SEP Expenditure Amount: Not reported SEP Scheduled Completion Date: Not reported SEP Actual Date: Not reported SEP Defaulted Date: Not reported Not reported SEP Type: SEP Type Description: Not reported Proposed Amount: Not reported Final Monetary Amount: Not reported Paid Amount: Not reported Final Count: Not reported Final Amount: Not reported

Distance

Elevation Site Database(s) EPA ID Number

#### MARCH AIR FORCE BASE (Continued)

1000169261

**EDR ID Number** 

**Evaluation Action Summary:** 

Evaluation Date: 19960506
Evaluation Responsible Agency: State
Found Violation: No

Evaluation Type Description: FOLLOW-UP INSPECTION

Evaluation Responsible Person Identifier: R9STA Evaluation Responsible Sub-Organization: Not reported Actual Return to Compliance Date: Not reported Scheduled Compliance Date: Not reported Date of Request: Not reported Date Response Received: Not reported Request Agency: Not reported Former Citation: Not reported

Evaluation Date: 20061102
Evaluation Responsible Agency: State
Found Violation: No

Evaluation Type Description: COMPLIANCE EVALUATION INSPECTION ON-SITE

Evaluation Responsible Person Identifier: Not reported Evaluation Responsible Sub-Organization: Not reported Actual Return to Compliance Date: Not reported Scheduled Compliance Date: Not reported Date of Request: Not reported Date Response Received: Not reported Request Agency: Not reported Former Citation: Not reported

Evaluation Date: 19950404
Evaluation Responsible Agency: EPA
Found Violation: Yes

Evaluation Type Description: COMPLIANCE EVALUATION INSPECTION ON-SITE

Evaluation Responsible Person Identifier: R9EPA **Evaluation Responsible Sub-Organization:** Not reported 20000427 Actual Return to Compliance Date: Scheduled Compliance Date: Not reported Date of Request: Not reported Not reported Date Response Received: Request Agency: Not reported Former Citation: Not reported

Evaluation Date: 19840305
Evaluation Responsible Agency: EPA
Found Violation: Yes

Evaluation Type Description: COMPLIANCE EVALUATION INSPECTION ON-SITE

Evaluation Responsible Person Identifier: R9EPA Evaluation Responsible Sub-Organization: Not reported Actual Return to Compliance Date: 19950404 Scheduled Compliance Date: Not reported Date of Request: Not reported Date Response Received: Not reported Request Agency: Not reported Former Citation: Not reported

Distance Elevation

ation Site Database(s) EPA ID Number

# MARCH AIR FORCE BASE (Continued)

1000169261

**EDR ID Number** 

SIte:

Name: MARCH AIR FORCE BASE

Address: 22 CSG/CC Address 2: Not reported

City, State, Zip: RIVERSIDE, CA 92518

 Event Code:
 Not reported

 Action Taken Date:
 08/01/2017

 EPA ID:
 CA4570024527

 Action Name:
 ROD Amendment

Action ID: 1
Operable Unit: 01
Contaminated Media: Soil Gas
Contact Name: Not reported
Contact Telephone: Not reported
Event: Not reported

Federal Facility: Y
Fiscal Year: 2017

NPL Status: Currently on the Final NPL

Superfund Alternative Agreement: N

Latitude: 33.906389 Longitude: -117.255700

Media:

EPA ID: CA4570024527 Contaminated Media: Groundwater

Action ID: 3
Operable Unit: 04

Action Name:
Record of Decision
Action Taken Date:
O9/29/2005
Event Code:
Not reported
Contact Name:
Not reported
Contact Telephone:
Not reported
Event:
Not reported

Federal Facility: Y
Fiscal Year: 2005

NPL Status: Currently on the Final NPL

Superfund Alternative Agreement: N

Latitude: 33.906389 Longitude: -117.255700

EPA ID: CA4570024527

Contaminated Media: Soil
Action ID: 3
Operable Unit: 04

Action Name:
Record of Decision
Action Taken Date:
09/29/2005
Event Code:
Not reported
Contact Name:
Not reported
Contact Telephone:
Not reported
Event:
Not reported

Federal Facility: Y
Fiscal Year: 2005

NPL Status: Currently on the Final NPL

Superfund Alternative Agreement: N

Latitude: 33.906389 Longitude: -117.255700

Direction Distance Elevation

on Site Database(s) EPA ID Number

MARCH AIR FORCE BASE (Continued)

1000169261

**EDR ID Number** 

EPA ID: CA4570024527 Contaminated Media: Groundwater

Action ID: 5
Operable Unit: 02

Action Name: Record of Decision
Action Taken Date: 09/30/2005
Event Code: Not reported
Contact Name: Not reported
Contact Telephone: Not reported
Event: Not reported

Federal Facility: Y
Fiscal Year: 2005

NPL Status: Currently on the Final NPL

Superfund Alternative Agreement: N

Latitude: 33.906389 Longitude: -117.255700

EPA ID: CA4570024527

Contaminated Media: Soil
Action ID: 5
Operable Unit: 02

Action Name:

Action Taken Date:

Event Code:

Contact Name:

Contact Telephone:

Event:

Record of Decision

09/30/2005

Not reported

Not reported

Not reported

Not reported

Not reported

Federal Facility: Y
Fiscal Year: 2005

NPL Status: Currently on the Final NPL

Superfund Alternative Agreement: N

Latitude: 33.906389 Longitude: -117.255700

EPA ID: CA4570024527

Contaminated Media: Soil
Action ID: 7
Operable Unit: 02

Action Name:
Record of Decision
Action Taken Date:
O4/01/2004
Event Code:
Not reported
Contact Name:
Not reported
Contact Telephone:
Not reported
Event:
Not reported

Federal Facility: Fiscal Year:

NPL Status: Currently on the Final NPL

2004

Superfund Alternative Agreement: N
Latitude: 33.906389
Longitude: -117.255700

EPA ID: CA4570024527

Contaminated Media: Soil Action ID: 3
Operable Unit: 04

Action Name: Record of Decision
Action Taken Date: 09/29/2005

Direction Distance

Elevation Site Database(s) EPA ID Number

## MARCH AIR FORCE BASE (Continued)

1000169261

**EDR ID Number** 

Event Code: Not reported
Contact Name: Not reported
Contact Telephone: Not reported
Event: Not reported

Federal Facility: Y
Fiscal Year: 2005

NPL Status: Currently on the Final NPL

Superfund Alternative Agreement: N

Latitude: 33.906389 Longitude: -117.255700

EPA ID: CA4570024527

Contaminated Media: Soil
Action ID: 1
Operable Unit: 01

Action Name: Explanation of Significant Differences

Action Taken Date: 08/24/2000

Event Code: Not reported
Contact Name: Not reported
Contact Telephone: Not reported
Event: Not reported
Federal Facility: Y

Fiscal Year: 2000

NPL Status: Currently on the Final NPL

Superfund Alternative Agreement:

Latitude: 33.906389 Longitude: -117.255700

EPA ID: CA4570024527

Contaminated Media: Soil Action ID: 1
Operable Unit: 01

Action Name: ROD Amendment
Action Taken Date: 08/01/2017
Event Code: Not reported
Contact Name: Not reported
Contact Telephone: Not reported
Event: Not reported

Federal Facility: Y
Fiscal Year: 2017

NPL Status: Currently on the Final NPL

Superfund Alternative Agreement: N

Latitude: 33.906389 Longitude: -117.255700

EPA ID: CA4570024527

Contaminated Media: Soil Action ID: 1 Operable Unit: 01

Action Name: ROD Amendment
Action Taken Date: 08/01/2017
Event Code: Not reported
Contact Name: Not reported
Contact Telephone: Not reported
Event: Not reported

Federal Facility: Y
Fiscal Year: 2017

Distance Elevation

ion Site Database(s) EPA ID Number

## MARCH AIR FORCE BASE (Continued)

1000169261

**EDR ID Number** 

NPL Status: Currently on the Final NPL

Superfund Alternative Agreement: N

Latitude: 33.906389 Longitude: -117.255700

EPA ID: CA4570024527

Contaminated Media: Soil
Action ID: 1
Operable Unit: 01

Action Name:

Action Taken Date:

Box 08/01/2017

Event Code:

Contact Name:

Contact Telephone:

Event:

Not reported

Not reported

Not reported

Not reported

Not reported

Federal Facility: Y
Fiscal Year: 2017

NPL Status: Currently on the Final NPL

Superfund Alternative Agreement: N

Latitude: 33.906389 Longitude: -117.255700

EPA ID: CA4570024527

Contaminated Media: Soil
Action ID: 1
Operable Unit: 01

Action Name:
Action Taken Date:
O8/01/2017
Event Code:
Not reported
Contact Name:
Not reported
Contact Telephone:
Not reported
Event:
Not reported

Federal Facility: Y
Fiscal Year: 2017

NPL Status: Currently on the Final NPL

Superfund Alternative Agreement: N

Latitude: 33.906389 Longitude: -117.255700

EPA ID: CA4570024527

Contaminated Media: Soil
Action ID: 1
Operable Unit: 01

Action Name: ROD Amendment
Action Taken Date: 08/01/2017
Event Code: Not reported
Contact Name: Not reported
Contact Telephone: Not reported
Event: Not reported

Federal Facility: Y
Fiscal Year: 2017

NPL Status: Currently on the Final NPL

Superfund Alternative Agreement: N

Latitude: 33.906389 Longitude: -117.255700

EPA ID: CA4570024527

Direction Distance

Elevation Site Database(s) EPA ID Number

## MARCH AIR FORCE BASE (Continued)

1000169261

**EDR ID Number** 

Contaminated Media: Soil
Action ID: 1
Operable Unit: 01

Action Name:
Action Taken Date:
O8/01/2017
Event Code:
Not reported
Contact Name:
Not reported
Contact Telephone:
Not reported
Event:
Not reported

Federal Facility: Y
Fiscal Year: 2017

NPL Status: Currently on the Final NPL

Superfund Alternative Agreement: N

Latitude: 33.906389 Longitude: -117.255700

EPA ID: CA4570024527
Contaminated Media: Soil Gas
Action ID: 1
Operable Unit: 01

Action Name:
Action Taken Date:

08/01/2017

Event Code:

Contact Name:

Contact Telephone:

Event:

Not reported

Not reported

Not reported

Not reported

Federal Facility: Y
Fiscal Year: 2017

NPL Status: Currently on the Final NPL

Superfund Alternative Agreement: N

Latitude: 33.906389 Longitude: -117.255700

EPA ID: CA4570024527

Contaminated Media: Soil
Action ID: 3
Operable Unit: 02

Action Name: ROD Amendment
Action Taken Date: 12/12/2016
Event Code: Not reported
Contact Name: Not reported
Contact Telephone: Not reported
Event: Not reported

Federal Facility: Y

Fiscal Year: 2017

NPL Status: Currently on the Final NPL

Superfund Alternative Agreement:

Latitude: 33.906389 Longitude: -117.255700

EPA ID: CA4570024527 Contaminated Media: Groundwater

Action ID: 1
Operable Unit: 01

Action Name: Record of Decision
Action Taken Date: 06/20/1996
Event Code: Not reported

Distance

Elevation Site Database(s) EPA ID Number

MARCH AIR FORCE BASE (Continued)

1000169261

**EDR ID Number** 

Contact Name: Not reported Contact Telephone: Not reported Event: Not reported

Federal Facility: Y
Fiscal Year: 1996

NPL Status: Currently on the Final NPL

Superfund Alternative Agreement: N

Latitude: 33.906389 Longitude: -117.255700

EPA ID: CA4570024527

Contaminated Media: Soil Action ID: 1
Operable Unit: 01

Action Name:

Action Taken Date:

Contact Name:

Contact Telephone:

Event:

Code:

Contact Telephone:

Code:

Contact Telephone:

Code:

Code:

Contact Telephone:

Code:

Code:

Code:

Contact Telephone:

Code:

Fiscal Year: 1996

NPL Status: Currently on the Final NPL

Superfund Alternative Agreement:

Latitude: 33.906389 Longitude: -117.255700

EPA ID: CA4570024527 Contaminated Media: Groundwater

Action ID: 1
Operable Unit: 01

Action Name:

Action Taken Date:

Contact Name:

Contact Telephone:

Contact Telephone:

Record of Decision

06/20/1996

Not reported

Not reported

Not reported

Not reported

Not reported

Federal Facility: Y
Fiscal Year: 1996

NPL Status: Currently on the Final NPL

Superfund Alternative Agreement: N

Latitude: 33.906389 Longitude: -117.255700

EPA ID: CA4570024527

Contaminated Media: Soil
Action ID: 1
Operable Unit: 01

Action Name:

Action Taken Date:

Contact Name:

Contact Telephone:

Action Taken Date:

O6/20/1996

Not reported

Not reported

Not reported

Not reported

Not reported

Not reported

Federal Facility: Y
Fiscal Year: 1996

NPL Status: Currently on the Final NPL

MAP FINDINGS Map ID Direction

Distance Elevation

**EDR ID Number** Site Database(s) **EPA ID Number** 

## MARCH AIR FORCE BASE (Continued)

1000169261

Superfund Alternative Agreement: Ν

33.906389 Latitude: Longitude: -117.255700

EPA ID: CA4570024527 Contaminated Media: Groundwater

Action ID: Operable Unit: 01

Action Name: Record of Decision Action Taken Date: 06/20/1996 Not reported Event Code: Contact Name: Not reported Contact Telephone: Not reported Event: Not reported

Federal Facility: Fiscal Year: 1996

NPL Status: Currently on the Final NPL

Superfund Alternative Agreement:

Latitude: 33.906389 -117.255700 Longitude:

EPA ID: CA4570024527

Contaminated Media: Soil Action ID: Operable Unit: 01

Action Name: Record of Decision Action Taken Date: 06/20/1996 **Event Code:** Not reported Contact Name: Not reported Contact Telephone: Not reported Not reported Event:

Federal Facility: Fiscal Year: 1996

**NPL Status:** Currently on the Final NPL

Superfund Alternative Agreement:

33.906389 Latitude: Longitude: -117.255700

EPA ID: CA4570024527 Contaminated Media: Free-phase NAPL

Action ID: Operable Unit:

Action Name: Record of Decision 06/20/1996 Action Taken Date: Not reported **Event Code:** Not reported Contact Name: Contact Telephone: Not reported Event: Not reported

Federal Facility: Fiscal Year: 1996

NPL Status: Currently on the Final NPL

Superfund Alternative Agreement: 33.906389 Latitude: Longitude: -117.255700

EPA ID: CA4570024527 Contaminated Media: Groundwater

Distance Elevation S

vation Site Database(s) EPA ID Number

# MARCH AIR FORCE BASE (Continued)

1000169261

**EDR ID Number** 

Action ID: 1
Operable Unit: 01

Action Name:

Action Taken Date:

Contact Name:

Contact Telephone:

Action Taken Date:

O6/20/1996

Not reported

Not reported

Not reported

Not reported

Not reported

Not reported

Federal Facility: Y
Fiscal Year: 1996

NPL Status: Currently on the Final NPL

Superfund Alternative Agreement: N

Latitude: 33.906389 Longitude: -117.255700

EPA ID: CA4570024527

Contaminated Media: Soil
Action ID: 1
Operable Unit: 01

Action Name: Record of Decision
Action Taken Date: 06/20/1996
Event Code: Not reported
Contact Name: Not reported
Contact Telephone: Not reported
Event: Not reported

Federal Facility: Y
Fiscal Year: 1996

NPL Status: Currently on the Final NPL

Superfund Alternative Agreement: N

Latitude: 33.906389 Longitude: -117.255700

EPA ID: CA4570024527

Contaminated Media: Soil
Action ID: 1
Operable Unit: 01

Action Name:
Record of Decision
Action Taken Date:
06/20/1996
Event Code:
Not reported
Contact Name:
Not reported
Contact Telephone:
Not reported
Event:
Not reported

Federal Facility: Y
Fiscal Year: 1996

NPL Status: Currently on the Final NPL

Superfund Alternative Agreement:

Latitude: 33.906389 Longitude: -117.255700

EPA ID: CA4570024527

Contaminated Media: Soil
Action ID: 1
Operable Unit: 01

Action Name: Record of Decision
Action Taken Date: 06/20/1996
Event Code: Not reported
Contact Name: Not reported

MAP FINDINGS Map ID Direction

Distance

**EDR ID Number** Elevation Site Database(s) **EPA ID Number** 

MARCH AIR FORCE BASE (Continued)

1000169261

Contact Telephone: Not reported Not reported Event:

Federal Facility: Υ Fiscal Year: 1996

NPL Status: Currently on the Final NPL

Superfund Alternative Agreement:

Latitude: 33.906389 -117.255700 Longitude:

EPA ID: CA4570024527 Contaminated Media: Groundwater

Action ID: Operable Unit: 01

Action Name: Record of Decision 06/20/1996 Action Taken Date: Not reported Event Code: Contact Name: Not reported Contact Telephone: Not reported Event: Not reported Federal Facility:

Fiscal Year: 1996

NPL Status: Currently on the Final NPL

Superfund Alternative Agreement:

Latitude: 33.906389 -117.255700 Longitude:

EPA ID: CA4570024527 Contaminated Media: Groundwater

Action ID: Operable Unit: 01

Action Name: Record of Decision Action Taken Date: 06/20/1996 **Event Code:** Not reported Contact Name: Not reported Contact Telephone: Not reported Not reported Event:

Federal Facility: Fiscal Year: 1996

Currently on the Final NPL NPL Status:

Superfund Alternative Agreement:

Latitude: 33.906389 Longitude: -117.255700

EPA ID: CA4570024527 Contaminated Media: Free-phase NAPL

Action ID: Operable Unit: 01

Action Name: Record of Decision 06/20/1996 Action Taken Date: **Event Code:** Not reported Not reported Contact Name: Contact Telephone: Not reported Not reported Event:

Federal Facility: Fiscal Year:

NPL Status: Currently on the Final NPL

Superfund Alternative Agreement:

Distance Elevation

Site Database(s) EPA ID Number

MARCH AIR FORCE BASE (Continued)

1000169261

**EDR ID Number** 

Latitude: 33.906389 Longitude: -117.255700

EPA ID: CA4570024527 Contaminated Media: Groundwater

Action ID: 1
Operable Unit: 01

Action Name:

Action Taken Date:

Contact Name:

Contact Telephone:

Action Taken Date:

O6/20/1996

Not reported

Not reported

Not reported

Not reported

Not reported

Not reported

Federal Facility: Y
Fiscal Year: 1996

NPL Status: Currently on the Final NPL

Superfund Alternative Agreement: N

Latitude: 33.906389 Longitude: -117.255700

EPA ID: CA4570024527 Contaminated Media: Free-phase NAPL

Action ID: 1
Operable Unit: 01

Action Name:

Action Name:

Action Taken Date:

Event Code:

Contact Name:

Contact Telephone:

Event:

Action Taken Date:

O6/20/1996

Not reported

Not reported

Not reported

Not reported

Not reported

Federal Facility: Y
Fiscal Year: 1996

NPL Status: Currently on the Final NPL

Superfund Alternative Agreement: N

Latitude: 33.906389 Longitude: -117.255700

EPA ID: CA4570024527

Contaminated Media: Soil Action ID: 1
Operable Unit: 01

Action Name:

Action Taken Date:

Contact Name:

Contact Telephone:

Event:

Contact Telephone:

Contact T

Fiscal Year: 1996

NPL Status: Currently on the Final NPL

Superfund Alternative Agreement:

Latitude: 33.906389 Longitude: -117.255700

EPA ID: CA4570024527

Contaminated Media: Soil Action ID: 1

Direction Distance

Elevation Site Database(s) **EPA ID Number** 

## MARCH AIR FORCE BASE (Continued)

1000169261

**EDR ID Number** 

Operable Unit: 01

Record of Decision Action Name: Action Taken Date: 06/20/1996 **Event Code:** Not reported Contact Name: Not reported Not reported Contact Telephone: Not reported Event:

Federal Facility: Fiscal Year: 1996

NPL Status: Currently on the Final NPL

Superfund Alternative Agreement:

33.906389 Latitude: -117.255700 Longitude:

CA4570024527 EPA ID: Contaminated Media: Groundwater

Action ID: Operable Unit: 02

Action Name: Record of Decision Action Taken Date: 04/01/2004 Event Code: Not reported Contact Name: Not reported Contact Telephone: Not reported Event: Not reported

Federal Facility: Fiscal Year: 2004

NPL Status: Currently on the Final NPL

Superfund Alternative Agreement:

33.906389 Latitude: -117.255700 Longitude:

EPA ID: CA4570024527 Contaminated Media: Solid Waste

Action ID: 02 Operable Unit:

Action Name: Record of Decision Action Taken Date: 04/01/2004 **Event Code:** Not reported Not reported Contact Name: Not reported Contact Telephone: Event: Not reported

Federal Facility: Fiscal Year: 2004

Currently on the Final NPL NPL Status:

Superfund Alternative Agreement:

33.906389 Latitude: Longitude: -117.255700

#### US INST CONTROLS:

Name: MARCH AIR FORCE BASE

Address: 22 CSG/CC Not reported Address 2:

City,State,Zip: RIVERSIDE, CA 92518 EPA ID: CA4570024527 Action Name: **ROD** Amendment 1

Action ID:

Direction Distance

Elevation Site Database(s) EPA ID Number

## MARCH AIR FORCE BASE (Continued)

1000169261

**EDR ID Number** 

Operable Unit: 01

Actual Date: 08/01/2017
Contaminated Media: Soil Gas
Event Code: Not reported
Contact Name: Not reported
Contact Telephone: Not reported
Event: Not reported

Federal Facility: Y
Fiscal Year: 2017

NPL Status: Currently on the Final NPL

Superfund Alternative Agreement: N

Latitude: 33.906389 Longitude: -117.255700

Name: MARCH AIR FORCE BASE

Address: 22 CSG/CC Address 2: Not reported

City,State,Zip: RIVERSIDE, CA 92518 EPA ID: CA4570024527 Action Name: Record of Decision

Action ID: 3 Operable Unit: 04 09/29/2005 Actual Date: Contaminated Media: Soil Not reported Event Code: Contact Name: Not reported Contact Telephone: Not reported Event: Not reported

Federal Facility: Y
Fiscal Year: 2005

NPL Status: Currently on the Final NPL

Superfund Alternative Agreement: N

Latitude: 33.906389 Longitude: -117.255700

Name: MARCH AIR FORCE BASE

Address: 22 CSG/CC Address 2: Not reported

City,State,Zip: RIVERSIDE, CA 92518
EPA ID: CA4570024527
Action Name: Record of Decision

Action ID: 4
Operable Unit: 02

Actual Date: 05/11/2004
Contaminated Media: Groundwater
Event Code: Not reported
Contact Name: Not reported
Contact Telephone: Not reported
Event: Not reported
Federal Facility: Y

Fiscal Year: 2004

NPL Status: Currently on the Final NPL

Superfund Alternative Agreement: N
Latitude: 33.906389
Longitude: -117.255700

Name: MARCH AIR FORCE BASE

Direction Distance

Elevation Site Database(s) EPA ID Number

## MARCH AIR FORCE BASE (Continued)

1000169261

**EDR ID Number** 

Address: 22 CSG/CC Address 2: Not reported

City,State,Zip: RIVERSIDE, CA 92518
EPA ID: CA4570024527
Action Name: Record of Decision

Action ID: 4
Operable Unit: 02
Actual Date: 05/11/2004
Contaminated Media: Soil

Event Code: Not reported
Contact Name: Not reported
Contact Telephone: Not reported
Event: Not reported

Federal Facility: Y
Fiscal Year: 2004

NPL Status: Currently on the Final NPL

Superfund Alternative Agreement: N

Latitude: 33.906389 Longitude: -117.255700

Name: MARCH AIR FORCE BASE

Address: 22 CSG/CC Address 2: Not reported

City,State,Zip: RIVERSIDE, CA 92518
EPA ID: CA4570024527
Action Name: Record of Decision

Action ID: 5
Operable Unit: 02
Actual Date: 09/30/2005
Contaminated Media: Soil

Event Code: Not reported
Contact Name: Not reported
Contact Telephone: Not reported
Event: Not reported

Federal Facility: Y
Fiscal Year: 2005

NPL Status: Currently on the Final NPL

Superfund Alternative Agreement: N

Latitude: 33.906389 Longitude: -117.255700

Name: MARCH AIR FORCE BASE

Address: 22 CSG/CC Address 2: Not reported

City,State,Zip: RIVERSIDE, CA 92518
EPA ID: CA4570024527
Action Name: Record of Decision

Action ID: 7
Operable Unit: 02

Actual Date: 04/01/2004
Contaminated Media: Groundwater
Event Code: Not reported
Contact Name: Not reported
Contact Telephone: Not reported
Event: Not reported

Federal Facility: Y
Fiscal Year: 2004

Direction
Distance

Elevation Site Database(s) EPA ID Number

## MARCH AIR FORCE BASE (Continued)

1000169261

**EDR ID Number** 

NPL Status: Currently on the Final NPL

Superfund Alternative Agreement: N
Latitude: 33.906389
Longitude: -117.255700

Name: MARCH AIR FORCE BASE

Address: 22 CSG/CC Address 2: Not reported

City,State,Zip: RIVERSIDE, CA 92518
EPA ID: CA4570024527
Action Name: Record of Decision

Action ID: 7
Operable Unit: 02
Actual Date: 04/01/2004
Contaminated Media: Soil
Event Code: Not reported

Contact Name: Not reported
Contact Telephone: Not reported
Event: Not reported

Federal Facility: Y
Fiscal Year: 2004

NPL Status: Currently on the Final NPL

Superfund Alternative Agreement: N

Latitude: 33.906389 Longitude: -117.255700

Name: MARCH AIR FORCE BASE

Address: 22 CSG/CC Address 2: Not reported

City,State,Zip: RIVERSIDE, CA 92518
EPA ID: CA4570024527
Action Name: Record of Decision

Action ID: 7
Operable Unit: 02
Actual Date: 04/01/2004
Contaminated Media: Solid Waste
Event Code: Not reported
Contact Name: Not reported
Contact Telephone: Not reported
Event: Not reported

Federal Facility: Y
Fiscal Year: 2004

NPL Status: Currently on the Final NPL

Superfund Alternative Agreement: N

Latitude: 33.906389 Longitude: -117.255700

ROD:

Name: MARCH AIR FORCE BASE

Address: 22 CSG/CC

City,State,Zip: RIVERSIDE, CA 92518 EPA ID: CA4570024527

RG: 9
Site ID: 902761
Action: FF ESD

Operable Unit Number: EAST MARCH - SOILS/GW

SEQ ID: 1

Direction Distance

Elevation Site Database(s) EPA ID Number

#### MARCH AIR FORCE BASE (Continued)

1000169261

**EDR ID Number** 

Action Completion: 2000-08-24 00:00:00

NPL Status: Final
Non NPL Status: Not reported

Name: MARCH AIR FORCE BASE

Address: 22 CSG/CC

City,State,Zip: RIVERSIDE, CA 92518

EPA ID: CA4570024527

RG: 9 Site ID: 902761

Action: FF ROD (RCRA Statement of Basis/RTC)

Operable Unit Number: EAST MARCH - SOILS/GW

SEQ ID: 1

Action Completion: 1996-06-20 00:00:00

NPL Status: Final
Non NPL Status: Not reported

Name: MARCH AIR FORCE BASE

Address: 22 CSG/CC

City,State,Zip: RIVERSIDE, CA 92518 EPA ID: CA4570024527

RG: 9

Site ID: 902761

Action: FF ROD (RCRA Statement of Basis/RTC)

Operable Unit Number: BASEWIDE

SEQ ID:

Action Completion: 2005-09-29 00:00:00

NPL Status: Final
Non NPL Status: Not reported

Name: MARCH AIR FORCE BASE

Address: 22 CSG/CC

City, State, Zip: RIVERSIDE, CA 92518

EPA ID: CA4570024527

RG: 9 Site ID: 902761

Action: FF ROD (RCRA Statement of Basis/RTC)

Operable Unit Number: WEST MARCH - SOILS/GW

SEQ ID: 4

Action Completion: 2004-05-11 00:00:00

NPL Status: Final
Non NPL Status: Not reported

Name: MARCH AIR FORCE BASE

Address: 22 CSG/CC

City,State,Zip: RIVERSIDE, CA 92518
EPA ID: CA4570024527
RG: 9

Site ID: 902761

Action: FF ROD (RCRA Statement of Basis/RTC)

Operable Unit Number: WEST MARCH - SOILS/GW

SEQ ID: 5

Action Completion: 2005-09-30 00:00:00

NPL Status: Final
Non NPL Status: Not reported

Name: MARCH AIR FORCE BASE

Direction Distance

Elevation Site Database(s) **EPA ID Number** 

## MARCH AIR FORCE BASE (Continued)

1000169261

**EDR ID Number** 

Address: 22 CSG/CC

RIVERSIDE, CA 92518 City,State,Zip: EPA ID: CA4570024527

RG: Site ID: 902761

FF ROD (RCRA Statement of Basis/RTC) Action:

Operable Unit Number: SITEWIDE GW

SEQ ID:

Action Completion: 2019-04-22 00:00:00

NPL Status: Final Non NPL Status: Not reported

MARCH AIR FORCE BASE Name:

Address: 22 CSG/CC

RIVERSIDE, CA 92518 City,State,Zip: EPA ID: CA4570024527

RG: Site ID: 902761

Action: FF ROD (RCRA Statement of Basis/RTC)

Operable Unit Number: WEST MARCH - SOILS/GW

SEQ ID:

Action Completion: 2004-04-01 00:00:00

NPL Status: Final Non NPL Status: Not reported

Name: MARCH AIR FORCE BASE

Address: 22 CSG/CC

City,State,Zip: RIVERSIDE, CA 92518 CA4570024527

EPA ID:

RG: Site ID: 902761

Action: FF ROD Amendment Operable Unit Number: EAST MARCH - SOILS/GW

SEQ ID:

Action Completion: 2017-08-01 00:00:00

NPL Status: Final Non NPL Status: Not reported

MARCH AIR FORCE BASE Name:

Address: 22 CSG/CC

City,State,Zip: RIVERSIDE, CA 92518 EPA ID: CA4570024527

RG: 9

Site ID: 902761

FF ROD Amendment Action:

Operable Unit Number: EAST MARCH - SOILS/GW

SEQ ID:

Action Completion: 2019-02-25 00:00:00

NPL Status: Final Non NPL Status: Not reported

Name: MARCH AIR FORCE BASE

22 CSG/CC Address:

City,State,Zip: RIVERSIDE, CA 92518

EPA ID: CA4570024527

RG: Site ID: 902761

Direction Distance

**EDR ID Number** Elevation Site Database(s) **EPA ID Number** 

MARCH AIR FORCE BASE (Continued)

1000169261

Action: FF ROD Amendment WEST MARCH - SOILS/GW Operable Unit Number:

SEQ ID: 3

Action Completion: 2016-12-12 00:00:00

NPL Status: Final Non NPL Status: Not reported

PRP:

PRP Name: STATE OF CALIFORNIA/DEPT. OF HEALTH SERVICES

STATE OF CALIFORNIA/DEPT. OF WATER QUALITY

U.S. AIR FORCE U.S. AIR FORCE

AOC, LLC **CERS HAZ WASTE** S113467223 Α1

WNW 18080 HARVILL AVE **HAZNET** N/A < 1/8

**PERRIS, CA 92571 CIWQS** 0.006 mi. **CERS** 31 ft. Site 1 of 2 in cluster A **HWTS** 

Relative: CERS HAZ WASTE:

Higher AOC, LLC Name:

18080 HARVILL AVE Address: Actual: 1532 ft. City,State,Zip: **PERRIS, CA 92571** 

> Site ID: 92589 CERS ID: 10321216

**CERS** Description: Hazardous Waste Generator

HAZNET:

AOC LLC Name:

Address: 18080 HARVILL AVE

Address 2: Not reported

City, State, Zip: PERRIS, CA 925707387 Contact: JUAN MONTALVO Telephone: 9519439708 Mailing Name: Not reported 19991 SEATON AVE Mailing Address:

Year: 2013

Gepaid: CAL000343094 TSD EPA ID: TND000772186

CA Waste Code: 181 - Other inorganic solid waste

Disposal Method:

Tons: 0.0875

Year: 2012

Gepaid: CAL000343094 TSD EPA ID: IND000646943

CA Waste Code: 181 - Other inorganic solid waste

Disposal Method: H141 - Storage, Bulking, And/Or Transfer Off Site--No

Treatment/Reovery (H010-H129) Or (H131-H135)

Tons: 0.225

2010 Year:

Gepaid: CAL000343094 TSD EPA ID: IND000646943

CA Waste Code: 181 - Other inorganic solid waste

Disposal Method: H141 - Storage, Bulking, And/Or Transfer Off Site--No

Treatment/Reovery (H010-H129) Or (H131-H135)

Direction Distance

**EDR ID Number** Elevation Site Database(s) **EPA ID Number** 

AOC, LLC (Continued) S113467223

Tons: 0.425

2010 Year:

Gepaid: CAL000343094 TSD EPA ID: IND000646943

CA Waste Code:

Disposal Method: H020 - Solvents Recovery

Tons: 0.35

Additional Info:

Year: 2012

Gen EPA ID: CAL000343094

Shipment Date: 20120703 Creation Date: 5/5/2013 22:15:07 Receipt Date: 20120721 Manifest ID: 008983633JJK Trans EPA ID: INR000123497 Trans Name: Not reported OKD981588791 Trans 2 EPA ID: Trans 2 Name: Not reported TSDF EPA ID: IND000646943 Trans Name: Not reported TSDF Alt EPA ID: Not reported TSDF Alt Name: Not reported

181 - Other inorganic solid waste Organics Waste Code Description:

RCRA Code: U190

Meth Code: H141 - Storage, Bulking, And/Or Transfer Off Site--No

Treatment/Reovery (H010-H129) Or (H131-H135)

Quantity Tons: 0.225 Waste Quantity: 450 Quantity Unit: Ρ Additional Code 1: U147 Additional Code 2: Not reported Additional Code 3: Not reported Additional Code 4: Not reported Additional Code 5: Not reported

Additional Info:

2010 Year:

Gen EPA ID: CAL000343094

Shipment Date: 20100811

Creation Date: 1/26/2011 18:30:24 Receipt Date: 20100817 Manifest ID: 007690236JJK Trans EPA ID: OKD981588791 Trans Name: TRIAD TRANSPORT

Trans 2 EPA ID: Not reported Trans 2 Name: Not reported IND000646943 TSDF EPA ID:

Trans Name: POLLUTION CONTROL INDUSTRIES

TSDF Alt EPA ID: Not reported TSDF Alt Name: Not reported Waste Code Description: - Not reported

Direction Distance

Elevation Site Database(s) EPA ID Number

AOC, LLC (Continued) S113467223

RCRA Code: D352

Meth Code: H020 - Solvents Recovery

Quantity Tons:

Waste Quantity:

Quantity Unit:

Additional Code 1:

Additional Code 2:

Additional Code 3:

Additional Code 4:

Additional Code 4:

Additional Code 5:

Not reported

Not reported

Shipment Date: 20100811

Creation Date: 1/26/2011 18:30:24

 Receipt Date:
 20100817

 Manifest ID:
 007690236JJK

 Trans EPA ID:
 OKD981588791

 Trans Name:
 TRIAD TRANSPORT

Trans 2 EPA ID:

Trans 2 Name:

TSDF EPA ID:

Not reported

Not reported

IND000646943

Trans Name: POLLUTION CONTROL INDUSTRIES

TSDF Alt EPA ID: Not reported TSDF Alt Name: Not reported

Waste Code Description: 181 - Other inorganic solid waste Organics

RCRA Code: U190

Meth Code: H141 - Storage, Bulking, And/Or Transfer Off Site--No

Treatment/Reovery (H010-H129) Or (H131-H135)

Quantity Tons:0.425Waste Quantity:850Quantity Unit:PAdditional Code 1:U147Additional Code 2:Not reportedAdditional Code 3:Not reportedAdditional Code 4:Not reportedAdditional Code 5:Not reported

Additional Info:

Year: 2013

Gen EPA ID: CAL000343094

Shipment Date: 20130913

Creation Date: 2/18/2014 22:15:06

 Receipt Date:
 20130926

 Manifest ID:
 011905270JJK

 Trans EPA ID:
 CAR000163097

Trans Name: K-VAC ENVIRONMENTAL SERVICES

Trans 2 EPA ID: CAR000127922

Trans 2 Name: RUST & SON'S TRUCKING

TSDF EPA ID: TND000772186

Trans Name: TRADEBE TREATMENT AND RECYCLING OF TN LLC

TSDF Alt EPA ID: Not reported TSDF Alt Name: Not reported

Waste Code Description: 181 - Other inorganic solid waste Organics

RCRA Code: U190

Meth Code: - Not reported

Quantity Tons: 0.05 Waste Quantity: 100

Direction Distance

Elevation Site Database(s) EPA ID Number

AOC, LLC (Continued) S113467223

Quantity Unit:PAdditional Code 1:U147Additional Code 2:Not reportedAdditional Code 3:Not reportedAdditional Code 4:Not reportedAdditional Code 5:Not reported

 Shipment Date:
 20130318

 Creation Date:
 8/23/2013 22:15:06

 Receipt Date:
 20130408

 Manifest ID:
 010836613JJK

 Manifest ID:
 010836613JJK

 Trans EPA ID:
 CAR000163097

Trans Name: K-VAC ENVIRONMENTAL SERVICES

Trans 2 EPA ID: CAR000187922

Trans 2 Name: RUST & SON'S TRUCKING INC

TSDF EPA ID: TND000772186

Trans Name: TRADEBE TREATMENT AND RECYCLING OF TN LLC

TSDF Alt EPA ID: Not reported TSDF Alt Name: Not reported

Waste Code Description: 181 - Other inorganic solid waste Organics

RCRA Code: U190

Meth Code:

Quantity Tons:

Waste Quantity:

Quantity Unit:

Additional Code 1:

Additional Code 2:

Additional Code 3:

Not reported

Not reported

Additional Code 4: Not reported Additional Code 5: Not reported

CIWQS:

Name: AOC LLC

Address: 18080 HARVILL AVE City,State,Zip: PERRIS, CA 92570

Agency: Alpha Corp

Agency Address: 19991 Seaton Ave, Perris, CA 92570
Place/Project Type: Construction - Industrial, Transportation

SIC/NAICS: Not reported

Region: 8

Program: CONSTW Regulatory Measure Status: Terminated

Regulatory Measure Type: Storm water construction

Order Number: 99-08DW WDID: 8 33C306182 NPDES Number: CAS000002 Adoption Date: Not reported Effective Date: 08/09/1996 Termination Date: 05/24/2010 Expiration/Review Date: Not reported Design Flow: Not reported Major/Minor: Not reported Complexity: Not reported TTWQ: Not reported

Enforcement Actions within 5 years: 0
Violations within 5 years: 0

Latitude: 33.857306

Direction Distance

Elevation Site Database(s) EPA ID Number

AOC, LLC (Continued) S113467223

Longitude: -117.261421

CERS:

Name: AOC, LLC

Address: 18080 HARVILL AVE City, State, Zip: PERRIS, CA 92571

Site ID: 92589 CERS ID: 10321216

CERS Description: Chemical Storage Facilities

Violations:

 Site ID:
 92589

 Site Name:
 AOC, LLC

 Violation Date:
 07-27-2016

 Citation:
 Un-Specified

Violation Description: Business Plan Program - Operations/Maintenance - General Local

Ordinance

Violation Notes: Returned to compliance on 07/27/2016.

Violation Division: Riverside County Department of Env Health

Violation Program: HMRRP
Violation Source: CERS,

 Site ID:
 92589

 Site Name:
 AOC, LLC

 Violation Date:
 11-06-2019

Citation: HSC 6.95 25505(c) - California Health and Safety Code, Chapter 6.95,

Section(s) 25505(c)

Violation Description: Failure to have a business plan readily available to personnel of the

business or the unified program facility with responsibilities for

emergency response or training.

Violation Notes: Returned to compliance on 11/06/2019.
Violation Division: Riverside County Department of Env Health

Violation Program: HMRRP Violation Source: CERS,

Evaluation:

Eval General Type: Compliance Evaluation Inspection

Eval Date: 11-06-2019

Violations Found: No

Eval Type: Routine done by local agency
Eval Notes: No waste was observed on site.

Eval Division: Riverside County Department of Env Health

Eval Program: HW Eval Source: CERS,

Eval General Type: Compliance Evaluation Inspection

Eval Date: 07-27-2016 Violations Found: Yes

Eval Type: Routine done by local agency

Eval Notes: Not reported

Eval Division: Riverside County Department of Env Health

Eval Program: HMRRP Eval Source: CERS,

Eval General Type: Compliance Evaluation Inspection

Eval Date: 07-27-2016

Violations Found: No

Direction Distance

**EDR ID Number** Elevation Site Database(s) **EPA ID Number** 

AOC, LLC (Continued) S113467223

Eval Type: Routine done by local agency

Eval Notes: Not reported

Eval Division: Riverside County Department of Env Health

Eval Program: HW **Eval Source:** CERS,

Eval General Type: Compliance Evaluation Inspection

11-06-2019 Eval Date: Violations Found: Yes

Eval Type: Routine done by local agency

**Eval Notes:** Not reported

Riverside County Department of Env Health **Eval Division:** 

**HMRRP** Eval Program: **Eval Source:** CERS,

Affiliation:

Affiliation Type Desc: Identification Signer **Entity Name:** Juan Montalvo

**Entity Title:** Environmental Health and Safety Leader

Affiliation Address: Not reported Affiliation City: Not reported Affiliation State: Not reported Affiliation Country: Not reported Affiliation Zip: Not reported

Affiliation Phone:

Affiliation Type Desc: Legal Owner

**Entity Name:** THE ALPHA CORPORATION OF TENNESSEE

**Entity Title:** Not reported Affiliation Address: 950 Hwy 57 Street

Affiliation City: Collierville Affiliation State: ΤN

**United States** Affiliation Country: Affiliation Zip: 38017-0818 Affiliation Phone: (901) 854-2800,

**CUPA** District Affiliation Type Desc:

**Entity Name:** Riverside Cnty Env Health

Entity Title: Not reported

Affiliation Address: 4065 County Circle Drive, Room 104

Affiliation City: Riverside Affiliation State: CA

Affiliation Country: Not reported Affiliation Zip: 92503

Affiliation Phone: (951) 358-5055,

Affiliation Type Desc: **Document Preparer** JUAN MONTALVO **Entity Name:** Entity Title: Not reported Affiliation Address: Not reported Affiliation City: Not reported Affiliation State: Not reported Not reported Affiliation Country: Affiliation Zip: Not reported

Affiliation Phone:

Affiliation Type Desc: Operator

Direction Distance

Elevation Site Database(s) EPA ID Number

AOC, LLC (Continued) S113467223

AOC, LLC Entity Name: Not reported Entity Title: Affiliation Address: Not reported Affiliation City: Not reported Affiliation State: Not reported Affiliation Country: Not reported Affiliation Zip: Not reported Affiliation Phone: (951) 657-5161,

Affiliation Type Desc: Property Owner

Entity Name: THE ALPHA CORPORATION OF TENNESSEE

Entity Title: Not reported
Affiliation Address: 950 Hwy 57 Street

Affiliation City: Collierville
Affiliation State: TN

Affiliation Country: United States
Affiliation Zip: 38017-0818
Affiliation Phone: (901) 854-2800.

Affiliation Type Desc: Environmental Contact

Entity Name: Juan Montalvo Entity Title: Not reported

Affiliation Address: 19991 Seaton Avenue

Affiliation City: Perris
Affiliation State: CA

Affiliation Country: Not reported Affiliation Zip: 92570
Affiliation Phone: ,

Affiliation Type Desc: Facility Mailing Address
Entity Name: Mailing Address
Entity Title: Not reported
Affiliation Address: 19991 Seaton Ave

Affiliation City: Perris
Affiliation State: CA

Affiliation Country: Not reported Affiliation Zip: 92570
Affiliation Phone: ,

Affiliation Type Desc: Parent Corporation

Entity Name: AOC LLC
Entity Title: Not reported
Affiliation Address: Not reported
Affiliation City: Not reported
Affiliation State: Not reported
Affiliation Country: Not reported
Affiliation Zip: Not reported

Affiliation Phone:

HWTS:

Name: AOC LLC

 Address:
 18080 HARVILL AVE

 Address 2:
 Not reported

 City,State,Zip:
 PERRIS, CA 92570

 EPA ID:
 CAL000343094

Inactive Date: CAL0003430

Direction Distance

**EDR ID Number** Elevation Site Database(s) **EPA ID Number** 

AOC, LLC (Continued) S113467223

Create Date: 05/19/2009 Last Act Date: Not reported Mailing Name: Not reported Mailing Address: 19991 SEATON AVE

Mailing Address 2: Not reported

Mailing City, State, Zip: PERRIS, CA 925700818

Owner Name: THE ALPHA CORPORATION OF TENNESSEE

Owner Address: 950 HWY 57 STREET

Owner Address 2: Not reported

Owner City, State, Zip: COLLIERVILLE, TN 380170818 Contact Name: JUAN MONTALVO EHS LEADER

Contact Address: 19991 SEATON AVE Contact Address 2: Not reported City, State, Zip: **PERRIS, CA 92570** 

Facility Status: Active Facility Type: **PERMANENT** STATE Category: Latitude: 33.857317 Longitude: -117.261421

NAICS:

EPA ID: CAL000343094

Create Date: 2009-05-19 08:10:04.817

NAICS Code:

NAICS Description: Plastics Material and Resin Manufacturing

Issued EPA ID Date: 2009-05-19 08:10:04.78700

Inactive Date: Not reported Facility Name: AOC LLC

Facility Address: 18080 HARVILL AVE

Facility Address 2: Not reported **PERRIS** Facility City: Facility County: Not reported

Facility State: CA

925707387 Facility Zip:

**A2 AOC LLC** RCRA NonGen / NLR 1024823170 18080 HARVILL AVE WNW CAL000343094

**PERRIS, CA 92570** < 1/8

0.006 mi.

Site 2 of 2 in cluster A

Relative: RCRA NonGen / NLR:

Higher Date Form Received by Agency: 20090519

**AOC LLC** Handler Name: Actual:

Handler Address: 18080 HARVILL AVE 1532 ft. Handler City, State, Zip: PERRIS, CA 92570-7387

EPA ID: CAL000343094

Contact Name: JUAN MONTALVO EHS LEADER

Contact Address: 19991 SEATON AVE Contact City, State, Zip: **PERRIS, CA 92570** Contact Telephone: 951-943-9708 951-657-8370 Contact Fax:

Contact Email: JMONTALVO@AOC-RESINS.COM

Contact Title: Not reported

EPA Region: 09

Land Type: Not reported Federal Waste Generator Description: Not a generator, verified Map ID MAP FINDINGS Direction

Distance

**EDR ID Number** Elevation Site **EPA ID Number** Database(s)

**AOC LLC (Continued)** 1024823170

Non-Notifier: Not reported Biennial Report Cycle: Not reported Not reported Accessibility: Active Site Indicator: Handler Activities State District Owner: Not reported State District: Not reported Mailing Address:

19991 SEATON AVE Mailing City, State, Zip: PERRIS, CA 92570-0818

Owner Name: THE ALPHA CORPORATION OF TENNESSEE

Owner Type:

JUAN MONTALVO EHS LEADER Operator Name:

Operator Type: Other Short-Term Generator Activity: No Importer Activity: No Mixed Waste Generator: No Transporter Activity: No Transfer Facility Activity: Nο Recycler Activity with Storage: No Small Quantity On-Site Burner Exemption: No Smelting Melting and Refining Furnace Exemption: No **Underground Injection Control:** No Off-Site Waste Receipt: No Universal Waste Indicator: Yes Universal Waste Destination Facility: Yes Federal Universal Waste: No

Active Site Fed-Reg Treatment Storage and Disposal Facility: Not reported Active Site Converter Treatment storage and Disposal Facility: Not reported Active Site State-Reg Treatment Storage and Disposal Facility: Not reported

Active Site State-Reg Handler: Federal Facility Indicator:

Not reported Hazardous Secondary Material Indicator: N

Sub-Part K Indicator: Not reported

Commercial TSD Indicator: No

Treatment Storage and Disposal Type: Not reported 2018 GPRA Permit Baseline: Not on the Baseline 2018 GPRA Renewals Baseline: Not on the Baseline Permit Renewals Workload Universe: Not reported Permit Workload Universe: Not reported Permit Progress Universe: Not reported Post-Closure Workload Universe: Not reported Closure Workload Universe: Not reported

202 GPRA Corrective Action Baseline: No Corrective Action Workload Universe: No Subject to Corrective Action Universe: No Non-TSDFs Where RCRA CA has Been Imposed Universe: No TSDFs Potentially Subject to CA Under 3004 (u)/(v) Universe: No TSDFs Only Subject to CA under Discretionary Auth Universe:

Corrective Action Priority Ranking: No NCAPS ranking

Environmental Control Indicator: No Institutional Control Indicator: Nο Human Exposure Controls Indicator: N/A Groundwater Controls Indicator: N/A

Operating TSDF Universe: Not reported Full Enforcement Universe: Not reported

Significant Non-Complier Universe: No Unaddressed Significant Non-Complier Universe: No Addressed Significant Non-Complier Universe: No

Map ID MAP FINDINGS
Direction

Distance Elevation Site

Database(s)

AOC LLC (Continued) 1024823170

Significant Non-Complier With a Compliance Schedule Universe: No

Financial Assurance Required: Not reported Handler Date of Last Change: 20180905 Recognized Trader-Importer: No Recognized Trader-Exporter: No Importer of Spent Lead Acid Batteries: No Exporter of Spent Lead Acid Batteries: No Recycler Activity Without Storage: No Manifest Broker: No Sub-Part P Indicator: No

Handler - Owner Operator:

Owner/Operator Indicator: Owner

Owner/Operator Name: THE ALPHA CORPORATION OF TENNESSEE

Legal Status:OtherDate Became Current:Not reportedDate Ended Current:Not reported

Owner/Operator Address: 950 HWY 57 STREET

Owner/Operator City, State, Zip: COLLIERVILLE, TN 38017-0818

Owner/Operator Telephone: 901-854-2850
Owner/Operator Telephone Ext: Not reported
Owner/Operator Fax: Not reported
Owner/Operator Email: Not reported

Owner/Operator Indicator: Operator

Owner/Operator Name: JUAN MONTALVO EHS LEADER

Other

Date Became Current:

Date Ended Current:

Owner/Operator Address:

Owner/Operator City,State,Zip:

Owner/Operator Telephone:

Owner/Operator Telephone Ext:

Owner/Operator For:

Not reported

Not reported

Not reported

Not reported

Owner/Operator Telephone Ext:

Owner/Operator Fax:

Owner/Operator Email:

Not reported

Not reported

Historic Generators:

Legal Status:

Receive Date: 20090519

Handler Name: AOC LLC

Federal Waste Generator Description: Not a generator, verified

State District Owner: Not reported

Large Quantity Handler of Universal Waste: No Recognized Trader Importer: No Recognized Trader Exporter: No Spent Lead Acid Battery Importer: No Spent Lead Acid Battery Exporter: No Current Record: Yes

Non Storage Recycler Activity: Not reported Electronic Manifest Broker: Not reported

List of NAICS Codes and Descriptions:

NAICS Code: 325211

NAICS Description: PLASTICS MATERIAL AND RESIN MANUFACTURING

**EDR ID Number** 

**EPA ID Number** 

MAP FINDINGS Map ID Direction

Distance

Elevation Site Database(s) **EPA ID Number** 

**AOC LLC (Continued)** 1024823170

4615 WADE AVE

Facility Has Received Notices of Violations:

Violations: No Violations Found

**Evaluation Action Summary:** 

**Evaluations:** No Evaluations Found

**WEST TOW INC** RCRA NonGen / NLR 1026056511

**ESE 4615 WADE AVE** 

**PERRIS, CA 92571** < 1/8

0.062 mi. 330 ft.

3

Relative: RCRA NonGen / NLR:

Date Form Received by Agency: Lower 20200214

WEST TOW INC Handler Name: Actual:

Handler Address: 1512 ft.

> Handler City, State, Zip: **PERRIS, CA 92571** EPA ID: CAL000452698 Contact Name: STEVE WESTBERG Contact Address: 4615 WADE AVE Contact City, State, Zip: **PERRIS, CA 92571** Contact Telephone: 951-760-8114 Contact Fax: 951-867-4045

SWESTTOW@GMAIL.COM Contact Email:

Contact Title: Not reported EPA Region: 09

Land Type: Not reported

Federal Waste Generator Description: Not a generator, verified

Non-Notifier: Not reported Biennial Report Cycle: Not reported Accessibility: Not reported Active Site Indicator: Not reported State District Owner: Not reported State District: Not reported

28134 GLENSIDE CT Mailing Address: Mailing City, State, Zip: MENIFEE, CA 92584 Owner Name: WEST TOW INC

Owner Type: Other

Operator Name: STEVE WESTBERG

Operator Type: Other Short-Term Generator Activity: No Importer Activity: Nο Mixed Waste Generator: No Transporter Activity: No Transfer Facility Activity: No Recycler Activity with Storage: No Small Quantity On-Site Burner Exemption: No Smelting Melting and Refining Furnace Exemption: No **Underground Injection Control:** No Off-Site Waste Receipt: No Universal Waste Indicator: Nο Universal Waste Destination Facility: No Federal Universal Waste: No

Active Site Fed-Reg Treatment Storage and Disposal Facility: Not reported Active Site Converter Treatment storage and Disposal Facility: Not reported Active Site State-Reg Treatment Storage and Disposal Facility: Not reported

**EDR ID Number** 

CAL000452698

Map ID MAP FINDINGS
Direction

Closure Workload Universe:

Distance EDR ID Number
Elevation Site EDR ID Number
Database(s) EPA ID Number

WEST TOW INC (Continued) 1026056511

Not reported

Active Site State-Reg Handler: -

Federal Facility Indicator:
Hazardous Secondary Material Indicator:
Sub-Part K Indicator:
Not reported
Not reported

Commercial TSD Indicator: No Treatment Storage and Disposal Type: Not reported 2018 GPRA Permit Baseline: Not on the Baseline 2018 GPRA Renewals Baseline: Not on the Baseline Permit Renewals Workload Universe: Not reported Permit Workload Universe: Not reported Permit Progress Universe: Not reported Post-Closure Workload Universe: Not reported

202 GPRA Corrective Action Baseline:

Corrective Action Workload Universe:

Subject to Corrective Action Universe:

No
Non-TSDFs Where RCRA CA has Been Imposed Universe:

TSDFs Potentially Subject to CA Under 3004 (u)/(v) Universe:

No
TSDFs Only Subject to CA under Discretionary Auth Universe:

No

Corrective Action Priority Ranking: No NCAPS ranking

Environmental Control Indicator:

Institutional Control Indicator:

Human Exposure Controls Indicator:

N/A

Groundwater Controls Indicator:

N/A

Operating TSDF Universe:

Full Enforcement Universe:

Significant Non-Complier Universe:

No
No

Significant Non-Complier Universe: No Unaddressed Significant Non-Complier Universe: No Addressed Significant Non-Complier Universe: No Significant Non-Complier With a Compliance Schedule Universe: No

Financial Assurance Required:
Handler Date of Last Change:
Recognized Trader-Importer:
No
Recognized Trader-Exporter:
No
Importer of Spent Lead Acid Batteries:
No
Exporter of Spent Lead Acid Batteries:
No
No

Recycler Activity Without Storage:NoManifest Broker:NoSub-Part P Indicator:No

Handler - Owner Operator:

Owner/Operator Indicator: Owner

Owner/Operator Name: WEST TOW INC

Legal Status:OtherDate Became Current:Not reportedDate Ended Current:Not reportedOwner/Operator Address:28134 GLENSIDE CTOwner/Operator City, State, Zip:MENIFEE, CA 92584

Owner/Operator Telephone: 951-445-7172
Owner/Operator Telephone Ext: Not reported
Owner/Operator Fax: Not reported
Owner/Operator Email: Not reported

Owner/Operator Indicator: Operator

Owner/Operator Name: STEVE WESTBERG

Legal Status: Other

Direction Distance

Elevation Site Database(s) EPA ID Number

WEST TOW INC (Continued) 1026056511

Date Became Current: Not reported Not reported Date Ended Current: Owner/Operator Address: 4615 WADE AVE Owner/Operator City, State, Zip: **PERRIS, CA 92571** Owner/Operator Telephone: 951-760-8114 Owner/Operator Telephone Ext: Not reported Owner/Operator Fax: Not reported Owner/Operator Email: Not reported

Historic Generators:

Receive Date: 20200214

Handler Name: WEST TOW INC

Federal Waste Generator Description: Not a generator, verified

State District Owner: Not reported

Large Quantity Handler of Universal Waste:

Recognized Trader Importer:

No
Recognized Trader Exporter:

No
Spent Lead Acid Battery Importer:

No
Spent Lead Acid Battery Exporter:

No
Current Record:

No

Non Storage Recycler Activity: Not reported Electronic Manifest Broker: Not reported

List of NAICS Codes and Descriptions:

NAICS Code: 811198

NAICS Description: ALL OTHER AUTOMOTIVE REPAIR AND MAINTENANCE

Facility Has Received Notices of Violations:

Violations: No Violations Found

**Evaluation Action Summary:** 

Evaluations: No Evaluations Found

PERRIS CAMPER SHELL CENTER EDR Hist Auto 1020989754

NE 4783 WADE AVE

< 1/8 PERRIS, CA 92571

0.084 mi. 444 ft.

Relative: EDR Hist Auto

Lower

Actual: Year: Name: Type:

1514 ft. 2002 PERRIS CAMPER SHELL CENTER Gasoline Service Stations

2003 PERRIS CAMPER SHELL CENTER Gasoline Service Stations
2004 PERRIS CAMPER SHELL CENTER Gasoline Service Stations

N/A

Direction Distance

Elevation Site Database(s) **EPA ID Number** 

**BELL GRAIN AND MILLING** LUST S105025544 NNW

17971 HWY 215 Cortese N/A

1/8-1/4 **PERRIS, CA 92570 HIST CORTESE** 0.133 mi. **CERS** 

703 ft.

Relative: LUST: Higher

**BELL GRAIN AND MILLING** Name: 17971 HIGHWAY 215 Address: Actual: **PERRIS, CA 92570** City,State,Zip: 1525 ft. Lead Agency: RIVERSIDE COUNTY LOP

Case Type: LUST Cleanup Site

Geo Track: http://geotracker.waterboards.ca.gov/profile\_report.asp?global\_id=T0606500208

Global Id: T0606500208 33.8591463393389 Latitude: Longitude: -117.260587245369 Status: Completed - Case Closed

12/13/1990 Status Date: Case Worker: SCB 083301648T RB Case Number:

Local Agency: RIVERSIDE COUNTY LOP Local Agency Warehouse File Location:

Local Case Number: 90793 Potential Media Affect: Soil Potential Contaminants of Concern: Gasoline Site History: Not reported

LUST:

Global Id: T0606500208

Contact Type: Local Agency Caseworker Contact Name: SHARON BOLTINGHOUSE Organization Name: RIVERSIDE COUNTY LOP 3880 LEMON ST SUITE 200 Address:

City: **RIVERSIDE** Email: sbolting@rivco.org 9519558980 Phone Number:

LUST:

Global Id: T0606500208 Action Type: **ENFORCEMENT** Date: 03/05/2009

File review - #RCDEH Upload Site File 9/5/2014 Action:

Global Id: T0606500208 Action Type: Other 08/28/1990 Date: Action: Leak Reported

Global Id: T0606500208 Action Type: Other 07/23/1990 Date: Action: Leak Stopped

Global Id: T0606500208 **ENFORCEMENT** Action Type: Date: 03/06/2009

Action: Closure/No Further Action Letter - #Site Closure

Global Id: T0606500208

Direction Distance

Elevation Site Database(s) EPA ID Number

### **BELL GRAIN AND MILLING (Continued)**

S105025544

**EDR ID Number** 

Action Type: ENFORCEMENT Date: 12/13/1990

Action: Closure/No Further Action Letter

 Global Id:
 T0606500208

 Action Type:
 Other

 Date:
 07/23/1990

 Action:
 Leak Discovery

LUST:

Global Id: T0606500208

Status: Open - Case Begin Date

Status Date: 07/23/1990

Global Id: T0606500208

Status: Open - Site Assessment

Status Date: 08/28/1990

Global Id: T0606500208

Status: Completed - Case Closed

Status Date: 12/13/1990

LUST REG 8:

Name: BELL GRAIN AND MILLING

Address: 17971 HWY 215

City: PERRIS Region: 8

County: Riverside

Regional Board: Santa Ana Region

Facility Status: Case Closed Case Number: 083301648T Local Case Num: 90793 Soil only Case Type: Substance: Gasoline Qty Leaked: Not reported Abate Method: Not reported Cross Street: Not reported CLOS Enf Type: Funding: Not reported

How Discovered: Subsurface Monitoring

How Stopped: Not reported Leak Cause: Not reported Not reported Leak Source: Global ID: T0606500208 How Stopped Date: 7/23/1990 Enter Date: 9/16/1990 Date Confirmation of Leak Began: Not reported Date Preliminary Assessment Began: Not reported Discover Date: 7/23/1990 **Enforcement Date:** 1/1/1965 12/13/1990 Close Date: Date Prelim Assessment Workplan Submitted: Not reported Date Pollution Characterization Began: Not reported Date Remediation Plan Submitted: Not reported Date Remedial Action Underway: Not reported

Direction Distance

**EDR ID Number** Elevation Site Database(s) **EPA ID Number** 

### **BELL GRAIN AND MILLING (Continued)**

S105025544

Date Post Remedial Action Monitoring: Not reported 9/16/1990 Enter Date: **GW Qualifies:** Not reported Soil Qualifies: Not reported Operator: Not reported Not reported Facility Contact: Not reported Interim: LUST Oversite Program: Latitude: 34.3502267 Longitude: -117.2493057 MTBE Date: Not reported Max MTBE GW: Not reported

MTBE Concentration: 0

Max MTBE Soil: Not reported

MTBE Fuel:

MTBE Tested: Site NOT Tested for MTBE.Includes Unknown and Not Analyzed.

MTBE Class:

PAH Staff: Staff Initials: UNK

Local Agency Lead Agency: 33000L Local Agency:

Hydr Basin #: UPPER MOJAVE RIVER V

Beneficial: Not reported Priority: Not reported Cleanup Fund Id: Not reported Work Suspended: Not reported

Summary: ALSO DIESEL CONTAMINATION

RIVERSIDE CO. LUST:

**BELL GRAIN & MILLING** Name:

Address: 17971 HWY 215 City,State,Zip: PERRIS, CA Region: **RIVERSIDE** Facility ID: 90793 Employee: Lehmann Site Closed: Yes Case Type: Soil only

Facility Status: closed/action completed Casetype Decode: Soil only is impacted Fstatus Decode: Closed/Action completed

CORTESE:

**BELL GRAIN AND MILLING** Name: 17971 HIGHWAY 215 Address: **PERRIS, CA 92570** City,State,Zip: Region: **CORTESE** 

Envirostor Id: Not reported Global ID: T0606500208 Site/Facility Type: LUST CLEANUP SITE

Cleanup Status: **COMPLETED - CASE CLOSED** 

Status Date: Not reported Not reported Site Code: Latitude: Not reported Longitude: Not reported Owner: Not reported Enf Type: Not reported

Direction Distance

**EDR ID Number** Elevation Site Database(s) **EPA ID Number** 

### **BELL GRAIN AND MILLING (Continued)**

S105025544

Swat R: Not reported Flag: active Order No: Not reported Waste Discharge System No: Not reported Effective Date: Not reported Region 2: Not reported WID Id: Not reported Solid Waste Id No: Not reported Waste Management Uit Name: Not reported File Name: Active Open

HIST CORTESE:

edr\_fname: **BELL GRAIN AND MILLING** 

edr\_fadd1: 17971 215

City,State,Zip: **PERRIS, CA 92370** 

Region: CORTESE Facility County Code: 33 Reg By: **LTNKA** Reg Id: 083301648T

CERS:

**BELL GRAIN AND MILLING** Name: Address: 17971 HIGHWAY 215 City,State,Zip: **PERRIS, CA 92570** Site ID: 216190

CERS ID: T0606500208

**CERS** Description: Leaking Underground Storage Tank Cleanup Site

Affiliation:

Affiliation Type Desc: Local Agency Caseworker

Entity Name: SHARON BOLTINGHOUSE - RIVERSIDE COUNTY LOP

**Entity Title:** Not reported

Affiliation Address: 3880 LEMON ST SUITE 200

Affiliation City: **RIVERSIDE** Affiliation State: CA

Affiliation Country: Not reported Affiliation Zip: Not reported Affiliation Phone: 9519558980.

**KNOX LOGISTICS VI, LP** RCRA NonGen / NLR 1026811412 23120 OLEANDER AVENUE North CAC003123868 **PERRIS, CA 92570** 

1/8-1/4 0.142 mi. 749 ft.

Relative: RCRA NonGen / NLR:

Handler Name:

Lower Date Form Received by Agency: 20210609 KNOX LOGISTICS VI, LP

Actual: 1520 ft. Handler Address: 23120 OLEANDER AVENUE

Handler City, State, Zip: **PERRIS, CA 92570** CAC003123868 EPA ID: Contact Name: **NEAL HOLDRIDGE** 

Contact Address: 3501 JAMBOREE ROAD, SUITE 230 Contact City, State, Zip: NEWPORT BEACH, CA 92660

Contact Telephone: 949-477-4719 Contact Fax: Not reported

Map ID MAP FINDINGS Direction

Distance

**EDR ID Number** Elevation Site **EPA ID Number** Database(s)

#### KNOX LOGISTICS VI, LP (Continued)

Federal Universal Waste:

1026811412

NHOLDRIDGE@TRAMMELLCROW.COM Contact Email:

Contact Title: Not reported

EPA Region: 09

Not reported Land Type:

Federal Waste Generator Description: Not a generator, verified

Non-Notifier: Not reported Biennial Report Cycle: Not reported Accessibility: Not reported Active Site Indicator: Not reported State District Owner: Not reported State District: Not reported

Mailing Address: 3501 JAMBOREE ROAD, SUITE 230 Mailing City, State, Zip: NEWPORT BEACH, CA 92660 Owner Name: KNOX LOGISTICS VI, LP

No

No

Owner Type: Other

Operator Name: **NEAL HOLDRIDGE** 

Other Operator Type: Short-Term Generator Activity: No Importer Activity: No Mixed Waste Generator: No Transporter Activity: No Transfer Facility Activity: No Recycler Activity with Storage: No Small Quantity On-Site Burner Exemption: No Smelting Melting and Refining Furnace Exemption: No **Underground Injection Control:** Nο Off-Site Waste Receipt: Nο Universal Waste Indicator: No Universal Waste Destination Facility: No

Active Site Fed-Reg Treatment Storage and Disposal Facility: Not reported Active Site Converter Treatment storage and Disposal Facility: Not reported Active Site State-Reg Treatment Storage and Disposal Facility: Not reported

Active Site State-Reg Handler:

Federal Facility Indicator: Not reported

Hazardous Secondary Material Indicator:

Sub-Part K Indicator: Not reported

Commercial TSD Indicator: No

Treatment Storage and Disposal Type: Not reported 2018 GPRA Permit Baseline: Not on the Baseline 2018 GPRA Renewals Baseline: Not on the Baseline Permit Renewals Workload Universe: Not reported Permit Workload Universe: Not reported Permit Progress Universe: Not reported Post-Closure Workload Universe: Not reported

Closure Workload Universe: Not reported 202 GPRA Corrective Action Baseline: No Corrective Action Workload Universe: No Subject to Corrective Action Universe: No Non-TSDFs Where RCRA CA has Been Imposed Universe: Nο TSDFs Potentially Subject to CA Under 3004 (u)/(v) Universe: No

TSDFs Only Subject to CA under Discretionary Auth Universe:

Corrective Action Priority Ranking: No NCAPS ranking

**Environmental Control Indicator:** No Institutional Control Indicator: No N/A Human Exposure Controls Indicator: Groundwater Controls Indicator: N/A Map ID MAP FINDINGS
Direction

Distance Elevation Site

Site Database(s) EPA ID Number

KNOX LOGISTICS VI, LP (Continued)

1026811412

**EDR ID Number** 

Operating TSDF Universe:

Full Enforcement Universe:

Not reported

Not reported

Significant Non-Complier Universe: No Unaddressed Significant Non-Complier Universe: No Addressed Significant Non-Complier Universe: No Significant Non-Complier With a Compliance Schedule Universe: No

Financial Assurance Required: Not reported Handler Date of Last Change: 20210618 Recognized Trader-Importer: No Recognized Trader-Exporter: No Importer of Spent Lead Acid Batteries: No Exporter of Spent Lead Acid Batteries: No Recycler Activity Without Storage: No Manifest Broker: No Sub-Part P Indicator: No

Handler - Owner Operator:

Owner/Operator Indicator: Owner

Owner/Operator Name: KNOX LOGISTICS VI, LP

 Legal Status:
 Other

 Date Became Current:
 Not reported

 Date Ended Current:
 Not reported

Owner/Operator Address: 3501 JAMBOREE ROAD, SUITE 230 Owner/Operator City, State, Zip: NEWPORT BEACH, CA 92660

Owner/Operator Telephone: 949-477-4719
Owner/Operator Telephone Ext: Not reported
Owner/Operator Fax: Not reported
Owner/Operator Email: Not reported

Owner/Operator Indicator: Operator

Owner/Operator Name: NEAL HOLDRIDGE

Legal Status: Other

Date Became Current: Not reported

Date Ended Current: Not reported

Owner/Operator Address: 3501 JAMBOREE ROAD, SUITE 230 Owner/Operator City, State, Zip: NEWPORT BEACH, CA 92660

Owner/Operator Telephone: 949-477-4719
Owner/Operator Telephone Ext: Not reported
Owner/Operator Fax: Not reported
Owner/Operator Email: Not reported

Historic Generators:

Receive Date: 20210609

Handler Name: KNOX LOGISTICS VI, LP

Federal Waste Generator Description: Not a generator, verified

State District Owner: Not reported

Large Quantity Handler of Universal Waste: No Recognized Trader Importer: No Recognized Trader Exporter: No Spent Lead Acid Battery Importer: No Spent Lead Acid Battery Exporter: No Current Record: Yes Non Storage Recycler Activity: No Electronic Manifest Broker: No

Direction Distance

**EDR ID Number** Elevation Site Database(s) **EPA ID Number** 

#### KNOX LOGISTICS VI, LP (Continued)

1026811412

List of NAICS Codes and Descriptions:

NAICS Code: 525990

NAICS Description: OTHER FINANCIAL VEHICLES

Facility Has Received Notices of Violations:

Violations: No Violations Found

**Evaluation Action Summary:** 

Evaluations: No Evaluations Found

**B7 ONSITE KRUSHING CO. US MINES** 1024907004 SE **4517 WADE AVENUE ABANDONED MINES** N/A

1/8-1/4 **PERRIS, CA 92571** 

0.143 mi.

756 ft. Site 1 of 5 in cluster B

Relative: MINES VIOLATIONS: Lower Name:

ONSITE KRUSHING CO. 4517 WADE AVENUE Address: Actual: City,State,Zip: **PERRIS, CA 92571** 1510 ft. Facility ID: Not reported

MINES VIOLATIONS:

Violation Number: 7980658 Mine ID: 0405772 Contractor ID: Not reported 02/02/2009 Date Issued: Action Type: 104(a) Type of Issue: Citation S and S:

Term Date: 02/09/2009 Title 30 Code of Federal Regulations: 50.30(a) Proposed Penalty: 100.00 Assessment Amount: 100.00 Paid Penalty Amount: 100.00 Assessment Case Status: Proposed Assessment Status: Closed 2009 Year: Address Type: MineLocation

PO Box: Not reported Address: 4517 WADE AVENUE

**PERRIS** City: State: CA

Operator: Onsite Krushing Co.

Zip: 92571 Mine Controller Name: Jim Jackson

ONSITE KRUSHING CO. Name:

Ownership Date: 12/08/2008 Mine Status: Abandoned Status Date: 01/05/2009

Primary Site Description: Sand, Industrial NEC

Mine Type: Surface State 2: CA

LOS ANGELES County:

Violation Number: 7999964 Map ID MAP FINDINGS
Direction

Distance

Elevation Site Database(s) EPA ID Number

# ONSITE KRUSHING CO. (Continued)

1024907004

**EDR ID Number** 

 Mine ID:
 0405772

 Contractor ID:
 Not reported

 Date Issued:
 12/09/2008

 Action Type:
 104(a)

 Type of Issue:
 Citation

 S and S:
 N

 Term Date:
 12/11/2008

Title 30 Code of Federal Regulations: 56.1000 Proposed Penalty: 100.00 Assessment Amount: 100.00 100.00 Paid Penalty Amount: Assessment Case Status: Proposed Assessment Status: Closed Year: 2008 Address Type: MineLocation PO Box: Not reported

Address: 4517 WADE AVENUE

City: PERRIS State: CA

Operator: Onsite Krushing Co.

Zip: 92571

Mine Controller Name: Jim Jackson

Name: ONSITE KRUSHING CO.

Ownership Date: 12/08/2008
Mine Status: Abandoned
Status Date: 01/05/2009

Primary Site Description: Sand, Industrial NEC

Mine Type: Surface State 2: CA

County: LOS ANGELES

Violation Number: 7999965

Mine ID: 0405772

Contractor ID: Not reported
Date Issued: 12/09/2008

Action Type: 104(a)
Type of Issue: Citation
S and S: Y

01/05/2009 Term Date: Title 30 Code of Federal Regulations: 56.9301 Proposed Penalty: 108.00 Assessment Amount: 100.00 Paid Penalty Amount: 100.00 Assessment Case Status: Proposed Closed Assessment Status: 2008 Year: Address Type: MineLocation PO Box: Not reported

Address: 4517 WADE AVENUE

City: PERRIS

State: CA

Operator: Onsite Krushing Co.

Zip: 92571
Mine Controller Name: Jim Jackson

Name: ONSITE KRUSHING CO.

Ownership Date: 12/08/2008 Mine Status: Abandoned

Direction Distance

Elevation Site Database(s) **EPA ID Number** 

**ONSITE KRUSHING CO. (Continued)** 

1024907004

**EDR ID Number** 

Status Date: 01/05/2009

Sand, Industrial NEC Primary Site Description:

Mine Type: Surface State 2: CA

LOS ANGELES County:

Violation Number: 7999966 0405772 Mine ID: Contractor ID: Not reported Date Issued: 12/09/2008 Action Type: 104(a) Type of Issue: Citation S and S:

Term Date: 01/05/2009 Title 30 Code of Federal Regulations: 56.9301 Proposed Penalty: 243.00 Assessment Amount: 173.00 Paid Penalty Amount: 173.00 Assessment Case Status: Proposed Assessment Status: Closed Year: 2008 Address Type: MineLocation

PO Box: Not reported 4517 WADE AVENUE Address:

**PERRIS** City:

State: CA

Operator: Onsite Krushing Co.

Zip: 92571 Mine Controller Name: Jim Jackson

ONSITE KRUSHING CO. Name:

Ownership Date: 12/08/2008 Mine Status: Abandoned Status Date: 01/05/2009

Primary Site Description: Sand, Industrial NEC

Mine Type: Surface State 2: CA

LOS ANGELES County:

Violation Number: 7999967 Mine ID: 0405772 Contractor ID: Not reported Date Issued: 12/09/2008 Action Type: 104(a) Type of Issue: Citation

S and S:

Term Date: 01/05/2009 Title 30 Code of Federal Regulations: 56.14107(a) Proposed Penalty: 243.00 Assessment Amount: 173.00 Paid Penalty Amount: 173.00 Assessment Case Status: Proposed Assessment Status: Closed 2008 Year:

Address Type: MineLocation PO Box: Not reported Address: 4517 WADE AVENUE

City: **PERRIS** 

Direction Distance

Elevation Site Database(s) EPA ID Number

### **ONSITE KRUSHING CO. (Continued)**

1024907004

**EDR ID Number** 

State: CA

Operator: Onsite Krushing Co.

Zip: 92571 Mine Controller Name: 92571 Jim Jackson

Name: ONSITE KRUSHING CO.

Ownership Date: 12/08/2008
Mine Status: Abandoned
Status Date: 01/05/2009

Primary Site Description: Sand, Industrial NEC

Mine Type: Surface State 2: CA

County: LOS ANGELES

Violation Number: 7999968
Mine ID: 0405772
Contractor ID: Not reported
Date Issued: 12/09/2008
Action Type: 104(a)
Type of Issue: Citation

S and S: Y

Term Date: 01/05/2009 Title 30 Code of Federal Regulations: 56.14107(a) Proposed Penalty: 243.00 Assessment Amount: 173.00 Paid Penalty Amount: 173.00 Assessment Case Status: Proposed Assessment Status: Closed Year: 2008 Address Type:

Address Type: MineLocation
PO Box: Not reported
Address: 4517 WADE AVENUE

Address: 4517 WAI City: PERRIS

State: CA
Operator: Onsite Krushing Co.

Zip: 92571
Mine Controller Name: Jim Jackson

Name: ONSITE KRUSHING CO.

Ownership Date: 12/08/2008
Mine Status: Abandoned
Status Date: 01/05/2009

Primary Site Description: Sand, Industrial NEC

Mine Type: Surface State 2: CA

County: LOS ANGELES

Violation Number: 7999969
Mine ID: 0405772
Contractor ID: Not reported
Date Issued: 12/09/2008
Action Type: 104(a)
Type of Issue: Citation
S and S: Y

 Term Date:
 01/05/2009

 Title 30 Code of Federal Regulations:
 56.14107(a)

 Proposed Penalty:
 243.00

 Assessment Amount:
 173.00

 Paid Penalty Amount:
 173.00

Direction Distance

Elevation Site Database(s) EPA ID Number

### **ONSITE KRUSHING CO. (Continued)**

1024907004

**EDR ID Number** 

Assessment Case Status:

Assessment Status:

Year:

Address Type:

PO Box:

Proposed

Closed

2008

MineLocation

Not reported

Address: 4517 WADE AVENUE

City: PERRIS State: CA

Operator: Onsite Krushing Co.

Zip: 92571 Mine Controller Name: Jim Jackson

Name: ONSITE KRUSHING CO.

Ownership Date: 12/08/2008
Mine Status: Abandoned
Status Date: 01/05/2009

Primary Site Description: Sand, Industrial NEC

Mine Type: Surface State 2: CA

County: LOS ANGELES

Violation Number: 7999970
Mine ID: 0405772
Contractor ID: Not reported
Date Issued: 12/09/2008
Action Type: 104(a)
Type of Issue: Citation
S and S: Y

Term Date: 01/05/2009 Title 30 Code of Federal Regulations: 56.14107(a) 243.00 Proposed Penalty: Assessment Amount: 173.00 173.00 Paid Penalty Amount: Assessment Case Status: Proposed Assessment Status: Closed 2008 Year: Address Type: MineLocation PO Box: Not reported

Address: 4517 WADE AVENUE

City: PERRIS State: CA

Operator: Onsite Krushing Co.

Zip: 92571 Mine Controller Name: 92571 Jim Jackson

Name: ONSITE KRUSHING CO.

Ownership Date: 12/08/2008
Mine Status: Abandoned
Status Date: 01/05/2009

Primary Site Description: Sand, Industrial NEC

Mine Type: Surface State 2: CA

County: LOS ANGELES

 Violation Number:
 7999971

 Mine ID:
 0405772

 Contractor ID:
 Not reported

 Date Issued:
 12/09/2008

 Action Type:
 104(a)

Map ID MAP FINDINGS
Direction

Distance
Flevation Site

Elevation Site Database(s) EPA ID Number

### **ONSITE KRUSHING CO. (Continued)**

1024907004

**EDR ID Number** 

Type of Issue: Citation
S and S: Y
Term Date: 01/05/2009

Title 30 Code of Federal Regulations: 56.14107(a) Proposed Penalty: 243.00 Assessment Amount: 173.00 Paid Penalty Amount: 173.00 Assessment Case Status: Proposed Assessment Status: Closed Year: 2008 Address Type: MineLocation PO Box: Not reported

Address: 4517 WADE AVENUE

City: PERRIS State: CA

Operator: Onsite Krushing Co.

Zip: 92571 Mine Controller Name: Jim Jackson

Name: ONSITE KRUSHING CO.

Ownership Date: 12/08/2008
Mine Status: Abandoned
Status Date: 01/05/2009

Primary Site Description: Sand, Industrial NEC

Mine Type: Surface State 2: CA

County: LOS ANGELES

Violation Number: 7999972

Mine ID: 0405772

Contractor ID: Not reported
Date Issued: 12/09/2008

Action Type: 104(a)

Type of Issue: Citation
S and S: Y

Term Date: 01/05/2009 Title 30 Code of Federal Regulations: 56.14107(a) Proposed Penalty: 243.00 Assessment Amount: 173.00 Paid Penalty Amount: 173.00 Assessment Case Status: Proposed Assessment Status: Closed Year: 2008 Address Type: MineLocation PO Box: Not reported

Address: 4517 WADE AVENUE

City: PERRIS State: CA

Operator: Onsite Krushing Co.

Zip: 92571

Mine Controller Name: Jim Jackson

Name: ONSITE KRUSHING CO.

 Ownership Date:
 12/08/2008

 Mine Status:
 Abandoned

 Status Date:
 01/05/2009

Primary Site Description: Sand, Industrial NEC

Mine Type: Surface State 2: CA

Direction Distance

Elevation Site Database(s) EPA ID Number

### **ONSITE KRUSHING CO. (Continued)**

1024907004

**EDR ID Number** 

County: LOS ANGELES

 Violation Number:
 7999973

 Mine ID:
 0405772

 Contractor ID:
 Not reported

 Date Issued:
 12/09/2008

 Action Type:
 104(a)

 Type of Issue:
 Citation

 S and S:
 Y

Term Date: 01/05/2009 Title 30 Code of Federal Regulations: 56.14107(a) Proposed Penalty: 243.00 Assessment Amount: 173.00 Paid Penalty Amount: 173.00 Assessment Case Status: Proposed Assessment Status: Closed 2008 Year:

Address Type: MineLocation PO Box: Not reported

Address: 4517 WADE AVENUE

City: PERRIS State: CA

Operator: Onsite Krushing Co.

Zip: 92571

Mine Controller Name: Jim Jackson

Name: ONSITE KRUSHING CO.

Ownership Date: 12/08/2008
Mine Status: Abandoned
Status Date: 01/05/2009

Primary Site Description: Sand, Industrial NEC

Mine Type: Surface State 2: CA

County: LOS ANGELES

Click this hyperlink while viewing on your computer to access 6 additional US\_MINES\_VIOLATIONS: record(s) in the EDR Site Report.

## ABANDONED MINES:

Mine ID: 0405772

Mine Name:

Mine Address:
City,State,Zip:
Primary SIC Code:
ONSITE KRUSHING CO.
4517 WADE AVENUE
PERRIS, CA 92822
Sand, Industrial NEC

Mine Type: Surface
Mine Status Description: Abandoned
Mine Status Date: 1/5/2009
Coal (C) or Metal (M) Mine: M
Controller ID: 0081253
Controller Name: Jim Jackson
Operator ID: 0096306

Operator name:
Address of Record Street:
Address of Record PO Box:
Onsite Krushing Co.
4517 Wade Avenue
Not reported

Address of Record City: Perris
Address of Record State: CA
Address of Record Zip Code: 92822

Direction Distance

Distance Elevation Site EDR ID Number Database(s) EPA ID Number

**ONSITE KRUSHING CO. (Continued)** 

1024907004

Assessment Address Street:
Assessment Address PO Box:
Assessment Address City:
Assessment Address State:
Assessment Address Zip Code:
Mine Health and Safety Address Street:
Mine Health and Safety Address PO Box:

4517 Wade Avenue
Atoric PERRIS
CA
92822
Not reported
309

Mine Health and Safety Address City: Brea Mine Health and Safety Address State: CA

Mine Health and Safety Address Zip Code: Not reported Latitude: Not reported Longitude: Not reported

B8 GARCIA JUAREZ CONSTRUCTION COMPANY

AST A100420256 N/A

SE 4517 WADE AVE 1/8-1/4 PERRIS, CA 92571

0.143 mi.

756 ft. Site 2 of 5 in cluster B

Relative: AST: Lower Nar

Name: GARCIA JUAREZ CONSTRUCTION COMPANY
Address: 4517 WADE AVE

PERRIS,92571

Actual: Address: City/Zip:

Certified Unified Program Agencies: Not reported Owner: Garcia Juarez Contruction

Total Gallons: Not reported CERSID: 10325266 Facility ID: FA0026982

Business Name: Garcia Juarez Construction Company

Phone: (951) 657-3535
Fax: 951-657-3955
Mailing Address: 4517 Wade Ave

Mailing Address City: Perris
Mailing Address State: CA
Mailing Address Zip Code: 92571
Operator Name: Leon Lopez
Operator Phone: 800-375-7272
Owner Phone: 800-375-7272
Owner Mail Address: 4517 Wade Ave

Owner State: CA Owner Zip Code: 92571 Owner Country: **United States** Property Owner Name: Not reported Property Owner Phone: Not reported Property Owner Mailing Address: Not reported Property Owner City: Not reported Property Owner Stat: Not reported Property Owner Zip Code: Not reported Property Owner Country: Not reported EPAID: Not reported

Direction Distance

Elevation Site Database(s) EPA ID Number

B9 GRFCO, INC. CERS HAZ WASTE S123625840

SE 4517 WADE AVE CERS TANKS N/A

 1/8-1/4
 PERRIS, CA 92571
 HAZNET

 0.143 mi.
 CERS

 756 ft.
 Site 3 of 5 in cluster B
 HWTS

Relative: CERS HAZ WASTE:

 Lower
 Name:
 GRFCO, INC.

 Actual:
 Address:
 4517 WADE AVE

 1510 ft.
 City,State,Zip:
 PERRIS, CA 92571

Site ID: 118755 CERS ID: 10325266

CERS Description: Hazardous Waste Generator

**CERS TANKS:** 

Name: GRFCO, INC.
Address: 4517 WADE AVE
City,State,Zip: PERRIS, CA 92571

Site ID: 118755 CERS ID: 10325266

CERS Description: Aboveground Petroleum Storage

HAZNET:

Name: GARCIA JUAREZ CONSTRUCTION

Address: 4517 WADE AVE Address 2: Not reported

City, State, Zip: PERRIS, CA 925717492

Contact: LEON LOPEZ
Telephone: 9516573535
Mailing Name: Not reported
Mailing Address: PO BOX 309

Year: 2011

 Gepaid:
 CAL000326869

 TSD EPA ID:
 CAD097030993

CA Waste Code: 352 - Other organic solids

Disposal Method: H141 - Storage, Bulking, And/Or Transfer Off Site--No

Treatment/Reovery (H010-H129) Or (H131-H135)

Tons: 0.125

Year: 2009

 Gepaid:
 CAL000326869

 TSD EPA ID:
 CAT000646117

CA Waste Code: 491 - Unspecified sludge waste

Disposal Method: H132 - Landfill Or Surface Impoundment That Will Be Closed As

Landfill( To Include On-Site Treatment And/Or Stabilization)

Tons: 0.417

Year: 2009

 Gepaid:
 CAL000326869

 TSD EPA ID:
 CAD982444481

CA Waste Code: 352 - Other organic solids

Disposal Method: H141 - Storage, Bulking, And/Or Transfer Off Site--No

Treatment/Reovery (H010-H129) Or (H131-H135)

Tons: 0.4

Year: 2008

Gepaid: CAL000326869

Direction Distance

Elevation Site Database(s) EPA ID Number

GRFCO, INC. (Continued) S123625840

TSD EPA ID: CAD982444481

CA Waste Code: 352 - Other organic solids

Disposal Method: H141 - Storage, Bulking, And/Or Transfer Off Site--No

Treatment/Reovery (H010-H129) Or (H131-H135)

Tons: 2.4

Additional Info:

Year: 2008

Gen EPA ID: CAL000326869

Shipment Date: 20081222

Creation Date: 2/17/2009 18:30:19

Receipt Date: 20081323

 Receipt Date:
 20081222

 Manifest ID:
 005069727JJK

 Trans EPA ID:
 CAR000130864

Trans Name: ALEXIS ENVIROMENTAL COMPANY INC

Trans 2 EPA ID:

Not reported

Not reported

Trans 2 Name:

Not reported

CAD982444481

Trans Name:

FILTER RECYCLING

TSDF Alt EPA ID: Not reported TSDF Alt Name: Not reported

Waste Code Description: 352 - Other organic solids

RCRA Code: Not reported

Meth Code: H141 - Storage, Bulking, And/Or Transfer Off Site--No

Treatment/Reovery (H010-H129) Or (H131-H135)

Quantity Tons:0.4Waste Quantity:800Quantity Unit:P

Additional Code 1: Not reported
Additional Code 2: Not reported
Additional Code 3: Not reported
Additional Code 4: Not reported
Additional Code 5: Not reported

Shipment Date: 20081015

Creation Date: 12/11/2008 18:30:30

 Receipt Date:
 20081020

 Manifest ID:
 005069601JJK

 Trans EPA ID:
 CAR000130864

Trans Name: ALEXIS ENVIROMENTAL COMPANY INC

Trans 2 EPA ID:
Not reported
Trans 2 Name:
Not reported
TSDF EPA ID:
CAD982444481
Trans Name:
FILTER RECYCLING

TSDF Alt EPA ID: Not reported TSDF Alt Name: Not reported

Waste Code Description: 352 - Other organic solids

RCRA Code: Not reported

Meth Code: H141 - Storage, Bulking, And/Or Transfer Off Site--No

Treatment/Reovery (H010-H129) Or (H131-H135)

Quantity Tons:0.4Waste Quantity:800Quantity Unit:P

Additional Code 1: Not reported Additional Code 2: Not reported

Direction Distance

**EDR ID Number** Elevation Site Database(s) **EPA ID Number** 

GRFCO, INC. (Continued) S123625840

Additional Code 3: Not reported Additional Code 4: Not reported Additional Code 5: Not reported

Shipment Date: 20080922

11/14/2008 18:30:18 Creation Date:

Receipt Date: 20080922 Manifest ID: 005069547JJK Trans EPA ID: CAR000130864

Trans Name: ALEXIS ENVIROMENTAL COMPANY INC

Trans 2 EPA ID: Not reported Not reported Trans 2 Name: TSDF EPA ID: CAD982444481 Trans Name: FILTER RECYCLING

TSDF Alt EPA ID: Not reported TSDF Alt Name: Not reported

352 - Other organic solids Waste Code Description:

RCRA Code: Not reported

Meth Code: H141 - Storage, Bulking, And/Or Transfer Off Site--No

Treatment/Reovery (H010-H129) Or (H131-H135)

Quantity Tons: 0.4 Waste Quantity: 800 Quantity Unit:

Additional Code 1: Not reported Additional Code 2: Not reported Additional Code 3: Not reported Additional Code 4: Not reported Additional Code 5: Not reported

Shipment Date: 20080805

Creation Date: 10/1/2008 18:30:31

Receipt Date: 20080806 Manifest ID: 002575271JJK Trans EPA ID: CAR000130864

ALEXIS ENVIROMENTAL COMPANY INC Trans Name:

Trans 2 EPA ID: Not reported Trans 2 Name: Not reported TSDF EPA ID: CAD982444481 FILTER RECYCLING Trans Name:

TSDF Alt EPA ID: Not reported TSDF Alt Name: Not reported

352 - Other organic solids Waste Code Description:

RCRA Code: Not reported

Meth Code: H141 - Storage, Bulking, And/Or Transfer Off Site--No

Treatment/Reovery (H010-H129) Or (H131-H135)

Quantity Tons: 0.4 Waste Quantity: 800 Quantity Unit:

Additional Code 1: Not reported Additional Code 2: Not reported Additional Code 3: Not reported Additional Code 4: Not reported Additional Code 5: Not reported

Shipment Date: 20080512 Creation Date: 8/4/2008 18:30:22 Receipt Date: 20080512

Direction Distance

**EDR ID Number** Elevation Site Database(s) **EPA ID Number** 

GRFCO, INC. (Continued) S123625840

Manifest ID: 002575134JJK CAR000130864 Trans EPA ID:

Trans Name: ALEXIS ENVIROMENTAL COMPANY INC

Trans 2 EPA ID: Not reported Trans 2 Name: Not reported CAD982444481 TSDF EPA ID: FILTER RECYCLING Trans Name:

TSDF Alt EPA ID: Not reported TSDF Alt Name: Not reported

Waste Code Description: 352 - Other organic solids

RCRA Code: Not reported

H141 - Storage, Bulking, And/Or Transfer Off Site--No Meth Code:

Treatment/Reovery (H010-H129) Or (H131-H135)

Quantity Tons: Waste Quantity: 800 Quantity Unit:

Additional Code 1: Not reported Additional Code 2: Not reported Additional Code 3: Not reported Additional Code 4: Not reported Additional Code 5: Not reported

Shipment Date: 20080409 Creation Date: 6/9/2008 18:30:18 Receipt Date: 20080414 Manifest ID: 002575054JJK Trans EPA ID: CAR000130864

Trans Name: ALEXIS ENVIROMENTAL COMPANY INC

Trans 2 EPA ID: Not reported Trans 2 Name: Not reported TSDF EPA ID: CAD982444481 FILTER RECYCLING Trans Name:

TSDF Alt EPA ID: Not reported TSDF Alt Name: Not reported

352 - Other organic solids Waste Code Description:

RCRA Code: Not reported

Meth Code: H141 - Storage, Bulking, And/Or Transfer Off Site--No

Treatment/Reovery (H010-H129) Or (H131-H135)

Quantity Tons: 0.4 Waste Quantity: 800 Quantity Unit: Ρ

Additional Code 1: Not reported Additional Code 2: Not reported Additional Code 3: Not reported Additional Code 4: Not reported Additional Code 5: Not reported

Additional Info:

2009 Year:

Gen EPA ID: CAL000326869

Shipment Date: 20090909

Creation Date: 10/20/2009 18:30:23

Receipt Date: 20090916 Manifest ID: 006018601JJK Trans EPA ID: CAD982413262

**EVERGREEN ENVIRONMENTAL SERVICES** Trans Name:

Direction Distance

Elevation Site Database(s) EPA ID Number

GRFCO, INC. (Continued) S123625840

Trans 2 EPA ID:

Trans 2 Name:

TSDF EPA ID:

Not reported

Not reported

CAT000646117

Trans Name: CHEMICAL WASTE MANAGEMENT

TSDF Alt EPA ID: Not reported TSDF Alt Name: Not reported

Waste Code Description: 491 - Unspecified sludge waste

RCRA Code: Not reported

Meth Code: H132 - Landfill Or Surface Impoundment That Will Be Closed As

Landfill( To Include On-Site Treatment And/Or Stabilization)

Quantity Tons:0.417Waste Quantity:100Quantity Unit:G

Additional Code 1: Not reported Additional Code 2: Not reported Additional Code 3: Not reported Additional Code 4: Not reported Additional Code 5: Not reported

Shipment Date: 20090225

 Creation Date:
 4/8/2009 18:31:28

 Receipt Date:
 20090225

 Manifest ID:
 005069849JJK

 Trans EPA ID:
 CAR000130864

Trans Name: ALEXIS ENVIROMENTAL COMPANY INC

Trans 2 EPA ID:

Trans 2 Name:

TSDF EPA ID:

Trans Name:

Not reported

Not reported

CAD982444481

Trans Name:

FILTER RECYCLING

TSDF Alt EPA ID: Not reported TSDF Alt Name: Not reported

Waste Code Description: 352 - Other organic solids

RCRA Code: Not reported

Meth Code: H141 - Storage, Bulking, And/Or Transfer Off Site--No

Treatment/Reovery (H010-H129) Or (H131-H135)

Quantity Tons:0.4Waste Quantity:800Quantity Unit:P

Additional Code 1: Not reported
Additional Code 2: Not reported
Additional Code 3: Not reported
Additional Code 4: Not reported
Additional Code 5: Not reported

Additional Info:

Year: 2011

Gen EPA ID: CAL000326869

Shipment Date: 20110718

 Creation Date:
 10/1/2011 18:30:25

 Receipt Date:
 20110720

Manifest ID: 008372665JJK
Trans EPA ID: CAD982413262

Trans Name: EVERGREEN ENVIRONMENTAL SERVICES

Trans 2 EPA ID: Not reported
Trans 2 Name: Not reported
TSDF EPA ID: CAD097030993

Direction Distance

Elevation Site Database(s) EPA ID Number

GRFCO, INC. (Continued) S123625840

Trans Name: SIEMENS WATER TECHNOLOGIES

TSDF Alt EPA ID: Not reported TSDF Alt Name: Not reported

Waste Code Description: 352 - Other organic solids

RCRA Code: Not reported

Meth Code: H141 - Storage, Bulking, And/Or Transfer Off Site--No

Treatment/Reovery (H010-H129) Or (H131-H135)

Quantity Tons:0.125Waste Quantity:250Quantity Unit:P

Additional Code 1: Not reported Additional Code 2: Not reported Additional Code 3: Not reported Additional Code 4: Not reported Additional Code 5: Not reported

CERS:

Name: GRFCO, INC.
Address: 4517 WADE AVE
City,State,Zip: PERRIS, CA 92571

Site ID: 118755 CERS ID: 10325266

CERS Description: Chemical Storage Facilities

Violations:

 Site ID:
 118755

 Site Name:
 GRFCO, Inc.

 Violation Date:
 01-12-2017

Citation: 19 CCR 6.95 25508(a)(1) - California Code of Regulations, Title 19,

Chapter 6.95, Section(s) 25508(a)(1)

Violation Description: Failure to complete and electronically submit the Business Activities

Page and/or Business Owner Operator Identification Page.

Violation Notes: Returned to compliance on 09/11/2017.
Violation Division: Riverside County Department of Env Health

Violation Program: HMRRP
Violation Source: CERS,

 Site ID:
 118755

 Site Name:
 GRFCO, Inc.

 Violation Date:
 01-12-2017

Citation: HSC 6.95 25508(a)(1) - California Health and Safety Code, Chapter

6.95, Section(s) 25508(a)(1)

Violation Description: Failure to complete and electronically submit a business plan when

storing/handling a hazardous material at or above reportable

quantities.

Violation Notes: Returned to compliance on 09/11/2017.
Violation Division: Riverside County Department of Env Health

Violation Program: HMRRP Violation Source: CERS,

 Site ID:
 118755

 Site Name:
 GRFCO, Inc.

 Violation Date:
 07-21-2016

Citation: 22 CCR 12 66262.34(f) - California Code of Regulations, Title 22,

Chapter 12, Section(s) 66262.34(f)

Violation Description: Failure to properly label hazardous waste accumulation containers and

portable tanks with the following requirements: "Hazardous Waste",

Map ID MAP FINDINGS Direction

Distance **EDR ID Number** Elevation **EPA ID Number** Site Database(s)

GRFCO, INC. (Continued) S123625840

> name and address of the generator, physical and chemical characteristics of the Hazardous Waste, and starting accumulation

date.

Returned to compliance on 07/21/2016. Violation Notes: Violation Division: Riverside County Department of Env Health

Violation Program: HW Violation Source: CERS,

Site ID: 118755 Site Name: GRFCO, Inc. 07-30-2020 Violation Date:

22 CCR 12 66262.40(a) - California Code of Regulations, Title 22, Citation:

Chapter 12, Section(s) 66262.40(a)

Violation Description: Failure to keep a copy of each properly signed manifest for at least

> three years from the date the waste was accepted by the initial transporter. The manifest signed at the time the waste was accepted for transport shall be kept until receiving a signed copy from the

designated facility which received the waste. Returned to compliance on 11/05/2020. Riverside County Department of Env Health

HW Violation Program: Violation Source: CERS.

Violation Notes:

Violation Division:

Violation Program:

Site ID: 118755 Site Name: GRFCO, Inc. Violation Date: 01-12-2017

HSC 6.95 25508(a)(1) - California Health and Safety Code, Chapter Citation:

6.95, Section(s) 25508(a)(1)

Violation Description: Failure to annually review and electronically certify that the

business plan is complete and accurate on or before the annual due

Violation Notes: Returned to compliance on 09/11/2017. Riverside County Department of Env Health Violation Division:

Violation Program: **HMRRP** Violation Source: CERS,

Site ID: 118755 Site Name: GRFCO, Inc. Violation Date: 07-21-2016

HSC 6.95 25508(a)(1) - California Health and Safety Code, Chapter Citation:

6.95, Section(s) 25508(a)(1)

Violation Description: Failure to complete and electronically submit hazardous material

inventory information for all reportable hazardous materials on site

at or above reportable quantities.

Violation Notes: Returned to compliance on 09/11/2017. Violation Division: Riverside County Department of Env Health **HMRRP** 

Violation Source: CERS, Site ID: 118755

Site Name: GRFCO, Inc. Violation Date: 01-12-2017

HSC 6.95 25508(a)(1) - California Health and Safety Code, Chapter Citation:

6.95, Section(s) 25508(a)(1)

Violation Description: Failure to complete and electronically submit a site map with all

required content.

Violation Notes: Returned to compliance on 09/11/2017. Map ID MAP FINDINGS
Direction

Distance EDR ID Number Elevation Site EDR ID Number Database(s) EPA ID Number

GRFCO, INC. (Continued) S123625840

Violation Division: Riverside County Department of Env Health

Violation Program: HMRRP Violation Source: CERS,

 Site ID:
 118755

 Site Name:
 GRFCO, Inc.

 Violation Date:
 07-21-2016

Citation: HSC 6.95 25505(a)(4) - California Health and Safety Code, Chapter

6.95, Section(s) 25505(a)(4)

Violation Description: Failure to provide initial and annual training to all employees in

safety procedures in the event of a release or threatened release of a hazardous material or failure to document and maintain training

records for a minimum of three years.

Returned to compliance on 11/05/2020.

Riverside County Department of Env Health

Violation Division: Riverside Violation Program: HMRRP Violation Source: CERS,

Violation Notes:

 Site ID:
 118755

 Site Name:
 GRFCO, Inc.

 Violation Date:
 01-12-2017

Citation: HSC 6.95 25508(a)(1) - California Health and Safety Code, Chapter

6.95, Section(s) 25508(a)(1)

Violation Description: Failure to establish and electronically submit an adequate emergency

response plan and procedures for a release or threatened release of a

hazardous material.

Violation Notes: Returned to compliance on 09/11/2017.
Violation Division: Riverside County Department of Env Health

Violation Program: HMRRP Violation Source: CERS,

 Site ID:
 118755

 Site Name:
 GRFCO, Inc.

 Violation Date:
 07-05-2017

Citation: HSC 6.95 25508(a)(1) - California Health and Safety Code, Chapter

6.95, Section(s) 25508(a)(1)

Violation Description: Failure to annually review and electronically certify that the

business plan is complete and accurate on or before the annual due

date.

Violation Notes: Returned to compliance on 09/11/2017.
Violation Division: Riverside County Department of Env Health

Violation Program: HMRRP Violation Source: CERS,

 Site ID:
 118755

 Site Name:
 GRFCO, Inc.

 Violation Date:
 08-09-2017

Citation: HSC 6.95 25508(a)(1) - California Health and Safety Code, Chapter

6.95, Section(s) 25508(a)(1)

Violation Description: Failure to annually review and electronically certify that the

business plan is complete and accurate on or before the annual due

date.

Violation Notes: Returned to compliance on 08/21/2017.
Violation Division: Riverside County Department of Env Health

Violation Program: HMRRP Violation Source: CERS.

Map ID MAP FINDINGS Direction

Distance **EDR ID Number** Elevation **EPA ID Number** Site Database(s)

GRFCO, INC. (Continued) S123625840

Site ID: 118755 Site Name: GRFCO, Inc. 07-30-2020 Violation Date:

22 CCR 12 66262.34(f) - California Code of Regulations, Title 22, Citation:

Chapter 12, Section(s) 66262.34(f)

Violation Description: Failure to properly label hazardous waste accumulation containers and

portable tanks with the following requirements: "Hazardous Waste",

name and address of the generator, physical and chemical

characteristics of the Hazardous Waste, and starting accumulation

Violation Notes: Returned to compliance on 11/05/2020. Riverside County Department of Env Health Violation Division:

Violation Program: HW Violation Source: CERS,

Site ID: 118755 Site Name: GRFCO. Inc. Violation Date: 07-30-2020

Citation: 22 CCR 15 66265.192(a) - California Code of Regulations, Title 22,

Chapter 15, Section(s) 66265.192(a)

Violation Description: Failure to obtain and maintain a written assessment reviewed and

certified by an independent, qualified, professional engineer prior to placing the tank system in service. The written assessment shall state that, the new hazardous waste tank system has sufficient structural integrity, is acceptable for the transferring, storing and treating of hazardous waste, and that the tanks and containment system including the foundation, structural support, seams, connections, and pressure controls (if applicable) are suitably designed to meet the regulation.

Violation Notes: Not reported

Violation Division: Riverside County Department of Env Health

Violation Program: ΗW Violation Source: CERS,

Site ID: 118755 Site Name: GRFCO, Inc. Violation Date: 07-21-2016

HSC 6.95 25508(a)(1) - California Health and Safety Code, Chapter Citation:

6.95, Section(s) 25508(a)(1)

Violation Description: Failure to complete and electronically submit a business plan when

storing/handling a hazardous material at or above reportable

quantities.

Violation Notes: Returned to compliance on 09/11/2017. Violation Division: Riverside County Department of Env Health

**HMRRP** Violation Program: Violation Source: CERS,

Site ID: 118755 Site Name: GRFCO, Inc. Violation Date: 07-30-2020

22 CCR 15 66265.174 - California Code of Regulations, Title 22, Citation:

Chapter 15, Section(s) 66265.174

Violation Description: Failure to inspect weekly, areas where hazardous waste containers are

> stored or transferred. The owner or operator shall look for leaking containers and for deterioration of containers and the containment

system caused by corrosion or other factors.

Returned to compliance on 11/05/2020. Violation Notes: Violation Division: Riverside County Department of Env Health

Distance EDR ID Number Elevation Site EDR ID Number Database(s) EPA ID Number

GRFCO, INC. (Continued) S123625840

Violation Program: HW Violation Source: CERS,

 Site ID:
 118755

 Site Name:
 GRFCO, Inc.

 Violation Date:
 07-30-2020

Citation: 22 CCR 15 66265.31 - California Code of Regulations, Title 22, Chapter

15, Section(s) 66265.31

Violation Description: Failure to maintain and operate the facility to minimize the

possibility of a fire, explosion, or any unplanned sudden or

non-sudden release of hazardous waste or hazardous waste constituents to air, soil, or surface water which could threaten human health or

the environment.

Violation Notes: Returned to compliance on 11/05/2020.

Violation Division: Riverside County Department of Env Health

Violation Program: HW Violation Source: CERS,

 Site ID:
 118755

 Site Name:
 GRFCO, Inc.

 Violation Date:
 07-30-2020

 Citation:
 Un-Specified

Violation Description: Business Plan Program - Administration/Documentation - General Local

Ordinance

Violation Notes: Returned to compliance on 11/05/2020. OBSERVATION: Owner/ operator

failed to maintain Safety Data Sheets for each hazardous material stored on site. CORRECTIVE ACTION: Owner/operator shall have Safety

Data Sheets as defined in Title 8 CCR, readily accessible or

maintained on site for each hazardous material stored/handled at the

facility.

Violation Division: Riverside County Department of Env Health

Violation Program: HMRRP Violation Source: CERS,

Site ID: 118755
Site Name: GRFCO, Inc.
Violation Date: 07-30-2020
Citation: Un-Specified

Violation Description: Business Plan Program - Operations/Maintenance - General Local

Ordinance

Violation Notes: Returned to compliance on 11/05/2020. OBSERVATION: Required NFPA-704

signs were not posted. CORRECTIVE ACTION: Owner/operator shall research chemical safety data sheets and post proper NFPA-704 signs.

Signs shall be posted at both entrances to the facility, and the

Diesel tank area, and the compressed gases storage area. Submit photos

to this department.

Violation Division: Riverside County Department of Env Health

Violation Program: HMRRP Violation Source: CERS,

 Site ID:
 118755

 Site Name:
 GRFCO, Inc.

 Violation Date:
 01-12-2017

Citation: HSC 6.95 25508(a)(1) - California Health and Safety Code, Chapter

6.95, Section(s) 25508(a)(1)

Violation Description: Failure to complete and electronically submit hazardous material

inventory information for all reportable hazardous materials on site

Distance EDR ID Number Elevation Site EDR ID Number Database(s) EPA ID Number

GRFCO, INC. (Continued) S123625840

at or above reportable quantities.

Violation Notes: Returned to compliance on 09/11/2017.

Violation Division: Riverside County Department of Env Health

Violation Program: HMRRP Violation Source: CERS,

 Site ID:
 118755

 Site Name:
 GRFCO, Inc.

 Violation Date:
 07-21-2016

Citation: HSC 6.95 25507 - California Health and Safety Code, Chapter 6.95,

Section(s) 25507

Violation Description: Failure to adequately establish and implement a business plan when

storing/handling a hazardous material at or above reportable

quantities.

Violation Notes: Returned to compliance on 09/11/2017.
Violation Division: Riverside County Department of Env Health

Violation Program: HMRRP Violation Source: CERS,

 Site ID:
 118755

 Site Name:
 GRFCO, Inc.

 Violation Date:
 07-30-2020

Citation: HSC 6.95 25505(a)(4) - California Health and Safety Code, Chapter

6.95, Section(s) 25505(a)(4)

Violation Description: Failure to provide initial and annual training to all employees in

safety procedures in the event of a release or threatened release of a hazardous material or failure to document and maintain training

records for a minimum of three years.

Violation Notes: Returned to compliance on 11/05/2020. OBSERVATION: No training records

observed/provided during inspection. CORRECTIVE ACTION: Owner/operator

shall provide training to all employees. Documentation shall be retained and be made available for inspection for a minimum period of 3 years from the date of the training. Please provide the syllabus and the sign off, signed and dated by each employee who received the

training.

Violation Division: Riverside County Department of Env Health

Violation Program: HMRRP Violation Source: CERS,

 Site ID:
 118755

 Site Name:
 GRFCO, Inc.

 Violation Date:
 01-12-2017

Citation: HSC 6.95 25505(a)(4) - California Health and Safety Code, Chapter

6.95, Section(s) 25505(a)(4)

Violation Description: Failure to provide initial and annual training to all employees in

safety procedures in the event of a release or threatened release of a hazardous material or failure to document and maintain training

records for a minimum of three years.

Violation Notes: Returned to compliance on 11/05/2020.
Violation Division: Riverside County Department of Env Health

Violation Program: HMRRP Violation Source: CERS,

 Site ID:
 118755

 Site Name:
 GRFCO, Inc.

 Violation Date:
 07-30-2020

Citation: 22 CCR 15 66265.195(c) - California Code of Regulations, Title 22,

Distance EDR ID Number
Elevation Site EDR ID Number
Database(s) EPA ID Number

GRFCO, INC. (Continued) S123625840

Chapter 15, Section(s) 66265.195(c)

Violation Description: Failure to conduct and document inspections of hazardous waste tank

systems each operating day and retain records of those inspections at

the facility.

Violation Notes: Returned to compliance on 11/05/2020.

Violation Division: Riverside County Department of Env Health

Violation Program: HW Violation Source: CERS,

 Site ID:
 118755

 Site Name:
 GRFCO, Inc.

 Violation Date:
 07-21-2016

Citation: HSC 6.95 25508(a)(1) - California Health and Safety Code, Chapter

6.95, Section(s) 25508(a)(1)

Violation Description: Failure to complete and electronically submit a site map with all

required content.

Violation Notes: Returned to compliance on 09/11/2017.
Violation Division: Riverside County Department of Env Health

Violation Program: HMRRP Violation Source: CERS,

Site ID: 118755
Site Name: GRFCO, Inc.
Violation Date: 07-21-2016
Citation: Un-Specified

Violation Description: Business Plan Program - Operations/Maintenance - General Local

Ordinance

Violation Notes: Returned to compliance on 11/05/2020. Compressed gas storage area was

observed without proper postings.

Violation Division: Riverside County Department of Env Health

Violation Program: HMRRP Violation Source: CERS,

 Site ID:
 118755

 Site Name:
 GRFCO, Inc.

 Violation Date:
 01-12-2017

Citation: HSC 6.95 25508(a)(1) - California Health and Safety Code, Chapter

6.95, Section(s) 25508(a)(1)

Violation Description: Failure to establish and electronically submit an adequate training

program in safety procedures in the event of a release or threatened

release of a hazardous material.

Violation Notes: Returned to compliance on 09/11/2017.
Violation Division: Riverside County Department of Env Health

Violation Program: HMRRP Violation Source: CERS,

 Site ID:
 118755

 Site Name:
 GRFCO, Inc.

 Violation Date:
 07-21-2016

Citation: 19 CCR 6.95 25508(a)(1) - California Code of Regulations, Title 19,

Chapter 6.95, Section(s) 25508(a)(1)

Violation Description: Failure to complete and electronically submit the Business Activities

Page and/or Business Owner Operator Identification Page.

Violation Notes: Returned to compliance on 09/11/2017.
Violation Division: Riverside County Department of Env Health

Violation Program: HMRRP
Violation Source: CERS,

Distance

Elevation Site Database(s) EPA ID Number

GRFCO, INC. (Continued) S123625840

Evaluation:

Eval General Type: Other/Unknown
Eval Date: 07-05-2017
Violations Found: Yes

Eval Type: Other, not routine, done by local agency

Eval Notes: Not reported

Eval Division: Riverside County Department of Env Health

Eval Program: HMRRP Eval Source: CERS,

Eval General Type: Other/Unknown Eval Date: 07-29-2013

Violations Found: No

Eval Type: Other, not routine, done by local agency

Eval Notes: Not reported

Eval Division: Riverside County Department of Env Health

Eval Program: APSA Eval Source: CERS,

Eval General Type: Other/Unknown
Eval Date: 08-09-2017
Violations Found: Yes

Eval Type: Other, not routine, done by local agency

Eval Notes: Not reported

Eval Division: Riverside County Department of Env Health

Eval Program: HMRRP Eval Source: CERS,

Eval General Type: Other/Unknown
Eval Date: 01-12-2017

Violations Found: No

Eval Type: Other, not routine, done by local agency

Eval Notes: Not reported

Eval Division: Riverside County Department of Env Health

Eval Program: HMRRP Eval Source: CERS,

Eval General Type: Compliance Evaluation Inspection

Eval Date: 07-21-2016 Violations Found: Yes

Eval Type: Routine done by local agency

Eval Notes: Not reported

Eval Division: Riverside County Department of Env Health

Eval Program: HMRRP Eval Source: CERS,

Eval General Type: Compliance Evaluation Inspection

Eval Date: 07-21-2016 Violations Found: Yes

Eval Type: Routine done by local agency

Eval Notes: Not reported

Eval Division: Riverside County Department of Env Health

Eval Program: HW Eval Source: CERS,

Eval General Type: Compliance Evaluation Inspection

Eval Date: 07-30-2020

**EDR ID Number** 

MAP FINDINGS Map ID Direction

Distance

**EDR ID Number** Elevation Site Database(s) **EPA ID Number** 

GRFCO, INC. (Continued) S123625840

Violations Found: Yes

Eval Type: Routine done by local agency

**Eval Notes:** Not reported

**Eval Division:** Riverside County Department of Env Health

**Eval Program:** HW **Eval Source:** CERS,

Eval General Type: Other/Unknown Eval Date: 11-05-2020

Violations Found: No

Eval Type: Other, not routine, done by local agency

Eval Notes: Not reported

**Eval Division:** Riverside County Department of Env Health

Eval Program: **Eval Source:** CERS,

Eval General Type: Other/Unknown 01-12-2017 Eval Date: Violations Found: Yes

Other, not routine, done by local agency Eval Type:

**Eval Notes:** Not reported

**Eval Division:** Riverside County Department of Env Health

Eval Program: **HMRRP Eval Source:** CERS,

Eval General Type: Compliance Evaluation Inspection

Eval Date: 07-21-2016

Violations Found: No

Eval Type: Routine done by local agency

**Eval Notes:** Not reported

Eval Division: Riverside County Department of Env Health

Eval Program: **APSA Eval Source:** CERS.

Eval General Type: Compliance Evaluation Inspection

07-30-2020 Eval Date: Violations Found: Yes

Eval Type: Routine done by local agency

**Eval Notes:** Not reported

**Eval Division:** Riverside County Department of Env Health

Eval Program: **HMRRP** Eval Source: CERS.

Eval General Type: Compliance Evaluation Inspection

11-05-2020 Eval Date:

Violations Found: No

Eval Type: Routine done by local agency

**Eval Notes:** Not reported

**Eval Division:** Riverside County Department of Env Health

Eval Program: **APSA Eval Source:** CERS.

Eval General Type: Other/Unknown Eval Date: 11-05-2020

Violations Found: No

Eval Type: Other, not routine, done by local agency

**Eval Notes:** Not reported

Direction Distance

Elevation Site Database(s) EPA ID Number

GRFCO, INC. (Continued) S123625840

Eval Division: Riverside County Department of Env Health

Eval Program: HMRRP Eval Source: CERS,

Coordinates:

Site ID: 118755
Facility Name: GRFCO, Inc.
Env Int Type Code: HWG
Program ID: 10325266
Coord Name: Not reported

Ref Point Type Desc: Center of a facility or station.,

Latitude: 33.854020 Longitude: -117.255050

Affiliation:

Affiliation Type Desc: CUPA District

Entity Name: Riverside Cnty Env Health

Entity Title: Not reported

Affiliation Address: 4065 County Circle Drive, Room 104

Affiliation City: Riverside
Affiliation State: CA

Affiliation Country: Not reported
Affiliation Zip: 92503
Affiliation Phone: (951) 358-5055,

Affiliation Type Desc: Operator **Entity Name:** George Frost Entity Title: Not reported Affiliation Address: Not reported Affiliation City: Not reported Not reported Affiliation State: Affiliation Country: Not reported Affiliation Zip: Not reported Affiliation Phone: (310) 991-4380,

Affiliation Type Desc:

Entity Name:

Entity Title:

Affiliation Address:

Property Owner

GEORGE FROST

Not reported

P O Box 1747

Affiliation City: Brea Affiliation State: CA

Affiliation Country: United States
Affiliation Zip: 92822

Affiliation Phone: (951) 657-8887,

Affiliation Type Desc: **Document Preparer** Entity Name: Penney Paulson Entity Title: Not reported Affiliation Address: Not reported Affiliation City: Not reported Affiliation State: Not reported Affiliation Country: Not reported Affiliation Zip: Not reported

Affiliation Phone: ,

Affiliation Type Desc: Identification Signer

**EDR ID Number** 

Direction Distance Elevation

vation Site Database(s) EPA ID Number

GRFCO, INC. (Continued)

S123625840

**EDR ID Number** 

Entity Name: Penney Paulson
Entity Title: Project Manager
Affiliation Address: Not reported
Affiliation City: Not reported
Affiliation State: Not reported
Affiliation Country: Not reported
Affiliation Zip: Not reported

Affiliation Phone: ,

Affiliation Type Desc:

Entity Name:

Entity Title:

Affiliation Address:

Legal Owner

George Frost

Not reported

P O Box 1747

Affiliation City: Brea Affiliation State: CA

Affiliation Country: United States
Affiliation Zip: 92822

Affiliation Phone: (310) 991-4380,

Affiliation Type Desc:
Entity Name:
Entity Title:
Affiliation Address:
Environmental Contact
Penney Paulson
Not reported
P O Box 1747

Affiliation City:

Affiliation State:

CA

Affiliation Country:

Not reported

Affiliation Zip:

92822

Affiliation Phone:

Affiliation Type Desc: Facility Mailing Address
Entity Name: Mailing Address
Entity Title: Not reported
Affiliation Address: P O Box 1747

Affiliation City: Brea Affiliation State: CA

Affiliation Country: Not reported Affiliation Zip: 92822
Affiliation Phone: ,

Parent Corporation Affiliation Type Desc: GRFCO, INC. Entity Name: Entity Title: Not reported Affiliation Address: Not reported Not reported Affiliation City: Affiliation State: Not reported Affiliation Country: Not reported Affiliation Zip: Not reported

Affiliation Phone:

HWTS:

Name: GARCIA JUAREZ CONSTRUCTION

 Address:
 4517 WADE AVE

 Address 2:
 Not reported

 City,State,Zip:
 PERRIS, CA 92571

 EPA ID:
 CAL000326869

 Inactive Date:
 06/30/2013

Direction Distance

**EDR ID Number** Elevation Site Database(s) **EPA ID Number** 

GRFCO, INC. (Continued) S123625840

Create Date: 11/19/2007 Last Act Date: Not reported Mailing Name: Not reported Mailing Address: PO BOX 309 Mailing Address 2: Not reported

Mailing City, State, Zip: BREA, CA 928220309 Owner Name: JIM JACKSON Owner Address: PO BOX 309 Owner Address 2: Not reported

Owner City, State, Zip: BREA, CA 928220309 Contact Name: **LEON LOPEZ** Contact Address: 4517 WADE AVE Contact Address 2: Not reported

City, State, Zip: PERRIS, CA 925717492

Facility Status: Inactive Facility Type: **PERMANENT** STATE Category: Latitude: 33.85409 Longitude: -117.25507

NAICS:

EPA ID: CAL000326869

Create Date: 2011-07-25 09:22:17.600

NAICS Code:

Power and Communication Transmission Line Construction NAICS Description:

Issued EPA ID Date: 2007-11-19 14:08:56.47000 Inactive Date: 2013-06-30 00:00:00

Facility Name: **GARCIA JUAREZ CONSTRUCTION** 

Facility Address: 4517 WADE AVE Facility Address 2: Not reported **PERRIS** Facility City: Facility County: Not reported

Facility State: CA

Facility Zip: 925717492

B10 **GRFCO INC.** RCRA NonGen / NLR 1026489942 CAL000392216 SE

**4517 WADE AVE PERRIS, CA 92571** 1/8-1/4

0.143 mi.

756 ft. Site 4 of 5 in cluster B

Relative: RCRA NonGen / NLR: Lower Date Form Received by Agency: 20131226

GRFCO INC. Handler Name: Actual:

Handler Address: 4517 WADE AVE 1510 ft. Handler City, State, Zip: **PERRIS, CA 92571** EPA ID: CAL000392216 PENNEY PAULSON Contact Name: Contact Address: 4517 WADE AVE

Contact City, State, Zip: **PERRIS, CA 92571** Contact Telephone: 951-657-8887 Contact Fax: 951-657-0777

Contact Email: GRFCOINC@GMAIL.COM

Contact Title: Not reported

EPA Region: 09

Land Type: Not reported

Federal Waste Generator Description: Not a generator, verified

Universal Waste Destination Facility:

Distance Elevation

Site Database(s) EPA ID Number

GRFCO INC. (Continued) 1026489942

No

Non-Notifier:

Not reported
Biennial Report Cycle:

Accessibility:

Not reported
Active Site Indicator:

Not reported
State District Owner:

Not reported
State District:

Not reported
Mailing Address:

Not reported
PO BOX 1747

Mailing City, State, Zip: BREA, CA 92822-0000

Owner Name: GRFCO INC
Owner Type: Other

Operator Name: PENNEY PAULSON

Operator Type: Other Short-Term Generator Activity: No Importer Activity: No Mixed Waste Generator: No Transporter Activity: No Transfer Facility Activity: Nο Recycler Activity with Storage: No Small Quantity On-Site Burner Exemption: No Smelting Melting and Refining Furnace Exemption: No **Underground Injection Control:** No Off-Site Waste Receipt: No Universal Waste Indicator: No

Federal Universal Waste:

Active Site Fed-Reg Treatment Storage and Disposal Facility:

Active Site Converter Treatment storage and Disposal Facility:

Active Site State-Reg Treatment Storage and Disposal Facility:

Not reported

Not reported

Not reported

Active Site State-Reg Handler: ---

Federal Facility Indicator:

Hazardous Secondary Material Indicator:

Not reported
N

Sub-Part K Indicator: Not reported

Sub-Fait K indicator. Not reported

Commercial TSD Indicator: No

Treatment Storage and Disposal Type: Not reported 2018 GPRA Permit Baseline: Not on the Baseline 2018 GPRA Renewals Baseline: Not on the Baseline Permit Renewals Workload Universe: Not reported Permit Workload Universe: Not reported Permit Progress Universe: Not reported Post-Closure Workload Universe: Not reported Closure Workload Universe: Not reported

202 GPRA Corrective Action Baseline:

Corrective Action Workload Universe:

No Subject to Corrective Action Universe:

No Non-TSDFs Where RCRA CA has Been Imposed Universe:

No TSDFs Potentially Subject to CA Under 3004 (u)/(v) Universe:

No TSDFs Only Subject to CA under Discretionary Auth Universe:

No

Corrective Action Priority Ranking: No NCAPS ranking

Environmental Control Indicator:

Institutional Control Indicator:

No
Human Exposure Controls Indicator:

N/A
Groundwater Controls Indicator:

N/A

Operating TSDF Universe:

Full Enforcement Universe:

Not reported
Not reported

Significant Non-Complier Universe:

Unaddressed Significant Non-Complier Universe:

No Addressed Significant Non-Complier Universe:

No

**EDR ID Number** 

MAP FINDINGS Map ID Direction

Distance Elevation Site

> **GRFCO INC. (Continued)** 1026489942

Significant Non-Complier With a Compliance Schedule Universe: No

Financial Assurance Required: Not reported Handler Date of Last Change: 20200814 Recognized Trader-Importer: No Recognized Trader-Exporter: No Importer of Spent Lead Acid Batteries: No Exporter of Spent Lead Acid Batteries: No Recycler Activity Without Storage: No

Manifest Broker: No Sub-Part P Indicator: No

Handler - Owner Operator:

Owner/Operator Indicator: Owner Owner/Operator Name: **GRFCO INC** Legal Status: Other Date Became Current: Not reported **Date Ended Current:** Not reported Owner/Operator Address: 4517 WADE AVE **PERRIS, CA 92571** Owner/Operator City, State, Zip: Owner/Operator Telephone: 800-375-7272 Owner/Operator Telephone Ext: Not reported Owner/Operator Fax: Not reported Owner/Operator Email: Not reported

Owner/Operator Indicator: Operator

Owner/Operator Name: PENNEY PAULSON

Legal Status: Other Date Became Current: Not reported Not reported Date Ended Current: Owner/Operator Address: 4517 WADE AVE Owner/Operator City, State, Zip: **PERRIS, CA 92571** Owner/Operator Telephone: 951-657-8887 Owner/Operator Telephone Ext: Not reported Owner/Operator Fax: Not reported Owner/Operator Email: Not reported

Historic Generators:

Receive Date: 20131226

Handler Name: GRFCO INC.

Federal Waste Generator Description: Not a generator, verified

State District Owner: Not reported

Large Quantity Handler of Universal Waste: No

Recognized Trader Importer: Not reported Recognized Trader Exporter: Not reported Spent Lead Acid Battery Importer: Not reported Spent Lead Acid Battery Exporter: Not reported Current Record: Yes Non Storage Recycler Activity: Not reported

Electronic Manifest Broker: Not reported

List of NAICS Codes and Descriptions:

NAICS Code: 811111

NAICS Description: GENERAL AUTOMOTIVE REPAIR **EDR ID Number** 

**EPA ID Number** 

Database(s)

MAP FINDINGS Map ID

Direction Distance

**EDR ID Number** Elevation Site Database(s) **EPA ID Number** 

**GRFCO INC. (Continued)** 1026489942

Facility Has Received Notices of Violations:

Violations: No Violations Found

**Evaluation Action Summary:** 

No Evaluations Found **Evaluations:** 

CERS HAZ WASTE \$123500254 C11 JEFF CARPENTER, INC 1380 W OLEANDER AVE ΝE **CERS TANKS** N/A **PERRIS, CA 92571 CERS** 

1/8-1/4 0.165 mi.

871 ft. Site 1 of 2 in cluster C

Relative: **CERS HAZ WASTE:** 

JEFF CARPENTER, INC Lower Name: Address: 1380 W OLEANDER AVE Actual: City,State,Zip: **PERRIS, CA 92571** 1509 ft.

> Site ID: 125799 CERS ID: 10324873

**CERS** Description: Hazardous Waste Generator

CERS TANKS:

JEFF CARPENTER, INC Name: Address: 1380 W OLEANDER AVE City,State,Zip: **PERRIS, CA 92571** 

Site ID: 125799 CERS ID: 10324873

CERS Description: Aboveground Petroleum Storage

CERS:

JEFF CARPENTER, INC Name: 1380 W OLEANDER AVE Address: City,State,Zip: **PERRIS, CA 92571** 

Site ID: 125799 CERS ID: 10324873

**CERS** Description: Chemical Storage Facilities

Violations:

Site ID: 125799

Site Name: Jeff Carpenter, Inc 11-07-2018 Violation Date:

Citation: HSC 6.67 25270.4.5(a) - California Health and Safety Code, Chapter

6.67, Section(s) 25270.4.5(a)

Violation Description: Failure to provide the following training to all oil-handling

personnel: 1. Operation and maintenance of equipment to prevent discharges. 2. Discharge procedure protocols. 3. Applicable pollution control laws, rules, and regulations. 4. General facility operations.

5. Contents of the SPCC Plan.

Violation Notes: Returned to compliance on 06/13/2019. Riverside County Department of Env Health Violation Division:

Violation Program: **APSA** Violation Source: CERS,

Site ID: 125799

Site Name: Jeff Carpenter, Inc Violation Date: 09-27-2018

Distance EDR ID Number
Elevation Site EPA ID Number

JEFF CARPENTER, INC (Continued)

S123500254

Citation: HSC 6.5 25250.19(c) - California Health and Safety Code, Chapter 6.5,

Section(s) 25250.19(c)

Violation Description: "Failure to record in an operating log and retain for three years the

following information for each shipment of recycled or exempted oil:

1) The name and address of the used oil recycling facility or

generator claiming the oil meets the requirements of HSC 6.5 25250.1.

2) The name and address of the facility receiving the shipment. 3) The quantity of oil delivered. 4) The date of shipment or delivery. 5) A cross-reference to the records and documentation required under HSC

6.5 25250.1."

Violation Notes: Returned to compliance on 11/07/2018. OBSERVATION: Facility is

recycling used oil. No proper documentation observed during

inspection. CORRECTIVE ACTION: Owner/operator shall complete proper

certification for all used oil which is being recycled. Retain copies

on site for a minimum of 3 years from date of disposal.

Violation Division: Riverside County Department of Env Health

Violation Program: HW Violation Source: CERS,

Site ID: 125799

Site Name: Jeff Carpenter, Inc

Violation Date: 09-27-2018

Citation: HSC 6.95 25505(a)(4) - California Health and Safety Code, Chapter

6.95, Section(s) 25505(a)(4)

Violation Description: Failure to provide initial and annual training to all employees in

safety procedures in the event of a release or threatened release of a hazardous material or failure to document and maintain training

records for a minimum of three years.

Violation Notes: Returned to compliance on 11/07/2018. OBSERVATION: No training records

observed/provided during inspection. CORRECTIVE ACTION: Owner/operator

shall provide training to all employees. Documentation shall be retained and be made available for inspection for a minimum period of 3 years from the date of the training. Please email the syllabus that is covered in the training as well as the dated signatures of all the

employees who received the training.

Violation Division: Riverside County Department of Env Health

Violation Program: HMRRP Violation Source: CERS,

Site ID: 125799

Site Name: Jeff Carpenter, Inc Violation Date: 03-29-2018

Citation: HSC 6.95 25508(a)(1) - California Health and Safety Code, Chapter

6.95, Section(s) 25508(a)(1)

Violation Description: Failure to annually review and electronically certify that the

business plan is complete and accurate on or before the annual due

date.

Violation Notes: Returned to compliance on 05/30/2018.
Violation Division: Riverside County Department of Env Health

Violation Program: HMRRP Violation Source: CERS,

Site ID: 125799

Site Name: Jeff Carpenter, Inc Violation Date: 11-07-2018

Citation: HSC 6.67 25270.4.5(a) - California Health and Safety Code, Chapter

6.67, Section(s) 25270.4.5(a)

Distance EDR ID Number Elevation Site EDR ID Number Database(s) EPA ID Number

JEFF CARPENTER, INC (Continued)

S123500254

Violation Description: Failure to prepare a Spill Prevention, Control, and Countermeasures

(SPCC) Plan.

Violation Notes: Returned to compliance on 06/13/2019.
Violation Division: Riverside County Department of Env Health

Violation Program: APSA Violation Source: CERS,

Site ID: 125799

Site Name: Jeff Carpenter, Inc Violation Date: 05-22-2014

Citation: HSC 6.95 Multiple - California Health and Safety Code, Chapter 6.95,

Section(s) Multiple

Violation Description:

Violation Notes:

Business Plan Program - Training - General Returned to compliance on 11/25/2014.

Violation Division:

Riverside County Department of Env Health

Violation Program: HMRRP Violation Source: CERS,

Site ID: 125799

Site Name: Jeff Carpenter, Inc Violation Date: 09-27-2018 Citation: Un-Specified

Violation Description: Business Plan Program - Administration/Documentation - General Local

Ordinance

Violation Notes: Returned to compliance on 11/07/2018. OBSERVATION: No emergency

contact posting was observed. CORRECTIVE ACTION: Owner/operator shall

post emergency contact information in a conspicuous location.

Violation Division: Riverside County Department of Env Health

Violation Program: HMRRP Violation Source: CERS,

Site ID: 125799

Site Name: Jeff Carpenter, Inc Violation Date: 09-27-2021

Citation: HSC 6.67 25270.4.5(a) - California Health and Safety Code, Chapter

6.67, Section(s) 25270.4.5(a)

Violation Description: Failure to provide and maintain secondary containment for bulk storage

tank installations (except for mobile refuelers and other non-transportation-related tank trucks) sufficient to hold the capacity of the largest container and sufficient freeboard for

precipitation.

Violation Notes: Returned to compliance on 10/25/2021.
Violation Division: Riverside County Department of Env Health

Violation Program: APSA Violation Source: CERS,

Site ID: 125799

Site Name: Jeff Carpenter, Inc

Violation Date: 09-27-2018

Citation: 40 CFR 1 262.34(d)(5)(ii) - U.S. Code of Federal Regulations, Title

40, Chapter 1, Section(s) 262.34(d)(5)(ii)

Violation Description: Failure to post the following information next to the telephone: (A)

The name and telephone number of the emergency coordinator; (B) Location of fire extinguishers and spill control material, and, if present, fire alarm; and (C) The telephone number of the fire

department, unless the facility has a direct alarm.

Violation Notes: Returned to compliance on 11/07/2018. OBSERVATION: Observed

Distance EDR ID Number
Elevation Site EPA ID Number

JEFF CARPENTER, INC (Continued)

S123500254

no/incomplete emergency response information postings. CORRECTIVE ACTION: Owner/operator shall post required information next to the phone. Owner/ Operator shall post emergency contact information and an

evacuation site map.

Violation Division: Riverside County Department of Env Health

Violation Program: HW Violation Source: CERS,

Site ID: 125799

Site Name: Jeff Carpenter, Inc Violation Date: 09-27-2018 Citation: Un-Specified

Violation Description: Business Plan Program - Operations/Maintenance - General Local

Ordinance

Violation Notes: Returned to compliance on 11/07/2018. OBSERVATION: Observed faded

NFPA-704 signs located above the Diesel tanks. CORRECTIVE ACTION: Owner/operator shall replace all faded or otherwise unrecognizable

NFPA-704 signs. Submit photos to this department.

Violation Division: Riverside County Department of Env Health

Violation Program: HMRRP Violation Source: CERS,

Site ID: 125799

Site Name: Jeff Carpenter, Inc

Violation Date: 09-27-2018

Citation: HSC 6.95 25508(a)(1) - California Health and Safety Code, Chapter

6.95, Section(s) 25508(a)(1)

Violation Description: Failure to complete and electronically submit hazardous material

inventory information for all reportable hazardous materials on site

at or above reportable quantities.

Violation Notes: Returned to compliance on 11/07/2018. OBSERVATION: The most recent

business plan submission in the statewide information management system (CERS) failed to contain a chemical inventory description page for Acetylene, Argon, and Oxygen. CORRECTIVE ACTION: Owner/operator shall complete a chemical inventory page for all reportable hazardous materials on site and submit to the statewide information management

system at http://cers.calepa.ca.gov.

Violation Division: Riverside County Department of Env Health

Violation Program: HMRRP Violation Source: CERS,

Site ID: 125799

Site Name: Jeff Carpenter, Inc Violation Date: 11-07-2018

Citation: HSC 6.67 25270.4.5(a) - California Health and Safety Code, Chapter

6.67, Section(s) 25270.4.5(a)

Violation Description: Failure to provide and maintain secondary containment for bulk storage

tank installations (except for mobile refuelers and other non-transportation-related tank trucks) sufficient to hold the capacity of the largest container and sufficient freeboard for

precipitation.

Violation Notes: Returned to compliance on 06/04/2019.
Violation Division: Riverside County Department of Env Health

Violation Program: APSA Violation Source: CERS,

Site ID: 125799

Distance **EDR ID Number** Elevation **EPA ID Number** Site Database(s)

**JEFF CARPENTER, INC (Continued)** 

S123500254

Site Name: Jeff Carpenter, Inc Violation Date: 02-23-2018

Citation: HSC 6.95 25508(a)(1) - California Health and Safety Code, Chapter

6.95, Section(s) 25508(a)(1)

Violation Description: Failure to annually review and electronically certify that the

business plan is complete and accurate on or before the annual due

date.

Violation Notes: Returned to compliance on 05/30/2018. Violation Division: Riverside County Department of Env Health

Violation Program: **HMRRP** CERS, Violation Source:

Site ID: 125799

Site Name: Jeff Carpenter, Inc Violation Date: 06-04-2019

Citation: HSC 6.67 25270.4.5(a) - California Health and Safety Code, Chapter

6.67, Section(s) 25270.4.5(a)

Violation Description: Failure to comply with one or more of the following requirements: 1.

Have record of inspections and integrity tests signed by the

appropriate supervisor or inspector. 2. Keep written procedures and records of inspections and integrity tests for at least three years.

3. Keep comparison records.

Violation Notes: Returned to compliance on 06/13/2019. Violation Division: Riverside County Department of Env Health

Violation Program: **APSA** Violation Source: CERS,

Site ID: 125799

Site Name: Jeff Carpenter, Inc 09-27-2018 Violation Date:

Citation: HSC 6.95 25505(c) - California Health and Safety Code, Chapter 6.95,

Section(s) 25505(c)

Failure to have a business plan readily available to personnel of the Violation Description:

business or the unified program facility with responsibilities for

emergency response or training.

Returned to compliance on 11/07/2018. OBSERVATION: Facility personnel Violation Notes:

were unable to access/locate a current copy of the business plan

during the inspection. CORRECTIVE ACTION: Owner/operator shall ensure

a current copy of the hazardous materials business plan is readily

available on site at all times when the facility is staffed.

Violation Division: Riverside County Department of Env Health

Violation Program: **HMRRP** Violation Source: CERS,

Site ID: 125799

Site Name: Jeff Carpenter, Inc

Violation Date: 09-27-2018

Citation: 22 CCR 12 66262.40(a) - California Code of Regulations, Title 22,

Chapter 12, Section(s) 66262.40(a)

Failure to keep a copy of each properly signed manifest for at least Violation Description:

> three years from the date the waste was accepted by the initial transporter. The manifest signed at the time the waste was accepted for transport shall be kept until receiving a signed copy from the

designated facility which received the waste.

Violation Notes: Returned to compliance on 11/07/2018. OBSERVATION: No manifests

available during inspection, CORRECTIVE ACTION: Owner/operator shall obtain all manifests for hazardous waste shipments which occurred in

Distance

Elevation Site Database(s) EPA ID Number

## JEFF CARPENTER, INC (Continued)

S123500254

**EDR ID Number** 

the past 3 years. Manifests shall be made available for inspection.

Violation Division: Riverside County Department of Env Health

Violation Program: HW Violation Source: CERS,

Site ID: 125799

Site Name: Jeff Carpenter, Inc Violation Date: 09-27-2021

Citation: HSC 6.95 25505(a)(4) - California Health and Safety Code, Chapter

6.95, Section(s) 25505(a)(4)

Violation Description: Failure to provide initial and annual training to all employees in

safety procedures in the event of a release or threatened release of a hazardous material or failure to document and maintain training

records for a minimum of three years.

Violation Notes: Returned to compliance on 10/14/2021. OBSERVATION: No training records

observed/provided during inspection. CORRECTIVE ACTION: Owner/operator

shall provide training to all employees. Documentation shall be

retained and be made available for inspection for a minimum period of

3 years from the date of the training.

Violation Division: Riverside County Department of Env Health

Violation Program: HMRRP Violation Source: CERS,

Site ID: 125799

Site Name: Jeff Carpenter, Inc Violation Date: 11-28-2017

Citation: HSC 6.95 25508(a)(1) - California Health and Safety Code, Chapter

6.95, Section(s) 25508(a)(1)

Violation Description: Failure to annually review and electronically certify that the

business plan is complete and accurate on or before the annual due

date.

Violation Notes: Returned to compliance on 05/30/2018.

Violation Division: Riverside County Department of Env Health

Violation Program: HMRRP Violation Source: CERS,

Site ID: 125799

Site Name: Jeff Carpenter, Inc Violation Date: 09-27-2018

Citation: 22 CCR 11 66261.7 - California Code of Regulations, Title 22, Chapter

11, Section(s) 66261.7

Violation Description: Failure to manage empty containers greater than 5 gallons in capacity

that previously held a hazardous material/waste in accordance with 22 CCR 11 66261.7 including but not limited to the following: (e)(2)By reclaiming its scrap value onsite or shipping the container or inner

liner to a person who reclaims its scrap value; or (3) By

reconditioning or re manufacturing the container or inner liner onsite for subsequent reuse, or shipping the container or inner liner to a person who reconditions or re-manufactures the container or inner liner; or (4) By shipping the container or inner liner to a supplier or to another intermediate collection location for accumulation prior to managing the container or inner liner pursuant to subsections (e)(2) or (e)(3) of 22 CCR 11 66261.7; or (i) By shipping the container or inner liner back to the supplier for the purpose of being refilled. (f) A container or an inner liner removed from a container larger than five gallons in capacity which is managed pursuant to subsection (e) of 22 CCR 11 66261.7 shall be marked with the date it

Distance EDR ID Number
Elevation Site EPA ID Number

JEFF CARPENTER, INC (Continued)

S123500254

has been emptied and shall be managed within one year of being

emptied.

Violation Notes: Returned to compliance on 11/07/2018. OBSERVATION: Observed a 55

gallon metal drum and two 55 gallon plastic drums which were empty and not labeled properly. CORRECTIVE ACTION: Owner/operator shall properly

label all empty containers larger than 5 gallons with the dates they

were emptied.

Violation Division: Riverside County Department of Env Health

Violation Program: HW Violation Source: CERS,

Site ID: 125799

Site Name: Jeff Carpenter, Inc Violation Date: 11-07-2018

Citation: HSC 6.67 25270.4.5(a) - California Health and Safety Code, Chapter

6.67, Section(s) 25270.4.5(a)

Violation Description: Failure to comply with one or more of the following requirements: 1.

Have record of inspections and integrity tests signed by the

appropriate supervisor or inspector. 2. Keep written procedures and records of inspections and integrity tests for at least three years.

3. Keep comparison records.

Violation Notes: Returned to compliance on 06/13/2019.
Violation Division: Riverside County Department of Env Health

Violation Program: APSA Violation Source: CERS,

Site ID: 125799

Site Name: Jeff Carpenter, Inc Violation Date: 09-27-2018

Citation: 22 CCR 12 66262.34(f) - California Code of Regulations, Title 22,

Chapter 12, Section(s) 66262.34(f)

Violation Description: Failure to properly label hazardous waste accumulation containers and

portable tanks with the following requirements: "Hazardous Waste", name and address of the generator, physical and chemical

characteristics of the Hazardous Waste, and starting accumulation

date.

Violation Notes: Returned to compliance on 11/07/2018. OBSERVATION: Observed incomplete

labels on two 55 gallons used oil filters. Information missing

included accumulation state date. CORRECTIVE ACTION: Owner/operator

shall label hazardous waste containers with all the required information. Label shall include at least: the words ""hazardous waste"", generator name and address, accumulation start date, composition and physical state of waste, and hazardous property statement. Submit photos to this department, if applicable.

Violation Division: Riverside County Department of Env Health

Violation Program: HW Violation Source: CERS,

Site ID: 125799

Site Name: Jeff Carpenter, Inc Violation Date: 09-27-2021

Citation: HSC 6.67 25270.4.5(a) - California Health and Safety Code, Chapter

6.67, Section(s) 25270.4.5(a)

Violation Description: Failure to provide the following training to all oil-handling

personnel: 1. Operation and maintenance of equipment to prevent discharges. 2. Discharge procedure protocols. 3. Applicable pollution control laws, rules, and regulations. 4. General facility operations.

Distance
Elevation Site Database(s)

JEFF CARPENTER, INC (Continued)

S123500254

**EDR ID Number** 

**EPA ID Number** 

5. Contents of the SPCC Plan.

Violation Notes: Returned to compliance on 11/08/2021.
Violation Division: Riverside County Department of Env Health

Violation Program: APSA Violation Source: CERS,

Site ID: 125799

Site Name: Jeff Carpenter, Inc Violation Date: 05-22-2014

Citation: HSC 6.95 25505(c) - California Health and Safety Code, Chapter 6.95,

Section(s) 25505(c)

Violation Description: Failure to review, revise, and recertify the business plan at least

once every three years.

Violation Notes: Returned to compliance on 11/25/2014.
Violation Division: Riverside County Department of Env Health

Violation Program: HMRRP Violation Source: CERS,

Site ID: 125799

Site Name: Jeff Carpenter, Inc

Violation Date: 09-27-2018

Citation: 40 CFR 1 265.173 - U.S. Code of Federal Regulations, Title 40, Chapter

1, Section(s) 265.173

Violation Description: Failure to meet the following container management requirements: (a) A

container holding hazardous waste must always be closed during storage, except when it is necessary to add or remove waste. (b) A container holding hazardous waste must not be opened, handled, or stored in a manner which may rupture the container or cause it to

leak.

Violation Notes: Returned to compliance on 11/07/2018. OBSERVATION: Observed two 55

gallon used filter drums without lock ring properly in place.

CORRECTIVE ACTION: Owner/operator shall maintain all hazardous waste

containers closed with locking ring or other seal in place when not

adding/removing liquid/volatile hazardous waste.

Violation Division: Riverside County Department of Env Health

Violation Program: HW Violation Source: CERS,

Site ID: 125799

Site Name: Jeff Carpenter, Inc Violation Date: 05-22-2014

Citation: HSC 6.67 Multiple - California Health and Safety Code, Chapter 6.67,

Section(s) Multiple

Violation Description: APSA Program - Administration/Documentation - General

Violation Notes: Returned to compliance on 11/25/2014.

Violation Division: Riverside County Department of Env Health

Violation Program: APSA Violation Source: CERS,

Site ID: 125799

Site Name: Jeff Carpenter, Inc Violation Date: 06-04-2019

Citation: HSC 6.67 25270.4.5(a) - California Health and Safety Code, Chapter

6.67, Section(s) 25270.4.5(a)

Violation Description: Failure to provide the following training to all oil-handling

personnel: 1. Operation and maintenance of equipment to prevent discharges. 2. Discharge procedure protocols. 3. Applicable pollution

MAP FINDINGS Map ID

Direction Distance

**EDR ID Number** Elevation Site Database(s) **EPA ID Number** 

## JEFF CARPENTER, INC (Continued)

S123500254

control laws, rules, and regulations. 4. General facility operations.

5. Contents of the SPCC Plan.

Violation Notes: Returned to compliance on 06/13/2019. Violation Division: Riverside County Department of Env Health

Violation Program: **APSA** CERS, Violation Source:

Evaluation:

Eval General Type: Compliance Evaluation Inspection

Eval Date: 05-22-2014

Violations Found: No

Eval Type: Routine done by local agency

Eval Notes: Not reported

**Eval Division:** Riverside County Department of Env Health

Eval Program: HW **Eval Source:** CERS,

Eval General Type: Compliance Evaluation Inspection

Eval Date: 05-22-2014 Violations Found: Yes

Eval Type: Routine done by local agency

**Eval Notes:** Not reported

**Eval Division:** Riverside County Department of Env Health

Eval Program: **APSA Eval Source:** CERS,

Eval General Type: Compliance Evaluation Inspection

Eval Date: 09-27-2018 Violations Found: Yes

Routine done by local agency Eval Type:

Eval Notes: Not reported

**Eval Division:** Riverside County Department of Env Health

**Eval Program:** HW Eval Source: CERS,

Other/Unknown Eval General Type: Eval Date: 11-07-2018

Violations Found: No

Eval Type: Other, not routine, done by local agency

**Eval Notes:** Not reported

Eval Division: Riverside County Department of Env Health

Eval Program: **HMRRP** Eval Source: CERS,

Eval General Type: Other/Unknown Eval Date: 11-28-2017

Violations Found: Yes

Other, not routine, done by local agency Eval Type:

**Eval Notes:** Not reported

**Eval Division:** Riverside County Department of Env Health

Eval Program: **HMRRP** Eval Source: CERS,

Eval General Type: Other/Unknown 06-04-2019 Eval Date:

Violations Found:

Eval Type: Other, not routine, done by local agency

Direction Distance

Elevation Site Database(s) EPA ID Number

## JEFF CARPENTER, INC (Continued)

S123500254

**EDR ID Number** 

Eval Notes: Not reported

Eval Division: Riverside County Department of Env Health

Eval Program: APSA Eval Source: CERS,

Eval General Type: Compliance Evaluation Inspection

Eval Date: 09-27-2018 Violations Found: Yes

Eval Type: Routine done by local agency

Eval Notes: Not reported

Eval Division: Riverside County Department of Env Health

Eval Program: HMRRP Eval Source: CERS,

Eval General Type: Compliance Evaluation Inspection

Eval Date: 09-27-2021 Violations Found: Yes

Eval Type: Routine done by local agency

Eval Notes: Not reported

Eval Division: Riverside County Department of Env Health

Eval Program: APSA Eval Source: CERS,

Eval General Type: Other/Unknown Eval Date: 01-07-2018

Violations Found: No

Eval Type: Other, not routine, done by local agency

Eval Notes: Not reported

Eval Division: Riverside County Department of Env Health

Eval Program: HW Eval Source: CERS,

Eval General Type: Other/Unknown
Eval Date: 11-25-2014

Violations Found: No

Eval Type: Other, not routine, done by local agency

Eval Notes: Not reported

Eval Division: Riverside County Department of Env Health

Eval Program: HMRRP Eval Source: CERS,

Eval General Type: Compliance Evaluation Inspection

Eval Date: 05-22-2014 Violations Found: Yes

Eval Type: Routine done by local agency

Eval Notes: Not reported

Eval Division: Riverside County Department of Env Health

Eval Program: HMRRP Eval Source: CERS,

Eval General Type: Compliance Evaluation Inspection

Eval Date: 11-07-2018 Violations Found: Yes

Eval Type: Routine done by local agency

Eval Notes: Not reported

Eval Division: Riverside County Department of Env Health

Eval Program: APSA

Direction Distance

Elevation Site Database(s) EPA ID Number

## JEFF CARPENTER, INC (Continued)

S123500254

**EDR ID Number** 

Eval Source: CERS,

Eval General Type: Other/Unknown Eval Date: 11-25-2014

Violations Found: No

Eval Type: Other, not routine, done by local agency

Eval Notes: Not reported

Eval Division: Riverside County Department of Env Health

Eval Program: APSA Eval Source: CERS,

Eval General Type: Other/Unknown
Eval Date: 02-23-2018

Violations Found: Yes

Eval Type: Other, not routine, done by local agency

Eval Notes: Not reported

Eval Division: Riverside County Department of Env Health

Eval Program: HMRRP Eval Source: CERS,

Eval General Type: Other/Unknown Eval Date: 03-29-2018

Violations Found: Yes

Eval Type: Other, not routine, done by local agency

Eval Notes: Not reported

Eval Division: Riverside County Department of Env Health

Eval Program: HMRRP Eval Source: CERS,

Eval General Type: Compliance Evaluation Inspection

Eval Date: 09-27-2021

Violations Found: No

Eval Type: Routine done by local agency

Eval Notes: This facility is a construction pipeline business that generates used

oils and used filters.

Eval Division: Riverside County Department of Env Health

Eval Program: HW Eval Source: CERS,

Eval General Type: Compliance Evaluation Inspection

Eval Date: 09-27-2021 Violations Found: Yes

Eval Type: Routine done by local agency

Eval Notes: This facility is a construction pipeline business that handles Diesel

fuel, lubricating oils, and compressed gases. Riverside County Department of Env Health

Eval Program: HMRRP Eval Source: CERS,

**Enforcement Action:** 

**Eval Division:** 

Site ID: 125799

Site Name: Jeff Carpenter, Inc Site Address: 1380 W OLEANDER AVE

 Site City:
 PERRIS

 Site Zip:
 92571

 Enf Action Date:
 03-29-2018

Enf Action Type: AEO - Unified Program

Direction Distance

Elevation Site Database(s) EPA ID Number

## JEFF CARPENTER, INC (Continued)

S123500254

**EDR ID Number** 

Enf Action Description: Administrative Enforcement Order Based on the Unified Program Statute

Enf Action Notes: Fines/Penalties Assessed: \$1,500.00.
Enf Action Division: Riverside County Department of Env Health

Enf Action Program: HMRRP Enf Action Source: CERS,

Site ID: 125799

Site Name: Jeff Carpenter, Inc
Site Address: 1380 W OLEANDER AVE

 Site City:
 PERRIS

 Site Zip:
 92571

 Enf Action Date:
 05-22-2014

Enf Action Type: Notice of Violation (Unified Program)

Enf Action Description: Notice of Violation Issued by the Inspector at the Time of Inspection

Enf Action Notes: Not reported

Enf Action Division: Riverside County Department of Env Health

Enf Action Program: APSA Enf Action Source: CERS,

Site ID: 125799

Site Name: Jeff Carpenter, Inc Site Address: 1380 W OLEANDER AVE

 Site City:
 PERRIS

 Site Zip:
 92571

 Enf Action Date:
 05-22-2014

Enf Action Type: Notice of Violation (Unified Program)

Enf Action Description: Notice of Violation Issued by the Inspector at the Time of Inspection

Enf Action Notes: Not reported

Enf Action Division: Riverside County Department of Env Health

Enf Action Program: HMRRP Enf Action Source: CERS,

Coordinates:

Site ID: 125799

Facility Name: Jeff Carpenter, Inc

Env Int Type Code: HWG
Program ID: 10324873
Coord Name: Not reported

Ref Point Type Desc: Center of a facility or station.,

Latitude: 33.859170 Longitude: -117.256340

Affiliation:

Affiliation Zip:

Affiliation Type Desc:

Entity Name:

Entity Title:

Affiliation Address:

Affiliation City:

Affiliation State:

Affiliation Country:

Document Preparer

Brenda Unterseher

Not reported

Not reported

Not reported

Not reported

Not reported

Affiliation Phone: ,

Affiliation Type Desc: Environmental Contact

Not reported

Entity Name: Jeff Carpenter Entity Title: Not reported

MAP FINDINGS Map ID

Direction Distance

**EDR ID Number** Elevation Site Database(s) **EPA ID Number** 

## **JEFF CARPENTER, INC (Continued)**

S123500254

Affiliation Address: 1380 OLD OLEANDER AVENUE

Affiliation City: **PERRIS** Affiliation State: CA Affiliation Country: Not reported Affiliation Zip: 92571 Affiliation Phone:

Affiliation Type Desc: Operator Entity Name: Jeff Carpenter **Entity Title:** Not reported Affiliation Address: Not reported Affiliation City: Not reported Affiliation State: Not reported Affiliation Country: Not reported Affiliation Zip: Not reported Affiliation Phone: (213) 216-1961,

Affiliation Type Desc: Legal Owner Entity Name: Jeff Carpenter, Inc Entity Title: Not reported

Affiliation Address: 1380 OLD OLEANDER AVENUE

Affiliation City: **PERRIS** Affiliation State: CA **United States** Affiliation Country: Affiliation Zip: 92571 Affiliation Phone: (951) 657-5115,

Affiliation Type Desc: Parent Corporation **Entity Name:** Jeff Carpenter, Inc Entity Title: Not reported Affiliation Address: Not reported Affiliation City: Not reported Affiliation State: Not reported Affiliation Country: Not reported

Affiliation Phone:

Affiliation Zip:

Affiliation Type Desc: **Property Owner** Jeff Carpenter **Entity Name:** Entity Title: Not reported

Affiliation Address: 1380 OLD OLEANDER AVENUE

Not reported

Affiliation City: **PERRIS** Affiliation State: CA

Affiliation Country: **United States** Affiliation Zip: 92571

Affiliation Phone: (951) 657-5115,

Affiliation Type Desc: **CUPA District** 

Riverside Cnty Env Health Entity Name:

Entity Title: Not reported

Affiliation Address: 4065 County Circle Drive, Room 104

Affiliation City: Riverside Affiliation State: CA

Not reported Affiliation Country: 92503 Affiliation Zip:

Affiliation Phone: (951) 358-5055,

MAP FINDINGS Map ID

Direction Distance

**EDR ID Number** Elevation Site Database(s) **EPA ID Number** 

### **JEFF CARPENTER, INC (Continued)**

S123500254

Affiliation Type Desc: Facility Mailing Address **Entity Name:** Mailing Address Entity Title: Not reported

Affiliation Address: 1380 OLD OLEANDER AVENUE

Affiliation City: **PERRIS** Affiliation State: CA Affiliation Country: Not reported Affiliation Zip: 92571 Affiliation Phone:

Affiliation Type Desc: Identification Signer Entity Name: **BRENDA UNTERSEHER** Entity Title: OFFICE MANAGER

Affiliation Address: Not reported Affiliation City: Not reported Affiliation State: Not reported Affiliation Country: Not reported Affiliation Zip: Not reported

Affiliation Phone:

A100421126 C12 JEFF CARPENTER, INC AST 1380 W OLEANDER AVE ΝE N/A

PERRIS,92571

1/8-1/4

**PERRIS, CA 92571** 0.165 mi.

872 ft.

1509 ft.

Site 2 of 2 in cluster C

City/Zip:

Relative: AST: JEFF CARPENTER, INC Lower Name: Address: 1380 W OLEANDER AVE Actual:

> Certified Unified Program Agencies: Not reported Jeff Carpenter, Inc Owner: Total Gallons: Not reported CERSID: 10324873 Facility ID: Not reported **Business Name:** Jeff Carpenter, Inc 9516575115 Phone: Fax: Not reported

1380 Old Oleander Ave Mailing Address: Mailing Address City: Perris

Mailing Address State: CA Mailing Address Zip Code: 92571 Operator Name:

Jeff Carpenter, Inc Operator Phone: 2132161961 Owner Phone: 2132161961

Owner Mail Address: 1380 Old Oleander Ave

Owner State: CA Owner Zip Code: 92571 **United States** Owner Country: Property Owner Name: Not reported Not reported Property Owner Phone: Not reported Property Owner Mailing Address: Property Owner City: Not reported Property Owner Stat: Not reported Not reported Property Owner Zip Code: Property Owner Country: Not reported EPAID: CAL000191285

Direction Distance

Distance EDR ID Number Elevation Site EDR ID Number Database(s) EPA ID Number

B13 HIGH REACH EQUIPMENT SERVICES RCRA NonGen / NLR 1026722281
SE 4461 WADE AVE CAL000459341

SE 4461 WADE AVE 1/8-1/4 PERRIS, CA 92571

0.192 mi.

1013 ft. Site 5 of 5 in cluster B

Relative: RCRA NonGen / NLR:

**Lower** Date Form Received by Agency: 20210112

Actual: Handler Name: HIGH REACH EQUIPMENT SERVICES

1509 ft. Handler Address: 4461 WADE AVE Handler City, State, Zip: PERRIS, CA 92571

EPA ID: CAL000459341
Contact Name: KENNETH PEREA
Contact Address: 31295 EMPEROR DR
Contact City, State, Zip: CANYON LAKE, CA 92587

Contact Telephone: 714-932-8946
Contact Fax: Not reported

Contact Email: KENPEREA@HIGHREACH.US

Contact Title: Not reported EPA Region: 09

Land Type: Not reported

Federal Waste Generator Description: Not a generator, verified

Non-Notifier:

Biennial Report Cycle:

Accessibility:

Active Site Indicator:

State District Owner:

State District:

Not reported

Not reported

Not reported

Not reported

Not reported

Not reported

Mailing Address: 31566 RAILROAD CANYON RD STE 2 #1400

Mailing City, State, Zip: CANYON LAKE, CA 92587

Owner Name: KENNETH PEREA

Owner Type: Other

Operator Name: KENNETH PEREA

Operator Type: Other Short-Term Generator Activity: No Importer Activity: No Mixed Waste Generator: No Transporter Activity: No Transfer Facility Activity: No Recycler Activity with Storage: No Small Quantity On-Site Burner Exemption: No Smelting Melting and Refining Furnace Exemption: No **Underground Injection Control:** No Off-Site Waste Receipt: No Universal Waste Indicator: No Universal Waste Destination Facility: No Federal Universal Waste: No

Active Site Fed-Reg Treatment Storage and Disposal Facility:
Active Site Converter Treatment storage and Disposal Facility:
Active Site State-Reg Treatment Storage and Disposal Facility:
Not reported
Not reported

Active Site State-Reg Handler:

Federal Facility Indicator: Not reported

Hazardous Secondary Material Indicator: N

Sub-Part K Indicator: Not reported

Commercial TSD Indicator: No

Treatment Storage and Disposal Type:

2018 GPRA Permit Baseline:

2018 GPRA Renewals Baseline:

Not on the Baseline

Permit Renewals Workload Universe:

Not reported

Distance
Elevation Site

HIGH REACH EQUIPMENT SERVICES (Continued)

Permit Workload Universe:

Permit Progress Universe:

Database(s) EPA ID Number

Not reported

Not reported

1026722281

Post-Closure Workload Universe:

Closure Workload Universe:

202 GPRA Corrective Action Baseline:

Corrective Action Workload Universe:

No
Subject to Corrective Action Universe:

No
Non-TSDFs Where RCRA CA has Been Imposed Universe:

No

Subject to Corrective Action Universe:

No
Non-TSDFs Where RCRA CA has Been Imposed Universe:

No
TSDFs Potentially Subject to CA Under 3004 (u)/(v) Universe:

No
TSDFs Only Subject to CA under Discretionary Auth Universe:

No

Corrective Action Priority Ranking: No NCAPS ranking

Environmental Control Indicator:

Institutional Control Indicator:

Human Exposure Controls Indicator:

N/A

Groundwater Controls Indicator:

N/A

Operating TSDF Universe:

Full Enforcement Universe:

Significant Non-Complier Universe:

No

No

Unaddressed Significant Non-Complier Universe:

Addressed Significant Non-Complier Universe:

No Significant Non-Complier With a Compliance Schedule Universe:

No

Financial Assurance Required: Not reported Handler Date of Last Change: 20210226 Recognized Trader-Importer: No Recognized Trader-Exporter: No Importer of Spent Lead Acid Batteries: No Exporter of Spent Lead Acid Batteries: No Recycler Activity Without Storage: No Manifest Broker: No Sub-Part P Indicator: No

Handler - Owner Operator:

Owner/Operator Indicator: Owner

Owner/Operator Name: KENNETH PEREA

Legal Status: Other

Date Became Current:

Not reported

Not reported

Not reported

Owner/Operator Address: 31295 EMPEROR DR
Owner/Operator City,State,Zip: CANYON LAKE, CA 92587

Owner/Operator Telephone: 714-932-8946
Owner/Operator Telephone Ext: Not reported
Owner/Operator Fax: Not reported
Owner/Operator Email: Not reported

Owner/Operator Indicator: Operator

Owner/Operator Name: KENNETH PEREA

Legal Status:OtherDate Became Current:Not reportedDate Ended Current:Not reported

Owner/Operator Address: 31295 EMPEROR DR
Owner/Operator City, State, Zip: CANYON LAKE, CA 92587

Owner/Operator Telephone: 714-932-8946
Owner/Operator Telephone Ext: Not reported
Owner/Operator Fax: Not reported
Owner/Operator Email: Not reported

Direction Distance

**EDR ID Number** Elevation Site Database(s) **EPA ID Number** 

### **HIGH REACH EQUIPMENT SERVICES (Continued)**

1026722281

1024874102

CAL000442756

Historic Generators:

Receive Date: 20210112 HIGH REACH EQUIPMENT SERVICES Handler Name:

Federal Waste Generator Description: Not a generator, verified

State District Owner: Not reported

Large Quantity Handler of Universal Waste: No Recognized Trader Importer: No Recognized Trader Exporter: No Spent Lead Acid Battery Importer: No Spent Lead Acid Battery Exporter: No Current Record: Yes Non Storage Recycler Activity: Nο Electronic Manifest Broker: No

List of NAICS Codes and Descriptions:

NAICS Code: 562991

NAICS Description: SEPTIC TANK AND RELATED SERVICES

Facility Has Received Notices of Violations:

Violations: No Violations Found

**Evaluation Action Summary:** 

**Evaluations:** No Evaluations Found

**NEW CINGULAR WIRELESS PCS LLC** RCRA NonGen / NLR 14 SE 4441 WADE AVE

1/8-1/4 **PERRIS, CA 92571** 

0.243 mi. 1281 ft.

Relative: RCRA NonGen / NLR:

Lower Date Form Received by Agency: 20190124 Handler Name: NEW CINGULAR WIRELESS PCS LLC Actual:

4441 WADE AVE 1509 ft. Handler Address: Handler City, State, Zip: **PERRIS, CA 92571** 

EPA ID: CAL000442756 **DERONICA LAMB** Contact Name: Contact Address: 308 S AKARD ST 17TH FL Contact City, State, Zip: DALLAS, TX 75202 Contact Telephone: 214-741-0464 Contact Fax: 214-464-1424 Contact Email: DR1429@ATT.COM

Contact Title: Not reported

EPA Region: 09

Land Type: Not reported

Federal Waste Generator Description: Not a generator, verified

Non-Notifier: Not reported Biennial Report Cycle: Not reported Accessibility: Not reported Active Site Indicator: Handler Activities State District Owner: Not reported State District: Not reported

Mailing Address: 308 S AKARD ST 17TH FL

Mailing City, State, Zip: DALLAS, TX 75202

Owner Name: NEW CINGULAR WIRELESS PCS LLC

Distance Elevation Site

Site Database(s) EPA ID Number

No

## NEW CINGULAR WIRELESS PCS LLC (Continued)

Federal Universal Waste:

1024874102

**EDR ID Number** 

Owner Type: Other

Operator Name: DERONICA LAMB

Operator Type: Other Short-Term Generator Activity: No Importer Activity: No Mixed Waste Generator: No Transporter Activity: No Transfer Facility Activity: Nο Recycler Activity with Storage: No Small Quantity On-Site Burner Exemption: No Smelting Melting and Refining Furnace Exemption: Nο **Underground Injection Control:** No Off-Site Waste Receipt: No Universal Waste Indicator: Yes Universal Waste Destination Facility: Yes

Active Site Fed-Reg Treatment Storage and Disposal Facility:
Active Site Converter Treatment storage and Disposal Facility:
Active Site State-Reg Treatment Storage and Disposal Facility:
Not reported
Not reported

Active Site State-Reg Handler: ---

Federal Facility Indicator: Not reported

Hazardous Secondary Material Indicator: N

Sub-Part K Indicator: Not reported

Commercial TSD Indicator: No

Treatment Storage and Disposal Type:

2018 GPRA Permit Baseline:

2018 GPRA Renewals Baseline:

Permit Renewals Workload Universe:

Not on the Baseline

Not reported

Not reported

Permit Workload Universe:

Permit Progress Universe:

Post-Closure Workload Universe:

Closure Workload Universe:

Not reported

Not reported

Not reported

202 GPRA Corrective Action Baseline:

Corrective Action Workload Universe:

No
Subject to Corrective Action Universe:

No
Non-TSDFs Where RCRA CA has Been Imposed Universe:

No
TSDFs Potentially Subject to CA Under 3004 (u)/(v) Universe:

No

TSDFs Only Subject to CA under Discretionary Auth Universe:

No
No NCAPS ranking:

Environmental Control Indicator: No
Institutional Control Indicator: No
Human Exposure Controls Indicator: N/A
Groundwater Controls Indicator: N/A

Operating TSDF Universe:

Full Enforcement Universe:

Not reported
Not reported

Significant Non-Complier Universe: No Unaddressed Significant Non-Complier Universe: No Addressed Significant Non-Complier Universe: No Significant Non-Complier With a Compliance Schedule Universe: No

Financial Assurance Required: Not reported Handler Date of Last Change: 20190222 Recognized Trader-Importer: No Recognized Trader-Exporter: No Importer of Spent Lead Acid Batteries: No Exporter of Spent Lead Acid Batteries: No Recycler Activity Without Storage: No Manifest Broker: No

Distance

Elevation Site Database(s) EPA ID Number

**NEW CINGULAR WIRELESS PCS LLC (Continued)** 

1024874102

**EDR ID Number** 

Sub-Part P Indicator:

No

Handler - Owner Operator:

Owner/Operator Indicator: Owner

Owner/Operator Name: NEW CINGULAR WIRELESS PCS LLC

Legal Status:OtherDate Became Current:Not reportedDate Ended Current:Not reported

Owner/Operator Address:
Owner/Operator City, State, Zip:
Owner/Operator Telephone:
Owner/Operator Telephone Ext:
Owner/Operator Fax:
Owner/Operator Fax:
Owner/Operator Email:

308 S AKARD ST 17TH FL
DALLAS, TX 75202
214-741-0464
Not reported
Not reported
Not reported

Owner/Operator Indicator: Operator

Owner/Operator Name: DERONICA LAMB

Legal Status: Other
Date Became Current: Not reported
Date Ended Current: Not reported

Owner/Operator Address:

Owner/Operator City, State, Zip:

Owner/Operator Telephone:

Owner/Operator Telephone Ext:

Owner/Operator Fax:

Owner/Operator Fax:

Owner/Operator Email:

308 S AKARD ST 17TH FL
DALLAS, TX 75202

214-741-0464

Not reported

Not reported

Not reported

Historic Generators:

Receive Date: 20190124 Handler Name: NEW CINGULAR WIRELESS PCS LLC

Federal Waste Generator Description: Not a generator, verified

State District Owner: Not reported

Large Quantity Handler of Universal Waste: No Recognized Trader Importer: No Recognized Trader Exporter: No Spent Lead Acid Battery Importer: No Spent Lead Acid Battery Exporter: No Current Record: Yes

Non Storage Recycler Activity: Not reported Electronic Manifest Broker: Not reported

List of NAICS Codes and Descriptions:

NAICS Code: 517911

NAICS Description: TELECOMMUNICATIONS RESELLERS

Facility Has Received Notices of Violations:

Violations: No Violations Found

**Evaluation Action Summary:** 

Evaluations: No Evaluations Found

Direction Distance

Distance Elevation Site EDR ID Number

EDR ID Number

EPA ID Number

15 CAMP HAAN (J09CA0279) RESPONSE S122495088

NNW WEST AND NORTH OF THE INTERSECTION OF NANDINA AVE AND FWY 21 ENVIROSTOR N/A

1/2-1 RIVERSIDE, CA 92518

0.815 mi. 4305 ft.

Relative: RESPONSE:

Higher Name: CAMP HAAN (J09CA0279)

Actual: Address: WEST AND NORTH OF THE INTERSECTION OF NANDINA AVE AND FWY 215

**1549 ft.** City,State,Zip: RIVERSIDE, CA 92518

Facility ID: 71000062
Site Type: State Response

Site Type Detail: FUDS
Acres: 76
National Priorities List: NO

Cleanup Oversight Agencies: SMBRP, RWQCB 8 - Santa Ana Lead Agency Description: DTSC - Site Cleanup Program

Project Manager: Stephen Niou
Supervisor: Robert Senga
Division Branch: Cleanup Cypress

Site Code: 401244

Site Mgmt. Req.: NONE SPECIFIED

Assembly: 61
Senate: 31
Special Program Status: DSMOA

Status: Inactive - Needs Evaluation

 Status Date:
 08/06/2020

 Restricted Use:
 NO

 Funding:
 DERA

 Latitude:
 33.86779

 Longitude:
 -117.2676

APN: NONE SPECIFIED

Past Use: FIRING RANGE - SMALL ARMS ETC...

Potential COC: Explosives (UXO, MEC Lead Copper and compounds

Confirmed COC: 30013-NO 30011-NO 30156-NO

Potential Description: SOIL

Alias Name: Camp Haan Rifle Range

Alternate Name Alias Type: Alias Name: J09CA0279 Alias Type: Federal Facility ID Alias Name: J09CA0280 Alias Type: Federal Facility ID Alias Name: 110033618379 Alias Type: EPA (FRS#) Alias Name: T0606545483 GeoTracker Global ID Alias Type:

Alias Name: 19698 Alias Type: RB-PCA Alias Name: 401244

Alias Type: Project Code (Site Code)

Alias Name: 71000062

Alias Type: Envirostor ID Number

Alias Name: 80000214

Alias Type: Envirostor ID Number

Completed Info:

Completed Area Name: PROJECT WIDE Completed Sub Area Name: Not reported

Completed Document Type: Inventory Project Report (INPR)

Completed Date: 01/17/1995

Direction Distance

Elevation Site Database(s) EPA ID Number

## CAMP HAAN (J09CA0279) (Continued)

S122495088

**EDR ID Number** 

Comments: Not reported

Completed Area Name: PROJECT WIDE Completed Sub Area Name: Not reported

Completed Document Type: Inventory Project Report (INPR)

Completed Date: 08/16/1999
Comments: Not reported

Completed Area Name: PROJECT WIDE Completed Sub Area Name: Not reported

Completed Document Type: Remedial Investigation Workplan

Completed Date: 12/15/2009

Comments: a no-comment letter was sent to the Army for Additional RI workplan

Completed Area Name: PROJECT WIDE Completed Sub Area Name: Not reported

Completed Document Type: Quality Assurance Workplan

Completed Date: 09/17/2009
Comments: QAPP accepted

Completed Area Name: PROJECT WIDE Completed Sub Area Name: Not reported

Completed Document Type: Remedial Investigation Workplan

Completed Date: 12/24/2009

Comments: sampling plan accepted

Completed Area Name: PROJECT WIDE
Completed Sub Area Name: Not reported
Completed Document Type: Other Report
Completed Date: 06/22/2010

Comments: Approval letter sent, awaiting final copy

Completed Area Name: PROJECT WIDE Completed Sub Area Name: Not reported

Completed Document Type: Site Characterization Workplan

Completed Date: 06/22/2010

Comments: Workplan approved, awaiting the final document.

Completed Area Name: PROJECT WIDE
Completed Sub Area Name: Not reported
Completed Document Type: Monitoring Report
Completed Date: 08/09/2011

Comments: Secondary document. No approval required.

Completed Area Name: PROJECT WIDE Completed Sub Area Name: Not reported

Completed Document Type: Preliminary Assessment/Site Inspection Report (PA/SI)

Completed Date: 08/16/2011

Comments: DTSC comments incorporated into the Final SI report.

Future Area Name: Not reported
Future Sub Area Name: Not reported
Future Document Type: Not reported
Future Due Date: Not reported
Schedule Area Name: PROJECT WIDE
Schedule Sub Area Name: Not reported

Schedule Document Type: Remedial Investigation / Feasibility Study

Direction Distance

Elevation Site Database(s) EPA ID Number

## CAMP HAAN (J09CA0279) (Continued)

S122495088

**EDR ID Number** 

Schedule Due Date: 10/06/2019 Schedule Revised Date: 06/20/2021

ENVIROSTOR:

Name: CAMP HAAN (J09CA0279)

Address: WEST AND NORTH OF THE INTERSECTION OF NANDINA AVE AND FWY 215

City,State,Zip: RIVERSIDE, CA 92518

Facility ID: 71000062

Status: Inactive - Needs Evaluation

 Status Date:
 08/06/2020

 Site Code:
 401244

 Site Type:
 State Response

Site Type Detailed: FUDS Acres: 76 NPL: NO

Regulatory Agencies: SMBRP, RWQCB 8 - Santa Ana

Lead Agency: SMBRP
Program Manager: Stephen Niou
Supervisor: Robert Senga
Division Branch: Cleanup Cypress

Assembly: 61
Senate: 31
Special Program: DSMOA
Restricted Use: NO

Site Mgmt Req: NONE SPECIFIED

Funding: DERA
Latitude: 33.86779
Longitude: -117.2676

APN: NONE SPECIFIED

Past Use: FIRING RANGE - SMALL ARMS ETC...

Potential COC: Explosives (UXO, MEC Lead Copper and compounds

Confirmed COC: 30013-NO 30011-NO 30156-NO

Potential Description: SOIL

Alias Name: Camp Haan Rifle Range

Alternate Name Alias Type: Alias Name: J09CA0279 Federal Facility ID Alias Type: Alias Name: J09CA0280 Alias Type: Federal Facility ID Alias Name: 110033618379 EPA (FRS #) Alias Type: Alias Name: T0606545483 Alias Type: GeoTracker Global ID

Alias Name: 19698 Alias Type: RB-PCA

Alias Type: RB-PCA Alias Name: 401244

Alias Type: Project Code (Site Code)

Alias Name: 71000062

Alias Type: Envirostor ID Number

Alias Name: 80000214

Alias Type: Envirostor ID Number

Completed Info:

Completed Area Name: PROJECT WIDE Completed Sub Area Name: Not reported

Completed Document Type: Inventory Project Report (INPR)

Completed Date: 01/17/1995

Direction Distance

Elevation Site Database(s) EPA ID Number

## CAMP HAAN (J09CA0279) (Continued)

S122495088

**EDR ID Number** 

Comments: Not reported

Completed Area Name: PROJECT WIDE Completed Sub Area Name: Not reported

Completed Document Type: Inventory Project Report (INPR)

Completed Date: 08/16/1999
Comments: Not reported

Completed Area Name: PROJECT WIDE Completed Sub Area Name: Not reported

Completed Document Type: Remedial Investigation Workplan

Completed Date: 12/15/2009

Comments: a no-comment letter was sent to the Army for Additional RI workplan

Completed Area Name: PROJECT WIDE Completed Sub Area Name: Not reported

Completed Document Type: Quality Assurance Workplan

Completed Date: 09/17/2009
Comments: QAPP accepted

Completed Area Name: PROJECT WIDE Completed Sub Area Name: Not reported

Completed Document Type: Remedial Investigation Workplan

Completed Date: 12/24/2009

Comments: sampling plan accepted

Completed Area Name: PROJECT WIDE
Completed Sub Area Name: Not reported
Completed Document Type: Other Report
Completed Date: 06/22/2010

Comments: Approval letter sent, awaiting final copy

Completed Area Name: PROJECT WIDE Completed Sub Area Name: Not reported

Completed Document Type: Site Characterization Workplan

Completed Date: 06/22/2010

Comments: Workplan approved, awaiting the final document.

Completed Area Name: PROJECT WIDE
Completed Sub Area Name: Not reported
Completed Document Type: Monitoring Report
Completed Date: 08/09/2011

Comments: Secondary document. No approval required.

Completed Area Name: PROJECT WIDE Completed Sub Area Name: Not reported

Completed Document Type: Preliminary Assessment/Site Inspection Report (PA/SI)

Completed Date: 08/16/2011

Comments: DTSC comments incorporated into the Final SI report.

Future Area Name: Not reported
Future Sub Area Name: Not reported
Future Document Type: Not reported
Future Due Date: Not reported
Schedule Area Name: PROJECT WIDE
Schedule Sub Area Name: Not reported

Schedule Document Type: Remedial Investigation / Feasibility Study

імар ір		MAP FINDINGS		
Direction				
Distance				EDR ID Number
Elevation	Site		Database(s)	EPA ID Number

CAMP HAAN (J09CA0279) (Continued)

S122495088

Schedule Due Date: 10/06/2019 Schedule Revised Date: 06/20/2021 Count: 3 records. ORPHAN SUMMARY

City	EDR ID	Site Name	Site Address	Zip	Database(s)
MORENO VALLEY		FUTURE TRUCK TERMINAL	17205 HEACOCK STREET		CPS-SLIC
PERRIS	S121653334	MAJESTIC FREEWAY CENTER PHASE 1	NWC HARVILL AVE & PERRY ST	92570	CIWQS
PERRIS	S107541151		WATERS ST/HARVILL ST		CDL

# **GOVERNMENT RECORDS SEARCHED / DATA CURRENCY TRACKING**

To maintain currency of the following federal and state databases, EDR contacts the appropriate governmental agency on a monthly or quarterly basis, as required.

**Number of Days to Update:** Provides confirmation that EDR is reporting records that have been updated within 90 days from the date the government agency made the information available to the public.

### STANDARD ENVIRONMENTAL RECORDS

#### Lists of Federal NPL (Superfund) sites

NPL: National Priority List

National Priorities List (Superfund). The NPL is a subset of CERCLIS and identifies over 1,200 sites for priority cleanup under the Superfund Program. NPL sites may encompass relatively large areas. As such, EDR provides polygon coverage for over 1,000 NPL site boundaries produced by EPA's Environmental Photographic Interpretation Center (EPIC) and regional EPA offices.

Date of Government Version: 04/27/2022 Source: EPA
Date Data Arrived at EDR: 05/05/2022 Telephone: N/A

Date Made Active in Reports: 05/31/2022 Last EDR Contact: 06/01/2022

Number of Days to Update: 26 Next Scheduled EDR Contact: 07/11/2022
Data Release Frequency: Quarterly

**NPL Site Boundaries** 

Sources

EPA's Environmental Photographic Interpretation Center (EPIC)

Telephone: 202-564-7333

EPA Region 1 EPA Region 6

Telephone 617-918-1143 Telephone: 214-655-6659

EPA Region 3 EPA Region 7

Telephone 215-814-5418 Telephone: 913-551-7247

EPA Region 4 EPA Region 8

Telephone 404-562-8033 Telephone: 303-312-6774

EPA Region 5 EPA Region 9

Telephone 312-886-6686 Telephone: 415-947-4246

EPA Region 10

Telephone 206-553-8665

Proposed NPL: Proposed National Priority List Sites

A site that has been proposed for listing on the National Priorities List through the issuance of a proposed rule in the Federal Register. EPA then accepts public comments on the site, responds to the comments, and places on the NPL those sites that continue to meet the requirements for listing.

Date of Government Version: 04/27/2022 Source: EPA
Date Data Arrived at EDR: 05/05/2022 Telephone: N/A

Number of Days to Update: 26 Next Scheduled EDR Contact: 07/11/2022
Data Release Frequency: Quarterly

NPL LIENS: Federal Superfund Liens

Federal Superfund Liens. Under the authority granted the USEPA by CERCLA of 1980, the USEPA has the authority to file liens against real property in order to recover remedial action expenditures or when the property owner received notification of potential liability. USEPA compiles a listing of filed notices of Superfund Liens.

Date of Government Version: 10/15/1991 Date Data Arrived at EDR: 02/02/1994 Date Made Active in Reports: 03/30/1994

Number of Days to Update: 56

Source: EPA

Telephone: 202-564-4267 Last EDR Contact: 08/15/2011

Next Scheduled EDR Contact: 11/28/2011 Data Release Frequency: No Update Planned

### Lists of Federal Delisted NPL sites

Delisted NPL: National Priority List Deletions

The National Oil and Hazardous Substances Pollution Contingency Plan (NCP) establishes the criteria that the EPA uses to delete sites from the NPL. In accordance with 40 CFR 300.425.(e), sites may be deleted from the NPL where no further response is appropriate.

Date of Government Version: 04/27/2022 Date Data Arrived at EDR: 05/05/2022 Date Made Active in Reports: 05/31/2022

Number of Days to Update: 26

Source: EPA Telephone: N/A

Last EDR Contact: 06/01/2022

Next Scheduled EDR Contact: 07/11/2022 Data Release Frequency: Quarterly

### Lists of Federal sites subject to CERCLA removals and CERCLA orders

FEDERAL FACILITY: Federal Facility Site Information listing

A listing of National Priority List (NPL) and Base Realignment and Closure (BRAC) sites found in the Comprehensive Environmental Response, Compensation and Liability Information System (CERCLIS) Database where EPA Federal Facilities Restoration and Reuse Office is involved in cleanup activities.

Date of Government Version: 05/25/2021 Date Data Arrived at EDR: 06/24/2021 Date Made Active in Reports: 09/20/2021

Number of Days to Update: 88

Source: Environmental Protection Agency Telephone: 703-603-8704

Last EDR Contact: 04/01/2022

Next Scheduled EDR Contact: 07/11/2022 Data Release Frequency: Varies

### SEMS: Superfund Enterprise Management System

SEMS (Superfund Enterprise Management System) tracks hazardous waste sites, potentially hazardous waste sites, and remedial activities performed in support of EPA's Superfund Program across the United States. The list was formerly know as CERCLIS, renamed to SEMS by the EPA in 2015. The list contains data on potentially hazardous waste sites that have been reported to the USEPA by states, municipalities, private companies and private persons, pursuant to Section 103 of the Comprehensive Environmental Response, Compensation, and Liability Act (CERCLA). This dataset also contains sites which are either proposed to or on the National Priorities List (NPL) and the sites which are in the screening and assessment phase for possible inclusion on the NPL.

Date of Government Version: 04/27/2022 Date Data Arrived at EDR: 05/05/2022 Date Made Active in Reports: 05/31/2022

Number of Days to Update: 26

Source: EPA

Telephone: 800-424-9346 Last EDR Contact: 06/01/2022

Next Scheduled EDR Contact: 07/25/2022 Data Release Frequency: Quarterly

#### Lists of Federal CERCLA sites with NFRAP

SEMS-ARCHIVE: Superfund Enterprise Management System Archive

SEMS-ARCHIVE (Superfund Enterprise Management System Archive) tracks sites that have no further interest under the Federal Superfund Program based on available information. The list was formerly known as the CERCLIS-NFRAP, renamed to SEMS ARCHIVE by the EPA in 2015. EPA may perform a minimal level of assessment work at a site while it is archived if site conditions change and/or new information becomes available. Archived sites have been removed and archived from the inventory of SEMS sites. Archived status indicates that, to the best of EPA's knowledge, assessment at a site has been completed and that EPA has determined no further steps will be taken to list the site on the National Priorities List (NPL), unless information indicates this decision was not appropriate or other considerations require a recommendation for listing at a later time. The decision does not necessarily mean that there is no hazard associated with a given site; it only means that based upon available information, the location is not judged to be potential NPL site.

Date of Government Version: 04/27/2022 Date Data Arrived at EDR: 05/05/2022 Date Made Active in Reports: 05/31/2022

Number of Days to Update: 26

Source: EPA

Telephone: 800-424-9346 Last EDR Contact: 06/01/2022

Next Scheduled EDR Contact: 07/25/2022 Data Release Frequency: Quarterly

#### Lists of Federal RCRA facilities undergoing Corrective Action

CORRACTS: Corrective Action Report

CORRACTS identifies hazardous waste handlers with RCRA corrective action activity.

Date of Government Version: 02/28/2022 Date Data Arrived at EDR: 03/02/2022 Date Made Active in Reports: 03/17/2022

Number of Days to Update: 15

Source: EPA

Telephone: 800-424-9346 Last EDR Contact: 04/06/2022

Next Scheduled EDR Contact: 07/04/2022 Data Release Frequency: Quarterly

#### Lists of Federal RCRA TSD facilities

RCRA-TSDF: RCRA - Treatment, Storage and Disposal

RCRAInfo is EPA's comprehensive information system, providing access to data supporting the Resource Conservation and Recovery Act (RCRA) of 1976 and the Hazardous and Solid Waste Amendments (HSWA) of 1984. The database includes selective information on sites which generate, transport, store, treat and/or dispose of hazardous waste as defined by the Resource Conservation and Recovery Act (RCRA). Transporters are individuals or entities that move hazardous waste from the generator offsite to a facility that can recycle, treat, store, or dispose of the waste. TSDFs treat, store, or dispose of the waste.

Date of Government Version: 02/28/2022 Date Data Arrived at EDR: 03/02/2022 Date Made Active in Reports: 03/17/2022

Number of Days to Update: 15

Source: Environmental Protection Agency

Telephone: (415) 495-8895 Last EDR Contact: 04/06/2022

Next Scheduled EDR Contact: 07/04/2022 Data Release Frequency: Quarterly

### Lists of Federal RCRA generators

RCRA-LQG: RCRA - Large Quantity Generators

RCRAInfo is EPA's comprehensive information system, providing access to data supporting the Resource Conservation and Recovery Act (RCRA) of 1976 and the Hazardous and Solid Waste Amendments (HSWA) of 1984. The database includes selective information on sites which generate, transport, store, treat and/or dispose of hazardous waste as defined by the Resource Conservation and Recovery Act (RCRA). Large quantity generators (LQGs) generate over 1,000 kilograms (kg) of hazardous waste, or over 1 kg of acutely hazardous waste per month.

Date of Government Version: 02/28/2022 Date Data Arrived at EDR: 03/02/2022 Date Made Active in Reports: 03/17/2022

Number of Days to Update: 15

Source: Environmental Protection Agency

Telephone: (415) 495-8895 Last EDR Contact: 04/06/2022

Next Scheduled EDR Contact: 07/04/2022 Data Release Frequency: Quarterly

#### RCRA-SQG: RCRA - Small Quantity Generators

RCRAInfo is EPA's comprehensive information system, providing access to data supporting the Resource Conservation and Recovery Act (RCRA) of 1976 and the Hazardous and Solid Waste Amendments (HSWA) of 1984. The database includes selective information on sites which generate, transport, store, treat and/or dispose of hazardous waste as defined by the Resource Conservation and Recovery Act (RCRA). Small quantity generators (SQGs) generate between 100 kg and 1,000 kg of hazardous waste per month.

Date of Government Version: 02/28/2022 Date Data Arrived at EDR: 03/02/2022 Date Made Active in Reports: 03/17/2022

Number of Days to Update: 15

Source: Environmental Protection Agency

Telephone: (415) 495-8895 Last EDR Contact: 04/06/2022

Next Scheduled EDR Contact: 07/04/2022 Data Release Frequency: Quarterly

RCRA-VSQG: RCRA - Very Small Quantity Generators (Formerly Conditionally Exempt Small Quantity Generators)
RCRAInfo is EPA's comprehensive information system, providing access to data supporting the Resource Conservation
and Recovery Act (RCRA) of 1976 and the Hazardous and Solid Waste Amendments (HSWA) of 1984. The database
includes selective information on sites which generate, transport, store, treat and/or dispose of hazardous waste
as defined by the Resource Conservation and Recovery Act (RCRA). Very small quantity generators (VSQGs) generate
less than 100 kg of hazardous waste, or less than 1 kg of acutely hazardous waste per month.

Date of Government Version: 02/28/2022 Date Data Arrived at EDR: 03/02/2022 Date Made Active in Reports: 03/17/2022

Number of Days to Update: 15

Source: Environmental Protection Agency

Telephone: (415) 495-8895 Last EDR Contact: 04/06/2022

Next Scheduled EDR Contact: 07/04/2022 Data Release Frequency: Quarterly

### Federal institutional controls / engineering controls registries

#### LUCIS: Land Use Control Information System

LUCIS contains records of land use control information pertaining to the former Navy Base Realignment and Closure properties.

Date of Government Version: 02/08/2022 Date Data Arrived at EDR: 02/11/2022 Date Made Active in Reports: 05/10/2022

Number of Days to Update: 88

Source: Department of the Navy Telephone: 843-820-7326 Last EDR Contact: 05/05/2022

Next Scheduled EDR Contact: 08/22/2022 Data Release Frequency: Varies

#### US ENG CONTROLS: Engineering Controls Sites List

A listing of sites with engineering controls in place. Engineering controls include various forms of caps, building foundations, liners, and treatment methods to create pathway elimination for regulated substances to enter environmental media or effect human health.

Date of Government Version: 02/21/2022 Date Data Arrived at EDR: 02/23/2022 Date Made Active in Reports: 05/24/2022

Number of Days to Update: 90

Source: Environmental Protection Agency

Telephone: 703-603-0695 Last EDR Contact: 05/24/2022

Next Scheduled EDR Contact: 09/05/2022 Data Release Frequency: Varies

### US INST CONTROLS: Institutional Controls Sites List

A listing of sites with institutional controls in place. Institutional controls include administrative measures, such as groundwater use restrictions, construction restrictions, property use restrictions, and post remediation care requirements intended to prevent exposure to contaminants remaining on site. Deed restrictions are generally required as part of the institutional controls.

Date of Government Version: 02/21/2022 Date Data Arrived at EDR: 02/23/2022 Date Made Active in Reports: 05/24/2022

Number of Days to Update: 90

Source: Environmental Protection Agency

Telephone: 703-603-0695 Last EDR Contact: 05/04/2022

Next Scheduled EDR Contact: 09/05/2022

Data Release Frequency: Varies

#### Federal ERNS list

ERNS: Emergency Response Notification System

Emergency Response Notification System. ERNS records and stores information on reported releases of oil and hazardous substances.

Date of Government Version: 12/31/2021 Date Data Arrived at EDR: 03/01/2022 Date Made Active in Reports: 03/10/2022

Number of Days to Update: 9

Source: National Response Center, United States Coast Guard

Telephone: 202-267-2180 Last EDR Contact: 03/22/2022

Next Scheduled EDR Contact: 07/04/2022 Data Release Frequency: Quarterly

### Lists of state- and tribal (Superfund) equivalent sites

RESPONSE: State Response Sites

Identifies confirmed release sites where DTSC is involved in remediation, either in a lead or oversight capacity.

These confirmed release sites are generally high-priority and high potential risk.

Date of Government Version: 01/24/2022 Date Data Arrived at EDR: 01/25/2022 Date Made Active in Reports: 04/13/2022

Number of Days to Update: 78

Source: Department of Toxic Substances Control

Telephone: 916-323-3400 Last EDR Contact: 04/26/2022

Next Scheduled EDR Contact: 08/08/2022 Data Release Frequency: Quarterly

### Lists of state- and tribal hazardous waste facilities

ENVIROSTOR: EnviroStor Database

The Department of Toxic Substances Control's (DTSC's) Site Mitigation and Brownfields Reuse Program's (SMBRP's) EnviroStor database identifes sites that have known contamination or sites for which there may be reasons to investigate further. The database includes the following site types: Federal Superfund sites (National Priorities List (NPL)); State Response, including Military Facilities and State Superfund; Voluntary Cleanup; and School sites. EnviroStor provides similar information to the information that was available in CalSites, and provides additional site information, including, but not limited to, identification of formerly-contaminated properties that have been released for reuse, properties where environmental deed restrictions have been recorded to prevent inappropriate land uses, and risk characterization information that is used to assess potential impacts to public health and the environment at contaminated sites.

Date of Government Version: 01/24/2022 Date Data Arrived at EDR: 01/25/2022 Date Made Active in Reports: 04/13/2022

Number of Days to Update: 78

Source: Department of Toxic Substances Control

Telephone: 916-323-3400 Last EDR Contact: 04/26/2022

Next Scheduled EDR Contact: 08/08/2022 Data Release Frequency: Quarterly

### Lists of state and tribal landfills and solid waste disposal facilities

SWF/LF (SWIS): Solid Waste Information System

Active, Closed and Inactive Landfills. SWF/LF records typically contain an inventory of solid waste disposal facilities or landfills. These may be active or inactive facilities or open dumps that failed to meet RCRA Section 4004 criteria for solid waste landfills or disposal sites.

Date of Government Version: 02/07/2022 Date Data Arrived at EDR: 02/08/2022 Date Made Active in Reports: 05/05/2022

Number of Days to Update: 86

Source: Department of Resources Recycling and Recovery

Telephone: 916-341-6320 Last EDR Contact: 05/09/2022

Next Scheduled EDR Contact: 08/22/2022 Data Release Frequency: Quarterly

### Lists of state and tribal leaking storage tanks

LUST REG 6L: Leaking Underground Storage Tank Case Listing

For more current information, please refer to the State Water Resources Control Board's LUST database.

Date of Government Version: 09/09/2003 Date Data Arrived at EDR: 09/10/2003 Date Made Active in Reports: 10/07/2003

Number of Days to Update: 27

Source: California Regional Water Quality Control Board Lahontan Region (6)

Telephone: 530-542-5572 Last EDR Contact: 09/12/2011

Next Scheduled EDR Contact: 12/26/2011 Data Release Frequency: No Update Planned

LUST REG 9: Leaking Underground Storage Tank Report

Orange, Riverside, San Diego counties. For more current information, please refer to the State Water Resources

Control Board's LUST database.

Date of Government Version: 03/01/2001 Date Data Arrived at EDR: 04/23/2001 Date Made Active in Reports: 05/21/2001

Number of Days to Update: 28

Source: California Regional Water Quality Control Board San Diego Region (9)

Telephone: 858-637-5595 Last EDR Contact: 09/26/2011

Next Scheduled EDR Contact: 01/09/2012 Data Release Frequency: No Update Planned

LUST REG 8: Leaking Underground Storage Tanks

California Regional Water Quality Control Board Santa Ana Region (8). For more current information, please refer

to the State Water Resources Control Board's LUST database.

Date of Government Version: 02/14/2005 Date Data Arrived at EDR: 02/15/2005 Date Made Active in Reports: 03/28/2005

Number of Days to Update: 41

Source: California Regional Water Quality Control Board Santa Ana Region (8)

Telephone: 909-782-4496 Last EDR Contact: 08/15/2011

Next Scheduled EDR Contact: 11/28/2011 Data Release Frequency: No Update Planned

LUST REG 7: Leaking Underground Storage Tank Case Listing

Leaking Underground Storage Tank locations. Imperial, Riverside, San Diego, Santa Barbara counties.

Date of Government Version: 02/26/2004 Date Data Arrived at EDR: 02/26/2004 Date Made Active in Reports: 03/24/2004

Number of Days to Update: 27

Source: California Regional Water Quality Control Board Colorado River Basin Region (7)

Telephone: 760-776-8943 Last EDR Contact: 08/01/2011

Next Scheduled EDR Contact: 11/14/2011 Data Release Frequency: No Update Planned

LUST REG 5: Leaking Underground Storage Tank Database

Leaking Underground Storage Tank locations. Alameda, Alpine, Amador, Butte, Colusa, Contra Costa, Calveras, El Dorado, Fresno, Glenn, Kern, Kings, Lake, Lassen, Madera, Mariposa, Merced, Modoc, Napa, Nevada, Placer, Plumas,

Sacramento, San Joaquin, Shasta, Solano, Stanislaus, Sutter, Tehama, Tulare, Tuolumne, Yolo, Yuba counties.

Date of Government Version: 07/01/2008 Date Data Arrived at EDR: 07/22/2008 Date Made Active in Reports: 07/31/2008

Number of Days to Update: 9

Source: California Regional Water Quality Control Board Central Valley Region (5)

Telephone: 916-464-4834 Last EDR Contact: 07/01/2011

Next Scheduled EDR Contact: 10/17/2011 Data Release Frequency: No Update Planned

LUST REG 4: Underground Storage Tank Leak List

Los Angeles, Ventura counties. For more current information, please refer to the State Water Resources Control Board's LUST database.

Date of Government Version: 09/07/2004 Date Data Arrived at EDR: 09/07/2004 Date Made Active in Reports: 10/12/2004

Number of Days to Update: 35

Source: California Regional Water Quality Control Board Los Angeles Region (4)

Telephone: 213-576-6710 Last EDR Contact: 09/06/2011

Next Scheduled EDR Contact: 12/19/2011 Data Release Frequency: No Update Planned

LUST REG 3: Leaking Underground Storage Tank Database

Leaking Underground Storage Tank locations. Monterey, San Benito, San Luis Obispo, Santa Barbara, Santa Cruz counties.

Date of Government Version: 05/19/2003 Date Data Arrived at EDR: 05/19/2003 Date Made Active in Reports: 06/02/2003

Number of Days to Update: 14

Source: California Regional Water Quality Control Board Central Coast Region (3)

Telephone: 805-542-4786 Last EDR Contact: 07/18/2011

Next Scheduled EDR Contact: 10/31/2011 Data Release Frequency: No Update Planned

LUST REG 2: Fuel Leak List

Leaking Underground Storage Tank locations. Alameda, Contra Costa, Marin, Napa, San Francisco, San Mateo, Santa

Clara, Solano, Sonoma counties.

Date of Government Version: 09/30/2004 Date Data Arrived at EDR: 10/20/2004 Date Made Active in Reports: 11/19/2004

Number of Days to Update: 30

Source: California Regional Water Quality Control Board San Francisco Bay Region (2)

Telephone: 510-622-2433 Last EDR Contact: 09/19/2011

Next Scheduled EDR Contact: 01/02/2012 Data Release Frequency: No Update Planned

LUST REG 1: Active Toxic Site Investigation

Del Norte, Humboldt, Lake, Mendocino, Modoc, Siskiyou, Sonoma, Trinity counties. For more current information,

please refer to the State Water Resources Control Board's LUST database.

Date of Government Version: 02/01/2001 Date Data Arrived at EDR: 02/28/2001 Date Made Active in Reports: 03/29/2001

Number of Days to Update: 29

Source: California Regional Water Quality Control Board North Coast (1)

Telephone: 707-570-3769 Last EDR Contact: 08/01/2011

Next Scheduled EDR Contact: 11/14/2011 Data Release Frequency: No Update Planned

LUST REG 6V: Leaking Underground Storage Tank Case Listing

Leaking Underground Storage Tank locations. Inyo, Kern, Los Angeles, Mono, San Bernardino counties.

Date of Government Version: 06/07/2005 Date Data Arrived at EDR: 06/07/2005 Date Made Active in Reports: 06/29/2005

Number of Days to Update: 22

Source: California Regional Water Quality Control Board Victorville Branch Office (6)

Telephone: 760-241-7365 Last EDR Contact: 09/12/2011

Next Scheduled EDR Contact: 12/26/2011 Data Release Frequency: No Update Planned

LUST: Leaking Underground Fuel Tank Report (GEOTRACKER)

Leaking Underground Storage Tank (LUST) Sites included in GeoTracker. GeoTracker is the Water Boards data management system for sites that impact, or have the potential to impact, water quality in California, with emphasis on groundwater.

Date of Government Version: 05/23/2022 Date Data Arrived at EDR: 05/23/2022 Date Made Active in Reports: 05/24/2022

Number of Days to Update: 1

Source: State Water Resources Control Board

Telephone: see region list Last EDR Contact: 05/23/2022

Next Scheduled EDR Contact: 09/19/2022 Data Release Frequency: Quarterly

INDIAN LUST R7: Leaking Underground Storage Tanks on Indian Land

LUSTs on Indian land in Iowa, Kansas, and Nebraska

Date of Government Version: 10/12/2021 Date Data Arrived at EDR: 11/15/2021 Date Made Active in Reports: 02/08/2022

Number of Days to Update: 85

Source: EPA Region 7 Telephone: 913-551-7003 Last EDR Contact: 04/21/2022

Next Scheduled EDR Contact: 08/01/2022 Data Release Frequency: Varies

INDIAN LUST R6: Leaking Underground Storage Tanks on Indian Land

LUSTs on Indian land in New Mexico and Oklahoma.

Date of Government Version: 10/12/2021 Date Data Arrived at EDR: 11/15/2021 Date Made Active in Reports: 02/08/2022

Number of Days to Update: 85

Source: EPA Region 6 Telephone: 214-665-6597 Last EDR Contact: 04/21/2022

Next Scheduled EDR Contact: 08/01/2022 Data Release Frequency: Varies

INDIAN LUST R1: Leaking Underground Storage Tanks on Indian Land
A listing of leaking underground storage tank locations on Indian Land.

Date of Government Version: 04/28/2021 Date Data Arrived at EDR: 06/11/2021 Date Made Active in Reports: 09/07/2021

Number of Days to Update: 88

Source: EPA Region 1 Telephone: 617-918-1313 Last EDR Contact: 04/21/2022

Next Scheduled EDR Contact: 08/01/2022 Data Release Frequency: Varies

INDIAN LUST R8: Leaking Underground Storage Tanks on Indian Land

LUSTs on Indian land in Colorado, Montana, North Dakota, South Dakota, Utah and Wyoming.

Date of Government Version: 10/12/2021 Date Data Arrived at EDR: 11/15/2021 Date Made Active in Reports: 02/08/2022

Number of Days to Update: 85

Source: EPA Region 8 Telephone: 303-312-6271 Last EDR Contact: 04/21/2022

Next Scheduled EDR Contact: 08/01/2022 Data Release Frequency: Varies

INDIAN LUST R9: Leaking Underground Storage Tanks on Indian Land LUSTs on Indian land in Arizona, California, New Mexico and Nevada

Date of Government Version: 10/12/2021 Date Data Arrived at EDR: 11/15/2021 Date Made Active in Reports: 02/08/2022

Number of Days to Update: 85

Source: Environmental Protection Agency

Telephone: 415-972-3372 Last EDR Contact: 04/21/2022

Next Scheduled EDR Contact: 08/01/2022 Data Release Frequency: Varies

INDIAN LUST R10: Leaking Underground Storage Tanks on Indian Land LUSTs on Indian land in Alaska, Idaho, Oregon and Washington.

Date of Government Version: 10/12/2021 Date Data Arrived at EDR: 11/15/2021 Date Made Active in Reports: 02/08/2022

Number of Days to Update: 85

Source: EPA Region 10 Telephone: 206-553-2857 Last EDR Contact: 04/21/2022

Next Scheduled EDR Contact: 08/01/2022 Data Release Frequency: Varies

INDIAN LUST R4: Leaking Underground Storage Tanks on Indian Land LUSTs on Indian land in Florida, Mississippi and North Carolina.

Date of Government Version: 05/28/2021 Date Data Arrived at EDR: 06/22/2021 Date Made Active in Reports: 09/20/2021

Number of Days to Update: 90

Source: EPA Region 4 Telephone: 404-562-8677 Last EDR Contact: 04/21/2022

Next Scheduled EDR Contact: 08/01/2022 Data Release Frequency: Varies

INDIAN LUST R5: Leaking Underground Storage Tanks on Indian Land

Leaking underground storage tanks located on Indian Land in Michigan, Minnesota and Wisconsin.

Date of Government Version: 10/12/2021 Date Data Arrived at EDR: 11/15/2021 Date Made Active in Reports: 02/08/2022

Number of Days to Update: 85

Source: EPA, Region 5 Telephone: 312-886-7439 Last EDR Contact: 04/21/2022

Next Scheduled EDR Contact: 08/01/2022

Data Release Frequency: Varies

CPS-SLIC: Statewide SLIC Cases (GEOTRACKER)

Cleanup Program Sites (CPS; also known as Site Cleanups [SC] and formerly known as Spills, Leaks, Investigations, and Cleanups [SLIC] sites) included in GeoTracker. GeoTracker is the Water Boards data management system for sites that impact, or have the potential to impact, water quality in California, with emphasis on groundwater.

Date of Government Version: 05/23/2022 Date Data Arrived at EDR: 05/23/2022 Date Made Active in Reports: 05/24/2022

Number of Days to Update: 1

Source: State Water Resources Control Board

Telephone: 866-480-1028 Last EDR Contact: 05/23/2022

Next Scheduled EDR Contact: 09/19/2022 Data Release Frequency: Varies

SLIC REG 1: Active Toxic Site Investigations

The SLIC (Spills, Leaks, Investigations and Cleanup) program is designed to protect and restore water quality

from spills, leaks, and similar discharges.

Date of Government Version: 04/03/2003 Date Data Arrived at EDR: 04/07/2003 Date Made Active in Reports: 04/25/2003

Number of Days to Update: 18

Source: California Regional Water Quality Control Board, North Coast Region (1)

Telephone: 707-576-2220 Last EDR Contact: 08/01/2011

Next Scheduled EDR Contact: 11/14/2011 Data Release Frequency: No Update Planned

SLIC REG 2: Spills, Leaks, Investigation & Cleanup Cost Recovery Listing

The SLIC (Spills, Leaks, Investigations and Cleanup) program is designed to protect and restore water quality

from spills, leaks, and similar discharges.

Date of Government Version: 09/30/2004 Date Data Arrived at EDR: 10/20/2004 Date Made Active in Reports: 11/19/2004

Number of Days to Update: 30

Source: Regional Water Quality Control Board San Francisco Bay Region (2)

Telephone: 510-286-0457 Last EDR Contact: 09/19/2011

Next Scheduled EDR Contact: 01/02/2012 Data Release Frequency: No Update Planned

SLIC REG 3: Spills, Leaks, Investigation & Cleanup Cost Recovery Listing

The SLIC (Spills, Leaks, Investigations and Cleanup) program is designed to protect and restore water quality

from spills, leaks, and similar discharges.

Date of Government Version: 05/18/2006 Date Data Arrived at EDR: 05/18/2006 Date Made Active in Reports: 06/15/2006

Number of Days to Update: 28

Source: California Regional Water Quality Control Board Central Coast Region (3)

Telephone: 805-549-3147 Last EDR Contact: 07/18/2011

Next Scheduled EDR Contact: 10/31/2011 Data Release Frequency: No Update Planned

SLIC REG 4: Spills, Leaks, Investigation & Cleanup Cost Recovery Listing

The SLIC (Spills, Leaks, Investigations and Cleanup) program is designed to protect and restore water quality

from spills, leaks, and similar discharges.

Date of Government Version: 11/17/2004 Date Data Arrived at EDR: 11/18/2004 Date Made Active in Reports: 01/04/2005

Number of Days to Update: 47

Source: Region Water Quality Control Board Los Angeles Region (4)

Telephone: 213-576-6600 Last EDR Contact: 07/01/2011

Next Scheduled EDR Contact: 10/17/2011
Data Release Frequency: No Update Planned

SLIC REG 5: Spills, Leaks, Investigation & Cleanup Cost Recovery Listing

The SLIC (Spills, Leaks, Investigations and Cleanup) program is designed to protect and restore water quality

from spills, leaks, and similar discharges.

Date of Government Version: 04/01/2005 Date Data Arrived at EDR: 04/05/2005 Date Made Active in Reports: 04/21/2005

Number of Days to Update: 16

Source: Regional Water Quality Control Board Central Valley Region (5)

Telephone: 916-464-3291 Last EDR Contact: 09/12/2011

Next Scheduled EDR Contact: 12/26/2011 Data Release Frequency: No Update Planned

SLIC REG 6V: Spills, Leaks, Investigation & Cleanup Cost Recovery Listing

The SLIC (Spills, Leaks, Investigations and Cleanup) program is designed to protect and restore water quality

from spills, leaks, and similar discharges.

Date of Government Version: 05/24/2005 Date Data Arrived at EDR: 05/25/2005 Date Made Active in Reports: 06/16/2005

Number of Days to Update: 22

Source: Regional Water Quality Control Board, Victorville Branch

Telephone: 619-241-6583 Last EDR Contact: 08/15/2011

Next Scheduled EDR Contact: 11/28/2011 Data Release Frequency: No Update Planned

SLIC REG 6L: SLIC Sites

The SLIC (Spills, Leaks, Investigations and Cleanup) program is designed to protect and restore water quality

from spills, leaks, and similar discharges.

Date of Government Version: 09/07/2004 Date Data Arrived at EDR: 09/07/2004 Date Made Active in Reports: 10/12/2004

Number of Days to Update: 35

Source: California Regional Water Quality Control Board, Lahontan Region

Telephone: 530-542-5574 Last EDR Contact: 08/15/2011

Next Scheduled EDR Contact: 11/28/2011 Data Release Frequency: No Update Planned

SLIC REG 7: SLIC List

The SLIC (Spills, Leaks, Investigations and Cleanup) program is designed to protect and restore water quality

from spills, leaks, and similar discharges.

Date of Government Version: 11/24/2004 Date Data Arrived at EDR: 11/29/2004 Date Made Active in Reports: 01/04/2005

Number of Days to Update: 36

Source: California Regional Quality Control Board, Colorado River Basin Region

Telephone: 760-346-7491 Last EDR Contact: 08/01/2011

Next Scheduled EDR Contact: 11/14/2011 Data Release Frequency: No Update Planned

SLIC REG 8: Spills, Leaks, Investigation & Cleanup Cost Recovery Listing

The SLIC (Spills, Leaks, Investigations and Cleanup) program is designed to protect and restore water quality

from spills, leaks, and similar discharges.

Date of Government Version: 04/03/2008 Date Data Arrived at EDR: 04/03/2008 Date Made Active in Reports: 04/14/2008

Number of Days to Update: 11

Source: California Region Water Quality Control Board Santa Ana Region (8)

Telephone: 951-782-3298 Last EDR Contact: 09/12/2011

Next Scheduled EDR Contact: 12/26/2011
Data Release Frequency: No Update Planned

SLIC REG 9: Spills, Leaks, Investigation & Cleanup Cost Recovery Listing

The SLIC (Spills, Leaks, Investigations and Cleanup) program is designed to protect and restore water quality

from spills, leaks, and similar discharges.

Date of Government Version: 09/10/2007 Date Data Arrived at EDR: 09/11/2007 Date Made Active in Reports: 09/28/2007

Number of Days to Update: 17

Source: California Regional Water Quality Control Board San Diego Region (9)

Telephone: 858-467-2980 Last EDR Contact: 08/08/2011

Next Scheduled EDR Contact: 11/21/2011 Data Release Frequency: No Update Planned

### Lists of state and tribal registered storage tanks

FEMA UST: Underground Storage Tank Listing

A listing of all FEMA owned underground storage tanks.

Date of Government Version: 10/14/2021 Date Data Arrived at EDR: 11/05/2021 Date Made Active in Reports: 02/01/2022

Number of Days to Update: 88

Source: FEMA

Telephone: 202-646-5797 Last EDR Contact: 04/04/2022

Next Scheduled EDR Contact: 07/18/2022 Data Release Frequency: Varies

UST: Active UST Facilities

Active UST facilities gathered from the local regulatory agencies

Date of Government Version: 03/07/2022 Date Data Arrived at EDR: 03/08/2022 Date Made Active in Reports: 06/02/2022

Number of Days to Update: 86

Source: SWRCB Telephone: 916-341-5851 Last EDR Contact: 06/07/2022

Next Scheduled EDR Contact: 09/19/2022 Data Release Frequency: Semi-Annually

UST CLOSURE: Proposed Closure of Underground Storage Tank (UST) Cases

UST cases that are being considered for closure by either the State Water Resources Control Board or the Executive Director have been posted for a 60-day public comment period. UST Case Closures being proposed for consideration by the State Water Resources Control Board. These are primarily UST cases that meet closure criteria under the decisional framework in State Water Board Resolution No. 92-49 and other Board orders. UST Case Closures proposed for consideration by the Executive Director pursuant to State Water Board Resolution No. 2012-0061. These are cases that meet the criteria of the Low-Threat UST Case Closure Policy. UST Case Closure Review Denials and Approved Orders.

Date of Government Version: 03/07/2022 Date Data Arrived at EDR: 03/08/2022 Date Made Active in Reports: 06/03/2022

Number of Days to Update: 87

Source: State Water Resources Control Board

Telephone: 916-327-7844 Last EDR Contact: 06/09/2022

Next Scheduled EDR Contact: 09/19/2022 Data Release Frequency: Varies

MILITARY UST SITES: Military UST Sites (GEOTRACKER)

Military ust sites

Date of Government Version: 05/23/2022 Date Data Arrived at EDR: 05/23/2022 Date Made Active in Reports: 06/02/2022

Number of Days to Update: 10

Source: State Water Resources Control Board

Telephone: 866-480-1028 Last EDR Contact: 05/23/2022

Next Scheduled EDR Contact: 09/19/2022 Data Release Frequency: Varies

AST: Aboveground Petroleum Storage Tank Facilities

A listing of aboveground storage tank petroleum storage tank locations.

Date of Government Version: 07/06/2016 Date Data Arrived at EDR: 07/12/2016 Date Made Active in Reports: 09/19/2016

Number of Days to Update: 69

Source: California Environmental Protection Agency

Telephone: 916-327-5092 Last EDR Contact: 06/09/2022

Next Scheduled EDR Contact: 09/26/2022

Data Release Frequency: Varies

INDIAN UST R1: Underground Storage Tanks on Indian Land

The Indian Underground Storage Tank (UST) database provides information about underground storage tanks on Indian land in EPA Region 1 (Connecticut, Maine, Massachusetts, New Hampshire, Rhode Island, Vermont and ten Tribal Nations).

Date of Government Version: 10/14/2021 Date Data Arrived at EDR: 11/15/2021 Date Made Active in Reports: 02/08/2022

Number of Days to Update: 85

Source: EPA, Region 1 Telephone: 617-918-1313 Last EDR Contact: 04/21/2022

Next Scheduled EDR Contact: 08/01/2022 Data Release Frequency: Varies

INDIAN UST R5: Underground Storage Tanks on Indian Land

The Indian Underground Storage Tank (UST) database provides information about underground storage tanks on Indian land in EPA Region 5 (Michigan, Minnesota and Wisconsin and Tribal Nations).

Date of Government Version: 04/06/2021 Date Data Arrived at EDR: 06/11/2021 Date Made Active in Reports: 09/07/2021

Number of Days to Update: 88

Source: EPA Region 5 Telephone: 312-886-6136 Last EDR Contact: 04/21/2022

Next Scheduled EDR Contact: 08/01/2022 Data Release Frequency: Varies

INDIAN UST R6: Underground Storage Tanks on Indian Land

The Indian Underground Storage Tank (UST) database provides information about underground storage tanks on Indian land in EPA Region 6 (Louisiana, Arkansas, Oklahoma, New Mexico, Texas and 65 Tribes).

Date of Government Version: 10/12/2021 Date Data Arrived at EDR: 11/15/2021 Date Made Active in Reports: 02/08/2022

Number of Days to Update: 85

Source: EPA Region 6 Telephone: 214-665-7591 Last EDR Contact: 04/21/2022

Next Scheduled EDR Contact: 08/01/2022 Data Release Frequency: Varies

INDIAN UST R4: Underground Storage Tanks on Indian Land

The Indian Underground Storage Tank (UST) database provides information about underground storage tanks on Indian land in EPA Region 4 (Alabama, Florida, Georgia, Kentucky, Mississippi, North Carolina, South Carolina, Tennessee and Tribal Nations)

Date of Government Version: 05/28/2021 Date Data Arrived at EDR: 06/22/2021 Date Made Active in Reports: 09/20/2021

Number of Days to Update: 90

Source: EPA Region 4 Telephone: 404-562-9424 Last EDR Contact: 04/21/2022

Next Scheduled EDR Contact: 08/01/2022 Data Release Frequency: Varies

INDIAN UST R7: Underground Storage Tanks on Indian Land

The Indian Underground Storage Tank (UST) database provides information about underground storage tanks on Indian land in EPA Region 7 (Iowa, Kansas, Missouri, Nebraska, and 9 Tribal Nations).

Date of Government Version: 10/12/2021 Date Data Arrived at EDR: 11/15/2021 Date Made Active in Reports: 02/08/2022

Number of Days to Update: 85

Source: EPA Region 7 Telephone: 913-551-7003 Last EDR Contact: 04/21/2022

Next Scheduled EDR Contact: 08/01/2022 Data Release Frequency: Varies

INDIAN UST R8: Underground Storage Tanks on Indian Land

The Indian Underground Storage Tank (UST) database provides information about underground storage tanks on Indian land in EPA Region 8 (Colorado, Montana, North Dakota, South Dakota, Utah, Wyoming and 27 Tribal Nations).

Date of Government Version: 10/12/2021 Date Data Arrived at EDR: 11/15/2021 Date Made Active in Reports: 02/08/2022

Number of Days to Update: 85

Source: EPA Region 8 Telephone: 303-312-6137 Last EDR Contact: 04/21/2022

Next Scheduled EDR Contact: 08/01/2022

Data Release Frequency: Varies

INDIAN UST R9: Underground Storage Tanks on Indian Land

The Indian Underground Storage Tank (UST) database provides information about underground storage tanks on Indian land in EPA Region 9 (Arizona, California, Hawaii, Nevada, the Pacific Islands, and Tribal Nations).

Date of Government Version: 10/12/2021 Date Data Arrived at EDR: 11/15/2021 Date Made Active in Reports: 02/08/2022

Number of Days to Update: 85

Source: EPA Region 9 Telephone: 415-972-3368 Last EDR Contact: 04/21/2022

Next Scheduled EDR Contact: 08/01/2022 Data Release Frequency: Varies

INDIAN UST R10: Underground Storage Tanks on Indian Land

The Indian Underground Storage Tank (UST) database provides information about underground storage tanks on Indian land in EPA Region 10 (Alaska, Idaho, Oregon, Washington, and Tribal Nations).

Date of Government Version: 10/12/2021 Date Data Arrived at EDR: 11/15/2021 Date Made Active in Reports: 02/08/2022

Number of Days to Update: 85

Source: EPA Region 10 Telephone: 206-553-2857 Last EDR Contact: 04/21/2022

Next Scheduled EDR Contact: 08/01/2022 Data Release Frequency: Varies

#### Lists of state and tribal voluntary cleanup sites

INDIAN VCP R1: Voluntary Cleanup Priority Listing

A listing of voluntary cleanup priority sites located on Indian Land located in Region 1.

Date of Government Version: 07/27/2015 Date Data Arrived at EDR: 09/29/2015 Date Made Active in Reports: 02/18/2016

Number of Days to Update: 142

Source: EPA, Region 1 Telephone: 617-918-1102 Last EDR Contact: 03/16/2022

Next Scheduled EDR Contact: 07/04/2022 Data Release Frequency: Varies

INDIAN VCP R7: Voluntary Cleanup Priority Lisitng

A listing of voluntary cleanup priority sites located on Indian Land located in Region 7.

Date of Government Version: 03/20/2008 Date Data Arrived at EDR: 04/22/2008 Date Made Active in Reports: 05/19/2008

Number of Days to Update: 27

Source: EPA, Region 7 Telephone: 913-551-7365 Last EDR Contact: 07/08/2021

Next Scheduled EDR Contact: 07/20/2009

Data Release Frequency: Varies

VCP: Voluntary Cleanup Program Properties

Contains low threat level properties with either confirmed or unconfirmed releases and the project proponents have request that DTSC oversee investigation and/or cleanup activities and have agreed to provide coverage for DTSC's costs.

Date of Government Version: 01/24/2022 Date Data Arrived at EDR: 01/25/2022 Date Made Active in Reports: 04/13/2022

Number of Days to Update: 78

Source: Department of Toxic Substances Control

Telephone: 916-323-3400 Last EDR Contact: 04/26/2022

Next Scheduled EDR Contact: 08/08/2022 Data Release Frequency: Quarterly

### Lists of state and tribal brownfield sites

BROWNFIELDS: Considered Brownfieds Sites Listing

A listing of sites the SWRCB considers to be Brownfields since these are sites have come to them through the MOA Process.

Date of Government Version: 12/15/2021 Date Data Arrived at EDR: 12/16/2021 Date Made Active in Reports: 03/03/2022

Number of Days to Update: 77

Source: State Water Resources Control Board

Telephone: 916-323-7905 Last EDR Contact: 03/21/2022

Next Scheduled EDR Contact: 07/04/2022 Data Release Frequency: Quarterly

### ADDITIONAL ENVIRONMENTAL RECORDS

### Local Brownfield lists

US BROWNFIELDS: A Listing of Brownfields Sites

Brownfields are real property, the expansion, redevelopment, or reuse of which may be complicated by the presence or potential presence of a hazardous substance, pollutant, or contaminant. Cleaning up and reinvesting in these properties takes development pressures off of undeveloped, open land, and both improves and protects the environment. Assessment, Cleanup and Redevelopment Exchange System (ACRES) stores information reported by EPA Brownfields grant recipients on brownfields properties assessed or cleaned up with grant funding as well as information on Targeted Brownfields Assessments performed by EPA Regions. A listing of ACRES Brownfield sites is obtained from Cleanups in My Community. Cleanups in My Community provides information on Brownfields properties for which information is reported back to EPA, as well as areas served by Brownfields grant programs.

Date of Government Version: 02/23/2022 Date Data Arrived at EDR: 03/10/2022 Date Made Active in Reports: 03/10/2022

Number of Days to Update: 0

Source: Environmental Protection Agency

Telephone: 202-566-2777 Last EDR Contact: 03/15/2022

Next Scheduled EDR Contact: 06/27/2022 Data Release Frequency: Semi-Annually

### Local Lists of Landfill / Solid Waste Disposal Sites

WMUDS/SWAT: Waste Management Unit Database

Waste Management Unit Database System. WMUDS is used by the State Water Resources Control Board staff and the Regional Water Quality Control Boards for program tracking and inventory of waste management units. WMUDS is composed of the following databases: Facility Information, Scheduled Inspections Information, Waste Management Unit Information, SWAT Program Information, SWAT Report Summary Information, SWAT Report Summary Data, Chapter 15 (formerly Subchapter 15) Information, Chapter 15 Monitoring Parameters, TPCA Program Information, RCRA Program Information, Closure Information, and Interested Parties Information.

Date of Government Version: 04/01/2000 Date Data Arrived at EDR: 04/10/2000 Date Made Active in Reports: 05/10/2000

Number of Days to Update: 30

Source: State Water Resources Control Board

Telephone: 916-227-4448 Last EDR Contact: 04/21/2022

Next Scheduled EDR Contact: 08/08/2022 Data Release Frequency: No Update Planned

SWRCY: Recycler Database

A listing of recycling facilities in California.

Date of Government Version: 03/07/2022 Date Data Arrived at EDR: 03/08/2022 Date Made Active in Reports: 06/02/2022

Number of Days to Update: 86

Source: Department of Conservation

Telephone: 916-323-3836 Last EDR Contact: 06/07/2022

Next Scheduled EDR Contact: 09/19/2022 Data Release Frequency: Quarterly

HAULERS: Registered Waste Tire Haulers Listing A listing of registered waste tire haulers.

Date of Government Version: 02/15/2022 Date Data Arrived at EDR: 02/24/2022 Date Made Active in Reports: 05/25/2022

Number of Days to Update: 90

Source: Integrated Waste Management Board

Telephone: 916-341-6422 Last EDR Contact: 05/19/2022

Next Scheduled EDR Contact: 08/22/2022 Data Release Frequency: Varies

INDIAN ODI: Report on the Status of Open Dumps on Indian Lands

Location of open dumps on Indian land.

Date of Government Version: 12/31/1998 Date Data Arrived at EDR: 12/03/2007 Date Made Active in Reports: 01/24/2008

Number of Days to Update: 52

Source: Environmental Protection Agency

Telephone: 703-308-8245 Last EDR Contact: 04/21/2022

Next Scheduled EDR Contact: 08/08/2022 Data Release Frequency: Varies

DEBRIS REGION 9: Torres Martinez Reservation Illegal Dump Site Locations

A listing of illegal dump sites location on the Torres Martinez Indian Reservation located in eastern Riverside County and northern Imperial County, California.

Date of Government Version: 01/12/2009 Date Data Arrived at EDR: 05/07/2009 Date Made Active in Reports: 09/21/2009

Number of Days to Update: 137

Source: EPA, Region 9 Telephone: 415-947-4219 Last EDR Contact: 04/14/2022

Next Scheduled EDR Contact: 08/01/2022 Data Release Frequency: No Update Planned

ODI: Open Dump Inventory

An open dump is defined as a disposal facility that does not comply with one or more of the Part 257 or Part 258 Subtitle D Criteria.

Date of Government Version: 06/30/1985 Date Data Arrived at EDR: 08/09/2004 Date Made Active in Reports: 09/17/2004

Number of Days to Update: 39

Source: Environmental Protection Agency

Telephone: 800-424-9346 Last EDR Contact: 06/09/2004 Next Scheduled EDR Contact: N/A

Data Release Frequency: No Update Planned

IHS OPEN DUMPS: Open Dumps on Indian Land

A listing of all open dumps located on Indian Land in the United States

Date of Government Version: 04/01/2014 Date Data Arrived at EDR: 08/06/2014 Date Made Active in Reports: 01/29/2015

Telephone: 301-443-1452 Last EDR Contact: 04/28/2022

Number of Days to Update: 176

Next Scheduled EDR Contact: 08/08/2022 Data Release Frequency: Varies

Source: Department of Health & Human Serivces, Indian Health Service

#### Local Lists of Hazardous waste / Contaminated Sites

US HIST CDL: National Clandestine Laboratory Register

A listing of clandestine drug lab locations that have been removed from the DEAs National Clandestine Laboratory Register.

Date of Government Version: 02/22/2022 Date Data Arrived at EDR: 02/23/2022 Date Made Active in Reports: 05/10/2022

Telephone: 202-307-1000 Last EDR Contact: 05/24/2022

Number of Days to Update: 76

Next Scheduled EDR Contact: 09/05/2022 Data Release Frequency: No Update Planned

Source: Drug Enforcement Administration

HIST CAL-SITES: Calsites Database

The Calsites database contains potential or confirmed hazardous substance release properties. In 1996, California EPA reevaluated and significantly reduced the number of sites in the Calsites database. No longer updated by the state agency. It has been replaced by ENVIROSTOR.

Date of Government Version: 08/08/2005 Date Data Arrived at EDR: 08/03/2006 Date Made Active in Reports: 08/24/2006 Source: Department of Toxic Substance Control Telephone: 916-323-3400

Last EDR Contact: 02/23/2009

Number of Days to Update: 21

Next Scheduled EDR Contact: 05/25/2009 Data Release Frequency: No Update Planned

SCH: School Property Evaluation Program

This category contains proposed and existing school sites that are being evaluated by DTSC for possible hazardous materials contamination. In some cases, these properties may be listed in the CalSites category depending on the level of threat to public health and safety or the environment they pose.

Date of Government Version: 01/24/2022 Date Data Arrived at EDR: 01/25/2022

Source: Department of Toxic Substances Control

Date Made Active in Reports: 04/13/2022

Telephone: 916-323-3400 Last EDR Contact: 04/26/2022

Number of Days to Update: 78

Next Scheduled EDR Contact: 08/08/2022 Data Release Frequency: Quarterly

CDL: Clandestine Drug Labs

A listing of drug lab locations. Listing of a location in this database does not indicate that any illegal drug lab materials were or were not present there, and does not constitute a determination that the location either requires or does not require additional cleanup work.

Date of Government Version: 12/31/2019 Date Data Arrived at EDR: 01/20/2021

Source: Department of Toxic Substances Control

Date Made Active in Reports: 04/08/2021

Telephone: 916-255-6504 Last EDR Contact: 05/12/2022

Number of Days to Update: 78

Next Scheduled EDR Contact: 07/18/2022

Data Release Frequency: Varies

CERS HAZ WASTE: CERS HAZ WASTE

List of sites in the California Environmental Protection Agency (CalEPA) Regulated Site Portal which fall under the Hazardous Chemical Management, Hazardous Waste Onsite Treatment, Household Hazardous Waste Collection, Hazardous Waste Generator, and RCRA LQ HW Generator programs.

Date of Government Version: 01/18/2022 Date Data Arrived at EDR: 01/19/2022 Date Made Active in Reports: 04/11/2022

Number of Days to Update: 82

Source: CalEPA Telephone: 916-323-2514 Last EDR Contact: 04/19/2022

Next Scheduled EDR Contact: 08/01/2022 Data Release Frequency: Quarterly

TOXIC PITS: Toxic Pits Cleanup Act Sites

Toxic PITS Cleanup Act Sites. TOXIC PITS identifies sites suspected of containing hazardous substances where cleanup

has not yet been completed.

Date of Government Version: 07/01/1995 Date Data Arrived at EDR: 08/30/1995 Date Made Active in Reports: 09/26/1995

Number of Days to Update: 27

Source: State Water Resources Control Board

Telephone: 916-227-4364 Last EDR Contact: 01/26/2009

Next Scheduled EDR Contact: 04/27/2009 Data Release Frequency: No Update Planned

US CDL: Clandestine Drug Labs

A listing of clandestine drug lab locations. The U.S. Department of Justice ("the Department") provides this web site as a public service. It contains addresses of some locations where law enforcement agencies reported they found chemicals or other items that indicated the presence of either clandestine drug laboratories or dumpsites. In most cases, the source of the entries is not the Department, and the Department has not verified the entry and does not guarantee its accuracy. Members of the public must verify the accuracy of all entries by, for example, contacting local law enforcement and local health departments.

Date of Government Version: 02/22/2022 Date Data Arrived at EDR: 02/23/2022 Date Made Active in Reports: 05/10/2022

Number of Days to Update: 76

Source: Drug Enforcement Administration

Telephone: 202-307-1000 Last EDR Contact: 05/24/2022

Next Scheduled EDR Contact: 09/05/2022 Data Release Frequency: Quarterly

AQUEOUS FOAM: Former Fire Training Facility Assessments Listing

Airports shown on this list are those believed to use Aqueous Film Forming Foam (AFFF), and certified by the Federal Aviation Administration (FAA) under Title 14, Code of Federal Regulations (CFR), Part 139 (14 CFR Part 139). This list was created by SWRCB using information available from the FAA. Location points shown are from the latitude and longitude listed on the FAA airport master record.

Date of Government Version: 02/20/2020 Date Data Arrived at EDR: 12/10/2021 Date Made Active in Reports: 02/25/2022

Number of Days to Update: 77

Source: State Water Resources Control Board

Telephone: 916-341-5455 Last EDR Contact: 03/11/2022

Next Scheduled EDR Contact: 06/20/2022 Data Release Frequency: Varies

PFAS: PFAS Contamination Site Location Listing

A listing of PFAS contaminated sites included in the GeoTracker database.

Date of Government Version: 03/07/2022 Date Data Arrived at EDR: 03/08/2022 Date Made Active in Reports: 06/02/2022

Number of Days to Update: 86

Source: State Water Resources Control Board

Telephone: 866-480-1028 Last EDR Contact: 06/07/2022

Next Scheduled EDR Contact: 09/19/2022 Data Release Frequency: Varies

### Local Lists of Registered Storage Tanks

SWEEPS UST: SWEEPS UST Listing

Statewide Environmental Evaluation and Planning System. This underground storage tank listing was updated and maintained by a company contacted by the SWRCB in the early 1990's. The listing is no longer updated or maintained. The local agency is the contact for more information on a site on the SWEEPS list.

Date of Government Version: 06/01/1994 Date Data Arrived at EDR: 07/07/2005 Date Made Active in Reports: 08/11/2005

Number of Days to Update: 35

Source: State Water Resources Control Board

Telephone: N/A

Last EDR Contact: 06/03/2005 Next Scheduled EDR Contact: N/A

Data Release Frequency: No Update Planned

HIST UST: Hazardous Substance Storage Container Database

The Hazardous Substance Storage Container Database is a historical listing of UST sites. Refer to local/county source for current data.

Date of Government Version: 10/15/1990 Date Data Arrived at EDR: 01/25/1991 Date Made Active in Reports: 02/12/1991

Number of Days to Update: 18

Source: State Water Resources Control Board

Telephone: 916-341-5851 Last EDR Contact: 07/26/2001 Next Scheduled EDR Contact: N/A

Data Release Frequency: No Update Planned

SAN FRANCISCO AST: Aboveground Storage Tank Site Listing

Aboveground storage tank sites

Date of Government Version: 02/03/2022 Date Data Arrived at EDR: 02/04/2022 Date Made Active in Reports: 05/02/2022

Number of Days to Update: 87

Source: San Francisco County Department of Public Health

Telephone: 415-252-3896 Last EDR Contact: 04/28/2022

Next Scheduled EDR Contact: 08/15/2022

Data Release Frequency: Varies

CA FID UST: Facility Inventory Database

The Facility Inventory Database (FID) contains a historical listing of active and inactive underground storage tank locations from the State Water Resource Control Board. Refer to local/county source for current data.

Date of Government Version: 10/31/1994 Date Data Arrived at EDR: 09/05/1995 Date Made Active in Reports: 09/29/1995

Number of Days to Update: 24

Source: California Environmental Protection Agency

Telephone: 916-341-5851 Last EDR Contact: 12/28/1998 Next Scheduled EDR Contact: N/A

Data Release Frequency: No Update Planned

CERS TANKS: California Environmental Reporting System (CERS) Tanks

List of sites in the California Environmental Protection Agency (CalEPA) Regulated Site Portal which fall under the Aboveground Petroleum Storage and Underground Storage Tank regulatory programs.

Date of Government Version: 01/18/2022 Date Data Arrived at EDR: 01/19/2022 Date Made Active in Reports: 04/11/2022

Number of Days to Update: 82

Source: California Environmental Protection Agency

Telephone: 916-323-2514 Last EDR Contact: 04/19/2022

Next Scheduled EDR Contact: 08/01/2022 Data Release Frequency: Quarterly

### Local Land Records

LIENS: Environmental Liens Listing

A listing of property locations with environmental liens for California where DTSC is a lien holder.

Date of Government Version: 02/24/2022 Date Data Arrived at EDR: 02/25/2022 Date Made Active in Reports: 03/09/2022

Number of Days to Update: 12

Source: Department of Toxic Substances Control

Telephone: 916-323-3400 Last EDR Contact: 05/25/2022

Next Scheduled EDR Contact: 09/12/2022 Data Release Frequency: Varies

LIENS 2: CERCLA Lien Information

A Federal CERCLA ('Superfund') lien can exist by operation of law at any site or property at which EPA has spent Superfund monies. These monies are spent to investigate and address releases and threatened releases of contamination. CERCLIS provides information as to the identity of these sites and properties.

Date of Government Version: 04/27/2022 Date Data Arrived at EDR: 05/05/2022 Date Made Active in Reports: 05/31/2022

Number of Days to Update: 26

Source: Environmental Protection Agency Telephone: 202-564-6023

Last EDR Contact: 06/01/2022

Next Scheduled EDR Contact: 07/11/2022 Data Release Frequency: Semi-Annually

### DEED: Deed Restriction Listing

Site Mitigation and Brownfields Reuse Program Facility Sites with Deed Restrictions & Hazardous Waste Management Program Facility Sites with Deed / Land Use Restriction. The DTSC Site Mitigation and Brownfields Reuse Program (SMBRP) list includes sites cleaned up under the program's oversight and generally does not include current or former hazardous waste facilities that required a hazardous waste facility permit. The list represents deed restrictions that are active. Some sites have multiple deed restrictions. The DTSC Hazardous Waste Management Program (HWMP) has developed a list of current or former hazardous waste facilities that have a recorded land use restriction at the local county recorder's office. The land use restrictions on this list were required by the DTSC HWMP as a result of the presence of hazardous substances that remain on site after the facility (or part of the facility) has been closed or cleaned up. The types of land use restriction include deed notice, deed restriction, or a land use restriction that binds current and future owners.

Date of Government Version: 02/28/2022 Date Data Arrived at EDR: 02/28/2022 Date Made Active in Reports: 05/25/2022

Number of Days to Update: 86

Source: DTSC and SWRCB Telephone: 916-323-3400 Last EDR Contact: 05/31/2022

Next Scheduled EDR Contact: 09/12/2022 Data Release Frequency: Semi-Annually

### Records of Emergency Release Reports

### HMIRS: Hazardous Materials Information Reporting System

Hazardous Materials Incident Report System. HMIRS contains hazardous material spill incidents reported to DOT.

Date of Government Version: 12/15/2021 Date Data Arrived at EDR: 12/16/2021 Date Made Active in Reports: 03/10/2022

Number of Days to Update: 84

Source: U.S. Department of Transportation

Telephone: 202-366-4555 Last EDR Contact: 03/21/2022

Next Scheduled EDR Contact: 07/04/2022 Data Release Frequency: Quarterly

### CHMIRS: California Hazardous Material Incident Report System

California Hazardous Material Incident Reporting System. CHMIRS contains information on reported hazardous material incidents (accidental releases or spills).

Date of Government Version: 12/31/2021 Date Data Arrived at EDR: 01/19/2022 Date Made Active in Reports: 04/08/2022

Number of Days to Update: 79

Source: Office of Emergency Services

Telephone: 916-845-8400 Last EDR Contact: 04/19/2022

Next Scheduled EDR Contact: 08/01/2022 Data Release Frequency: Semi-Annually

### LDS: Land Disposal Sites Listing (GEOTRACKER)

Land Disposal sites (Landfills) included in GeoTracker. GeoTracker is the Water Boards data management system for sites that impact, or have the potential to impact, water quality in California, with emphasis on groundwater.

Date of Government Version: 05/23/2022 Date Data Arrived at EDR: 05/23/2022 Date Made Active in Reports: 05/24/2022

Number of Days to Update: 1

Source: State Water Quality Control Board

Telephone: 866-480-1028 Last EDR Contact: 05/23/2022

Next Scheduled EDR Contact: 09/19/2022 Data Release Frequency: Quarterly

### MCS: Military Cleanup Sites Listing (GEOTRACKER)

Military sites (consisting of: Military UST sites; Military Privatized sites; and Military Cleanup sites [formerly known as DoD non UST]) included in GeoTracker. GeoTracker is the Water Boards data management system for sites that impact, or have the potential to impact, water quality in California, with emphasis on groundwater.

Date of Government Version: 05/23/2022 Date Data Arrived at EDR: 05/23/2022 Date Made Active in Reports: 05/24/2022

Number of Days to Update: 1

Source: State Water Resources Control Board

Telephone: 866-480-1028 Last EDR Contact: 05/23/2022

Next Scheduled EDR Contact: 09/19/2022 Data Release Frequency: Quarterly

#### SPILLS 90: SPILLS90 data from FirstSearch

Spills 90 includes those spill and release records available exclusively from FirstSearch databases. Typically, they may include chemical, oil and/or hazardous substance spills recorded after 1990. Duplicate records that are already included in EDR incident and release records are not included in Spills 90.

Date of Government Version: 06/06/2012 Date Data Arrived at EDR: 01/03/2013 Date Made Active in Reports: 02/22/2013

Number of Days to Update: 50

Source: FirstSearch Telephone: N/A

Last EDR Contact: 01/03/2013 Next Scheduled EDR Contact: N/A

Data Release Frequency: No Update Planned

#### Other Ascertainable Records

### RCRA NonGen / NLR: RCRA - Non Generators / No Longer Regulated

RCRAInfo is EPA's comprehensive information system, providing access to data supporting the Resource Conservation and Recovery Act (RCRA) of 1976 and the Hazardous and Solid Waste Amendments (HSWA) of 1984. The database includes selective information on sites which generate, transport, store, treat and/or dispose of hazardous waste as defined by the Resource Conservation and Recovery Act (RCRA). Non-Generators do not presently generate hazardous waste.

Date of Government Version: 02/28/2022 Date Data Arrived at EDR: 03/02/2022 Date Made Active in Reports: 03/17/2022

Number of Days to Update: 15

Source: Environmental Protection Agency

Telephone: (415) 495-8895 Last EDR Contact: 04/06/2022

Next Scheduled EDR Contact: 07/04/2022 Data Release Frequency: Quarterly

### FUDS: Formerly Used Defense Sites

The listing includes locations of Formerly Used Defense Sites properties where the US Army Corps of Engineers is actively working or will take necessary cleanup actions.

Date of Government Version: 12/01/2021 Date Data Arrived at EDR: 02/15/2022 Date Made Active in Reports: 05/10/2022

Number of Days to Update: 84

Source: U.S. Army Corps of Engineers

Telephone: 202-528-4285 Last EDR Contact: 05/17/2022

Next Scheduled EDR Contact: 08/29/2022 Data Release Frequency: Varies

### DOD: Department of Defense Sites

This data set consists of federally owned or administered lands, administered by the Department of Defense, that have any area equal to or greater than 640 acres of the United States, Puerto Rico, and the U.S. Virgin Islands.

Date of Government Version: 06/07/2021 Date Data Arrived at EDR: 07/13/2021 Date Made Active in Reports: 03/09/2022

Number of Days to Update: 239

Source: USGS

Telephone: 888-275-8747 Last EDR Contact: 04/12/2022

Next Scheduled EDR Contact: 07/25/2022 Data Release Frequency: Varies

### FEDLAND: Federal and Indian Lands

Federally and Indian administrated lands of the United States. Lands included are administrated by: Army Corps of Engineers, Bureau of Reclamation, National Wild and Scenic River, National Wildlife Refuge, Public Domain Land, Wilderness, Wilderness Study Area, Wildlife Management Area, Bureau of Indian Affairs, Bureau of Land Management, Department of Justice, Forest Service, Fish and Wildlife Service, National Park Service.

Date of Government Version: 04/02/2018
Date Data Arrived at EDR: 04/11/2018
Date Made Active in Reports: 11/06/2019

Number of Days to Update: 574

Source: U.S. Geological Survey Telephone: 888-275-8747 Last EDR Contact: 04/05/2022

Next Scheduled EDR Contact: 07/18/2022

Data Release Frequency: N/A

### SCRD DRYCLEANERS: State Coalition for Remediation of Drycleaners Listing

The State Coalition for Remediation of Drycleaners was established in 1998, with support from the U.S. EPA Office of Superfund Remediation and Technology Innovation. It is comprised of representatives of states with established drycleaner remediation programs. Currently the member states are Alabama, Connecticut, Florida, Illinois, Kansas, Minnesota, Missouri, North Carolina, Oregon, South Carolina, Tennessee, Texas, and Wisconsin.

Date of Government Version: 01/01/2017 Date Data Arrived at EDR: 02/03/2017 Date Made Active in Reports: 04/07/2017

Number of Days to Update: 63

Source: Environmental Protection Agency

Telephone: 615-532-8599 Last EDR Contact: 05/06/2022

Next Scheduled EDR Contact: 08/22/2022 Data Release Frequency: Varies

### US FIN ASSUR: Financial Assurance Information

All owners and operators of facilities that treat, store, or dispose of hazardous waste are required to provide proof that they will have sufficient funds to pay for the clean up, closure, and post-closure care of their facilities.

Date of Government Version: 12/13/2021 Date Data Arrived at EDR: 12/17/2021 Date Made Active in Reports: 03/17/2022

Number of Days to Update: 90

Source: Environmental Protection Agency

Telephone: 202-566-1917 Last EDR Contact: 03/21/2022

Next Scheduled EDR Contact: 07/04/2022 Data Release Frequency: Quarterly

#### EPA WATCH LIST: EPA WATCH LIST

EPA maintains a "Watch List" to facilitate dialogue between EPA, state and local environmental agencies on enforcement matters relating to facilities with alleged violations identified as either significant or high priority. Being on the Watch List does not mean that the facility has actually violated the law only that an investigation by EPA or a state or local environmental agency has led those organizations to allege that an unproven violation has in fact occurred. Being on the Watch List does not represent a higher level of concern regarding the alleged violations that were detected, but instead indicates cases requiring additional dialogue between EPA, state and local agencies - primarily because of the length of time the alleged violation has gone unaddressed or unresolved.

Date of Government Version: 08/30/2013 Date Data Arrived at EDR: 03/21/2014 Date Made Active in Reports: 06/17/2014

Number of Days to Update: 88

Source: Environmental Protection Agency

Telephone: 617-520-3000 Last EDR Contact: 04/28/2022

Next Scheduled EDR Contact: 08/15/2022 Data Release Frequency: Quarterly

### 2020 COR ACTION: 2020 Corrective Action Program List

The EPA has set ambitious goals for the RCRA Corrective Action program by creating the 2020 Corrective Action Universe. This RCRA cleanup baseline includes facilities expected to need corrective action. The 2020 universe contains a wide variety of sites. Some properties are heavily contaminated while others were contaminated but have since been cleaned up. Still others have not been fully investigated yet, and may require little or no remediation. Inclusion in the 2020 Universe does not necessarily imply failure on the part of a facility to meet its RCRA obligations.

Date of Government Version: 09/30/2017
Date Data Arrived at EDR: 05/08/2018
Date Made Active in Reports: 07/20/2018

Number of Days to Update: 73

Source: Environmental Protection Agency

Telephone: 703-308-4044 Last EDR Contact: 05/06/2022

Next Scheduled EDR Contact: 08/15/2022

Data Release Frequency: Varies

### TSCA: Toxic Substances Control Act

Toxic Substances Control Act. TSCA identifies manufacturers and importers of chemical substances included on the TSCA Chemical Substance Inventory list. It includes data on the production volume of these substances by plant site.

Date of Government Version: 12/31/2016 Date Data Arrived at EDR: 06/17/2020 Date Made Active in Reports: 09/10/2020

Number of Days to Update: 85

Source: EPA

Telephone: 202-260-5521 Last EDR Contact: 03/18/2022

Next Scheduled EDR Contact: 06/27/2022 Data Release Frequency: Every 4 Years

### TRIS: Toxic Chemical Release Inventory System

Toxic Release Inventory System. TRIS identifies facilities which release toxic chemicals to the air, water and land in reportable quantities under SARA Title III Section 313.

Date of Government Version: 12/31/2018 Date Data Arrived at EDR: 08/14/2020 Date Made Active in Reports: 11/04/2020

Number of Days to Update: 82

Source: EPA

Telephone: 202-566-0250 Last EDR Contact: 05/20/2022

Next Scheduled EDR Contact: 08/29/2022 Data Release Frequency: Annually

SSTS: Section 7 Tracking Systems

Section 7 of the Federal Insecticide, Fungicide and Rodenticide Act, as amended (92 Stat. 829) requires all registered pesticide-producing establishments to submit a report to the Environmental Protection Agency by March 1st each year. Each establishment must report the types and amounts of pesticides, active ingredients and devices being produced, and those having been produced and sold or distributed in the past year.

Date of Government Version: 01/19/2022 Date Data Arrived at EDR: 01/19/2022 Date Made Active in Reports: 04/11/2022

Number of Days to Update: 82

Source: EPA

Telephone: 202-564-4203 Last EDR Contact: 04/20/2022

Next Scheduled EDR Contact: 08/01/2022 Data Release Frequency: Annually

ROD: Records Of Decision

Record of Decision. ROD documents mandate a permanent remedy at an NPL (Superfund) site containing technical and health information to aid in the cleanup.

Date of Government Version: 04/27/2022 Date Data Arrived at EDR: 05/05/2022 Date Made Active in Reports: 05/31/2022

Number of Days to Update: 26

Source: EPA

Telephone: 703-416-0223 Last EDR Contact: 06/01/2022

Next Scheduled EDR Contact: 09/12/2022 Data Release Frequency: Annually

RMP: Risk Management Plans

When Congress passed the Clean Air Act Amendments of 1990, it required EPA to publish regulations and guidance for chemical accident prevention at facilities using extremely hazardous substances. The Risk Management Program Rule (RMP Rule) was written to implement Section 112(r) of these amendments. The rule, which built upon existing industry codes and standards, requires companies of all sizes that use certain flammable and toxic substances to develop a Risk Management Program, which includes a(n): Hazard assessment that details the potential effects of an accidental release, an accident history of the last five years, and an evaluation of worst-case and alternative accidental releases; Prevention program that includes safety precautions and maintenance, monitoring, and employee training measures; and Emergency response program that spells out emergency health care, employee training measures and procedures for informing the public and response agencies (e.g the fire department) should an accident occur.

Date of Government Version: 04/27/2022 Date Data Arrived at EDR: 05/04/2022 Date Made Active in Reports: 05/10/2022

Number of Days to Update: 6

Source: Environmental Protection Agency

Telephone: 202-564-8600 Last EDR Contact: 04/18/2022

Next Scheduled EDR Contact: 08/01/2022 Data Release Frequency: Varies

RAATS: RCRA Administrative Action Tracking System

RCRA Administration Action Tracking System. RAATS contains records based on enforcement actions issued under RCRA pertaining to major violators and includes administrative and civil actions brought by the EPA. For administration actions after September 30, 1995, data entry in the RAATS database was discontinued. EPA will retain a copy of the database for historical records. It was necessary to terminate RAATS because a decrease in agency resources made it impossible to continue to update the information contained in the database.

Date of Government Version: 04/17/1995 Date Data Arrived at EDR: 07/03/1995 Date Made Active in Reports: 08/07/1995

Number of Days to Update: 35

Source: EPA

Telephone: 202-564-4104 Last EDR Contact: 06/02/2008

Next Scheduled EDR Contact: 09/01/2008 Data Release Frequency: No Update Planned

PRP: Potentially Responsible Parties

A listing of verified Potentially Responsible Parties

Date of Government Version: 01/25/2022 Date Data Arrived at EDR: 02/03/2022 Date Made Active in Reports: 02/25/2022

Number of Days to Update: 22

Source: EPA

Telephone: 202-564-6023 Last EDR Contact: 06/01/2022

Next Scheduled EDR Contact: 08/15/2022 Data Release Frequency: Quarterly

PADS: PCB Activity Database System

PCB Activity Database. PADS Identifies generators, transporters, commercial storers and/or brokers and disposers of PCB's who are required to notify the EPA of such activities.

Date of Government Version: 01/20/2022 Date Data Arrived at EDR: 01/20/2022 Date Made Active in Reports: 03/25/2022

Number of Days to Update: 64

Source: EPA

Telephone: 202-566-0500 Last EDR Contact: 04/08/2022

Next Scheduled EDR Contact: 07/18/2022 Data Release Frequency: Annually

ICIS: Integrated Compliance Information System

The Integrated Compliance Information System (ICIS) supports the information needs of the national enforcement and compliance program as well as the unique needs of the National Pollutant Discharge Elimination System (NPDES) program.

Date of Government Version: 11/18/2016 Date Data Arrived at EDR: 11/23/2016 Date Made Active in Reports: 02/10/2017

Number of Days to Update: 79

Source: Environmental Protection Agency

Telephone: 202-564-2501 Last EDR Contact: 03/31/2022

Next Scheduled EDR Contact: 07/18/2022 Data Release Frequency: Quarterly

FTTS: FIFRA/ TSCA Tracking System - FIFRA (Federal Insecticide, Fungicide, & Rodenticide Act)/TSCA (Toxic Substances Control Act)

FTTS tracks administrative cases and pesticide enforcement actions and compliance activities related to FIFRA, TSCA and EPCRA (Emergency Planning and Community Right-to-Know Act). To maintain currency, EDR contacts the

Agency on a quarterly basis.

Date of Government Version: 04/09/2009 Date Data Arrived at EDR: 04/16/2009 Date Made Active in Reports: 05/11/2009

Number of Days to Update: 25

Source: EPA/Office of Prevention, Pesticides and Toxic Substances

Telephone: 202-566-1667 Last EDR Contact: 08/18/2017

Next Scheduled EDR Contact: 12/04/2017 Data Release Frequency: No Update Planned

FTTS INSP: FIFRA/ TSCA Tracking System - FIFRA (Federal Insecticide, Fungicide, & Rodenticide Act)/TSCA (Toxic Substances Control Act) A listing of FIFRA/TSCA Tracking System (FTTS) inspections and enforcements.

Date of Government Version: 04/09/2009 Date Data Arrived at EDR: 04/16/2009 Date Made Active in Reports: 05/11/2009

Number of Days to Update: 25

Source: EPA

Telephone: 202-566-1667 Last EDR Contact: 08/18/2017

Next Scheduled EDR Contact: 12/04/2017 Data Release Frequency: No Update Planned

MLTS: Material Licensing Tracking System

MLTS is maintained by the Nuclear Regulatory Commission and contains a list of approximately 8,100 sites which possess or use radioactive materials and which are subject to NRC licensing requirements. To maintain currency,

EDR contacts the Agency on a quarterly basis.

Date of Government Version: 07/29/2021 Date Data Arrived at EDR: 08/24/2021 Date Made Active in Reports: 11/19/2021

Number of Days to Update: 87

Source: Nuclear Regulatory Commission

Telephone: 301-415-7169 Last EDR Contact: 04/18/2022

Next Scheduled EDR Contact: 08/01/2022 Data Release Frequency: Quarterly

COAL ASH DOE: Steam-Electric Plant Operation Data
A listing of power plants that store ash in surface ponds.

Date of Government Version: 12/31/2020 Date Data Arrived at EDR: 11/30/2021 Date Made Active in Reports: 02/22/2022

Number of Days to Update: 84

Source: Department of Energy Telephone: 202-586-8719 Last EDR Contact: 06/02/2022

Next Scheduled EDR Contact: 09/12/2022 Data Release Frequency: Varies

COAL ASH EPA: Coal Combustion Residues Surface Impoundments List

A listing of coal combustion residues surface impoundments with high hazard potential ratings.

Date of Government Version: 01/12/2017 Date Data Arrived at EDR: 03/05/2019 Date Made Active in Reports: 11/11/2019

Number of Days to Update: 251

Source: Environmental Protection Agency

Telephone: N/A

Last EDR Contact: 05/25/2022

Next Scheduled EDR Contact: 09/12/2022 Data Release Frequency: Varies

PCB TRANSFORMER: PCB Transformer Registration Database

The database of PCB transformer registrations that includes all PCB registration submittals.

Date of Government Version: 09/13/2019 Date Data Arrived at EDR: 11/06/2019 Date Made Active in Reports: 02/10/2020

Number of Days to Update: 96

Source: Environmental Protection Agency

Telephone: 202-566-0517 Last EDR Contact: 05/06/2022

Next Scheduled EDR Contact: 08/15/2022

Data Release Frequency: Varies

RADINFO: Radiation Information Database

The Radiation Information Database (RADINFO) contains information about facilities that are regulated by U.S. Environmental Protection Agency (EPA) regulations for radiation and radioactivity.

Date of Government Version: 07/01/2019 Date Data Arrived at EDR: 07/01/2019 Date Made Active in Reports: 09/23/2019

Number of Days to Update: 84

Source: Environmental Protection Agency

Telephone: 202-343-9775 Last EDR Contact: 03/28/2022

Next Scheduled EDR Contact: 07/11/2022 Data Release Frequency: Quarterly

HIST FTTS: FIFRA/TSCA Tracking System Administrative Case Listing

A complete administrative case listing from the FIFRA/TSCA Tracking System (FTTS) for all ten EPA regions. The information was obtained from the National Compliance Database (NCDB). NCDB supports the implementation of FIFRA (Federal Insecticide, Fungicide, and Rodenticide Act) and TSCA (Toxic Substances Control Act). Some EPA regions are now closing out records. Because of that, and the fact that some EPA regions are not providing EPA Headquarters with updated records, it was decided to create a HIST FTTS database. It included records that may not be included in the newer FTTS database updates. This database is no longer updated.

Date of Government Version: 10/19/2006 Date Data Arrived at EDR: 03/01/2007 Date Made Active in Reports: 04/10/2007

Number of Days to Update: 40

Source: Environmental Protection Agency

Telephone: 202-564-2501 Last EDR Contact: 12/17/2007

Next Scheduled EDR Contact: 03/17/2008

Data Release Frequency: No Update Planned

HIST FTTS INSP: FIFRA/TSCA Tracking System Inspection & Enforcement Case Listing

A complete inspection and enforcement case listing from the FIFRA/TSCA Tracking System (FTTS) for all ten EPA regions. The information was obtained from the National Compliance Database (NCDB). NCDB supports the implementation of FIFRA (Federal Insecticide, Fungicide, and Rodenticide Act) and TSCA (Toxic Substances Control Act). Some EPA regions are now closing out records. Because of that, and the fact that some EPA regions are not providing EPA Headquarters with updated records, it was decided to create a HIST FTTS database. It included records that may not be included in the newer FTTS database updates. This database is no longer updated.

Date of Government Version: 10/19/2006 Date Data Arrived at EDR: 03/01/2007 Date Made Active in Reports: 04/10/2007

Number of Days to Update: 40

Source: Environmental Protection Agency

Telephone: 202-564-2501 Last EDR Contact: 12/17/2008

Next Scheduled EDR Contact: 03/17/2008 Data Release Frequency: No Update Planned

DOT OPS: Incident and Accident Data

Department of Transporation, Office of Pipeline Safety Incident and Accident data.

Date of Government Version: 01/02/2020 Date Data Arrived at EDR: 01/28/2020 Date Made Active in Reports: 04/17/2020

Number of Days to Update: 80

Source: Department of Transporation, Office of Pipeline Safety

Telephone: 202-366-4595 Last EDR Contact: 04/26/2022

Next Scheduled EDR Contact: 08/08/2022 Data Release Frequency: Quarterly

CONSENT: Superfund (CERCLA) Consent Decrees

Major legal settlements that establish responsibility and standards for cleanup at NPL (Superfund) sites. Released periodically by United States District Courts after settlement by parties to litigation matters.

Date of Government Version: 12/31/2021 Date Data Arrived at EDR: 01/14/2022

Date Made Active in Reports: 03/25/2022

Number of Days to Update: 70

Source: Department of Justice, Consent Decree Library

Telephone: Varies

Last EDR Contact: 04/04/2022

Next Scheduled EDR Contact: 07/18/2022

Data Release Frequency: Varies

**BRS: Biennial Reporting System** 

The Biennial Reporting System is a national system administered by the EPA that collects data on the generation and management of hazardous waste. BRS captures detailed data from two groups: Large Quantity Generators (LQG) and Treatment, Storage, and Disposal Facilities.

Date of Government Version: 12/31/2019 Date Data Arrived at EDR: 03/02/2022 Date Made Active in Reports: 03/25/2022

Number of Days to Update: 23

Source: EPA/NTIS Telephone: 800-424-9346 Last EDR Contact: 03/02/2022

Next Scheduled EDR Contact: 07/04/2022 Data Release Frequency: Biennially

INDIAN RESERV: Indian Reservations

This map layer portrays Indian administered lands of the United States that have any area equal to or greater than 640 acres.

Date of Government Version: 12/31/2014 Date Data Arrived at EDR: 07/14/2015 Date Made Active in Reports: 01/10/2017

Number of Days to Update: 546

Source: USGS

Telephone: 202-208-3710 Last EDR Contact: 04/05/2022

Next Scheduled EDR Contact: 07/18/2022 Data Release Frequency: Semi-Annually

FUSRAP: Formerly Utilized Sites Remedial Action Program

DOE established the Formerly Utilized Sites Remedial Action Program (FUSRAP) in 1974 to remediate sites where radioactive contamination remained from Manhattan Project and early U.S. Atomic Energy Commission (AEC) operations.

Date of Government Version: 07/26/2021 Date Data Arrived at EDR: 07/27/2021 Date Made Active in Reports: 10/22/2021

Number of Days to Update: 87

Source: Department of Energy Telephone: 202-586-3559 Last EDR Contact: 04/28/2022

Next Scheduled EDR Contact: 08/15/2022 Data Release Frequency: Varies

UMTRA: Uranium Mill Tailings Sites

Uranium ore was mined by private companies for federal government use in national defense programs. When the mills shut down, large piles of the sand-like material (mill tailings) remain after uranium has been extracted from the ore. Levels of human exposure to radioactive materials from the piles are low; however, in some cases tailings were used as construction materials before the potential health hazards of the tailings were recognized.

Date of Government Version: 08/30/2019 Date Data Arrived at EDR: 11/15/2019 Date Made Active in Reports: 01/28/2020

Number of Days to Update: 74

Source: Department of Energy Telephone: 505-845-0011 Last EDR Contact: 05/16/2022

Next Scheduled EDR Contact: 08/29/2022 Data Release Frequency: Varies

LEAD SMELTER 1: Lead Smelter Sites

A listing of former lead smelter site locations.

Date of Government Version: 04/27/2022 Date Data Arrived at EDR: 05/05/2022 Date Made Active in Reports: 05/31/2022

Number of Days to Update: 26

Source: Environmental Protection Agency

Telephone: 703-603-8787 Last EDR Contact: 09/01/2022

Next Scheduled EDR Contact: 07/11/2022 Data Release Frequency: Varies

LEAD SMELTER 2: Lead Smelter Sites

A list of several hundred sites in the U.S. where secondary lead smelting was done from 1931and 1964. These sites

may pose a threat to public health through ingestion or inhalation of contaminated soil or dust

Date of Government Version: 04/05/2001 Date Data Arrived at EDR: 10/27/2010 Date Made Active in Reports: 12/02/2010

Number of Days to Update: 36

Source: American Journal of Public Health

Telephone: 703-305-6451 Last EDR Contact: 12/02/2009 Next Scheduled EDR Contact: N/A

Data Release Frequency: No Update Planned

US AIRS (AFS): Aerometric Information Retrieval System Facility Subsystem (AFS)

The database is a sub-system of Aerometric Information Retrieval System (AIRS). AFS contains compliance data on air pollution point sources regulated by the U.S. EPA and/or state and local air regulatory agencies. This information comes from source reports by various stationary sources of air pollution, such as electric power plants, steel mills, factories, and universities, and provides information about the air pollutants they produce. Action, air program, air program pollutant, and general level plant data. It is used to track emissions and compliance data from industrial plants.

Date of Government Version: 10/12/2016 Date Data Arrived at EDR: 10/26/2016 Date Made Active in Reports: 02/03/2017

Number of Days to Update: 100

Source: EPA

Telephone: 202-564-2496 Last EDR Contact: 09/26/2017

Next Scheduled EDR Contact: 01/08/2018 Data Release Frequency: Annually

US AIRS MINOR: Air Facility System Data A listing of minor source facilities.

Date of Government Version: 10/12/2016 Date Data Arrived at EDR: 10/26/2016 Date Made Active in Reports: 02/03/2017

Number of Days to Update: 100

Source: EPA

Telephone: 202-564-2496 Last EDR Contact: 09/26/2017

Next Scheduled EDR Contact: 01/08/2018 Data Release Frequency: Annually

US MINES: Mines Master Index File

Contains all mine identification numbers issued for mines active or opened since 1971. The data also includes violation information.

Date of Government Version: 02/01/2022 Date Data Arrived at EDR: 02/23/2022 Date Made Active in Reports: 05/24/2022

Number of Days to Update: 90

Source: Department of Labor, Mine Safety and Health Administration

Telephone: 303-231-5959 Last EDR Contact: 05/25/2022

Next Scheduled EDR Contact: 09/05/2022 Data Release Frequency: Semi-Annually

MINES VIOLATIONS: MSHA Violation Assessment Data

Mines violation and assessment information. Department of Labor, Mine Safety & Health Administration.

Date of Government Version: 03/21/2022 Date Data Arrived at EDR: 03/22/2022 Date Made Active in Reports: 03/25/2022

Number of Days to Update: 3

Source: DOL, Mine Safety & Health Admi

Telephone: 202-693-9424 Last EDR Contact: 05/26/2022

Next Scheduled EDR Contact: 09/12/2022 Data Release Frequency: Quarterly

### US MINES 2: Ferrous and Nonferrous Metal Mines Database Listing

This map layer includes ferrous (ferrous metal mines are facilities that extract ferrous metals, such as iron ore or molybdenum) and nonferrous (Nonferrous metal mines are facilities that extract nonferrous metals, such as gold, silver, copper, zinc, and lead) metal mines in the United States.

Source: USGS

Date of Government Version: 05/06/2020 Date Data Arrived at EDR: 05/27/2020 Date Made Active in Reports: 08/13/2020 Number of Days to Update: 78

Telephone: 703-648-7709 Last EDR Contact: 05/27/2022

Next Scheduled EDR Contact: 09/05/2022 Data Release Frequency: Varies

#### US MINES 3: Active Mines & Mineral Plants Database Listing

Active Mines and Mineral Processing Plant operations for commodities monitored by the Minerals Information Team of the USGS.

Date of Government Version: 04/14/2011 Date Data Arrived at EDR: 06/08/2011 Date Made Active in Reports: 09/13/2011

Number of Days to Update: 97

Source: USGS Telephone: 703-648-7709 Last EDR Contact: 05/27/2022

Next Scheduled EDR Contact: 09/05/2022 Data Release Frequency: Varies

#### ABANDONED MINES: Abandoned Mines

An inventory of land and water impacted by past mining (primarily coal mining) is maintained by OSMRE to provide information needed to implement the Surface Mining Control and Reclamation Act of 1977 (SMCRA). The inventory contains information on the location, type, and extent of AML impacts, as well as, information on the cost associated with the reclamation of those problems. The inventory is based upon field surveys by State, Tribal, and OSMRE program officials. It is dynamic to the extent that it is modified as new problems are identified and existing problems are reclaimed.

Date of Government Version: 12/14/2021 Date Data Arrived at EDR: 12/15/2021 Date Made Active in Reports: 03/10/2022

Number of Days to Update: 85

Source: Department of Interior Telephone: 202-208-2609 Last EDR Contact: 06/02/2022

Next Scheduled EDR Contact: 09/19/2022 Data Release Frequency: Quarterly

## FINDS: Facility Index System/Facility Registry System

Facility Index System. FINDS contains both facility information and 'pointers' to other sources that contain more detail. EDR includes the following FINDS databases in this report: PCS (Permit Compliance System), AIRS (Aerometric Information Retrieval System), DOCKET (Enforcement Docket used to manage and track information on civil judicial enforcement cases for all environmental statutes), FURS (Federal Underground Injection Control), C-DOCKET (Criminal Docket System used to track criminal enforcement actions for all environmental statutes), FFIS (Federal Facilities Information System), STATE (State Environmental Laws and Statutes), and PADS (PCB Activity Data System).

Date of Government Version: 05/13/2022
Date Data Arrived at EDR: 05/18/2022
Date Made Active in Reports: 05/31/2022

Number of Days to Update: 13

Source: EPA

Telephone: (415) 947-8000 Last EDR Contact: 05/18/2022

Next Scheduled EDR Contact: 09/12/2022 Data Release Frequency: Quarterly

### DOCKET HWC: Hazardous Waste Compliance Docket Listing

A complete list of the Federal Agency Hazardous Waste Compliance Docket Facilities.

Date of Government Version: 05/06/2021 Date Data Arrived at EDR: 05/21/2021 Date Made Active in Reports: 08/11/2021

Number of Days to Update: 82

Source: Environmental Protection Agency

Telephone: 202-564-0527 Last EDR Contact: 05/19/2022

Next Scheduled EDR Contact: 09/05/2022 Data Release Frequency: Varies

UXO: Unexploded Ordnance Sites

A listing of unexploded ordnance site locations

Date of Government Version: 12/31/2020 Date Data Arrived at EDR: 01/11/2022 Date Made Active in Reports: 02/14/2022

Number of Days to Update: 34

Source: Department of Defense Telephone: 703-704-1564 Last EDR Contact: 04/12/2022

Next Scheduled EDR Contact: 07/25/2022 Data Release Frequency: Varies

ECHO: Enforcement & Compliance History Information

ECHO provides integrated compliance and enforcement information for about 800,000 regulated facilities nationwide.

Date of Government Version: 01/01/2022 Date Data Arrived at EDR: 01/04/2022 Date Made Active in Reports: 01/10/2022

Number of Days to Update: 6

Source: Environmental Protection Agency

Telephone: 202-564-2280 Last EDR Contact: 04/05/2022

Next Scheduled EDR Contact: 07/18/2022 Data Release Frequency: Quarterly

FUELS PROGRAM: EPA Fuels Program Registered Listing

This listing includes facilities that are registered under the Part 80 (Code of Federal Regulations) EPA Fuels

Programs. All companies now are required to submit new and updated registrations.

Date of Government Version: 02/17/2022 Date Data Arrived at EDR: 02/17/2022 Date Made Active in Reports: 05/10/2022

Number of Days to Update: 82

Source: EPA

Telephone: 800-385-6164 Last EDR Contact: 05/17/2022

Next Scheduled EDR Contact: 08/29/2022 Data Release Frequency: Quarterly

CA BOND EXP. PLAN: Bond Expenditure Plan

Department of Health Services developed a site-specific expenditure plan as the basis for an appropriation of

Hazardous Substance Cleanup Bond Act funds. It is not updated.

Date of Government Version: 01/01/1989 Date Data Arrived at EDR: 07/27/1994 Date Made Active in Reports: 08/02/1994

Number of Days to Update: 6

Source: Department of Health Services

Telephone: 916-255-2118 Last EDR Contact: 05/31/1994 Next Scheduled EDR Contact: N/A

Data Release Frequency: No Update Planned

CORTESE: "Cortese" Hazardous Waste & Substances Sites List

The sites for the list are designated by the State Water Resource Control Board (LUST), the Integrated Waste

Board (SWF/LS), and the Department of Toxic Substances Control (Cal-Sites).

Date of Government Version: 12/16/2021 Date Data Arrived at EDR: 12/16/2021 Date Made Active in Reports: 03/03/2022

Number of Days to Update: 77

Source: CAL EPA/Office of Emergency Information

Telephone: 916-323-3400 Last EDR Contact: 03/21/2022

Next Scheduled EDR Contact: 07/04/2022 Data Release Frequency: Quarterly

CUPA LIVERMORE-PLEASANTON: CUPA Facility Listing

list of facilities associated with the various CUPA programs in Livermore-Pleasanton

Date of Government Version: 12/07/2021 Date Data Arrived at EDR: 05/09/2022 Date Made Active in Reports: 05/17/2022

Number of Days to Update: 8

Source: Livermore-Pleasanton Fire Department

Telephone: 925-454-2361 Last EDR Contact: 05/09/2022

Next Scheduled EDR Contact: 08/22/2022 Data Release Frequency: Varies

DRYCLEAN AVAQMD: Antelope Valley Air Quality Management District Drycleaner Listing A listing of dry cleaners in the Antelope Valley Air Quality Management District.

Date of Government Version: 02/24/2022 Date Data Arrived at EDR: 02/25/2022 Date Made Active in Reports: 05/18/2022

Number of Days to Update: 82

Source: Antelope Valley Air Quality Management District

Telephone: 661-723-8070 Last EDR Contact: 05/25/2022

Next Scheduled EDR Contact: 09/12/2022 Data Release Frequency: Varies

### DRYCLEANERS: Cleaner Facilities

A list of drycleaner related facilities that have EPA ID numbers. These are facilities with certain SIC codes: power laundries, family and commercial; garment pressing and cleaner's agents; linen supply; coin-operated laundries and cleaning; drycleaning plants, except rugs; carpet and upholster cleaning; industrial launderers; laundry and garment services.

Date of Government Version: 08/27/2021 Date Data Arrived at EDR: 09/01/2021 Date Made Active in Reports: 11/19/2021

Number of Days to Update: 79

Source: Department of Toxic Substance Control

Telephone: 916-327-4498 Last EDR Contact: 06/01/2022

Next Scheduled EDR Contact: 09/12/2022 Data Release Frequency: Annually

### DRYCLEAN SOUTH COAST: South Coast Air Quality Management District Drycleaner Listing

A listing of dry cleaners in the South Coast Air Quality Management District

Date of Government Version: 02/17/2022 Date Data Arrived at EDR: 02/24/2022 Date Made Active in Reports: 05/18/2022

Number of Days to Update: 83

Source: South Coast Air Quality Management District

Telephone: 909-396-3211 Last EDR Contact: 05/19/2022

Next Scheduled EDR Contact: 09/05/2022

Data Release Frequency: Varies

### EMI: Emissions Inventory Data

Toxics and criteria pollutant emissions data collected by the ARB and local air pollution agencies.

Date of Government Version: 12/31/2019 Date Data Arrived at EDR: 06/10/2021 Date Made Active in Reports: 08/27/2021

Number of Days to Update: 78

Source: California Air Resources Board

Telephone: 916-322-2990 Last EDR Contact: 03/18/2022

Next Scheduled EDR Contact: 06/27/2022 Data Release Frequency: Varies

### ENF: Enforcement Action Listing

A listing of Water Board Enforcement Actions. Formal is everything except Oral/Verbal Communication, Notice of Violation, Expedited Payment Letter, and Staff Enforcement Letter.

Date of Government Version: 04/12/2022 Date Data Arrived at EDR: 04/19/2022 Date Made Active in Reports: 05/31/2022

Number of Days to Update: 42

Source: State Water Resoruces Control Board

Telephone: 916-445-9379 Last EDR Contact: 04/19/2022

Next Scheduled EDR Contact: 08/01/2022 Data Release Frequency: Varies

### Financial Assurance 1: Financial Assurance Information Listing

Financial Assurance information

Date of Government Version: 01/13/2022 Date Data Arrived at EDR: 01/14/2022 Date Made Active in Reports: 04/08/2022

Number of Days to Update: 84

Source: Department of Toxic Substances Control

Telephone: 916-255-3628 Last EDR Contact: 04/28/2022

Next Scheduled EDR Contact: 08/01/2022 Data Release Frequency: Varies

### Financial Assurance 2: Financial Assurance Information Listing

A listing of financial assurance information for solid waste facilities. Financial assurance is intended to ensure that resources are available to pay for the cost of closure, post-closure care, and corrective measures if the owner or operator of a regulated facility is unable or unwilling to pay.

Date of Government Version: 02/23/2022 Date Data Arrived at EDR: 02/24/2022 Date Made Active in Reports: 05/18/2022

Number of Days to Update: 83

Source: California Integrated Waste Management Board

Telephone: 916-341-6066 Last EDR Contact: 05/19/2022

Next Scheduled EDR Contact: 08/22/2022 Data Release Frequency: Varies

HAZNET: Facility and Manifest Data

Facility and Manifest Data. The data is extracted from the copies of hazardous waste manifests received each year by the DTSC. The annual volume of manifests is typically 700,000 - 1,000,000 annually, representing approximately 350,000 - 500,000 shipments. Data are from the manifests submitted without correction, and therefore many contain some invalid values for data elements such as generator ID, TSD ID, waste category, and disposal method. This database begins with calendar year 1993.

Date of Government Version: 12/31/2019 Date Data Arrived at EDR: 04/15/2020 Date Made Active in Reports: 07/02/2020

Number of Days to Update: 78

Source: California Environmental Protection Agency

Telephone: 916-255-1136 Last EDR Contact: 04/08/2022

Next Scheduled EDR Contact: 07/18/2022 Data Release Frequency: Annually

ICE: ICE

Contains data pertaining to the Permitted Facilities with Inspections / Enforcements sites tracked in Envirostor.

Date of Government Version: 02/14/2022 Date Data Arrived at EDR: 02/15/2022 Date Made Active in Reports: 05/12/2022

Number of Days to Update: 86

Source: Department of Toxic Subsances Control

Telephone: 877-786-9427 Last EDR Contact: 05/17/2022

Next Scheduled EDR Contact: 08/29/2022 Data Release Frequency: Quarterly

HIST CORTESE: Hazardous Waste & Substance Site List

The sites for the list are designated by the State Water Resource Control Board [LUST], the Integrated Waste Board [SWF/LS], and the Department of Toxic Substances Control [CALSITES]. This listing is no longer updated by the state agency.

Date of Government Version: 04/01/2001 Date Data Arrived at EDR: 01/22/2009 Date Made Active in Reports: 04/08/2009

Number of Days to Update: 76

Source: Department of Toxic Substances Control

Telephone: 916-323-3400 Last EDR Contact: 01/22/2009 Next Scheduled EDR Contact: N/A

Data Release Frequency: No Update Planned

HWP: EnviroStor Permitted Facilities Listing

Detailed information on permitted hazardous waste facilities and corrective action ("cleanups") tracked in EnviroStor.

Date of Government Version: 02/14/2022 Date Data Arrived at EDR: 02/15/2022 Date Made Active in Reports: 05/12/2022

Number of Days to Update: 86

Source: Department of Toxic Substances Control

Telephone: 916-323-3400 Last EDR Contact: 05/17/2022

Next Scheduled EDR Contact: 08/29/2022 Data Release Frequency: Quarterly

HWT: Registered Hazardous Waste Transporter Database

A listing of hazardous waste transporters. In California, unless specifically exempted, it is unlawful for any person to transport hazardous wastes unless the person holds a valid registration issued by DTSC. A hazardous waste transporter registration is valid for one year and is assigned a unique registration number.

Date of Government Version: 01/03/2022 Date Data Arrived at EDR: 01/04/2022 Date Made Active in Reports: 03/18/2022

Number of Days to Update: 73

Source: Department of Toxic Substances Control

Telephone: 916-440-7145 Last EDR Contact: 04/05/2022

Next Scheduled EDR Contact: 07/18/2022 Data Release Frequency: Quarterly

MINES: Mines Site Location Listing

A listing of mine site locations from the Office of Mine Reclamation.

Date of Government Version: 03/07/2022 Date Data Arrived at EDR: 03/08/2022 Date Made Active in Reports: 06/01/2022

Number of Days to Update: 85

Source: Department of Conservation Telephone: 916-322-1080

Last EDR Contact: 06/07/2022

Next Scheduled EDR Contact: 09/19/2022 Data Release Frequency: Quarterly

MWMP: Medical Waste Management Program Listing

The Medical Waste Management Program (MWMP) ensures the proper handling and disposal of medical waste by permitting and inspecting medical waste Offsite Treatment Facilities (PDF) and Transfer Stations (PDF) throughout the

state. MWMP also oversees all Medical Waste Transporters.

Date of Government Version: 02/17/2022 Date Data Arrived at EDR: 02/28/2022 Date Made Active in Reports: 05/25/2022

Number of Days to Update: 86

Source: Department of Public Health

Telephone: 916-558-1784 Last EDR Contact: 05/31/2022

Next Scheduled EDR Contact: 09/12/2022 Data Release Frequency: Varies

NPDES: NPDES Permits Listing

A listing of NPDES permits, including stormwater.

Date of Government Version: 02/07/2022 Date Data Arrived at EDR: 02/08/2022 Date Made Active in Reports: 05/05/2022

Number of Days to Update: 86

Source: State Water Resources Control Board

Telephone: 916-445-9379 Last EDR Contact: 05/09/2022

Next Scheduled EDR Contact: 08/22/2022 Data Release Frequency: Quarterly

PEST LIC: Pesticide Regulation Licenses Listing

A listing of licenses and certificates issued by the Department of Pesticide Regulation. The DPR issues licenses and/or certificates to: Persons and businesses that apply or sell pesticides; Pest control dealers and brokers; Persons who advise on agricultural pesticide applications.

Date of Government Version: 02/28/2022 Date Data Arrived at EDR: 02/28/2022 Date Made Active in Reports: 05/25/2022

Number of Days to Update: 86

Source: Department of Pesticide Regulation

Telephone: 916-445-4038 Last EDR Contact: 05/31/2022

Next Scheduled EDR Contact: 09/12/2022 Data Release Frequency: Quarterly

PROC: Certified Processors Database A listing of certified processors.

> Date of Government Version: 03/07/2022 Date Data Arrived at EDR: 03/08/2022 Date Made Active in Reports: 06/02/2022

Number of Days to Update: 86

Source: Department of Conservation

Telephone: 916-323-3836 Last EDR Contact: 06/07/2022

Next Scheduled EDR Contact: 09/19/2022 Data Release Frequency: Quarterly

NOTIFY 65: Proposition 65 Records

Listings of all Proposition 65 incidents reported to counties by the State Water Resources Control Board and the Regional Water Quality Control Board. This database is no longer updated by the reporting agency.

Date of Government Version: 03/11/2022 Date Data Arrived at EDR: 03/15/2022 Date Made Active in Reports: 06/08/2022

Number of Days to Update: 85

Source: State Water Resources Control Board

Telephone: 916-445-3846 Last EDR Contact: 06/09/2022

Next Scheduled EDR Contact: 09/26/2022 Data Release Frequency: No Update Planned

UIC: UIC Listing

A listing of wells identified as underground injection wells, in the California Oil and Gas Wells database.

Date of Government Version: 03/07/2022 Date Data Arrived at EDR: 03/08/2022 Date Made Active in Reports: 06/02/2022

Number of Days to Update: 86

Source: Deaprtment of Conservation

Telephone: 916-445-2408 Last EDR Contact: 06/07/2022

Next Scheduled EDR Contact: 09/19/2022 Data Release Frequency: Varies

UIC GEO: Underground Injection Control Sites (GEOTRACKER)

Underground control injection sites

Date of Government Version: 05/23/2022 Date Data Arrived at EDR: 05/23/2022 Date Made Active in Reports: 06/02/2022

Number of Days to Update: 10

Source: State Water Resource Control Board

Telephone: 866-480-1028 Last EDR Contact: 05/23/2022

Next Scheduled EDR Contact: 09/19/2022

Data Release Frequency: Varies

WASTEWATER PITS: Oil Wastewater Pits Listing

Water officials discovered that oil producers have been dumping chemical-laden wastewater into hundreds of unlined pits that are operating without proper permits. Inspections completed by the Central Valley Regional Water Quality Control Board revealed the existence of previously unidentified waste sites. The water boards review found that more than one-third of the region's active disposal pits are operating without permission.

Date of Government Version: 02/11/2021 Date Data Arrived at EDR: 07/01/2021 Date Made Active in Reports: 09/29/2021

Number of Days to Update: 90

Source: RWQCB, Central Valley Region

Telephone: 559-445-5577 Last EDR Contact: 04/08/2022

Next Scheduled EDR Contact: 07/18/2022

Data Release Frequency: Varies

WDS: Waste Discharge System

Sites which have been issued waste discharge requirements.

Date of Government Version: 06/19/2007 Date Data Arrived at EDR: 06/20/2007 Date Made Active in Reports: 06/29/2007

Number of Days to Update: 9

Source: State Water Resources Control Board

Telephone: 916-341-5227 Last EDR Contact: 05/12/2022

Next Scheduled EDR Contact: 08/29/2022 Data Release Frequency: No Update Planned

WIP: Well Investigation Program Case List

Well Investigation Program case in the San Gabriel and San Fernando Valley area.

Date of Government Version: 07/03/2009 Date Data Arrived at EDR: 07/21/2009 Date Made Active in Reports: 08/03/2009

Number of Days to Update: 13

Source: Los Angeles Water Quality Control Board

Telephone: 213-576-6726 Last EDR Contact: 03/16/2022

Next Scheduled EDR Contact: 07/04/2022 Data Release Frequency: No Update Planned

MILITARY PRIV SITES: Military Privatized Sites (GEOTRACKER)

Military privatized sites

Date of Government Version: 05/23/2022 Date Data Arrived at EDR: 05/23/2022 Date Made Active in Reports: 06/02/2022

Number of Days to Update: 10

Source: State Water Resources Control Board

Telephone: 866-480-1028 Last EDR Contact: 05/23/2022

Next Scheduled EDR Contact: 09/19/2022

Data Release Frequency: Varies

PROJECT: Project Sites (GEOTRACKER)

Projects sites

Date of Government Version: 05/23/2022 Date Data Arrived at EDR: 05/23/2022 Date Made Active in Reports: 06/02/2022

Number of Days to Update: 10

Source: State Water Resources Control Board

Telephone: 866-480-1028 Last EDR Contact: 05/23/2022

Next Scheduled EDR Contact: 09/19/2022 Data Release Frequency: Varies

### WDR: Waste Discharge Requirements Listing

In general, the Waste Discharge Requirements (WDRs) Program (sometimes also referred to as the "Non Chapter 15 (Non 15) Program") regulates point discharges that are exempt pursuant to Subsection 20090 of Title 27 and not subject to the Federal Water Pollution Control Act. Exemptions from Title 27 may be granted for nine categories of discharges (e.g., sewage, wastewater, etc.) that meet, and continue to meet, the preconditions listed for each specific exemption. The scope of the WDRs Program also includes the discharge of wastes classified as inert, pursuant to section 20230 of Title 27.

Date of Government Version: 03/07/2022 Date Data Arrived at EDR: 03/08/2022 Date Made Active in Reports: 06/03/2022

Number of Days to Update: 87

Source: State Water Resources Control Board

Telephone: 916-341-5810 Last EDR Contact: 06/07/2022

Next Scheduled EDR Contact: 09/19/2022 Data Release Frequency: Quarterly

### CIWQS: California Integrated Water Quality System

The California Integrated Water Quality System (CIWQS) is a computer system used by the State and Regional Water Quality Control Boards to track information about places of environmental interest, manage permits and other orders, track inspections, and manage violations and enforcement activities.

Date of Government Version: 02/28/2022 Date Data Arrived at EDR: 02/28/2022 Date Made Active in Reports: 05/25/2022

Number of Days to Update: 86

Source: State Water Resources Control Board

Telephone: 866-794-4977 Last EDR Contact: 05/31/2022

Next Scheduled EDR Contact: 09/12/2022

Data Release Frequency: Varies

### CERS: CalEPA Regulated Site Portal Data

The CalEPA Regulated Site Portal database combines data about environmentally regulated sites and facilities in California into a single database. It combines data from a variety of state and federal databases, and provides an overview of regulated activities across the spectrum of environmental programs for any given location in California. These activities include hazardous materials and waste, state and federal cleanups, impacted ground and surface waters, and toxic materials

Date of Government Version: 01/18/2022 Date Data Arrived at EDR: 01/19/2022 Date Made Active in Reports: 04/08/2022

Number of Days to Update: 79

Source: California Environmental Protection Agency

Telephone: 916-323-2514 Last EDR Contact: 04/19/2022

Next Scheduled EDR Contact: 08/01/2022 Data Release Frequency: Varies

### NON-CASE INFO: Non-Case Information Sites (GEOTRACKER)

Non-Case Information sites

Date of Government Version: 05/23/2022 Date Data Arrived at EDR: 05/23/2022 Date Made Active in Reports: 06/02/2022

Number of Days to Update: 10

Source: State Water Resources Control Board

Telephone: 866-480-1028 Last EDR Contact: 05/23/2022

Next Scheduled EDR Contact: 09/19/2022 Data Release Frequency: Varies

### OTHER OIL GAS: Other Oil & Gas Projects Sites (GEOTRACKER)

Other Oil & Gas Projects sites

Date of Government Version: 05/23/2022 Date Data Arrived at EDR: 05/23/2022 Date Made Active in Reports: 06/02/2022

Number of Days to Update: 10

Source: State Water Resources Control Board

Telephone: 866-480-1028 Last EDR Contact: 05/23/2022

Next Scheduled EDR Contact: 09/19/2022

Data Release Frequency: Varies

PROD WATER PONDS: Produced Water Ponds Sites (GEOTRACKER)

Produced water ponds sites

Date of Government Version: 05/23/2022 Date Data Arrived at EDR: 05/23/2022 Date Made Active in Reports: 06/02/2022

Number of Days to Update: 10

Source: State Water Resources Control Board

Telephone: 866-480-1028 Last EDR Contact: 05/23/2022

Next Scheduled EDR Contact: 09/19/2022 Data Release Frequency: Varies

SAMPLING POINT: Sampling Point? Public Sites (GEOTRACKER)

Sampling point - public sites

Date of Government Version: 05/23/2022 Date Data Arrived at EDR: 05/23/2022 Date Made Active in Reports: 06/02/2022

Number of Days to Update: 10

Source: State Water Resources Control Board

Telephone: 866-480-1028 Last EDR Contact: 05/23/2022

Next Scheduled EDR Contact: 09/19/2022

Data Release Frequency: Varies

WELL STIM PROJ: Well Stimulation Project (GEOTRACKER)

Includes areas of groundwater monitoring plans, a depiction of the monitoring network, and the facilities, boundaries, and subsurface characteristics of the oilfield and the features (oil and gas wells, produced water ponds, UIC

wells, water supply wells, etc?) being monitored

Date of Government Version: 05/23/2022 Date Data Arrived at EDR: 05/23/2022 Date Made Active in Reports: 06/02/2022

Number of Days to Update: 10

Source: State Water Resources Control Board

Telephone: 866-480-1028 Last EDR Contact: 05/23/2022

Next Scheduled EDR Contact: 09/19/2022

Data Release Frequency: Varies

PCS ENF: Enforcement data

No description is available for this data

Date of Government Version: 12/31/2014 Date Data Arrived at EDR: 02/05/2015 Date Made Active in Reports: 03/06/2015

Number of Days to Update: 29

Source: EPA

Telephone: 202-564-2497 Last EDR Contact: 03/31/2022

Next Scheduled EDR Contact: 07/18/2022

Data Release Frequency: Varies

HWTS: Hazardous Waste Tracking System

DTSC maintains the Hazardous Waste Tracking System that stores ID number information since the early 1980s and manifest data since 1993. The system collects both manifest copies from the generator and destination facility.

Date of Government Version: 04/05/2022 Date Data Arrived at EDR: 04/05/2022 Date Made Active in Reports: 04/26/2022

Number of Days to Update: 21

Source: Department of Toxic Substances Control

Telephone: 916-324-2444 Last EDR Contact: 04/05/2022

Next Scheduled EDR Contact: 07/18/2022 Data Release Frequency: Varies

MINES MRDS: Mineral Resources Data System

Mineral Resources Data System

Date of Government Version: 04/06/2018 Date Data Arrived at EDR: 10/21/2019 Date Made Active in Reports: 10/24/2019

Number of Days to Update: 3

Source: USGS

Telephone: 703-648-6533 Last EDR Contact: 05/27/2022

Next Scheduled EDR Contact: 09/05/2022 Data Release Frequency: Varies

PCS: Permit Compliance System

PCS is a computerized management information system that contains data on National Pollutant Discharge Elimination System (NPDES) permit holding facilities. PCS tracks the permit, compliance, and enforcement status of NPDES facilities.

Date of Government Version: 07/14/2011 Date Data Arrived at EDR: 08/05/2011 Date Made Active in Reports: 09/29/2011

Number of Days to Update: 55

Source: EPA, Office of Water Telephone: 202-564-2496 Last EDR Contact: 03/31/2022

Next Scheduled EDR Contact: 07/18/2022 Data Release Frequency: Semi-Annually

PCS INACTIVE: Listing of Inactive PCS Permits

An inactive permit is a facility that has shut down or is no longer discharging.

Date of Government Version: 11/05/2014 Date Data Arrived at EDR: 01/06/2015 Date Made Active in Reports: 05/06/2015

Number of Days to Update: 120

Telephone: 202-564-2496 Last EDR Contact: 03/31/2022

Source: EPA

Next Scheduled EDR Contact: 07/18/2022 Data Release Frequency: Semi-Annually

### **EDR HIGH RISK HISTORICAL RECORDS**

#### **EDR Exclusive Records**

### EDR MGP: EDR Proprietary Manufactured Gas Plants

The EDR Proprietary Manufactured Gas Plant Database includes records of coal gas plants (manufactured gas plants) compiled by EDR's researchers. Manufactured gas sites were used in the United States from the 1800's to 1950's to produce a gas that could be distributed and used as fuel. These plants used whale oil, rosin, coal, or a mixture of coal, oil, and water that also produced a significant amount of waste. Many of the byproducts of the gas production, such as coal tar (oily waste containing volatile and non-volatile chemicals), sludges, oils and other compounds are potentially hazardous to human health and the environment. The byproduct from this process was frequently disposed of directly at the plant site and can remain or spread slowly, serving as a continuous source of soil and groundwater contamination.

Date of Government Version: N/A Date Data Arrived at EDR: N/A Date Made Active in Reports: N/A Number of Days to Update: N/A

Source: EDR. Inc. Telephone: N/A Last EDR Contact: N/A

Next Scheduled EDR Contact: N/A

Data Release Frequency: No Update Planned

### EDR Hist Auto: EDR Exclusive Historical Auto Stations

EDR has searched selected national collections of business directories and has collected listings of potential gas station/filling station/service station sites that were available to EDR researchers. EDR's review was limited to those categories of sources that might, in EDR's opinion, include gas station/filling station/service station establishments. The categories reviewed included, but were not limited to gas, gas station, gasoline station, filling station, auto, automobile repair, auto service station, service station, etc. This database falls within a category of information EDR classifies as "High Risk Historical Records", or HRHR. EDR's HRHR effort presents unique and sometimes proprietary data about past sites and operations that typically create environmental concerns, but may not show up in current government records searches.

Date of Government Version: N/A Date Data Arrived at EDR: N/A Date Made Active in Reports: N/A

Number of Days to Update: N/A

Source: EDR, Inc. Telephone: N/A Last EDR Contact: N/A

Next Scheduled EDR Contact: N/A Data Release Frequency: Varies

#### EDR Hist Cleaner: EDR Exclusive Historical Cleaners

EDR has searched selected national collections of business directories and has collected listings of potential dry cleaner sites that were available to EDR researchers. EDR's review was limited to those categories of sources that might, in EDR's opinion, include dry cleaning establishments. The categories reviewed included, but were not limited to dry cleaners, cleaners, laundry, laundromat, cleaning/laundry, wash & dry etc. This database falls within a category of information EDR classifies as "High Risk Historical Records", or HRHR. EDR's HRHR effort presents unique and sometimes proprietary data about past sites and operations that typically create environmental concerns, but may not show up in current government records searches.

Date of Government Version: N/A
Date Data Arrived at EDR: N/A
Date Made Active in Reports: N/A
Number of Days to Update: N/A

Source: EDR, Inc.
Telephone: N/A
Last EDR Contact: N/A

Next Scheduled EDR Contact: N/A Data Release Frequency: Varies

#### **EDR RECOVERED GOVERNMENT ARCHIVES**

### Exclusive Recovered Govt. Archives

RGA LF: Recovered Government Archive Solid Waste Facilities List

The EDR Recovered Government Archive Landfill database provides a list of landfills derived from historical databases and includes many records that no longer appear in current government lists. Compiled from Records formerly available from the Department of Resources Recycling and Recovery in California.

Date of Government Version: N/A
Date Data Arrived at EDR: 07/01/2013
Date Made Active in Reports: 01/13/2014
Number of Days to Update: 196

Source: Department of Resources Recycling and Recovery Telephone: N/A

Last EDR Contact: 06/01/2012 Next Scheduled EDR Contact: N/A Data Release Frequency: Varies

RGA LUST: Recovered Government Archive Leaking Underground Storage Tank

The EDR Recovered Government Archive Leaking Underground Storage Tank database provides a list of LUST incidents derived from historical databases and includes many records that no longer appear in current government lists. Compiled from Records formerly available from the State Water Resources Control Board in California.

Date of Government Version: N/A
Date Data Arrived at EDR: 07/01/2013
Date Made Active in Reports: 12/30/2013
Number of Days to Update: 182

Source: State Water Resources Control Board Telephone: N/A

Last EDR Contact: 06/01/2012 Next Scheduled EDR Contact: N/A Data Release Frequency: Varies

### **COUNTY RECORDS**

### ALAMEDA COUNTY:

CS ALAMEDA: Contaminated Sites

A listing of contaminated sites overseen by the Toxic Release Program (oil and groundwater contamination from chemical releases and spills) and the Leaking Underground Storage Tank Program (soil and ground water contamination from leaking petroleum USTs).

Date of Government Version: 01/09/2019 Date Data Arrived at EDR: 01/11/2019 Date Made Active in Reports: 03/05/2019

Source: Alameda County Environmental Health Services

Source: Alameda County Environmental Health Services

Telephone: 510-567-6700 Last EDR Contact: 03/31/2022

Number of Days to Update: 53 Next Scheduled EDR Contact: 07/18/2022
Data Release Frequency: Semi-Annually

UST ALAMEDA: Underground Tanks

Underground storage tank sites located in Alameda county.

Date of Government Version: 12/28/2021 Date Data Arrived at EDR: 12/28/2021 Date Made Active in Reports: 03/18/2022

Telephone: 510-567-6700 Last EDR Contact: 04/28/2022

Next Scheduled EDR Contact: 07/18/2022 Data Release Frequency: Semi-Annually

Number of Days to Update: 80

AMADOR COUNTY:

CUPA AMADOR: CUPA Facility List

Cupa Facility List

Date of Government Version: 02/04/2022 Date Data Arrived at EDR: 02/04/2022 Date Made Active in Reports: 05/02/2022

Number of Days to Update: 87

Source: Amador County Environmental Health

Telephone: 209-223-6439 Last EDR Contact: 05/12/2022

Next Scheduled EDR Contact: 08/15/2022

Data Release Frequency: Varies

#### **BUTTE COUNTY:**

CUPA BUTTE: CUPA Facility Listing

Cupa facility list.

Date of Government Version: 04/21/2017 Date Data Arrived at EDR: 04/25/2017 Date Made Active in Reports: 08/09/2017

Number of Days to Update: 106

Source: Public Health Department Telephone: 530-538-7149 Last EDR Contact: 03/31/2022

Next Scheduled EDR Contact: 07/18/2022 Data Release Frequency: No Update Planned

#### CALVERAS COUNTY:

CUPA CALVERAS: CUPA Facility Listing

Cupa Facility Listing

Date of Government Version: 03/17/2022 Date Data Arrived at EDR: 03/18/2022 Date Made Active in Reports: 06/08/2022

Number of Days to Update: 82

Source: Calveras County Environmental Health

Telephone: 209-754-6399 Last EDR Contact: 03/17/2022

Next Scheduled EDR Contact: 07/04/2022 Data Release Frequency: Quarterly

#### COLUSA COUNTY:

CUPA COLUSA: CUPA Facility List

Cupa facility list.

Date of Government Version: 04/06/2020 Date Data Arrived at EDR: 04/23/2020 Date Made Active in Reports: 07/10/2020

Number of Days to Update: 78

Source: Health & Human Services Telephone: 530-458-0396 Last EDR Contact: 04/28/2022

Next Scheduled EDR Contact: 08/15/2022 Data Release Frequency: Semi-Annually

### CONTRA COSTA COUNTY:

SL CONTRA COSTA: Site List

List includes sites from the underground tank, hazardous waste generator and business plan/2185 programs.

Date of Government Version: 01/24/2022 Date Data Arrived at EDR: 01/25/2022 Date Made Active in Reports: 04/14/2022

Number of Days to Update: 79

Source: Contra Costa Health Services Department

Telephone: 925-646-2286 Last EDR Contact: 04/21/2022

Next Scheduled EDR Contact: 08/08/2022 Data Release Frequency: Semi-Annually

## DEL NORTE COUNTY:

CUPA DEL NORTE: CUPA Facility List

Cupa Facility list

Date of Government Version: 01/10/2022 Date Data Arrived at EDR: 01/26/2022 Date Made Active in Reports: 04/14/2022

Number of Days to Update: 78

Source: Del Norte County Environmental Health Division

Telephone: 707-465-0426 Last EDR Contact: 05/04/2022

Next Scheduled EDR Contact: 08/08/2022

Data Release Frequency: Varies

#### EL DORADO COUNTY:

CUPA EL DORADO: CUPA Facility List

CUPA facility list.

Date of Government Version: 02/16/2022 Date Data Arrived at EDR: 02/17/2022 Date Made Active in Reports: 05/10/2022

Number of Days to Update: 82

Source: El Dorado County Environmental Management Department

Telephone: 530-621-6623 Last EDR Contact: 06/02/2022

Next Scheduled EDR Contact: 08/08/2022

Data Release Frequency: Varies

#### FRESNO COUNTY:

CUPA FRESNO: CUPA Resources List

Certified Unified Program Agency. CUPA's are responsible for implementing a unified hazardous materials and hazardous waste management regulatory program. The agency provides oversight of businesses that deal with hazardous materials, operate underground storage tanks or aboveground storage tanks.

Date of Government Version: 06/28/2021 Date Data Arrived at EDR: 12/21/2021 Date Made Active in Reports: 03/03/2022

Number of Days to Update: 72

Source: Dept. of Community Health Telephone: 559-445-3271 Last EDR Contact: 03/31/2022

Next Scheduled EDR Contact: 07/11/2022 Data Release Frequency: Semi-Annually

## GLENN COUNTY:

CUPA GLENN: CUPA Facility List

Cupa facility list

Date of Government Version: 01/22/2018 Date Data Arrived at EDR: 01/24/2018 Date Made Active in Reports: 03/14/2018

Number of Days to Update: 49

Source: Glenn County Air Pollution Control District

Telephone: 830-934-6500 Last EDR Contact: 04/14/2022

Next Scheduled EDR Contact: 08/01/2022 Data Release Frequency: No Update Planned

### **HUMBOLDT COUNTY:**

CUPA HUMBOLDT: CUPA Facility List

CUPA facility list.

Date of Government Version: 08/12/2021 Date Data Arrived at EDR: 08/12/2021 Date Made Active in Reports: 11/08/2021

Number of Days to Update: 88

Source: Humboldt County Environmental Health

Telephone: N/A

Last EDR Contact: 05/12/2022

Next Scheduled EDR Contact: 08/29/2022 Data Release Frequency: Semi-Annually

### IMPERIAL COUNTY:

CUPA IMPERIAL: CUPA Facility List

Cupa facility list.

Date of Government Version: 01/13/2022 Date Data Arrived at EDR: 01/14/2022 Date Made Active in Reports: 04/06/2022

Number of Days to Update: 82

Source: San Diego Border Field Office

Telephone: 760-339-2777 Last EDR Contact: 04/18/2022

Next Scheduled EDR Contact: 08/01/2022

Data Release Frequency: Varies

#### INYO COUNTY:

CUPA INYO: CUPA Facility List

Cupa facility list.

Date of Government Version: 04/02/2018 Date Data Arrived at EDR: 04/03/2018 Date Made Active in Reports: 06/14/2018

Number of Days to Update: 72

Source: Inyo County Environmental Health Services

Telephone: 760-878-0238 Last EDR Contact: 05/12/2022

Next Scheduled EDR Contact: 08/29/2022

Data Release Frequency: Varies

#### KERN COUNTY:

CUPA KERN: CUPA Facility List

A listing of sites included in the Kern County Hazardous Material Business Plan.

Date of Government Version: 02/10/2022 Date Data Arrived at EDR: 02/11/2022 Date Made Active in Reports: 05/04/2022

Number of Days to Update: 82

Source: Kern County Public Health Telephone: 661-321-3000 Last EDR Contact: 04/28/2022

Next Scheduled EDR Contact: 08/15/2022 Data Release Frequency: Varies

UST KERN: Underground Storage Tank Sites & Tank Listing

Kern County Sites and Tanks Listing.

Date of Government Version: 02/10/2022 Date Data Arrived at EDR: 02/11/2022 Date Made Active in Reports: 05/04/2022

Number of Days to Update: 82

Source: Kern County Environment Health Services Department

Telephone: 661-862-8700 Last EDR Contact: 04/28/2022

Next Scheduled EDR Contact: 08/15/2022 Data Release Frequency: Quarterly

### KINGS COUNTY:

CUPA KINGS: CUPA Facility List

A listing of sites included in the county's Certified Unified Program Agency database. California's Secretary for Environmental Protection established the unified hazardous materials and hazardous waste regulatory program as required by chapter 6.11 of the California Health and Safety Code. The Unified Program consolidates the administration, permits, inspections, and enforcement activities.

Date of Government Version: 12/03/2020 Date Data Arrived at EDR: 01/26/2021 Date Made Active in Reports: 04/14/2021

Number of Days to Update: 78

Source: Kings County Department of Public Health

Telephone: 559-584-1411 Last EDR Contact: 05/25/2022

Next Scheduled EDR Contact: 08/29/2022

Data Release Frequency: Varies

## LAKE COUNTY:

CUPA LAKE: CUPA Facility List

Cupa facility list

Date of Government Version: 02/10/2022 Date Data Arrived at EDR: 02/11/2022 Date Made Active in Reports: 05/04/2022

Number of Days to Update: 82

Source: Lake County Environmental Health

Telephone: 707-263-1164 Last EDR Contact: 04/11/2022

Next Scheduled EDR Contact: 07/25/2022 Data Release Frequency: Varies

LASSEN COUNTY:

CUPA LASSEN: CUPA Facility List

Cupa facility list

Date of Government Version: 07/31/2020 Date Data Arrived at EDR: 08/21/2020 Date Made Active in Reports: 11/09/2020

Number of Days to Update: 80

Source: Lassen County Environmental Health

Telephone: 530-251-8528 Last EDR Contact: 04/14/2022

Next Scheduled EDR Contact: 08/01/2022

Data Release Frequency: Varies

LOS ANGELES COUNTY:

AOCONCERN: Key Areas of Concerns in Los Angeles County

San Gabriel Valley areas where VOC contamination is at or above the MCL as designated by region 9 EPA office. Date of Government Version: 3/30/2009 Exide Site area is a cleanup plan of lead-impacted soil surrounding the former

Exide Facility as designated by the DTSC. Date of Government Version: 7/17/2017

Date of Government Version: 03/30/2009 Date Data Arrived at EDR: 03/31/2009 Date Made Active in Reports: 10/23/2009

Number of Days to Update: 206

Source: N/A Telephone: N/A

Last EDR Contact: 06/09/2022

Next Scheduled EDR Contact: 09/26/2022 Data Release Frequency: No Update Planned

HMS LOS ANGELES: HMS: Street Number List

Industrial Waste and Underground Storage Tank Sites.

Date of Government Version: 04/04/2022 Date Data Arrived at EDR: 04/05/2022 Date Made Active in Reports: 04/13/2022

Number of Days to Update: 8

Source: Department of Public Works

Telephone: 626-458-3517 Last EDR Contact: 04/04/2022

Next Scheduled EDR Contact: 07/18/2022 Data Release Frequency: Semi-Annually

LF LOS ANGELES: List of Solid Waste Facilities Solid Waste Facilities in Los Angeles County.

> Date of Government Version: 01/10/2022 Date Data Arrived at EDR: 01/11/2022 Date Made Active in Reports: 04/04/2022

Number of Days to Update: 83

Source: La County Department of Public Works

Telephone: 818-458-5185 Last EDR Contact: 04/12/2022

Next Scheduled EDR Contact: 07/25/2022

Data Release Frequency: Varies

LF LOS ANGELES CITY: City of Los Angeles Landfills

Landfills owned and maintained by the City of Los Angeles.

Date of Government Version: 01/01/2022 Date Data Arrived at EDR: 01/21/2022 Date Made Active in Reports: 04/11/2022

Number of Days to Update: 80

Source: Engineering & Construction Division

Telephone: 213-473-7869 Last EDR Contact: 04/08/2022

Next Scheduled EDR Contact: 07/25/2022

Data Release Frequency: Varies

#### LOS ANGELES AST: Active & Inactive AST Inventory

A listing of active & inactive above ground petroleum storage tank site locations, located in the City of Los Angeles.

Date of Government Version: 06/01/2019 Date Data Arrived at EDR: 06/25/2019 Date Made Active in Reports: 08/22/2019

Number of Days to Update: 58

Source: Los Angeles Fire Department

Telephone: 213-978-3800 Last EDR Contact: 03/23/2022

Next Scheduled EDR Contact: 07/04/2022 Data Release Frequency: Varies

#### LOS ANGELES CO LF METHANE: Methane Producing Landfills

This data was created on April 30, 2012 to represent known disposal sites in Los Angeles County that may produce and emanate methane gas. The shapefile contains disposal sites within Los Angeles County that once accepted degradable refuse material. Information used to create this data was extracted from a landfill survey performed by County Engineers (Major Waste System Map, 1973) as well as historical records from CalRecycle, Regional Water Quality Control Board, and Los Angeles County Department of Public Health

Date of Government Version: 01/10/2022 Date Data Arrived at EDR: 01/12/2022 Date Made Active in Reports: 04/04/2022

Number of Days to Update: 82

Source: Los Angeles County Department of Public Works

Telephone: 626-458-6973 Last EDR Contact: 04/13/2022

Next Scheduled EDR Contact: 07/25/2022 Data Release Frequency: No Update Planned

### LOS ANGELES HM: Active & Inactive Hazardous Materials Inventory

A listing of active & inactive hazardous materials facility locations, located in the City of Los Angeles.

Date of Government Version: 04/19/2021 Date Data Arrived at EDR: 06/17/2021 Date Made Active in Reports: 06/28/2021

Number of Days to Update: 11

Source: Los Angeles Fire Department

Telephone: 213-978-3800 Last EDR Contact: 03/21/2022

Next Scheduled EDR Contact: 07/04/2022 Data Release Frequency: Varies

### LOS ANGELES UST: Active & Inactive UST Inventory

A listing of active & inactive underground storage tank site locations and underground storage tank historical sites, located in the City of Los Angeles.

Date of Government Version: 04/19/2021 Date Data Arrived at EDR: 06/17/2021 Date Made Active in Reports: 09/14/2021

Number of Days to Update: 89

Source: Los Angeles Fire Department

Telephone: 213-978-3800 Last EDR Contact: 03/21/2022

Next Scheduled EDR Contact: 07/04/2022

Data Release Frequency: Varies

## SITE MIT LOS ANGELES: Site Mitigation List

Industrial sites that have had some sort of spill or complaint.

Date of Government Version: 05/26/2021 Date Data Arrived at EDR: 07/09/2021 Date Made Active in Reports: 09/29/2021

Number of Days to Update: 82

Source: Community Health Services

Telephone: 323-890-7806 Last EDR Contact: 04/14/2022

Next Scheduled EDR Contact: 07/25/2022 Data Release Frequency: Annually

### UST EL SEGUNDO: City of El Segundo Underground Storage Tank

Underground storage tank sites located in El Segundo city.

Date of Government Version: 01/21/2017 Date Data Arrived at EDR: 04/19/2017 Date Made Active in Reports: 05/10/2017

Number of Days to Update: 21

Source: City of El Segundo Fire Department

Telephone: 310-524-2236 Last EDR Contact: 04/08/2022

Next Scheduled EDR Contact: 07/25/2022 Data Release Frequency: No Update Planned

UST LONG BEACH: City of Long Beach Underground Storage Tank
Underground storage tank sites located in the city of Long Beach.

Date of Government Version: 04/22/2019 Date Data Arrived at EDR: 04/23/2019 Date Made Active in Reports: 06/27/2019

Number of Days to Update: 65

Source: City of Long Beach Fire Department

Telephone: 562-570-2563 Last EDR Contact: 04/14/2022

Next Scheduled EDR Contact: 08/01/2022 Data Release Frequency: Varies

UST TORRANCE: City of Torrance Underground Storage Tank
Underground storage tank sites located in the city of Torrance.

Date of Government Version: 02/02/2021 Date Data Arrived at EDR: 04/28/2021 Date Made Active in Reports: 07/13/2021

Number of Days to Update: 76

Source: City of Torrance Fire Department

Telephone: 310-618-2973 Last EDR Contact: 04/18/2022

Next Scheduled EDR Contact: 08/01/2022 Data Release Frequency: Semi-Annually

### MADERA COUNTY:

CUPA MADERA: CUPA Facility List

A listing of sites included in the county's Certified Unified Program Agency database. California's Secretary for Environmental Protection established the unified hazardous materials and hazardous waste regulatory program as required by chapter 6.11 of the California Health and Safety Code. The Unified Program consolidates the administration, permits, inspections, and enforcement activities.

Date of Government Version: 08/10/2020 Date Data Arrived at EDR: 08/12/2020 Date Made Active in Reports: 10/23/2020

Number of Days to Update: 72

Source: Madera County Environmental Health

Telephone: 559-675-7823 Last EDR Contact: 05/12/2022

Next Scheduled EDR Contact: 08/29/2022

Data Release Frequency: Varies

#### MARIN COUNTY:

UST MARIN: Underground Storage Tank Sites Currently permitted USTs in Marin County.

> Date of Government Version: 09/26/2018 Date Data Arrived at EDR: 10/04/2018 Date Made Active in Reports: 11/02/2018

Number of Days to Update: 29

Source: Public Works Department Waste Management

Telephone: 415-473-6647 Last EDR Contact: 03/23/2022

Next Scheduled EDR Contact: 07/11/2022 Data Release Frequency: Semi-Annually

### MENDOCINO COUNTY:

UST MENDOCINO: Mendocino County UST Database

A listing of underground storage tank locations in Mendocino County.

Date of Government Version: 09/22/2021 Date Data Arrived at EDR: 11/18/2021 Date Made Active in Reports: 11/22/2021

Number of Days to Update: 4

Source: Department of Public Health

Telephone: 707-463-4466 Last EDR Contact: 05/19/2022

Next Scheduled EDR Contact: 09/05/2022 Data Release Frequency: Annually

## MERCED COUNTY:

CUPA MERCED: CUPA Facility List

CUPA facility list.

Date of Government Version: 02/15/2022 Date Data Arrived at EDR: 02/17/2022 Date Made Active in Reports: 05/11/2022

Number of Days to Update: 83

Source: Merced County Environmental Health

Telephone: 209-381-1094 Last EDR Contact: 06/09/2022

Next Scheduled EDR Contact: 08/29/2022

Data Release Frequency: Varies

#### MONO COUNTY:

CUPA MONO: CUPA Facility List

**CUPA Facility List** 

Date of Government Version: 02/22/2021 Date Data Arrived at EDR: 03/02/2021 Date Made Active in Reports: 05/19/2021

Number of Days to Update: 78

Source: Mono County Health Department

Telephone: 760-932-5580 Last EDR Contact: 05/19/2022

Next Scheduled EDR Contact: 09/05/2022

Data Release Frequency: Varies

#### MONTEREY COUNTY:

CUPA MONTEREY: CUPA Facility Listing

CUPA Program listing from the Environmental Health Division.

Date of Government Version: 10/04/2021 Date Data Arrived at EDR: 10/06/2021 Date Made Active in Reports: 12/29/2021

Number of Days to Update: 84

Source: Monterey County Health Department

Telephone: 831-796-1297 Last EDR Contact: 04/04/2022

Next Scheduled EDR Contact: 07/11/2022

Data Release Frequency: Varies

#### NAPA COUNTY:

LUST NAPA: Sites With Reported Contamination

A listing of leaking underground storage tank sites located in Napa county.

Date of Government Version: 01/09/2017 Date Data Arrived at EDR: 01/11/2017 Date Made Active in Reports: 03/02/2017

Number of Days to Update: 50

Source: Napa County Department of Environmental Management

Telephone: 707-253-4269 Last EDR Contact: 05/19/2022

Next Scheduled EDR Contact: 09/05/2022 Data Release Frequency: No Update Planned

UST NAPA: Closed and Operating Underground Storage Tank Sites Underground storage tank sites located in Napa county.

Date of Government Version: 09/05/2019 Date Data Arrived at EDR: 09/09/2019 Date Made Active in Reports: 10/31/2019

Number of Days to Update: 52

Source: Napa County Department of Environmental Management

Telephone: 707-253-4269 Last EDR Contact: 05/19/2022

Next Scheduled EDR Contact: 09/05/2022 Data Release Frequency: No Update Planned

### **NEVADA COUNTY:**

CUPA NEVADA: CUPA Facility List CUPA facility list.

Date of Government Version: 01/25/2022 Date Data Arrived at EDR: 01/26/2022 Date Made Active in Reports: 04/14/2022

Number of Days to Update: 78

Source: Community Development Agency

Telephone: 530-265-1467 Last EDR Contact: 04/21/2022

Next Scheduled EDR Contact: 08/08/2022 Data Release Frequency: Varies

### **ORANGE COUNTY:**

IND\_SITE ORANGE: List of Industrial Site Cleanups

Petroleum and non-petroleum spills.

Date of Government Version: 01/14/2022 Date Data Arrived at EDR: 02/03/2022 Date Made Active in Reports: 04/14/2022

Number of Days to Update: 70

Source: Health Care Agency Telephone: 714-834-3446 Last EDR Contact: 05/02/2022

Next Scheduled EDR Contact: 08/15/2022 Data Release Frequency: Annually

LUST ORANGE: List of Underground Storage Tank Cleanups Orange County Underground Storage Tank Cleanups (LUST).

Date of Government Version: 01/14/2022 Date Data Arrived at EDR: 02/04/2022 Date Made Active in Reports: 05/02/2022

Number of Days to Update: 87

Source: Health Care Agency Telephone: 714-834-3446 Last EDR Contact: 05/02/2022

Next Scheduled EDR Contact: 08/15/2022 Data Release Frequency: Quarterly

UST ORANGE: List of Underground Storage Tank Facilities
Orange County Underground Storage Tank Facilities (UST).

Date of Government Version: 01/14/2022 Date Data Arrived at EDR: 02/01/2022 Date Made Active in Reports: 04/18/2022

Number of Days to Update: 76

Source: Health Care Agency Telephone: 714-834-3446 Last EDR Contact: 05/03/2022

Next Scheduled EDR Contact: 08/15/2022 Data Release Frequency: Quarterly

### PLACER COUNTY:

MS PLACER: Master List of Facilities

List includes aboveground tanks, underground tanks and cleanup sites.

Date of Government Version: 05/25/2022 Date Data Arrived at EDR: 05/26/2022 Date Made Active in Reports: 06/01/2022

Number of Days to Update: 6

Source: Placer County Health and Human Services

Telephone: 530-745-2363 Last EDR Contact: 05/25/2022

Next Scheduled EDR Contact: 09/12/2022 Data Release Frequency: Semi-Annually

### PLUMAS COUNTY:

CUPA PLUMAS: CUPA Facility List

Plumas County CUPA Program facilities.

Date of Government Version: 03/31/2019 Date Data Arrived at EDR: 04/23/2019 Date Made Active in Reports: 06/26/2019

Number of Days to Update: 64

Source: Plumas County Environmental Health

Telephone: 530-283-6355 Last EDR Contact: 04/14/2022

Next Scheduled EDR Contact: 08/01/2022

Data Release Frequency: Varies

#### RIVERSIDE COUNTY:

LUST RIVERSIDE: Listing of Underground Tank Cleanup Sites

Riverside County Underground Storage Tank Cleanup Sites (LUST).

Date of Government Version: 03/31/2022 Date Data Arrived at EDR: 03/31/2022 Date Made Active in Reports: 04/08/2022

Number of Days to Update: 8

Source: Department of Environmental Health

Telephone: 951-358-5055 Last EDR Contact: 06/09/2022

Next Scheduled EDR Contact: 09/26/2022 Data Release Frequency: Quarterly

UST RIVERSIDE: Underground Storage Tank Tank List

Underground storage tank sites located in Riverside county.

Date of Government Version: 03/31/2022 Date Data Arrived at EDR: 03/31/2022 Date Made Active in Reports: 04/08/2022

Number of Days to Update: 8

Source: Department of Environmental Health

Telephone: 951-358-5055 Last EDR Contact: 06/09/2022

Next Scheduled EDR Contact: 09/26/2022 Data Release Frequency: Quarterly

### SACRAMENTO COUNTY:

CS SACRAMENTO: Toxic Site Clean-Up List

List of sites where unauthorized releases of potentially hazardous materials have occurred.

Date of Government Version: 06/18/2021 Date Data Arrived at EDR: 09/28/2021 Date Made Active in Reports: 12/14/2021

Number of Days to Update: 77

Source: Sacramento County Environmental Management

Telephone: 916-875-8406 Last EDR Contact: 03/31/2022

Next Scheduled EDR Contact: 07/11/2022 Data Release Frequency: Quarterly

ML SACRAMENTO: Master Hazardous Materials Facility List

Any business that has hazardous materials on site - hazardous material storage sites, underground storage tanks, waste generators.

Date of Government Version: 08/02/2021 Date Data Arrived at EDR: 08/04/2021 Date Made Active in Reports: 11/02/2021

Number of Days to Update: 90

Source: Sacramento County Environmental Management

Telephone: 916-875-8406 Last EDR Contact: 03/31/2022

Next Scheduled EDR Contact: 07/11/2022 Data Release Frequency: Quarterly

### SAN BENITO COUNTY:

CUPA SAN BENITO: CUPA Facility List

Cupa facility list

Date of Government Version: 04/29/2022 Date Data Arrived at EDR: 04/29/2022 Date Made Active in Reports: 05/05/2022

Number of Days to Update: 6

Source: San Benito County Environmental Health

Telephone: N/A

Last EDR Contact: 04/28/2022

Next Scheduled EDR Contact: 08/15/2022 Data Release Frequency: Varies

### SAN BERNARDINO COUNTY:

PERMITS SAN BERNARDINO: Hazardous Material Permits

This listing includes underground storage tanks, medical waste handlers/generators, hazardous materials handlers, hazardous waste generators, and waste oil generators/handlers.

Date of Government Version: 05/12/2022 Date Data Arrived at EDR: 05/12/2022 Date Made Active in Reports: 05/18/2022

Number of Days to Update: 6

Source: San Bernardino County Fire Department Hazardous Materials Division

Telephone: 909-387-3041 Last EDR Contact: 04/28/2022

Next Scheduled EDR Contact: 08/15/2022 Data Release Frequency: Quarterly

### SAN DIEGO COUNTY:

#### HMMD SAN DIEGO: Hazardous Materials Management Division Database

The database includes: HE58 - This report contains the business name, site address, business phone number, establishment 'H' permit number, type of permit, and the business status. HE17 - In addition to providing the same information provided in the HE58 listing, HE17 provides inspection dates, violations received by the establishment, hazardous waste generated, the quantity, method of storage, treatment/disposal of waste and the hauler, and information on underground storage tanks. Unauthorized Release List - Includes a summary of environmental contamination cases in San Diego County (underground tank cases, non-tank cases, groundwater contamination, and soil contamination are included.)

Date of Government Version: 02/28/2022 Date Data Arrived at EDR: 02/28/2022 Date Made Active in Reports: 05/25/2022

Number of Days to Update: 86

Source: Hazardous Materials Management Division

Telephone: 619-338-2268 Last EDR Contact: 05/31/2022

Next Scheduled EDR Contact: 09/12/2022 Data Release Frequency: Quarterly

LF SAN DIEGO: Solid Waste Facilities

San Diego County Solid Waste Facilities.

Date of Government Version: 10/27/2021 Date Data Arrived at EDR: 03/04/2022 Date Made Active in Reports: 05/31/2022

Number of Days to Update: 88

Source: Department of Health Services

Telephone: 619-338-2209 Last EDR Contact: 04/14/2022

Next Scheduled EDR Contact: 08/01/2022 Data Release Frequency: Varies

## SAN DIEGO CO LOP: Local Oversight Program Listing

A listing of all LOP release sites that are or were under the County of San Diego's jurisdiction. Included are closed or transferred cases, open cases, and cases that did not have a case type indicated. The cases without a case type are mostly complaints; however, some of them could be LOP cases.

Date of Government Version: 07/22/2021 Date Data Arrived at EDR: 10/19/2021 Date Made Active in Reports: 01/13/2022

Number of Days to Update: 86

Source: Department of Environmental Health

Telephone: 858-505-6874 Last EDR Contact: 04/18/2022

Next Scheduled EDR Contact: 08/01/2022 Data Release Frequency: Varies

### SAN DIEGO CO SAM: Environmental Case Listing

The listing contains all underground tank release cases and projects pertaining to properties contaminated with hazardous substances that are actively under review by the Site Assessment and Mitigation Program.

Date of Government Version: 03/23/2010 Date Data Arrived at EDR: 06/15/2010 Date Made Active in Reports: 07/09/2010

Number of Days to Update: 24

Source: San Diego County Department of Environmental Health

Telephone: 619-338-2371 Last EDR Contact: 05/25/2022

Next Scheduled EDR Contact: 09/12/2022 Data Release Frequency: No Update Planned

### SAN FRANCISCO COUNTY:

CUPA SAN FRANCISCO CO: CUPA Facility Listing Cupa facilities

Date of Government Version: 02/03/2022 Date Data Arrived at EDR: 02/04/2022 Date Made Active in Reports: 02/11/2022

Number of Days to Update: 7

Source: San Francisco County Department of Environmental Health

Telephone: 415-252-3896 Last EDR Contact: 04/28/2022

Next Scheduled EDR Contact: 08/15/2022 Data Release Frequency: Varies

LUST SAN FRANCISCO: Local Oversite Facilities

A listing of leaking underground storage tank sites located in San Francisco county.

Date of Government Version: 09/19/2008 Date Data Arrived at EDR: 09/19/2008 Date Made Active in Reports: 09/29/2008

Number of Days to Update: 10

Source: Department Of Public Health San Francisco County

Telephone: 415-252-3920 Last EDR Contact: 04/28/2022

Next Scheduled EDR Contact: 08/15/2022 Data Release Frequency: No Update Planned

UST SAN FRANCISCO: Underground Storage Tank Information
Underground storage tank sites located in San Francisco county.

Date of Government Version: 02/03/2022 Date Data Arrived at EDR: 02/04/2022 Date Made Active in Reports: 05/02/2022

Number of Days to Update: 87

Source: Department of Public Health

Telephone: 415-252-3920 Last EDR Contact: 04/28/2022

Next Scheduled EDR Contact: 08/15/2022 Data Release Frequency: Quarterly

### SAN FRANCISO COUNTY:

SAN FRANCISCO MAHER: Maher Ordinance Property Listing

a listing of properties that fall within a Maher Ordinance, for all of San Francisco

Date of Government Version: 01/18/2022 Date Data Arrived at EDR: 01/20/2022 Date Made Active in Reports: 04/27/2022

Number of Days to Update: 97

Source: San Francisco Planning Telephone: 628-652-7483 Last EDR Contact: 05/06/2022

Next Scheduled EDR Contact: 08/01/2022 Data Release Frequency: Varies

### SAN JOAQUIN COUNTY:

UST SAN JOAQUIN: San Joaquin Co. UST

A listing of underground storage tank locations in San Joaquin county.

Date of Government Version: 06/22/2018 Date Data Arrived at EDR: 06/26/2018 Date Made Active in Reports: 07/11/2018

Number of Days to Update: 15

Source: Environmental Health Department

Telephone: N/A

Last EDR Contact: 06/09/2022

Next Scheduled EDR Contact: 09/26/2022 Data Release Frequency: Semi-Annually

### SAN LUIS OBISPO COUNTY:

CUPA SAN LUIS OBISPO: CUPA Facility List

Cupa Facility List.

Date of Government Version: 02/15/2022 Date Data Arrived at EDR: 02/16/2022 Date Made Active in Reports: 05/13/2022

Number of Days to Update: 86

Source: San Luis Obispo County Public Health Department

Telephone: 805-781-5596 Last EDR Contact: 05/12/2022

Next Scheduled EDR Contact: 08/29/2022

Data Release Frequency: Varies

#### SAN MATEO COUNTY:

BI SAN MATEO: Business Inventory

List includes Hazardous Materials Business Plan, hazardous waste generators, and underground storage tanks.

Date of Government Version: 02/20/2020 Date Data Arrived at EDR: 02/20/2020 Date Made Active in Reports: 04/24/2020

Number of Days to Update: 64

Source: San Mateo County Environmental Health Services Division

Telephone: 650-363-1921 Last EDR Contact: 03/11/2022

Next Scheduled EDR Contact: 06/20/2022 Data Release Frequency: Annually

LUST SAN MATEO: Fuel Leak List

A listing of leaking underground storage tank sites located in San Mateo county.

Date of Government Version: 03/29/2019 Date Data Arrived at EDR: 03/29/2019 Date Made Active in Reports: 05/29/2019

Number of Days to Update: 61

Source: San Mateo County Environmental Health Services Division

Telephone: 650-363-1921 Last EDR Contact: 06/02/2022

Next Scheduled EDR Contact: 09/19/2022 Data Release Frequency: Semi-Annually

SANTA BARBARA COUNTY:

CUPA SANTA BARBARA: CUPA Facility Listing

CUPA Program Listing from the Environmental Health Services division.

Date of Government Version: 09/08/2011 Date Data Arrived at EDR: 09/09/2011 Date Made Active in Reports: 10/07/2011

Number of Days to Update: 28

Source: Santa Barbara County Public Health Department

Telephone: 805-686-8167 Last EDR Contact: 05/12/2022

Next Scheduled EDR Contact: 08/29/2022 Data Release Frequency: No Update Planned

SANTA CLARA COUNTY:

CUPA SANTA CLARA: Cupa Facility List

Cupa facility list

Date of Government Version: 02/14/2022 Date Data Arrived at EDR: 02/16/2022 Date Made Active in Reports: 05/12/2022

Number of Days to Update: 85

Source: Department of Environmental Health

Telephone: 408-918-1973 Last EDR Contact: 05/12/2022

Next Scheduled EDR Contact: 08/29/2022

Data Release Frequency: Varies

HIST LUST SANTA CLARA: HIST LUST - Fuel Leak Site Activity Report

A listing of open and closed leaking underground storage tanks. This listing is no longer updated by the county.

Leaking underground storage tanks are now handled by the Department of Environmental Health.

Date of Government Version: 03/29/2005 Date Data Arrived at EDR: 03/30/2005 Date Made Active in Reports: 04/21/2005

Number of Days to Update: 22

Source: Santa Clara Valley Water District

Telephone: 408-265-2600 Last EDR Contact: 03/23/2009

Next Scheduled EDR Contact: 06/22/2009 Data Release Frequency: No Update Planned

LUST SANTA CLARA: LOP Listing

A listing of leaking underground storage tanks located in Santa Clara county.

Date of Government Version: 03/03/2014 Date Data Arrived at EDR: 03/05/2014 Date Made Active in Reports: 03/18/2014

Number of Days to Update: 13

Source: Department of Environmental Health

Telephone: 408-918-3417 Last EDR Contact: 05/19/2022

Next Scheduled EDR Contact: 09/05/2022 Data Release Frequency: No Update Planned

SAN JOSE HAZMAT: Hazardous Material Facilities

Hazardous material facilities, including underground storage tank sites.

Date of Government Version: 11/03/2020 Date Data Arrived at EDR: 11/05/2020 Date Made Active in Reports: 01/26/2021

Number of Days to Update: 82

Source: City of San Jose Fire Department

Telephone: 408-535-7694 Last EDR Contact: 04/28/2022

Next Scheduled EDR Contact: 08/15/2022 Data Release Frequency: Annually

#### SANTA CRUZ COUNTY:

CUPA SANTA CRUZ: CUPA Facility List

CUPA facility listing.

Date of Government Version: 01/21/2017 Date Data Arrived at EDR: 02/22/2017 Date Made Active in Reports: 05/23/2017

Number of Days to Update: 90

Source: Santa Cruz County Environmental Health

Telephone: 831-464-2761 Last EDR Contact: 05/12/2022

Next Scheduled EDR Contact: 08/29/2022

Data Release Frequency: Varies

#### SHASTA COUNTY:

CUPA SHASTA: CUPA Facility List

Cupa Facility List.

Date of Government Version: 06/15/2017 Date Data Arrived at EDR: 06/19/2017 Date Made Active in Reports: 08/09/2017

Number of Days to Update: 51

Source: Shasta County Department of Resource Management

Telephone: 530-225-5789 Last EDR Contact: 05/12/2022

Next Scheduled EDR Contact: 08/29/2022

Data Release Frequency: Varies

#### SOLANO COUNTY:

LUST SOLANO: Leaking Underground Storage Tanks

A listing of leaking underground storage tank sites located in Solano county.

Date of Government Version: 06/04/2019 Date Data Arrived at EDR: 06/06/2019 Date Made Active in Reports: 08/13/2019

Number of Days to Update: 68

Source: Solano County Department of Environmental Management

Telephone: 707-784-6770 Last EDR Contact: 05/25/2022

Next Scheduled EDR Contact: 09/12/2022 Data Release Frequency: Quarterly

UST SOLANO: Underground Storage Tanks

Underground storage tank sites located in Solano county.

Date of Government Version: 09/15/2021 Date Data Arrived at EDR: 09/16/2021 Date Made Active in Reports: 12/09/2021

Number of Days to Update: 84

Source: Solano County Department of Environmental Management

Telephone: 707-784-6770 Last EDR Contact: 05/25/2022

Next Scheduled EDR Contact: 09/12/2022 Data Release Frequency: Quarterly

### SONOMA COUNTY:

CUPA SONOMA: Cupa Facility List

Cupa Facility list

Date of Government Version: 07/02/2021 Date Data Arrived at EDR: 07/06/2021 Date Made Active in Reports: 07/14/2021

Number of Days to Update: 8

Source: County of Sonoma Fire & Emergency Services Department

Telephone: 707-565-1174 Last EDR Contact: 03/16/2022

Next Scheduled EDR Contact: 07/04/2022 Data Release Frequency: Varies

LUST SONOMA: Leaking Underground Storage Tank Sites

A listing of leaking underground storage tank sites located in Sonoma county.

Date of Government Version: 06/30/2021 Date Data Arrived at EDR: 06/30/2021 Date Made Active in Reports: 09/24/2021

Number of Days to Update: 86

Source: Department of Health Services

Telephone: 707-565-6565 Last EDR Contact: 03/16/2022

Next Scheduled EDR Contact: 07/04/2022 Data Release Frequency: Quarterly

#### STANISLAUS COUNTY:

CUPA STANISLAUS: CUPA Facility List

Cupa facility list

Date of Government Version: 02/08/2022 Date Data Arrived at EDR: 02/10/2022 Date Made Active in Reports: 05/04/2022

Number of Days to Update: 83

Source: Stanislaus County Department of Ennvironmental Protection

Telephone: 209-525-6751 Last EDR Contact: 04/11/2022

Next Scheduled EDR Contact: 07/25/2022

Data Release Frequency: Varies

### SUTTER COUNTY:

UST SUTTER: Underground Storage Tanks

Underground storage tank sites located in Sutter county.

Date of Government Version: 11/23/2021 Date Data Arrived at EDR: 11/29/2021 Date Made Active in Reports: 02/11/2022

Number of Days to Update: 74

Source: Sutter County Environmental Health Services

Telephone: 530-822-7500 Last EDR Contact: 05/25/2022

Next Scheduled EDR Contact: 09/12/2022 Data Release Frequency: Semi-Annually

### TEHAMA COUNTY:

CUPA TEHAMA: CUPA Facility List

Cupa facilities

Date of Government Version: 01/13/2021 Date Data Arrived at EDR: 01/14/2021 Date Made Active in Reports: 04/06/2021

Number of Days to Update: 82

Source: Tehama County Department of Environmental Health

Telephone: 530-527-8020 Last EDR Contact: 04/28/2022

Next Scheduled EDR Contact: 08/15/2022 Data Release Frequency: Varies

### TRINITY COUNTY:

CUPA TRINITY: CUPA Facility List

Cupa facility list

Date of Government Version: 01/13/2022 Date Data Arrived at EDR: 01/14/2022 Date Made Active in Reports: 04/06/2022

Number of Days to Update: 82

Source: Department of Toxic Substances Control

Telephone: 760-352-0381 Last EDR Contact: 04/18/2022

Next Scheduled EDR Contact: 08/01/2022

Data Release Frequency: Varies

### TULARE COUNTY:

CUPA TULARE: CUPA Facility List Cupa program facilities

> Date of Government Version: 04/26/2021 Date Data Arrived at EDR: 04/28/2021 Date Made Active in Reports: 07/13/2021

Number of Days to Update: 76

Source: Tulare County Environmental Health Services Division

Telephone: 559-624-7400 Last EDR Contact: 04/14/2022

Next Scheduled EDR Contact: 08/15/2022

Data Release Frequency: Varies

#### TUOLUMNE COUNTY:

CUPA TUOLUMNE: CUPA Facility List

Cupa facility list

Date of Government Version: 04/23/2018 Date Data Arrived at EDR: 04/25/2018 Date Made Active in Reports: 06/25/2018

Number of Days to Update: 61

Source: Divison of Environmental Health

Telephone: 209-533-5633 Last EDR Contact: 04/14/2022

Next Scheduled EDR Contact: 08/01/2022 Data Release Frequency: Varies

#### **VENTURA COUNTY:**

BWT VENTURA: Business Plan, Hazardous Waste Producers, and Operating Underground Tanks

The BWT list indicates by site address whether the Environmental Health Division has Business Plan (B), Waste

Producer (W), and/or Underground Tank (T) information.

Date of Government Version: 12/27/2021 Date Data Arrived at EDR: 01/20/2022 Date Made Active in Reports: 04/08/2022

Number of Days to Update: 78

Source: Ventura County Environmental Health Division

Telephone: 805-654-2813 Last EDR Contact: 04/18/2022

Next Scheduled EDR Contact: 08/01/2022 Data Release Frequency: Quarterly

#### LF VENTURA: Inventory of Illegal Abandoned and Inactive Sites

Ventura County Inventory of Closed, Illegal Abandoned, and Inactive Sites.

Date of Government Version: 12/01/2011 Date Data Arrived at EDR: 12/01/2011 Date Made Active in Reports: 01/19/2012

Number of Days to Update: 49

Source: Environmental Health Division

Telephone: 805-654-2813 Last EDR Contact: 03/23/2022

Next Scheduled EDR Contact: 07/11/2022 Data Release Frequency: No Update Planned

### LUST VENTURA: Listing of Underground Tank Cleanup Sites

Ventura County Underground Storage Tank Cleanup Sites (LUST).

Date of Government Version: 05/29/2008 Date Data Arrived at EDR: 06/24/2008 Date Made Active in Reports: 07/31/2008

Number of Days to Update: 37

Source: Environmental Health Division

Telephone: 805-654-2813 Last EDR Contact: 05/04/2022

Next Scheduled EDR Contact: 08/22/2022 Data Release Frequency: No Update Planned

#### MED WASTE VENTURA: Medical Waste Program List

To protect public health and safety and the environment from potential exposure to disease causing agents, the Environmental Health Division Medical Waste Program regulates the generation, handling, storage, treatment and disposal of medical waste throughout the County.

Date of Government Version: 12/27/2021 Date Data Arrived at EDR: 01/20/2022 Date Made Active in Reports: 04/11/2022

Number of Days to Update: 81

Source: Ventura County Resource Management Agency

Telephone: 805-654-2813 Last EDR Contact: 04/18/2022

Next Scheduled EDR Contact: 08/01/2022 Data Release Frequency: Quarterly

UST VENTURA: Underground Tank Closed Sites List

Ventura County Operating Underground Storage Tank Sites (UST)/Underground Tank Closed Sites List.

Date of Government Version: 02/28/2022 Date Data Arrived at EDR: 03/08/2022 Date Made Active in Reports: 06/02/2022

Number of Days to Update: 86

Source: Environmental Health Division

Telephone: 805-654-2813 Last EDR Contact: 06/07/2022

Next Scheduled EDR Contact: 09/19/2022 Data Release Frequency: Quarterly

#### YOLO COUNTY:

UST YOLO: Underground Storage Tank Comprehensive Facility Report Underground storage tank sites located in Yolo county.

Date of Government Version: 12/27/2021 Date Data Arrived at EDR: 01/04/2022 Date Made Active in Reports: 03/18/2022

Number of Days to Update: 73

Source: Yolo County Department of Health

Telephone: 530-666-8646 Last EDR Contact: 03/24/2022

Next Scheduled EDR Contact: 07/11/2022 Data Release Frequency: Annually

#### YUBA COUNTY:

CUPA YUBA: CUPA Facility List

CUPA facility listing for Yuba County.

Date of Government Version: 01/26/2022 Date Data Arrived at EDR: 01/27/2022 Date Made Active in Reports: 04/14/2022

Number of Days to Update: 77

Source: Yuba County Environmental Health Department

Telephone: 530-749-7523 Last EDR Contact: 04/21/2022

Next Scheduled EDR Contact: 08/08/2022

Data Release Frequency: Varies

### OTHER DATABASE(S)

Depending on the geographic area covered by this report, the data provided in these specialty databases may or may not be complete. For example, the existence of wetlands information data in a specific report does not mean that all wetlands in the area covered by the report are included. Moreover, the absence of any reported wetlands information does not necessarily mean that wetlands do not exist in the area covered by the report.

CT MANIFEST: Hazardous Waste Manifest Data

Facility and manifest data. Manifest is a document that lists and tracks hazardous waste from the generator through transporters to a tsd facility.

Date of Government Version: 12/03/2021 Date Data Arrived at EDR: 02/11/2022 Date Made Active in Reports: 05/06/2022

Number of Days to Update: 84

Source: Department of Energy & Environmental Protection

Telephone: 860-424-3375 Last EDR Contact: 05/09/2022

Next Scheduled EDR Contact: 08/22/2022 Data Release Frequency: No Update Planned

NJ MANIFEST: Manifest Information
Hazardous waste manifest information.

Date of Government Version: 12/31/2018 Date Data Arrived at EDR: 04/10/2019 Date Made Active in Reports: 05/16/2019

Number of Days to Update: 36

Source: Department of Environmental Protection

Telephone: N/A

Last EDR Contact: 04/07/2022

Next Scheduled EDR Contact: 07/18/2022 Data Release Frequency: Annually

NY MANIFEST: Facility and Manifest Data

Manifest is a document that lists and tracks hazardous waste from the generator through transporters to a TSD

acility.

Date of Government Version: 01/01/2019 Date Data Arrived at EDR: 10/29/2021 Date Made Active in Reports: 01/19/2022

Number of Days to Update: 82

Source: Department of Environmental Conservation

Telephone: 518-402-8651 Last EDR Contact: 04/28/2022

Next Scheduled EDR Contact: 08/08/2022 Data Release Frequency: Quarterly

PA MANIFEST: Manifest Information
Hazardous waste manifest information.

Date of Government Version: 06/30/2018 Date Data Arrived at EDR: 07/19/2019 Date Made Active in Reports: 09/10/2019

Number of Days to Update: 53

Source: Department of Environmental Protection

Telephone: 717-783-8990 Last EDR Contact: 04/08/2022

Next Scheduled EDR Contact: 07/25/2022 Data Release Frequency: Annually

RI MANIFEST: Manifest information
Hazardous waste manifest information

Date of Government Version: 12/31/2020 Date Data Arrived at EDR: 11/30/2021 Date Made Active in Reports: 02/18/2022

Number of Days to Update: 80

Source: Department of Environmental Management

Telephone: 401-222-2797 Last EDR Contact: 05/16/2022

Next Scheduled EDR Contact: 08/29/2022 Data Release Frequency: Annually

WI MANIFEST: Manifest Information
Hazardous waste manifest information.

Date of Government Version: 05/31/2018 Date Data Arrived at EDR: 06/19/2019 Date Made Active in Reports: 09/03/2019

Number of Days to Update: 76

Source: Department of Natural Resources

Telephone: N/A

Last EDR Contact: 06/03/2022

Next Scheduled EDR Contact: 09/19/2022 Data Release Frequency: Annually

### Oil/Gas Pipelines

Source: Endeavor Business Media

Petroleum Bundle (Crude Oil, Refined Products, Petrochemicals, Gas Liquids (LPG/NGL), and Specialty Gases (Miscellaneous)) N = Natural Gas Bundle (Natural Gas, Gas Liquids (LPG/NGL), and Specialty Gases (Miscellaneous)). This map includes information copyrighted by Endeavor Business Media. This information is provided on a best effort basis and Endeavor Business Media does not guarantee its accuracy nor warrant its fitness for any particular purpose. Such information has been reprinted with the permission of Endeavor Business Media.

### Electric Power Transmission Line Data

Source: Endeavor Business Media

This map includes information copyrighted by Endeavor Business Media. This information is provided on a best effort basis and Endeavor Business Media does not guarantee its accuracy nor warrant its fitness for any particular purpose. Such information has been reprinted with the permission of Endeavor Business Media.

Sensitive Receptors: There are individuals deemed sensitive receptors due to their fragile immune systems and special sensitivity to environmental discharges. These sensitive receptors typically include the elderly, the sick, and children. While the location of all sensitive receptors cannot be determined, EDR indicates those buildings and facilities - schools, daycares, hospitals, medical centers, and nursing homes - where individuals who are sensitive receptors are likely to be located.

### AHA Hospitals:

Source: American Hospital Association, Inc.

Telephone: 312-280-5991

The database includes a listing of hospitals based on the American Hospital Association's annual survey of hospitals.

Medical Centers: Provider of Services Listing

Source: Centers for Medicare & Medicaid Services

Telephone: 410-786-3000

A listing of hospitals with Medicare provider number, produced by Centers of Medicare & Medicaid Services,

a federal agency within the U.S. Department of Health and Human Services.

**Nursing Homes** 

Source: National Institutes of Health

Telephone: 301-594-6248

Information on Medicare and Medicaid certified nursing homes in the United States.

**Public Schools** 

Source: National Center for Education Statistics

Telephone: 202-502-7300

The National Center for Education Statistics' primary database on elementary

and secondary public education in the United States. It is a comprehensive, annual, national statistical database of all public elementary and secondary schools and school districts, which contains data that are

comparable across all states.

Private Schools

Source: National Center for Education Statistics

Telephone: 202-502-7300

The National Center for Education Statistics' primary database on private school locations in the United States.

Daycare Centers: Licensed Facilities Source: Department of Social Services

Telephone: 916-657-4041

Flood Zone Data: This data was obtained from the Federal Emergency Management Agency (FEMA). It depicts 100-year and 500-year flood zones as defined by FEMA. It includes the National Flood Hazard Layer (NFHL) which incorporates Flood Insurance Rate Map (FIRM) data and Q3 data from FEMA in areas not covered by NFHL.

Source: FEMA

Telephone: 877-336-2627

Date of Government Version: 2003, 2015

NWI: National Wetlands Inventory. This data, available in select counties across the country, was obtained by EDR in 2002, 2005 and 2010 from the U.S. Fish and Wildlife Service.

State Wetlands Data: Wetland Inventory Source: Department of Fish and Wildlife

Telephone: 916-445-0411

Current USGS 7.5 Minute Topographic Map Source: U.S. Geological Survey

## STREET AND ADDRESS INFORMATION

© 2015 TomTom North America, Inc. All rights reserved. This material is proprietary and the subject of copyright protection and other intellectual property rights owned by or licensed to Tele Atlas North America, Inc. The use of this material is subject to the terms of a license agreement. You will be held liable for any unauthorized copying or disclosure of this material.

## **GEOCHECK®-PHYSICAL SETTING SOURCE ADDENDUM**

#### **TARGET PROPERTY ADDRESS**

MAJESTIC FWY BUSINESS CENTER BUILDING #17 PERRIS, CA 92570

### **TARGET PROPERTY COORDINATES**

Latitude (North): 33.856395 - 33<sup>51</sup> 23.02" Longitude (West): 117.259468 - 117<sup>15</sup> 34.08"

Universal Tranverse Mercator: Zone 11 UTM X (Meters): 475997.9 UTM Y (Meters): 3746069.8

Elevation: 1525 ft. above sea level

### **USGS TOPOGRAPHIC MAP**

Target Property Map: 12015925 STEELE PEAK, CA

Version Date: 2018

Southeast Map: 12015907 PERRIS, CA

Version Date: 2018

EDR's GeoCheck Physical Setting Source Addendum is provided to assist the environmental professional in forming an opinion about the impact of potential contaminant migration.

Assessment of the impact of contaminant migration generally has two principle investigative components:

- 1. Groundwater flow direction, and
- 2. Groundwater flow velocity.

Groundwater flow direction may be impacted by surface topography, hydrology, hydrogeology, characteristics of the soil, and nearby wells. Groundwater flow velocity is generally impacted by the nature of the geologic strata.

## **GROUNDWATER FLOW DIRECTION INFORMATION**

Groundwater flow direction for a particular site is best determined by a qualified environmental professional using site-specific well data. If such data is not reasonably ascertainable, it may be necessary to rely on other sources of information, such as surface topographic information, hydrologic information, hydrogeologic data collected on nearby properties, and regional groundwater flow information (from deep aquifers).

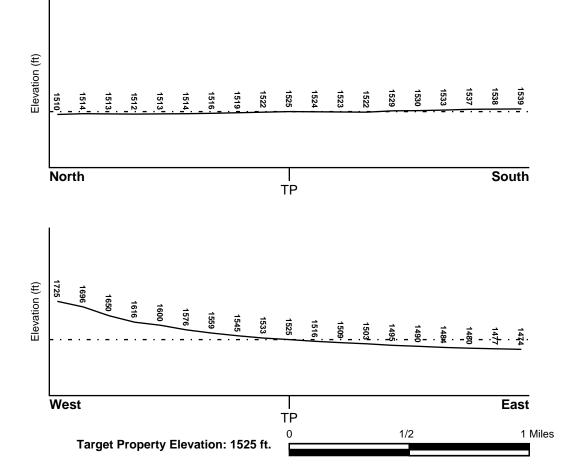
### **TOPOGRAPHIC INFORMATION**

Surface topography may be indicative of the direction of surficial groundwater flow. This information can be used to assist the environmental professional in forming an opinion about the impact of nearby contaminated properties or, should contamination exist on the target property, what downgradient sites might be impacted.

### TARGET PROPERTY TOPOGRAPHY

General Topographic Gradient: General East

#### SURROUNDING TOPOGRAPHY: ELEVATION PROFILES



Source: Topography has been determined from the USGS 7.5' Digital Elevation Model and should be evaluated on a relative (not an absolute) basis. Relative elevation information between sites of close proximity should be field verified.

### HYDROLOGIC INFORMATION

Surface water can act as a hydrologic barrier to groundwater flow. Such hydrologic information can be used to assist the environmental professional in forming an opinion about the impact of nearby contaminated properties or, should contamination exist on the target property, what downgradient sites might be impacted.

Refer to the Physical Setting Source Map following this summary for hydrologic information (major waterways and bodies of water).

### **FEMA FLOOD ZONE**

Flood Plain Panel at Target Property FEMA Source Type

06065C1410G FEMA FIRM Flood data

Additional Panels in search area: FEMA Source Type

06065C1430H FEMA FIRM Flood data

NATIONAL WETLAND INVENTORY

NWI Quad at Target Property Data Coverage

NOT AVAILABLE YES - refer to the Overview Map and Detail Map

### HYDROGEOLOGIC INFORMATION

Hydrogeologic information obtained by installation of wells on a specific site can often be an indicator of groundwater flow direction in the immediate area. Such hydrogeologic information can be used to assist the environmental professional in forming an opinion about the impact of nearby contaminated properties or, should contamination exist on the target property, what downgradient sites might be impacted.

### Site-Specific Hydrogeological Data\*:

Search Radius: 1.25 miles Status: Not found

### **AQUIFLOW®**

Search Radius: 1.000 Mile.

EDR has developed the AQUIFLOW Information System to provide data on the general direction of groundwater flow at specific points. EDR has reviewed reports submitted by environmental professionals to regulatory authorities at select sites and has extracted the date of the report, groundwater flow direction as determined hydrogeologically, and the depth to water table.

LOCATION GENERAL DIRECTION

MAP ID FROM TP GROUNDWATER FLOW

Not Reported

## **GROUNDWATER FLOW VELOCITY INFORMATION**

Groundwater flow velocity information for a particular site is best determined by a qualified environmental professional using site specific geologic and soil strata data. If such data are not reasonably ascertainable, it may be necessary to rely on other sources of information, including geologic age identification, rock stratigraphic unit and soil characteristics data collected on nearby properties and regional soil information. In general, contaminant plumes move more quickly through sandy-gravelly types of soils than silty-clayey types of soils.

## GEOLOGIC INFORMATION IN GENERAL AREA OF TARGET PROPERTY

Geologic information can be used by the environmental professional in forming an opinion about the relative speed at which contaminant migration may be occurring.

### **ROCK STRATIGRAPHIC UNIT**

#### **GEOLOGIC AGE IDENTIFICATION**

Era: Mesozoic Category: Plutonic and Intrusive Rocks

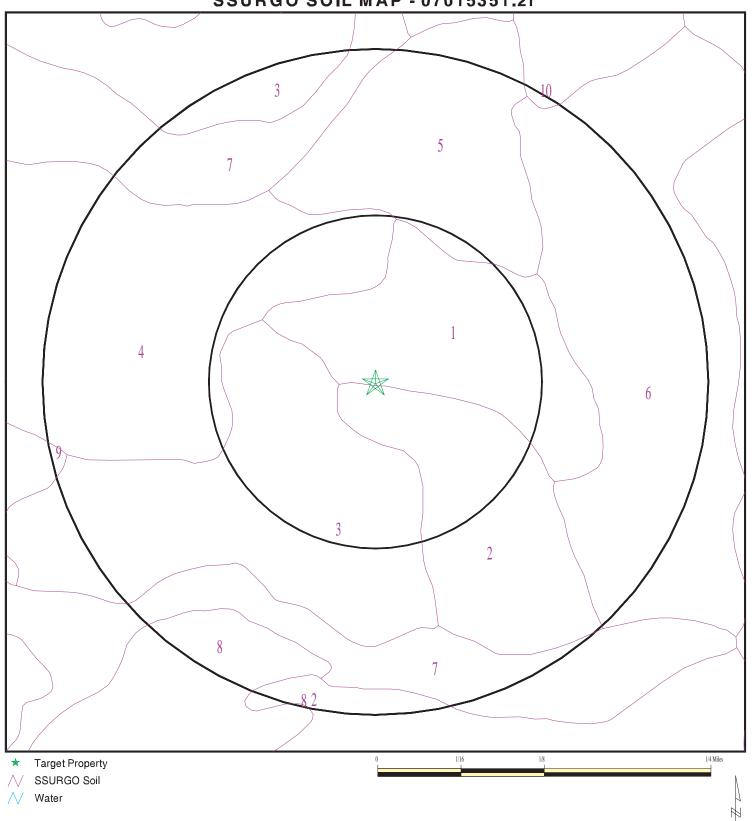
System: Cretaceous

Series: Cretaceous granitic rocks

Code: Kg (decoded above as Era, System & Series)

Geologic Age and Rock Stratigraphic Unit Source: P.G. Schruben, R.E. Arndt and W.J. Bawiec, Geology of the Conterminous U.S. at 1:2,500,000 Scale - a digital representation of the 1974 P.B. King and H.M. Beikman Map, USGS Digital Data Series DDS - 11 (1994).

# **SSURGO SOIL MAP - 07015351.2r**



SITE NAME: Majestic Fwy Business Center ADDRESS: Building #17 Perris CA 92570 LAT/LONG: 33.856395 / 117.259468

CLIENT: SCS Engineers CONTACT: Kim Braun INQUIRY#: 07015351.2r

June 10, 2022 6:14 pm DATE:

## DOMINANT SOIL COMPOSITION IN GENERAL AREA OF TARGET PROPERTY

The U.S. Department of Agriculture's (USDA) Soil Conservation Service (SCS) leads the National Cooperative Soil Survey (NCSS) and is responsible for collecting, storing, maintaining and distributing soil survey information for privately owned lands in the United States. A soil map in a soil survey is a representation of soil patterns in a landscape. The following information is based on Soil Conservation Service SSURGO data.

Soil Map ID: 1

Soil Component Name: HANFORD

Soil Surface Texture: fine sandy loam

Hydrologic Group: Class B - Moderate infiltration rates. Deep and moderately deep,

moderately well and well drained soils with moderately coarse

textures.

Soil Drainage Class: Well drained

Hydric Status: Not hydric

Corrosion Potential - Uncoated Steel: Low

Depth to Bedrock Min: > 0 inches

Depth to Watertable Min: > 0 inches

Soil Layer Information								
	Bou	ındary		Classi	fication	Saturated hydraulic		
Layer	Upper	Lower	Soil Texture Class	AASHTO Group	Unified Soil	conductivity micro m/sec	Soil Reaction (pH)	
1	0 inches	7 inches	fine sandy loam	Silt-Clay Materials (more than 35 pct. passing No. 200), Silty Soils.	COARSE-GRAINED SOILS, Sands, Sands with fines, Silty Sand.	Max: 141 Min: 42	Max: 7.8 Min: 5.6	
2	7 inches	40 inches	fine sandy loam	Silt-Clay Materials (more than 35 pct. passing No. 200), Silty Soils.	COARSE-GRAINED SOILS, Sands, Sands with fines, Silty Sand.	Max: 141 Min: 42	Max: 7.8 Min: 5.6	
3	40 inches	59 inches	stratified loamy sand to coarse sandy loam	Silt-Clay Materials (more than 35 pct. passing No. 200), Silty Soils.	COARSE-GRAINED SOILS, Sands, Sands with fines, Silty Sand.	Max: 141 Min: 42	Max: 7.8 Min: 5.6	

Soil Map ID: 2

Soil Component Name: GREENFIELD

Soil Surface Texture: sandy loam

Hydrologic Group: Class B - Moderate infiltration rates. Deep and moderately deep,

moderately well and well drained soils with moderately coarse

textures.

Soil Drainage Class: Well drained

Hydric Status: Not hydric

Corrosion Potential - Uncoated Steel: Low

Depth to Bedrock Min: > 0 inches

Depth to Watertable Min: > 0 inches

	Bou	ındary		Classif	ication	Saturated hydraulic	Soil Reaction (pH)
Layer	Upper	Lower	Soil Texture Class	AASHTO Group	Unified Soil	conductivity micro m/sec	
1	0 inches	25 inches	sandy loam	Granular materials (35 pct. or less passing No. 200), Silty, or Clayey Gravel and Sand.	COARSE-GRAINED SOILS, Sands, Sands with fines, Silty Sand.	Max: 42 Min: 14	Max: 8.4 Min: 6.6
2	25 inches	42 inches	fine sandy loam	Granular materials (35 pct. or less passing No. 200), Silty, or Clayey Gravel and Sand.	COARSE-GRAINED SOILS, Sands, Sands with fines, Silty Sand.	Max: 42 Min: 14	Max: 8.4 Min: 6.6
3	42 inches	59 inches	loam	Granular materials (35 pct. or less passing No. 200), Silty, or Clayey Gravel and Sand.	COARSE-GRAINED SOILS, Sands, Sands with fines, Silty Sand.	Max: 42 Min: 14	Max: 8.4 Min: 6.6
4	59 inches	72 inches	stratified loamy sand to sandy loam	Granular materials (35 pct. or less passing No. 200), Silty, or Clayey Gravel and Sand.	COARSE-GRAINED SOILS, Sands, Sands with fines, Silty Sand.	Max: 42 Min: 14	Max: 8.4 Min: 6.6

Soil Map ID: 3

Soil Component Name: **ARLINGTON** 

Soil Surface Texture: fine sandy loam

Class B - Moderate infiltration rates. Deep and moderately deep, moderately well and well drained soils with moderately coarse Hydrologic Group:

textures.

Soil Drainage Class: Well drained

Hydric Status: Not hydric

Corrosion Potential - Uncoated Steel: Low

Depth to Bedrock Min: > 0 inches Depth to Watertable Min: > 0 inches

	Soil Layer Information								
	Вои	ındary		Classi	fication	Saturated hydraulic	Oon Roadion		
Layer	Upper	Lower	Soil Texture Class	AASHTO Group	Unified Soil	conductivity micro m/sec			
1	0 inches	11 inches	fine sandy loam	Silt-Clay Materials (more than 35 pct. passing No. 200), Silty Soils.	COARSE-GRAINED SOILS, Sands, Sands with fines, Silty Sand.	Max: 141 Min: 42	Max: 7.3 Min: 6.6		
2	11 inches	50 inches	sandy loam	Silt-Clay Materials (more than 35 pct. passing No. 200), Silty Soils.	COARSE-GRAINED SOILS, Sands, Sands with fines, Silty Sand.	Max: 141 Min: 42	Max: 7.3 Min: 6.6		
3	50 inches	59 inches	cemented	Silt-Clay Materials (more than 35 pct. passing No. 200), Silty Soils.	COARSE-GRAINED SOILS, Sands, Sands with fines, Silty Sand.	Max: 141 Min: 42	Max: 7.3 Min: 6.6		
4	59 inches	70 inches	coarse sandy loam	Silt-Clay Materials (more than 35 pct. passing No. 200), Silty Soils.	COARSE-GRAINED SOILS, Sands, Sands with fines, Silty Sand.	Max: 141 Min: 42	Max: 7.3 Min: 6.6		

Soil Map ID: 4

Soil Component Name: **ARLINGTON** 

Soil Surface Texture: fine sandy loam

Class C - Slow infiltration rates. Soils with layers impeding downward movement of water, or soils with moderately fine or fine textures. Hydrologic Group:

Soil Drainage Class: Well drained

Hydric Status: Not hydric

Corrosion Potential - Uncoated Steel: Low

Depth to Bedrock Min: > 0 inches Depth to Watertable Min: > 0 inches

			Soil Laye	r Information			
	Bou	ındary		Classit	fication	Saturated hydraulic	
Layer	Upper Lower Soil Texture Clas	Soil Texture Class	AASHTO Group	Unified Soil	conductivity micro m/sec	Soil Reaction (pH)	
1	0 inches	11 inches	fine sandy loam	Granular materials (35 pct. or less passing No. 200), Silty, or Clayey Gravel and Sand.	COARSE-GRAINED SOILS, Sands, Sands with fines, Silty Sand.	Max: 141 Min: 42	Max: 7.3 Min: 6.6
2	11 inches	24 inches	sandy loam	Granular materials (35 pct. or less passing No. 200), Silty, or Clayey Gravel and Sand.	COARSE-GRAINED SOILS, Sands, Sands with fines, Silty Sand.	Max: 141 Min: 42	Max: 7.3 Min: 6.6
3	24 inches	35 inches	cemented	Granular materials (35 pct. or less passing No. 200), Silty, or Clayey Gravel and Sand.	COARSE-GRAINED SOILS, Sands, Sands with fines, Silty Sand.	Max: 141 Min: 42	Max: 7.3 Min: 6.6
4	35 inches	46 inches	coarse sandy loam	Granular materials (35 pct. or less passing No. 200), Silty, or Clayey Gravel and Sand.	COARSE-GRAINED SOILS, Sands, Sands with fines, Silty Sand.	Max: 141 Min: 42	Max: 7.3 Min: 6.6

Soil Map ID: 5

Soil Component Name: PACHAPPA

Soil Surface Texture: fine sandy loam

Hydrologic Group: Class B - Moderate infiltration rates. Deep and moderately deep,

moderately well and well drained soils with moderately coarse

textures.

Soil Drainage Class: Well drained

Hydric Status: Not hydric

Corrosion Potential - Uncoated Steel: Low

Depth to Bedrock Min: > 0 inches

Depth to Watertable Min: > 0 inches

	Soil Layer Information								
	Вои	ındary		Classi	fication	Saturated hydraulic			
Layer	Upper	Lower	Soil Texture Class	AASHTO Group	Unified Soil	conductivity micro m/sec			
1	0 inches	20 inches	fine sandy loam	Silt-Clay Materials (more than 35 pct. passing No. 200), Silty Soils.	FINE-GRAINED SOILS, Silts and Clays (liquid limit less than 50%), Lean Clay	Max: 14 Min: 4	Max: 7.8 Min: 6.6		
2	20 inches	62 inches	loam	Silt-Clay Materials (more than 35 pct. passing No. 200), Silty Soils.	FINE-GRAINED SOILS, Silts and Clays (liquid limit less than 50%), Lean Clay	Max: 14 Min: 4	Max: 7.8 Min: 6.6		

## Soil Map ID: 6

Soil Component Name: RAMONA

Soil Surface Texture: sandy loam

Hydrologic Group: Class B - Moderate infiltration rates. Deep and moderately deep,

moderately well and well drained soils with moderately coarse

textures.

Soil Drainage Class: Well drained

Hydric Status: Not hydric

Corrosion Potential - Uncoated Steel: Moderate

Depth to Bedrock Min: > 0 inches

Depth to Watertable Min: > 0 inches

	Bou	Soil		Classification		Saturated	
Layer	Upper	Lower	Soil Texture Class	AASHTO Group	Unified Soil	hydraulic conductivity micro m/sec	Soil Reaction (pH)
1	0 inches	14 inches	sandy loam	Granular materials (35 pct. or less passing No. 200), Silty, or Clayey Gravel and Sand.	COARSE-GRAINED SOILS, Sands, Sands with fines, Clayey sand. COARSE-GRAINED SOILS, Sands, Sands with fines, Silty Sand.	Max: 4 Min: 1.4	Max: 8.4 Min: 6.6
2	14 inches	22 inches	fine sandy loam	Granular materials (35 pct. or less passing No. 200), Silty, or Clayey Gravel and Sand.	COARSE-GRAINED SOILS, Sands, Sands with fines, Clayey sand. COARSE-GRAINED SOILS, Sands, Sands with fines, Silty Sand.	Max: 4 Min: 1.4	Max: 8.4 Min: 6.6
3	22 inches	68 inches	sandy clay loam	Granular materials (35 pct. or less passing No. 200), Silty, or Clayey Gravel and Sand.	COARSE-GRAINED SOILS, Sands, Sands with fines, Clayey sand. COARSE-GRAINED SOILS, Sands, Sands with fines, Silty Sand.	Max: 4 Min: 1.4	Max: 8.4 Min: 6.6
4	68 inches	74 inches	gravelly sandy loam	Granular materials (35 pct. or less passing No. 200), Silty, or Clayey Gravel and Sand.	COARSE-GRAINED SOILS, Sands, Sands with fines, Clayey sand. COARSE-GRAINED SOILS, Sands, Sands with fines, Silty Sand.	Max: 4 Min: 1.4	Max: 8.4 Min: 6.6

## Soil Map ID: 7

Soil Component Name: **HANFORD** 

Soil Surface Texture: coarse sandy loam

Class B - Moderate infiltration rates. Deep and moderately deep, moderately well and well drained soils with moderately coarse Hydrologic Group:

textures.

Soil Drainage Class: Well drained

Hydric Status: Not hydric

Corrosion Potential - Uncoated Steel: Low

Depth to Bedrock Min: > 0 inches

Depth to Watertable Min: > 0 inches

			Soil Layer	r Information			
	Bou	ındary		Classi	fication	Saturated hydraulic conductivity micro m/sec	
Layer	Upper	Lower	Soil Texture Class	AASHTO Group	Unified Soil		
1	0 inches	7 inches	coarse sandy loam	Silt-Clay Materials (more than 35 pct. passing No. 200), Silty Soils.	COARSE-GRAINED SOILS, Sands, Sands with fines, Silty Sand.	Max: 141 Min: 42	Max: 7.8 Min: 5.6
2	7 inches	40 inches	fine sandy loam	Silt-Clay Materials (more than 35 pct. passing No. 200), Silty Soils.	COARSE-GRAINED SOILS, Sands, Sands with fines, Silty Sand.	Max: 141 Min: 42	Max: 7.8 Min: 5.6
3	40 inches	59 inches	stratified loamy sand to coarse sandy loam	Silt-Clay Materials (more than 35 pct. passing No. 200), Silty Soils.	COARSE-GRAINED SOILS, Sands, Sands with fines, Silty Sand.	Max: 141 Min: 42	Max: 7.8 Min: 5.6

## Soil Map ID: 8

Soil Component Name: MONSERATE

Soil Surface Texture: sandy loam

Hydrologic Group: Class C - Slow infiltration rates. Soils with layers impeding downward

movement of water, or soils with moderately fine or fine textures.

Soil Drainage Class: Well drained

Hydric Status: Not hydric

Corrosion Potential - Uncoated Steel: Low

Depth to Bedrock Min: > 0 inches

Depth to Watertable Min: > 0 inches

			Soil Layer	Information			
	Bou	ındary	Soil Texture Class	Classification		Saturated hydraulic	
Layer	Upper	Lower		AASHTO Group	Unified Soil	conductivity micro m/sec	
1	0 inches	9 inches	sandy loam	Silt-Clay Materials (more than 35 pct. passing No. 200), Silty Soils.	COARSE-GRAINED SOILS, Sands, Sands with fines, Silty Sand.	Max: 14 Min: 4	Max: 8.4 Min: 6.6
2	9 inches	27 inches	sandy clay loam	Silt-Clay Materials (more than 35 pct. passing No. 200), Silty Soils.	COARSE-GRAINED SOILS, Sands, Sands with fines, Silty Sand.	Max: 14 Min: 4	Max: 8.4 Min: 6.6
3	27 inches	44 inches	indurated	Silt-Clay Materials (more than 35 pct. passing No. 200), Silty Soils.	COARSE-GRAINED SOILS, Sands, Sands with fines, Silty Sand.	Max: 14 Min: 4	Max: 8.4 Min: 6.6
4	44 inches	57 inches	cemented	Silt-Clay Materials (more than 35 pct. passing No. 200), Silty Soils.	COARSE-GRAINED SOILS, Sands, Sands with fines, Silty Sand.	Max: 14 Min: 4	Max: 8.4 Min: 6.6
5	57 inches	70 inches	loamy coarse sand	Silt-Clay Materials (more than 35 pct. passing No. 200), Silty Soils.	COARSE-GRAINED SOILS, Sands, Sands with fines, Silty Sand.	Max: 14 Min: 4	Max: 8.4 Min: 6.6

## Soil Map ID: 9

Soil Component Name: FALLBROOK
Soil Surface Texture: fine sandy loam

Hydrologic Group: Class C - Slow infiltration rates. Soils with layers impeding downward

movement of water, or soils with moderately fine or fine textures.

Soil Drainage Class: Well drained

Hydric Status: Not hydric

Corrosion Potential - Uncoated Steel: Low

Depth to Bedrock Min: > 0 inches

Depth to Watertable Min: > 0 inches

	Soil Layer Information								
	Bou	ındary		Classi	fication	Saturated hydraulic conductivity micro m/sec			
Layer	Upper	Lower	Soil Texture Class	AASHTO Group	Unified Soil				
1	0 inches	14 inches	fine sandy loam	Silt-Clay Materials (more than 35 pct. passing No. 200), Silty Soils.	Not reported	Max: 0.42 Min: 0	Max: Min:		
2	14 inches	24 inches	sandy clay loam	Silt-Clay Materials (more than 35 pct. passing No. 200), Silty Soils.	Not reported	Max: 0.42 Min: 0	Max: Min:		
3	24 inches	27 inches	weathered bedrock	Silt-Clay Materials (more than 35 pct. passing No. 200), Silty Soils.	Not reported	Max: 0.42 Min: 0	Max: Min:		

Soil Map ID: 10

Soil Component Name: **EXETER** 

Soil Surface Texture: sandy loam

Class B - Moderate infiltration rates. Deep and moderately deep, moderately well and well drained soils with moderately coarse Hydrologic Group:

textures.

Soil Drainage Class: Well drained

Hydric Status: Not hydric

Corrosion Potential - Uncoated Steel: High

Depth to Bedrock Min: > 0 inches

Depth to Watertable Min: > 0 inches

			Soil Layer	Information			
	Bou	ındary		Classit	fication	Saturated hydraulic	Soil Reaction (pH)
Layer	Upper	Lower	Soil Texture Class	AASHTO Group	Unified Soil	conductivity micro m/sec	
1	0 inches	16 inches	sandy loam	Silt-Clay Materials (more than 35 pct. passing No. 200), Silty Soils.	FINE-GRAINED SOILS, Silts and Clays (liquid limit less than 50%), silt.	Max: 4 Min: 1.4	Max: 8.4 Min: 7.4
2	16 inches	37 inches	sandy clay loam	Silt-Clay Materials (more than 35 pct. passing No. 200), Silty Soils.	FINE-GRAINED SOILS, Silts and Clays (liquid limit less than 50%), silt.	Max: 4 Min: 1.4	Max: 8.4 Min: 7.4
3	37 inches	50 inches	indurated	Silt-Clay Materials (more than 35 pct. passing No. 200), Silty Soils.	FINE-GRAINED SOILS, Silts and Clays (liquid limit less than 50%), silt.	Max: 4 Min: 1.4	Max: 8.4 Min: 7.4
4	50 inches	59 inches	stratified sandy loam to silt loam	Silt-Clay Materials (more than 35 pct. passing No. 200), Silty Soils.	FINE-GRAINED SOILS, Silts and Clays (liquid limit less than 50%), silt.	Max: 4 Min: 1.4	Max: 8.4 Min: 7.4

## **LOCAL / REGIONAL WATER AGENCY RECORDS**

EDR Local/Regional Water Agency records provide water well information to assist the environmental professional in assessing sources that may impact ground water flow direction, and in forming an opinion about the impact of contaminant migration on nearby drinking water wells.

## WELL SEARCH DISTANCE INFORMATION

DATABASE SEARCH DISTANCE (miles)

Federal USGS 1.000

Federal FRDS PWS Nearest PWS within 1 mile

State Database 1.000

## FEDERAL USGS WELL INFORMATION

MAP ID WELL ID LOCATION FROM TP

## FEDERAL USGS WELL INFORMATION

MAP ID	WELL ID	LOCATION FROM TP
A1	USGS40000138614	1/2 - 1 Mile East
C35	USGS40000138620	1/2 - 1 Mile East

### FEDERAL FRDS PUBLIC WATER SUPPLY SYSTEM INFORMATION

MAP ID WELL ID FROM TP

No PWS System Found

Note: PWS System location is not always the same as well location.

## STATE DATABASE WELL INFORMATION

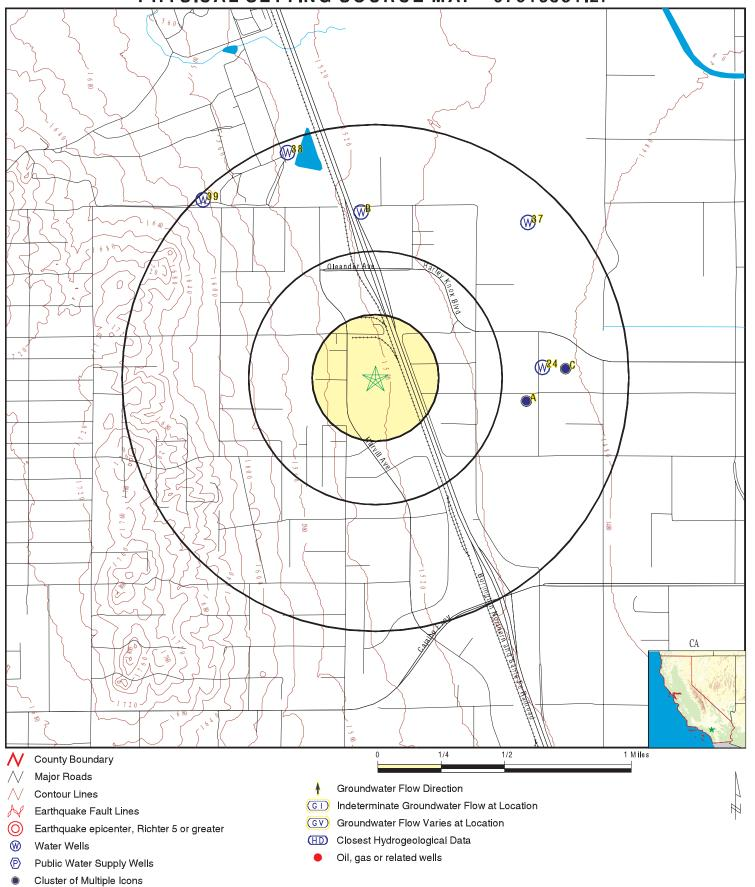
MAP ID	WELL ID	LOCATION FROM TP
A2 A3 B4 A5 B6 B7 B8 B9 B10 B11 B12 B13 B14 B15 B16 B17 B18 B19 B20 B21 B22 B23 24 B25 B26 B27 B28	CAUSGSN00002987 CADWR9000005902 CAEDF0000022393 CADWR0000037413 CAEDF0000048298 CAEDF0000115797 CAEDF0000115797 CAEDF0000118926 CAEDF000031052 CAEDF0000031052 CAEDF00000119358 CAEDF00000119358 CAEDF0000133212 CAEDF0000092047 CAEDF0000097222 CAEDF0000097222 CAEDF000005173 CAEDF000005173 CAEDF000005173 CAEDF000005915 CAEDF0000073962 CAEDF0000073962 CAEDF0000012342 CAEDF0000012342 CAEDF0000012342 CAEDF0000012342 CAEDF0000012343	1/2 - 1 Mile East 1/2 - 1 Mile East 1/2 - 1 Mile East 1/2 - 1 Mile North
B29 B30 B31 B32 B33 B34 C36	CAEDF0000096670 CAEDF0000019985 CAEDF0000072358 CAEDF0000100210 CAEDF0000076742 CAEDF0000132144 CAUSGSN00003468 CADWR0000027443	1/2 - 1 Mile North 1/2 - 1 Mile East 1/2 - 1 Mile NE

# **GEOCHECK<sup>®</sup> - PHYSICAL SETTING SOURCE SUMMARY**

## STATE DATABASE WELL INFORMATION

MAP ID	WELL ID	LOCATION FROM TP
38	CAEDF00000083190	1/2 - 1 Mile NNW
39	CAEDF0000092539	1/2 - 1 Mile NW

# PHYSICAL SETTING SOURCE MAP - 07015351.2r



SITE NAME: Majestic Fwy Business Center

ADDRESS: Building #17

Perris ČA 92570 LAT/LONG: 33.856395 / 117.259468 CLIENT: SCS Engineers CONTACT: Kim Braun INQUIRY#: 07015351.2r

DATE: June 10, 2022 6:14 pm

Copyright © 2022 EDR, Inc. © 2015 TomTom Rel. 2015.

### **GEOCHECK®-PHYSICAL SETTING SOURCE MAP FINDINGS**

Map ID Direction Distance

Elevation Database EDR ID Number

East

FED USGS USGS40000138614

Well

1/2 - 1 Mile Lower

Organization ID: USGS-CA

Organization Name: USGS California Water Science Center
Monitor Location: 004S004W01G001S Type:

Description:Not ReportedHUC:18070202Drainage Area:Not ReportedDrainage Area Units:Not ReportedContrib Drainage Area:Not ReportedContrib Drainage Area Units:Not Reported

Aquifer: California Coastal Basin aquifers

Formation Type: Not Reported Aquifer Type: Not Reported Construction Date: Not Reported Well Depth: Not Reported Well Depth Units: Not Reported Well Hole Depth: Not Reported

Well Hole Depth Units: Not Reported

A2
East CA WELLS CAUSGSN00002987

1/2 - 1 Mile Lower

Well ID: USGS-335119117145401 Well Type: UNK

Source: United States Geological Survey

Other Name: USGS-335119117145401 GAMA PFAS Testing: Not Reported

 $Groundwater\ Quality\ Data: \\ https://gamagroundwater.waterboards.ca.gov/gama/gamamap/public/GamaDataDisplay.asp?dataset=USGSNEW\&s$ 

amp\_date=&global\_id=&assigned\_name=USGS-335119117145401&store\_num=

GeoTracker Data: Not Reported

A3
East CA WELLS CADWR900005902

1/2 - 1 Mile Lower

State Well #:Not ReportedStation ID:48247Well Name:EMWD12474Basin Name:San JacintoWell Use:IrrigationWell Type:Single WellWell Depth:0Well Completion Rpt #:Not Reported

B4
North CA WELLS CAEDF0000022393

North 1/2 - 1 Mile Lower

 Well ID:
 T0606500307-MW13
 Well Type:
 MONITORING

 Source:
 EDF
 Other Name:
 MW13

GAMA PFAS Testing: Not Reported

Groundwater Quality Data: https://gamagroundwater.waterboards.ca.gov/gama/gamamap/public/GamaDataDisplay.asp?dataset=EDF&samp\_

date=&global\_id=T0606500307&assigned\_name=MW13&store\_num=

GeoTracker Data: https://geotracker.waterboards.ca.gov/profile\_report.asp?cmd=MWEDFResults&global\_id=T0606500307&assi

gned\_name=MW13

## **GEOCHECK®- PHYSICAL SETTING SOURCE MAP FINDINGS**

Map ID Direction Distance

Elevation Database EDR ID Number

A5 ESE

1/2 - 1 Mile

Lower

Well ID: 04S04W01G001S Well Type: UNK

Source: Department of Water Resources

Other Name: 04S04W01G001S GAMA PFAS Testing: Not Reported

Groundwater Quality Data: https://gamagroundwater.waterboards.ca.gov/gama/gamamap/public/GamaDataDisplay.asp?dataset=DWR&samp\_

**CA WELLS** 

CADWR0000037413

date=&global\_id=&assigned\_name=04S04W01G001S&store\_num=

GeoTracker Data: Not Reported

B6 North CA WELLS CAEDF0000048298

1/2 - 1 Mile Lower

Well ID: T0606500307-MW5 Well Type: MONITORING

Source: EDF Other Name: MW5

GAMA PFAS Testing: Not Reported

Groundwater Quality Data: https://gamagroundwater.waterboards.ca.gov/gama/gamamap/public/GamaDataDisplay.asp?dataset=EDF&samp\_

date=&global\_id=T0606500307&assigned\_name=MW5&store\_num=

GeoTracker Data: https://geotracker.waterboards.ca.gov/profile\_report.asp?cmd=MWEDFResults&global\_id=T0606500307&assi

gned\_name=MW5

B7
North
CA WELLS CAEDF0000108797

1/2 - 1 Mile Lower

 Well ID:
 T0606500307-MW 5
 Well Type:
 MONITORING

Source: EDF Other Name: MW 5
GAMA PFAS Testing: Not Reported

Groundwater Quality Data: https://gamagroundwater.waterboards.ca.gov/gama/gamamap/public/GamaDataDisplay.asp?dataset=EDF&samp\_

date=&global\_id=T0606500307&assigned\_name=MW 5&store\_num=

GeoTracker Data: https://geotracker.waterboards.ca.gov/profile\_report.asp?cmd=MWEDFResults&global\_id=T0606500307&assi

gned\_name=MW 5

1/2 - 1 Mile Lower

Well ID: T0606500307-MW7 Well Type: MONITORING

Source: EDF Other Name: MW7

GAMA PFAS Testing: Not Reported

Groundwater Quality Data: https://gamagroundwater.waterboards.ca.gov/gama/gamamap/public/GamaDataDisplay.asp?dataset=EDF&samp\_

date=&global\_id=T0606500307&assigned\_name=MW7&store\_num=

GeoTracker Data: https://geotracker.waterboards.ca.gov/profile\_report.asp?cmd=MWEDFResults&global\_id=T0606500307&assi

gned\_name=MW7

Map ID Direction Distance

Elevation Database EDR ID Number

B9 North

CA WELLS CAEDF0000043356

1/2 - 1 Mile Lower

Well ID: T0606500307-MW 7 Well Type: MONITORING

Source: EDF Other Name: MW 7

GAMA PFAS Testing: Not Reported

Groundwater Quality Data: https://gamagroundwater.waterboards.ca.gov/gama/gamamap/public/GamaDataDisplay.asp?dataset=EDF&samp\_

date=&global\_id=T0606500307&assigned\_name=MW 7&store\_num=

GeoTracker Data: https://geotracker.waterboards.ca.gov/profile\_report.asp?cmd=MWEDFResults&global\_id=T0606500307&assi

gned\_name=MW 7

B10
North CA WELLS CAEDF0000118926

North 1/2 - 1 Mile Lower

 Well ID:
 T0606500307-MW11
 Well Type:
 MONITORING

 Source:
 EDF
 Other Name:
 MW11

GAMA PFAS Testing: Not Reported

Groundwater Quality Data: https://gamagroundwater.waterboards.ca.gov/gama/gamamap/public/GamaDataDisplay.asp?dataset=EDF&samp\_

date=&global\_id=T0606500307&assigned\_name=MW11&store\_num=

GeoTracker Data: https://geotracker.waterboards.ca.gov/profile\_report.asp?cmd=MWEDFResults&global\_id=T0606500307&assi

gned\_name=MW11

B11
North CA WELLS CAEDF0000031052

1/2 - 1 Mile Lower

 Well ID:
 T0606500307-MW 11
 Well Type:
 MONITORING

Source: EDF Other Name: MW 11

GAMA PFAS Testing: Not Reported

Groundwater Quality Data: https://gamagroundwater.waterboards.ca.gov/gama/gamamap/public/GamaDataDisplay.asp?dataset=EDF&samp\_date=&qlobal\_id=T0606500307&assigned\_name=MW 11&store\_num=

GeoTracker Data: https://geotracker.waterboards.ca.gov/profile\_report.asp?cmd=MWEDFResults&global\_id=T0606500307&assi

gned\_name=MW 11

B12
North
1/2 - 1 Mile

CA WELLS CAEDF0000040148

Lower

 Well ID:
 T0606500307-DPE2
 Well Type:
 MONITORING

 Source:
 EDF
 Other Name:
 DPE2

GAMA PFAS Testing: Not Reported

Groundwater Quality Data: https://gamagroundwater.waterboards.ca.gov/gama/gamamap/public/GamaDataDisplay.asp?dataset=EDF&samp\_

date=&global\_id=T0606500307&assigned\_name=DPE2&store\_num=

GeoTracker Data: https://geotracker.waterboards.ca.gov/profile\_report.asp?cmd=MWEDFResults&global\_id=T0606500307&assi

gned\_name=DPE2

Map ID Direction Distance

Elevation Database EDR ID Number

B13 North

CA WELLS CAEDF0000119358

CAEDF0000092047

**CA WELLS** 

1/2 - 1 Mile Lower

Well ID: T0606500307-MW10 Well Type: MONITORING

Source: EDF Other Name: MW10

GAMA PFAS Testing: Not Reported

Groundwater Quality Data: https://gamagroundwater.waterboards.ca.gov/gama/gamamap/public/GamaDataDisplay.asp?dataset=EDF&samp\_

date=&global\_id=T0606500307&assigned\_name=MW10&store\_num=

GeoTracker Data: https://geotracker.waterboards.ca.gov/profile\_report.asp?cmd=MWEDFResults&global\_id=T0606500307&assi

gned\_name=MW10

B14

North 1/2 - 1 Mile Lower

 Well ID:
 T0606500307-MW 10
 Well Type:
 MONITORING

 Source:
 EDF
 Other Name:
 MW 10

GAMA PFAS Testing: Not Reported

Groundwater Quality Data: https://gamagroundwater.waterboards.ca.gov/gama/gamamap/public/GamaDataDisplay.asp?dataset=EDF&samp\_

date=&global\_id=T0606500307&assigned\_name=MW 10&store\_num=

GeoTracker Data: https://geotracker.waterboards.ca.gov/profile\_report.asp?cmd=MWEDFResults&global\_id=T0606500307&assi

gned\_name=MW 10

B15
North CA WELLS CAEDF0000133212

1/2 - 1 Mile Lower

Well ID: T0606500307-MW 6 Well Type: MONITORING

Source: EDF Other Name: MW 6

GAMA PFAS Testing: Not Reported

Groundwater Quality Data: https://gamagroundwater.waterboards.ca.gov/gama/gamamap/public/GamaDataDisplay.asp?dataset=EDF&samp\_

date=&global\_id=T0606500307&assigned\_name=MW 6&store\_num=

GeoTracker Data: https://geotracker.waterboards.ca.gov/profile\_report.asp?cmd=MWEDFResults&global\_id=T0606500307&assi

gned\_name=MW 6

B16
North
CA WELLS CAEDF0000097222
1/2 - 1 Mile

Lower

Well ID: T0606500307-MW6 Well Type: MONITORING

Source: EDF Other Name: MW6

GAMA PFAS Testing: Not Reported

Groundwater Quality Data: https://gamagroundwater.waterboards.ca.gov/gama/gamamap/public/GamaDataDisplay.asp?dataset=EDF&samp\_

date=&global\_id=T0606500307&assigned\_name=MW6&store\_num=

GeoTracker Data: https://geotracker.waterboards.ca.gov/profile\_report.asp?cmd=MWEDFResults&global\_id=T0606500307&assi

gned\_name=MW6

Map ID Direction Distance

EDR ID Number Elevation Database

**B17** North

**CA WELLS** CAEDF0000080414

CAEDF0000035156

**CA WELLS** 

1/2 - 1 Mile Lower

> Well ID: T0606500307-MW 12 Well Type: MONITORING **EDF** Other Name: MW 12 Source:

**GAMA PFAS Testing:** Not Reported

Groundwater Quality Data: https://gamagroundwater.waterboards.ca.gov/gama/gamamap/public/GamaDataDisplay.asp?dataset=EDF&samp\_

date=&global\_id=T0606500307&assigned\_name=MW 12&store\_num=

GeoTracker Data: https://geotracker.waterboards.ca.gov/profile\_report.asp?cmd=MWEDFResults&global\_id=T0606500307&assi

gned\_name=MW 12

**B18** 

North 1/2 - 1 Mile Lower

> Well ID: T0606500307-MW12 Well Type: MONITORING Source: **FDF** Other Name: MW12

**GAMA PFAS Testing:** Not Reported

Groundwater Quality Data: https://gamagroundwater.waterboards.ca.gov/gama/gamamap/public/GamaDataDisplay.asp?dataset=EDF&samp\_

date=&global\_id=T0606500307&assigned\_name=MW12&store\_num=

https://geotracker.waterboards.ca.gov/profile\_report.asp?cmd=MWEDFResults&global\_id=T0606500307&assi GeoTracker Data:

gned\_name=MW12

**B19** North **CA WELLS** CAEDF0000117529

1/2 - 1 Mile Lower

Groundwater Quality Data:

**MONITORING** Well ID: T0606500307-MW 2 Well Type:

**EDF** Other Name: MW<sub>2</sub> Source:

GAMA PFAS Testing: Not Reported

date=&global\_id=T0606500307&assigned\_name=MW 2&store\_num=

https://gamagroundwater.waterboards.ca.gov/gama/gamamap/public/GamaDataDisplay.asp?dataset=EDF&samp\_

GeoTracker Data: https://geotracker.waterboards.ca.gov/profile\_report.asp?cmd=MWEDFResults&global\_id=T0606500307&assi

gned\_name=MW 2

**B20** CAEDF0000129092 **CA WELLS** North 1/2 - 1 Mile

Lower

Well Type: Well ID: T0606500307-DPE6 **MONITORING EDF** Other Name: DPE6 Source:

GAMA PFAS Testing:

Groundwater Quality Data: https://gamagroundwater.waterboards.ca.gov/gama/gamamap/public/GamaDataDisplay.asp?dataset=EDF&samp\_

date=&global\_id=T0606500307&assigned\_name=DPE6&store\_num=

GeoTracker Data: https://geotracker.waterboards.ca.gov/profile\_report.asp?cmd=MWEDFResults&global\_id=T0606500307&assi

gned\_name=DPE6

Map ID Direction Distance

EDR ID Number Elevation Database

**B21** North

**CA WELLS** CAEDF0000061536

1/2 - 1 Mile Lower

> Well ID: T0606500307-MW2 Well Type: MONITORING

**EDF** Other Name: MW2 Source:

**GAMA PFAS Testing:** Not Reported

Groundwater Quality Data: https://gamagroundwater.waterboards.ca.gov/gama/gamamap/public/GamaDataDisplay.asp?dataset=EDF&samp\_

date=&global\_id=T0606500307&assigned\_name=MW2&store\_num=

GeoTracker Data: https://geotracker.waterboards.ca.gov/profile\_report.asp?cmd=MWEDFResults&global\_id=T0606500307&assi

gned\_name=MW2

**B22 CA WELLS** CAEDF0000005173

North 1/2 - 1 Mile Lower

> Well ID: T0606500307-DPE3 Well Type: MONITORING

Source: **EDF** Other Name: DPE3

GAMA PFAS Testing: Not Reported

Groundwater Quality Data: https://gamagroundwater.waterboards.ca.gov/gama/gamamap/public/GamaDataDisplay.asp?dataset=EDF&samp

date=&global\_id=T0606500307&assigned\_name=DPE3&store\_num=

https://geotracker.waterboards.ca.gov/profile\_report.asp?cmd=MWEDFResults&global\_id=T0606500307&assi GeoTracker Data:

gned\_name=DPE3

**B23** North **CA WELLS** CAEDF0000085382

1/2 - 1 Mile Lower

> **MONITORING** Well ID: T0606500307-DPE1 Well Type:

Source: **EDF** Other Name: DPE1

GAMA PFAS Testing: Not Reported

Groundwater Quality Data: https://gamagroundwater.waterboards.ca.gov/gama/gamamap/public/GamaDataDisplay.asp?dataset=EDF&samp\_

date=&global\_id=T0606500307&assigned\_name=DPE1&store\_num= GeoTracker Data: https://geotracker.waterboards.ca.gov/profile\_report.asp?cmd=MWEDFResults&global\_id=T0606500307&assi

gned\_name=DPE1

**CA WELLS** CADWR9000005915 **East** 1/2 - 1 Mile

Lower

State Well #: Not Reported Station ID: 48246 Well Name: EMWD12471 Basin Name: San Jacinto Well Use: Irrigation Well Type: Single Well Well Depth: Well Completion Rpt #: Not Reported

Map ID Direction Distance

EDR ID Number Elevation Database

**B25** North

**CA WELLS** CAEDF0000000743

1/2 - 1 Mile Lower

> Well ID: T0606500307-DPE5 Well Type: MONITORING

DPE5 Source: **EDF** Other Name:

**GAMA PFAS Testing:** Not Reported

Groundwater Quality Data: https://gamagroundwater.waterboards.ca.gov/gama/gamamap/public/GamaDataDisplay.asp?dataset=EDF&samp\_

date=&global\_id=T0606500307&assigned\_name=DPE5&store\_num=

GeoTracker Data: https://geotracker.waterboards.ca.gov/profile\_report.asp?cmd=MWEDFResults&global\_id=T0606500307&assi

gned\_name=DPE5

**B26** CAEDF0000073962 **CA WELLS** North

1/2 - 1 Mile Lower

> Well ID: T0606500307-DPE4 Well Type: MONITORING

Source: **FDF** Other Name: DPE4

GAMA PFAS Testing: Not Reported

Groundwater Quality Data: https://gamagroundwater.waterboards.ca.gov/gama/gamamap/public/GamaDataDisplay.asp?dataset=EDF&samp\_

date=&global\_id=T0606500307&assigned\_name=DPE4&store\_num=

https://geotracker.waterboards.ca.gov/profile\_report.asp?cmd=MWEDFResults&global\_id=T0606500307&assi GeoTracker Data:

gned\_name=DPE4

**B27 CA WELLS** CAEDF0000012342 North

1/2 - 1 Mile Lower

> **MONITORING** Well ID: T0606500307-MW 8 Well Type:

**EDF** Other Name: 8 WM Source:

GAMA PFAS Testing: Not Reported

Groundwater Quality Data: https://gamagroundwater.waterboards.ca.gov/gama/gamamap/public/GamaDataDisplay.asp?dataset=EDF&samp\_

date=&global\_id=T0606500307&assigned\_name=MW 8&store\_num= GeoTracker Data: https://geotracker.waterboards.ca.gov/profile\_report.asp?cmd=MWEDFResults&global\_id=T0606500307&assi

**B28** CAEDF0000133677 **CA WELLS** North 1/2 - 1 Mile

Lower

Well ID: T0606500307-MW 1 Well Type: **MONITORING EDF** Other Name: MW 1 Source:

GAMA PFAS Testing:

Groundwater Quality Data: https://gamagroundwater.waterboards.ca.gov/gama/gamamap/public/GamaDataDisplay.asp?dataset=EDF&samp\_

date=&global\_id=T0606500307&assigned\_name=MW 1&store\_num=

GeoTracker Data: https://geotracker.waterboards.ca.gov/profile\_report.asp?cmd=MWEDFResults&global\_id=T0606500307&assi

gned\_name=MW 1

gned\_name=MW 8

Map ID Direction Distance

EDR ID Number Elevation Database

**B29** North

**CA WELLS** CAEDF0000096670

1/2 - 1 Mile Lower

> Well ID: T0606500307-MW1 Well Type: MONITORING

Source: **EDF** Other Name: MW1

**GAMA PFAS Testing:** Not Reported

Groundwater Quality Data: https://gamagroundwater.waterboards.ca.gov/gama/gamamap/public/GamaDataDisplay.asp?dataset=EDF&samp\_

date=&global\_id=T0606500307&assigned\_name=MW1&store\_num=

GeoTracker Data: https://geotracker.waterboards.ca.gov/profile\_report.asp?cmd=MWEDFResults&global\_id=T0606500307&assi

gned\_name=MW1

**B30 CA WELLS** CAEDF0000019985

North 1/2 - 1 Mile Lower

> Well ID: T0606500307-MW 4 Well Type: MONITORING

Source: **FDF** Other Name: MW 4

GAMA PFAS Testing: Not Reported

Groundwater Quality Data: https://gamagroundwater.waterboards.ca.gov/gama/gamamap/public/GamaDataDisplay.asp?dataset=EDF&samp\_

date=&global\_id=T0606500307&assigned\_name=MW 4&store\_num=

https://geotracker.waterboards.ca.gov/profile\_report.asp?cmd=MWEDFResults&global\_id=T0606500307&assi GeoTracker Data:

gned\_name=MW 4

**B31 CA WELLS** CAEDF0000072358 North

1/2 - 1 Mile Lower

Groundwater Quality Data:

**MONITORING** Well ID: T0606500307-MW 3 Well Type:

**EDF** Other Name: MW<sub>3</sub> Source:

GAMA PFAS Testing: Not Reported

date=&global\_id=T0606500307&assigned\_name=MW 3&store\_num=

https://gamagroundwater.waterboards.ca.gov/gama/gamamap/public/GamaDataDisplay.asp?dataset=EDF&samp\_

GeoTracker Data: https://geotracker.waterboards.ca.gov/profile\_report.asp?cmd=MWEDFResults&global\_id=T0606500307&assi

gned\_name=MW 3

**B32** CAEDF0000100210 **CA WELLS** North

1/2 - 1 Mile Lower

> Well Type: Well ID: T0606500307-MW3 **MONITORING**

**EDF** Other Name: MW3 Source:

GAMA PFAS Testing:

Groundwater Quality Data: https://gamagroundwater.waterboards.ca.gov/gama/gamamap/public/GamaDataDisplay.asp?dataset=EDF&samp\_

date=&global\_id=T0606500307&assigned\_name=MW3&store\_num=

GeoTracker Data: https://geotracker.waterboards.ca.gov/profile\_report.asp?cmd=MWEDFResults&global\_id=T0606500307&assi

gned name=MW3

Map ID Direction Distance

EDR ID Number Elevation Database

**B33** North

**CA WELLS** CAEDF0000076742

1/2 - 1 Mile Lower

> Well ID: T0606500307-MW9 Well Type: MONITORING

**EDF** Other Name: MW9 Source:

**GAMA PFAS Testing:** Not Reported

Groundwater Quality Data: https://gamagroundwater.waterboards.ca.gov/gama/gamamap/public/GamaDataDisplay.asp?dataset=EDF&samp\_

date=&global\_id=T0606500307&assigned\_name=MW9&store\_num=

GeoTracker Data: https://geotracker.waterboards.ca.gov/profile\_report.asp?cmd=MWEDFResults&global\_id=T0606500307&assi

gned\_name=MW9

**B34 CA WELLS** CAEDF0000132144 North

1/2 - 1 Mile Lower

> Well ID: T0606500307-MW 9 Well Type: MONITORING Source: **EDF** Other Name: MW 9

**GAMA PFAS Testing:** Not Reported

Groundwater Quality Data: https://gamagroundwater.waterboards.ca.gov/gama/gamamap/public/GamaDataDisplay.asp?dataset=EDF&samp

date=&global\_id=T0606500307&assigned\_name=MW 9&store\_num=

https://geotracker.waterboards.ca.gov/profile\_report.asp?cmd=MWEDFResults&global\_id=T0606500307&assi GeoTracker Data:

gned\_name=MW 9

C35 **FED USGS** USGS40000138620 East

1/2 - 1 Mile Lower

> Organization ID: **USGS-CA**

Organization Name: USGS California Water Science Center Monitor Location: 004S004W01A001S Type: Well Description: Not Reported HUC: 18070202 Drainage Area: Drainage Area Units: Not Reported Not Reported Contrib Drainage Area: Contrib Drainage Area Unts:

Aquifer:

California Coastal Basin aquifers

Not Reported

Formation Type: Not Reported Aquifer Type: Not Reported Construction Date: Not Reported Well Depth: Not Reported Well Depth Units: Not Reported Well Hole Depth: Not Reported

Well Hole Depth Units: Not Reported

C36 **CA WELLS** CAUSGSN00003468 East

1/2 - 1 Mile Lower

> Well ID: USGS-335125117144401 Well Type: UNK

United States Geological Survey Source:

Other Name: USGS-335125117144401 GAMA PFAS Testing: Not Reported

Groundwater Quality Data: https://gamagroundwater.waterboards.ca.gov/gama/gamamap/public/GamaDataDisplay.asp?dataset=USGSNEW&s

amp\_date=&global\_id=&assigned\_name=USGS-335125117144401&store\_num=

GeoTracker Data: Not Reported Not Reported

Map ID Direction Distance

Elevation Database EDR ID Number

NE

1/2 - 1 Mile Lower

Well ID: 03S04W36K001S Well Type:

Source: Department of Water Resources

Other Name: 03S04W36K001S GAMA PFAS Testing: Not Reported

Groundwater Quality Data: https://gamagroundwater.waterboards.ca.gov/gama/gamamap/public/GamaDataDisplay.asp?dataset=DWR&samp\_

**CA WELLS** 

UNK

CADWR0000027443

date=&global\_id=&assigned\_name=03S04W36K001S&store\_num=

GeoTracker Data: Not Reported

38 NNW CA WELLS CAEDF0000083190

1/2 - 1 Mile Higher

 Well ID:
 T0606545483-MW-5
 Well Type:
 MONITORING

 Source:
 EDF
 Other Name:
 MW-5

GAMA PFAS Testing: Not Reported

Groundwater Quality Data: https://gamagroundwater.waterboards.ca.gov/gama/gamamap/public/GamaDataDisplay.asp?dataset=EDF&samp\_

date=&global id=T0606545483&assigned name=MW-5&store num=

GeoTracker Data: https://geotracker.waterboards.ca.gov/profile\_report.asp?cmd=MWEDFResults&global\_id=T0606545483&assi

gned\_name=MW-5

39 NW CA WELLS CAEDF0000092539

1/2 - 1 Mile Higher

Well ID: T0606545483-MW-1 Well Type: MONITORING

Source: EDF Other Name: MW-1

GAMA PFAS Testing: Not Reported

Groundwater Quality Data: https://gamagroundwater.waterboards.ca.gov/gama/gamamap/public/GamaDataDisplay.asp?dataset=EDF&samp\_

date=&global\_id=T0606545483&assigned\_name=MW-1&store\_num=

GeoTracker Data: https://geotracker.waterboards.ca.gov/profile\_report.asp?cmd=MWEDFResults&global\_id=T0606545483&assi

gned\_name=MW-1

# AREA RADON INFORMATION

State Database: CA Radon

Radon Test Results

Zipcode	Num Tests	> 4 pCi/L	
	<del></del>		
92570	2	0	

# Federal EPA Radon Zone for RIVERSIDE County: 2

Note: Zone 1 indoor average level > 4 pCi/L.

: Zone 2 indoor average level >= 2 pCi/L and <= 4 pCi/L.

: Zone 3 indoor average level < 2 pCi/L.

Federal Area Radon Information for RIVERSIDE COUNTY, CA

Number of sites tested: 12

Area	Average Activity	% <4 pCi/L	% 4-20 pCi/L	% >20 pCi/L
Living Area - 1st Floor	0.117 pCi/L	100%	0%	0%
Living Area - 2nd Floor	0.450 pCi/L	100%	0%	0%
Basement	1.700 pCi/L	100%	0%	0%

# PHYSICAL SETTING SOURCE RECORDS SEARCHED

#### **TOPOGRAPHIC INFORMATION**

USGS 7.5' Digital Elevation Model (DEM)

Source: United States Geologic Survey

EDR acquired the USGS 7.5' Digital Elevation Model in 2002 and updated it in 2006. The 7.5 minute DEM corresponds to the USGS 1:24,000- and 1:25,000-scale topographic quadrangle maps. The DEM provides elevation data with consistent elevation units and projection.

Current USGS 7.5 Minute Topographic Map Source: U.S. Geological Survey

### HYDROLOGIC INFORMATION

Flood Zone Data: This data was obtained from the Federal Emergency Management Agency (FEMA). It depicts 100-year and 500-year flood zones as defined by FEMA. It includes the National Flood Hazard Layer (NFHL) which incorporates Flood Insurance Rate Map (FIRM) data and Q3 data from FEMA in areas not covered by NFHL.

Source: FEMA

Telephone: 877-336-2627

Date of Government Version: 2003, 2015

NWI: National Wetlands Inventory. This data, available in select counties across the country, was obtained by EDR in 2002, 2005 and 2010 from the U.S. Fish and Wildlife Service.

State Wetlands Data: Wetland Inventory Source: Department of Fish and Wildlife

Telephone: 916-445-0411

### HYDROGEOLOGIC INFORMATION

AQUIFLOW<sup>R</sup> Information System

Source: EDR proprietary database of groundwater flow information

EDR has developed the AQUIFLOW Information System (AIS) to provide data on the general direction of groundwater flow at specific points. EDR has reviewed reports submitted to regulatory authorities at select sites and has extracted the date of the report, hydrogeologically determined groundwater flow direction and depth to water table information.

### **GEOLOGIC INFORMATION**

Geologic Age and Rock Stratigraphic Unit

Source: P.G. Schruben, R.E. Arndt and W.J. Bawiec, Geology of the Conterminous U.S. at 1:2,500,000 Scale - A digital representation of the 1974 P.B. King and H.M. Beikman Map, USGS Digital Data Series DDS - 11 (1994).

STATSGO: State Soil Geographic Database

Source: Department of Agriculture, Natural Resources Conservation Service (NRCS)

The U.S. Department of Agriculture's (USDA) Natural Resources Conservation Service (NRCS) leads the national Conservation Soil Survey (NCSS) and is responsible for collecting, storing, maintaining and distributing soil survey information for privately owned lands in the United States. A soil map in a soil survey is a representation of soil patterns in a landscape. Soil maps for STATSGO are compiled by generalizing more detailed (SSURGO) soil survey maps.

SSURGO: Soil Survey Geographic Database

Source: Department of Agriculture, Natural Resources Conservation Service (NRCS)

Telephone: 800-672-5559

SSURGO is the most detailed level of mapping done by the Natural Resources Conservation Service, mapping scales generally range from 1:12,000 to 1:63,360. Field mapping methods using national standards are used to construct the soil maps in the Soil Survey Geographic (SSURGO) database. SSURGO digitizing duplicates the original soil survey maps. This level of mapping is designed for use by landowners, townships and county natural resource planning and management.

# PHYSICAL SETTING SOURCE RECORDS SEARCHED

### LOCAL / REGIONAL WATER AGENCY RECORDS

FEDERAL WATER WELLS

PWS: Public Water Systems

Source: EPA/Office of Drinking Water

Telephone: 202-564-3750

Public Water System data from the Federal Reporting Data System. A PWS is any water system which provides water to at least 25 people for at least 60 days annually. PWSs provide water from wells, rivers and other sources.

PWS ENF: Public Water Systems Violation and Enforcement Data

Source: EPA/Office of Drinking Water

Telephone: 202-564-3750

Violation and Enforcement data for Public Water Systems from the Safe Drinking Water Information System (SDWIS) after August 1995. Prior to August 1995, the data came from the Federal Reporting Data System (FRDS).

USGS Water Wells: USGS National Water Inventory System (NWIS)

This database contains descriptive information on sites where the USGS collects or has collected data on surface water and/or groundwater. The groundwater data includes information on wells, springs, and other sources of groundwater.

#### OTHER STATE DATABASE INFORMATION

Groundwater Ambient Monitoring & Assessment Program

State Water Resources Control Board

Telephone: 916-341-5577

The GAMA Program is Californias comprehensive groundwater quality monitoring program. GAMA collects data by testing the untreated, raw water in different types of wells for naturally-occurring and man-made chemicals. The GAMA data includes Domestic, Monitoring and Municipal well types from the following sources, Department of Water Resources, Department of Heath Services, EDF, Agricultural Lands, Lawrence Livermore National Laboratory, Department of Pesticide Regulation, United States Geological Survey, Groundwater Ambient Monitoring and Assessment Program and Local Groundwater Projects.

Water Well Database

Source: Department of Water Resources

Telephone: 916-651-9648

California Drinking Water Quality Database Source: Department of Public Health

Telephone: 916-324-2319

The database includes all drinking water compliance and special studies monitoring for the state of California since 1984. It consists of over 3,200,000 individual analyses along with well and water system information.

California Oil and Gas Well Locations

Source: Dept of Conservation, Geologic Energy Management Division

Telephone: 916-323-1779

Oil and Gas well locations in the state.

California Earthquake Fault Lines

Source: California Division of Mines and Geology

The fault lines displayed on EDR's Topographic map are digitized quaternary fault lines prepared in 1975 by the United State Geological Survey. Additional information (also from 1975) regarding activity at specific fault lines comes from California's Preliminary Fault Activity Map prepared by the California Division of Mines and Geology.

**RADON** 

State Database: CA Radon

Source: Department of Public Health

Telephone: 916-210-8558 Radon Database for California

# PHYSICAL SETTING SOURCE RECORDS SEARCHED

Area Radon Information

Source: USGS

Telephone: 703-356-4020

The National Radon Database has been developed by the U.S. Environmental Protection Agency

(USEPA) and is a compilation of the EPA/State Residential Radon Survey and the National Residential Radon Survey. The study covers the years 1986 - 1992. Where necessary data has been supplemented by information collected at

private sources such as universities and research institutions.

EPA Radon Zones Source: EPA

Telephone: 703-356-4020

Sections 307 & 309 of IRAA directed EPA to list and identify areas of U.S. with the potential for elevated indoor

radon levels.

### **OTHER**

Airport Landing Facilities: Private and public use landing facilities

Source: Federal Aviation Administration, 800-457-6656

Epicenters: World earthquake epicenters, Richter 5 or greater

Source: Department of Commerce, National Oceanic and Atmospheric Administration

California Earthquake Fault Lines: The fault lines displayed on EDR's Topographic map are digitized quaternary fault lines, prepared in 1975 by the United State Geological Survey. Additional information (also from 1975) regarding activity at specific fault lines comes from California's Preliminary Fault Activity Map prepared by the California Division of Mines and Geology.

### STREET AND ADDRESS INFORMATION

© 2015 TomTom North America, Inc. All rights reserved. This material is proprietary and the subject of copyright protection and other intellectual property rights owned by or licensed to Tele Atlas North America, Inc. The use of this material is subject to the terms of a license agreement. You will be held liable for any unauthorized copying or disclosure of this material.

# Appendix F

# Resumes of Project Personnel

# J. JUSTIN RAUZON, REPA

# Education

MEM - Environmental Management, Duke University, 2014
 BS - Zoology (Double Emphasis: Human and Marine Biology), Brigham Young University, 2004

Justin Rauzon, REPA

# **Professional Licenses**

Registered Environmental Property Assessor (REPA), National Registry of Environmental Professionals (No. 485639)

# **Specialty Certifications**

OSHA 40-Hour Health and Safety Training for Hazardous Waste Workers 8-Hour Annual Refresher Training for Hazardous Waste Site Activities OSHA 16-Hour Initial Asbestos Operations and Maintenance Training Thermo Scientific Niton XRF Analyzer Operator's Training First-Aid and CPR Training

# Professional Affiliations

National Ground Water Association, Member (2015 to Present) Industrial Environmental Association, Member (2018 to Present)

# **Professional Experience**

Mr. Rauzon has more than 16 years of environmental services experience, all with SCS. Fluent in Spanish, Mr. Rauzon is an SCS Project Manager with a diverse background in biological and environmental sciences, and regularly performs environmental assessments and compliance audits at sites in the U.S. and in Latin America. He has technical and management experience with soil, soil vapor, and groundwater investigations at industrial, commercial, landfill, greenfield, and residential properties. He has extensive experience with environmental laws and regulations in both the U.S. and Mexico. His work experience includes all project phases, from development of cost estimates for various site assessment and cleanup programs to implementing remediation programs and interfacing with regulatory agencies. His experience with and understanding of these issues led to his appointment as a National Partner in Environmental Due Diligence in 2021.

Selected projects in which he has participated are described below.

# **Environmental Management**

Due Diligence Assessments of Properties Prior to Real Estate Transfer of Properties in California, Arizona, New Jersey, Mexico, Puerto Rico, and the Dominican Republic. Mr. Rauzon has completed numerous due diligence assessments of properties prior to acquisition, disposition, or loan financing by investment banks, insurance companies, corporations, non-profit entities, real

# SCS ENGINEERS

estate developers, and private parties. Projects have included Phase I assessments that meet federal All Appropriate Investigation (AAI) regulations, American Society for Testing and Materials (ASTM) standards, and client-specific guidelines; inspections for asbestos and lead-based paint; Phase II investigations; preparation of abatement and remediation cost estimates; and regulatory agency coordination. These projects frequently involve review of previous environmental reports and investigation of current and past on-site operations, regulatory agency records searches, evaluation of historical property use information, identification of nearby potentially contaminated sites, and development of appropriate conclusions about environmental risks. Investigations involve preparation of work plans, soil boring and subsequent sampling, groundwater well installation and sampling, soil gas probe installation and sampling, precision mapping, evaluation of contaminants in accordance with regulatory requirements or generally accepted guidelines, preparation of investigation report, and analysis of applicable remedial alternatives. Mr. Rauzon has served as the Project Manager for sites that have received regulatory closure from various regulatory agencies.

Planning, Coordinating, and Supervising Remedial Actions That Included Excavation, Transport, and Disposal of Contaminated Soils and Water. Investigations involve preparation of Remedial Action Plans (RAPs), direction of fieldwork, oversight of confirmatory sampling, and interfacing with regulatory agencies.

**Groundwater Monitoring and Reporting for Simi Valley Landfill and Recycling Center, Simi Valley, CA.** Mr. Rauzon is a key team member for the sampling and monitoring of 10 groundwater wells and 5 leachate locations to evaluate potential releases from waste units affecting groundwater at Simi Valley Landfill. He also prepares the annual leachate control system's effectiveness reports and documents results of resampling of groundwater wells based on initial statistical indications of a release.

**The Characterization of Hazardous Waste Materials.** These projects include collection of soil and/or liquid samples to profile the waste materials, interpretation of laboratory results, and evaluation of disposal/recycling options to minimize the costs and liabilities to clients associated with the removal of wastes.

**Assessment and Certification of Hazardous Waste Tank Systems.** These investigations involve working with a Professional Engineer to complete field inspections of hazardous waste tanks, associated ancillary equipment, leak-detection systems, and secondary containment devices, as well as interfacing with regulatory agencies.

# **Project Management**

Project Manager for Environmental Due Diligence Assessment and Health and Safety Program Review of Six Geothermal Power Plants Located in California, Nevada, New Mexico, and Utah. SCS services included time-sensitive field inspection, environmental document and permit review, and preparation of environmental risk evaluation reports. Mr. Rauzon reviewed and assessed plant health and safety plans and procedures; facility response plans; incident reports; and arrangements for plant selection, appointment, and management of support contractors. SCS provided support consulting services in the successful client plant acquisition and integration support.

**Project Manager for Due Diligence Investigations at Dry Mill and Biofuel Distillery Plant, Madera, CA.** SCS services included Phase I environmental assessment and Phase II soil, soil vapor, and groundwater investigation to support client's acquisition of an ethanol production plant at which a lumber mill was historically located. SCS provided additional consulting services related to remediation cost analysis and management of ongoing environmental issues.

# SCS ENGINEERS

Project Manager for Due Diligence Investigation of a Portfolio With More Than 300 Industrial Sites Throughout Mexico. SCS services included conducting Phase I and Phase II environmental assessments within the strict timeline of the \$1.2 billion industrial real estate transaction. Subsequent to the closing of the deal, SCS provided ongoing consulting services to facilitate integration and management of various facilities with ongoing environmental issues.

**Project Manager for Hazardous Materials Consulting Services in Support of the State Route 91 Corridor Improvement Project in Orange and Riverside Counties, CA.** SCS services included sampling and inventory of potentially hazardous materials associated with more than 25 bridges along the SR-91 and I-15 freeways; environmental assessments on properties within the proposed freeway expansion area; and soil testing for herbicides, pesticides, and fungicides on several land parcels.

Project Manager for Investigation and Remediation of Industrial Facility Located in Fontana, CA. SCS conducted a series of environmental assessments, investigations, and remedial activities that provided sufficient information to identify environmental issues and business risks, and facilitate the client's successful purchase of property. A number of recognized environmental conditions, including releases of coal tar, solvents, heavy metals, and total petroleum hydrocarbons, were identified. Project activities conducted during the acquisition and redevelopment of the property included shallow and deep soil and soil vapor investigations; installation of groundwater monitoring wells and subsequent groundwater sampling; subsequent remedial excavation under San Bernardino County Fire Department (SBCFD) oversight to obtain closure; and excavation and off-site disposition of contaminated soil.

# **Health and Safety**

Mr. Rauzon has participated in a certified health and safety program in compliance with OSHA Standard 29 CFR 1910.120. He is knowledgeable in incident response operations, team functions, personnel safety, and field equipment. He is able to recognize and evaluate potential chemical and physical hazards and associated risks in field operations; discuss and use personal protective equipment (PPE), such as respiratory protection and protective clothing; use and interpret direct-reading instruments; and examine and establish Standard Operating Safety Guidelines to ensure safe and effective response operations.

# **Publications**

Rauzon, J. J., "Mexico: Environmental Due Diligence and the Mexican Waste Law," EHS Journal, November 13, 2010.

# TYLER WATKINS

# Education

BA - Geology, Carleton College, 2013

# Specialty Certifications

OSHA 40-Hour HAZWOPER SCAQMD Rule 403 OSHA 10 Construction MSHA Mine Safety



# Professional Experience

Ms. Watkins is a Project Professional with 5 years of experience in environmental remediation and compliance. She is responsible for Phase I and II Environmental Site Assessments (ESAs), multimedia sampling and reporting (soil, groundwater, surface water, sediment, soil vapor, air), as well as compliance monitoring, permitting, document preparation, and proposals. She works directly with our local clients and regulatory agencies, ensuring timeliness of reports and compliance.

Ms. Watkins' previous experience includes field investigations and report production involving groundwater monitoring, perfluorooctanoic acid (PFAS) sample collection, excavation events related to South Coast Air Quality Management District (SCAQMD) Rule 1466 monitoring, preparation of sampling plans for Phase II investigations, stormwater inspections and reporting, and related field activities. She has developed a conceptual site model to request closure for a service station site, and has overseen contractors in a variety of field activities, including Organochlorine pesticides (OCP) testing in school sites, aerially deposited lead surveys, and soil vapor monitoring. She has conducted site investigations related to federal and state hazardous waste; produced reports for review by oversight agencies such as the Regional Water Quality Control Board (RWQCB), CalTrans, and California Department of Toxic Substances Control (DTSC); prepared Phase I ESA reports; and logged and sampled soil using boring techniques that included sonic drilling, hand auger, and direct push equipment. She has also overseen Phase II projects, and coordinated the installation and abandonment of wells, including obtaining permits, contact with subcontractors, and field oversight. She also has expertise in soil vapor well installation and monitoring.

Ms. Watkins is proficient in Microsoft Office, Adobe Illustrator, Adobe Photoshop, Canvas, and gINT.

Recent experience includes:

Environmental Services, 37 Acres on Colorado Street, San Fernando Road, and Goodwin Street, Glendale, CA. Ms. Watkins oversaw removal of two underground storage tanks (USTs), clarifiers, and subsurface features from a site in Glendale.

**Katten Muchin Rosenman, LLP, Environmental Consulting Support, Document Review and Evaluation, El Segundo Power Facility, El Segundo, CA.** Ms. Watkins reviewed the site history and preparation of reports detailing potential environmental impacts from historical site use, and preparation of cost estimates for remediation and redevelopment.

SCS Resume – Watkins

www.scsengineers.com

1

# SCS ENGINEERS

Preparation of Workplan for Further Soil, Soil Vapor, and Groundwater Investigation with LARWQCB Oversight, 1640 Crenshaw Boulevard, Torrance, CA. Ms. Watkins oversaw the installation of a groundwater well, and a soil vapor investigation under RWQCB oversight.

**Indoor Air Quality (IAQ) Assessments.** Ms. Watkins has conducted IAQ surveys at various sites in Los Angeles and Orange Counties. Types of facilities include warehouses, commercial complexes, and mixed-use residential/commercial properties.

**Phase I ESAs.** Ms. Watkins has contributed to Phase I ESAs completed in accordance with various lender, American Society for Testing and Materials (ASTM), or government guidelines. Activities consisted of evaluating current and past on-site operations, generating historical property use information, identifying potentially contaminated sites in the surrounding areas, reviewing previous reports and/or files maintained by regulatory agencies, and developing conclusions regarding the presence of Recognized Environmental Conditions (RECs) and recommendations for further investigation.

**Site Investigations.** Ms. Watkins has conducted soil gas surveys and soil sampling with precision mapping of sites, installation of soil borings, lithologic logging, collection of soil samples, and evaluation of subsurface contaminants in soil and groundwater in accordance with regulatory agency requirements or generally accepted guidelines.

**Quarterly and Semiannual Groundwater Monitoring Reports.** Ms. Watkins has assisted in the preparation of numerous routine monitoring reports for various sites with oversight of various regulatory agencies. Facilities have included various landfills across California as well as manufacturing sites.

**Oversight Activities, Various Excavation Sites, CA.** Ms. Watkins has served as a field technician for excavation activities at various sites throughout Southern California. Her responsibilities have included ambient air monitoring, confirmation sampling of excavated areas, oversight of truck loading, and implementation of fugitive dust control.

**San Onofre Nuclear Generating Station.** Ms. Watkins worked with DTSC and the Navy to characterize site conditions through groundwater well installation and monitoring, soil vapor well installation and monitoring, sampling of surface sediments, and waste characterization. She oversaw the installation of 20 groundwater monitoring wells using sonic drilling techniques.

**School Site Investigations.** Ms. Watkins has assisted with school site investigations for the Long Beach Unified School District, including methane monitoring, excavation oversight, indoor air monitoring, and confirmation sampling for demolition activities. She worked closely with the Long Beach Unified School District and regulatory agencies to complete assessments and reports.

**Lennar Real Estate.** Ms. Watkins' experience includes conducting stormwater inspections and implementation of Best Management Practices (BMPs). She has prepared Stormwater Pollution Prevention Plans (SWPPPs) and quarterly as well as annual stormwater reports, and has given presentations regarding the implementation of BMPs.

**Geotechnical Investigations.** Ms. Watkins has experience in geotechnical investigations, including installing inclinometers at landfill sites and collecting soil samples for compaction testing.

**Keck Summer Research, Sutton, AK.** Ms. Watkins worked as a research assistant in Sutton, AK, collecting physical and biological samples that were later used to determine the depositional environment of the Chickaloon Formation.