BIOLOGICAL TECHNICAL REPORT

FOR THE

MAJESTIC FREEWAY BUSINESS CENTER PROJECT BUILDING 13

Case# PPT 220008

LOCATED IN THE COMMUNITY OF MEAD VALLEY, RIVERSIDE, CALIFORNIA

Prepared For:

T&B Planning 3665 Ruffin Road, Suite 208 San Diego, California 92123 Contact: Jerrica Harding Phone: (619) 501-6041 Ext. 101

Email: jharding@tbplanning.com

Prepared By:

Glenn Lukos Associates, Inc. 1940 E. Deere Avenue, Suite 250 Santa Ana, California 92705 Contact: David Moskovitz, Director of Biological Services Phone: (949) 340-2562

December 20, 2022

INFORMATION SUMMARY

A. Report Date: December 20, 2022

B. Report Title: Biological Technical Report for the Majestic Freeway Business

Center Project - Building 13, Riverside County, California. (Case#

PPT 220008)

C. Project Site

Location: The Project is located west of Interstate 215 and north of Cajalco

Expressway in the Community of Mead Valley, Riverside County, California. The Project site is located south of Perry Street, west of Harvill Avenue, north of Martin Street, and east of Seaton Avenue. The Project site occurs within Section 1, Township 4 West, and Range 4 West, as depicted on the USGS Steele Peak, California quadrangle. Additional offsite impacts are located immediately adjacent and surrounding the Project site. The Project

site is located at 33.846531°N and -117.258298°W (center

reading).

D. Owner/Applicant: T&B Planning

3665 Ruffin Road, Suite 208 San Diego, California 92123 Contact: Jerrica Harding

Phone: (619) 501-6041 Ext. 101 Email: jharding@tbplanning.com

E. Principal

Investigator: Glenn Lukos Associates, Inc.

1940 E. Deere Avenue, Suite 250 Santa Ana, California 92705

Contact: David Moskovitz, Director of Biological Services

Phone: (949) 340-2562

Email: dmoskovitz@wetlandpermitting.com

F. Individuals Conducting Fieldwork:

David Smith, Brinna Lee, Jillian Stephens, Stephanie Cashin, Chris Waterston, and Lesley Lokovic Gamber.

G. Report Summary:

This report describes the current biological conditions for the Majestic Freeway Business Center, Building 13 Project [Project] and its associated offsite impacts and evaluates impacts to biological resources from development of the Project.

The proposed 19.85-acre Study Area (19.03 acres onsite, 0.82 acres offsite) is located within the Mead Valley Area Plan of the Western Riverside County Multiple Species Habitat Conservation Plan (MSHCP) but is not located within the MSHCP Criteria Area/Conservation Area. The proposed Project is located within the burrowing owl survey area but is not located within any other MSHCP species survey areas.

Glenn Lukos Associates, Inc. (GLA) biologists conducted a general biological survey and habitat assessments on March 22, 2022, a rare plant survey on March 30, 2022, and focused burrowing owl (*Athene cunicularia*) surveys on March 22, April 19, May 17 and June 21, 2022. Pursuant to MSHCP policies, biological surveys included habitat assessments for special status plant and animal species. In addition, GLA conducted vegetation mapping, including potential MSHCP riparian/riverine areas, and a delineation of federal and state jurisdictional waters.

The proposed Project will impact MSHCP riparian/riverine areas, or waters subject to the jurisdictions of the U.S. Army Corps of Engineers (Corps), Santa Ana Regional Water Quality Control Board (Regional Board), or the California Department of Fish and Wildlife (CDFW).

The proposed Project would be consistent with all applicable MSHCP policies, specifically pertaining to the Project's relationship to reserve assembly, *Section 6.1.2* (Protection of Species Associated with Riparian/Riverine Areas and Vernal Pools), *Section 6.1.3* (Protection of Narrow Endemic Plant Species), *Section 6.1.4* (Guidelines Pertaining to the Urban/Wildlands Interface), and *Section 6.3.2* (Additional Survey Needs and Procedures).

TABLE OF CONTENTS

1.0	INTERODUCTION	Page #
1.0	INTRODUCTION	
1.1	Background and Scope of Work	
1.2	Project Location	
1.3	Project Description	
1.4	1 3	
2.0	METHODOLOGY	
2.1	Botanical Resources	
2.2	Wildlife Resources	
2.3	Jurisdictional Waters	
2.4	1	
3.0	REGULATORY SETTING	10
3.1	Endangered Species Acts	
3.2	California Environmental Quality Act	12
3.3	Jurisdictional Waters	
4.0	RESULTS	20
4.1	Existing Conditions	21
4.2	Vegetation Mapping	21
4.3	Special-Status Vegetation Communities	22
4.4	Special-Status Plants	22
4.5	Special-Status Animals	29
4.6	Nesting Birds	39
4.7	Wildlife Linkages/ Corridors and Nursery Sites	39
4.8	Critical Habitat	39
4.9	Jurisdictional Waters	40
4.10	0 MSHCP Riparian/Riverine Areas and Vernal Pools	40
5.0	IMPACT ANALYSIS	41
5.1	California Environmental Quality Act (CEQA)	41
5.2	Special-Status Species	43
5.3	Sensitive Vegetation Communities	44
5.4	Wetlands	45
5.5		
5.6	Local Policies or Ordinances	46

5.7	Habitat Conservation Plans	46
5.8	Jurisdictional Waters	46
5.9	MSHCP Riparian/Riverine Areas	47
5.10	Indirect Impacts to Biological Resources	47
5.11	Cumulative Impacts to Biological Resources	47
6.0	MITIGATION OR AVOIDANCE MEASURES	48
6.1	Burrowing Owl	48
6.2	Nesting Birds	49
6.3	Jurisdictional Waters/MSHCP Riverine Areas	49
7.0	MSHCP CONSISTENCY ANALYSIS	49
7.1	Project Relationship to Reserve Assembly	50
7.2	Protection of Species Associated with Riparian/Riverine Areas and Vernal Pools	50
7.3	Protection of Narrow Endemic Plants	50
7.4	Guidelines Pertaining to the Urban/Wildland Interface	50
7.5	Additional Survey Needs and Procedures	
7.6	Conclusion of MSHCP Consistency	51
8.0	REFERENCES	52
9.0	CERTIFICATION	55
TABLE	SS .	
	1. Summary of Study Area	
	1. Summary of Biological Surveys for the Study Area	
	1. CNPS Ranks 1, 2, 3, and 4 and Threat Code Extensions	
	1. Summary of Vegetation/Land Use Types for the Project Site	
	2. Summary of Offsite Vegetation/Land Use Types	
	3. Special-Status Plants Evaluated for the Study Area	
	1. Summary of Onsite Vegetation/Land Use Impacts	
	1. Summary of Offsite Vegetation/Land Use Impacts	
EXHIB	ITS	
Exhibit	C I	
Exhibit	7 1	
Exhibit Exhibit	<u>.</u>	
Exhibit	V 1	
Exhibit		

Exhibit 7 Burrowing Owl Survey Area Map

Exhibit 8 Soils Map

Exhibit 9A Corps/RWQCB Jurisdictional Delineation/Impact Map

Exhibit 9B CDFW Jurisdictional Delineation/Impact Map

Exhibit 10 MSHCP Riverine Map

APPENDICES

Appendix A Floral Compendium Appendix B Faunal Compendium

Appendix C Jurisdictional Delineation Report

1.0 INTRODUCTION

1.1 Background and Scope of Work

This document provides the results of general biological surveys and focused biological surveys for the approximately 19.03-acre Majestic Freeway Business Center Project, Building 13 (Project) located in the Community of Mead Valley, Riverside County, California. This report identifies and evaluates impacts to biological resources associated with the proposed Project in the context of the Western Riverside County Multiple Species Habitat Conservation Plan (MSHCP), the California Environmental Quality Act (CEQA), and state and federal regulations such as the Endangered Species Act (ESA), Clean Water Act (CWA), and the California Fish and Game Code.

The scope of this report includes a discussion of existing conditions for the approximately 19.85-acre Study Area, all methods employed regarding the general biological surveys and focused biological surveys, the documentation of botanical and wildlife resources identified (including special-status species), and an analysis of impacts to biological resources. Methods of the study include a review of relevant literature, field surveys, and a Geographical Information System (GIS)-based analysis of vegetation communities. As appropriate, this report is consistent with accepted scientific and technical standards and survey guideline requirements issued by the U.S. Fish and Wildlife Service (USFWS), the California Department of Fish and Wildlife (CDFW), the California Native Plant Society (CNPS), and other applicable agencies/organizations.

The field study focused on a number of primary objectives that would comply with CEQA and MSHCP requirements, including (1) general biological survey and vegetation mapping; (2) habitat assessments for special-status plant species (including species with applicable MSHCP survey requirements); (3) habitat assessments for special-status wildlife species (including species with applicable MSHCP survey requirements); (4) assessment for the presence of wildlife migration and colonial nursery sites; (5) assessments for MSHCP riparian/riverine areas and vernal pools; and (6) assessments for areas subject to the jurisdiction of the U.S. Army Corps of Engineers (Corps) jurisdiction pursuant to Section 404 of the Clean Water Act, State Water Quality Control Board pursuant to Section 401 of the Clean Water Act, and CDFW jurisdiction pursuant to Division 2, Chapter 6, Section 1600–1616 of the California Fish and Game Code. Observations of all plant and wildlife species were recorded during the biological studies and are included as Appendix A: Floral Compendium and Appendix B: Faunal Compendium.

1.2 Project Location

The Study Area comprises approximately 19.85 acres (19.03 acres onsite, 0.82 acres offsite) in the Community of Mead Valley, Riverside County, California [Exhibit 1 – Regional Map] and is located within Section 1 of Township 4 West, Range 4 West, of the Steele Peak, California U.S. Geological Survey (USGS) 7.5-minute quadrangle map [Exhibit 2 – Vicinity Map]. The Project site is located at 33.846531°N and -117.25829°W (center reading) south of Perry Street, west of Harvill Avenue, north of Martin Street, and east of Seaton Avenue [Exhibit 3 – Site Plan Map] and is comprised of Assessor's Parcel Numbers: 314-130-015, 314-130-023, 314-130-024, 314-130-026, and 314-1300-27.

1.3 Project Description

For this report, the term "Project site" is defined as the limits of the Property owned by the Applicant and totals 19.03 acres. The impact area totals 19.14 acres and is comprised of on-site impacts (18.32 acres), and off-site impacts (0.82 acres). Within the Project site 0.71 acre will not be impacted. The term "Study Area" is defined as that area on site, 19.03 acres, and off site, 0.82 acres, totaling 19.85 acres [Exhibit 3 – Site Plan]. Table 1-1 provides a summary of Study Area.

Impact Type	Acreage
Onsite Impact	18.32
Onsite Not Impact	0.71
Offsite Impact	0.82
Total	10 95

Table 1-1. Summary of Study Area

The Project Applicant is proposing a Plot Plan application for the future development of one conforming warehouse facility (herein Building 13) on the subject property (Case# PPT 220008). Building 13 would consist of a 307,616 square foot building with a total of 53 docking doors along the western façade of the building.

The analysis in this document assumes that all direct impacts would be permanent.

1.4 Relationship of the Project to the MSHCP

1.4.1 MSHCP Background

The Western Riverside County MSHCP is a comprehensive habitat conservation/planning program for Western Riverside County. The intent of the MSHCP is to preserve native vegetation and meet the habitat needs of multiple species, rather than focusing preservation efforts on one species at a time. The MSHCP provides coverage (including take authorization for listed species) for special-status plant and animal species, as well as mitigation for impacts to special-status species and associated native habitats.

Through agreements with the U.S. Fish and Wildlife Service (USFWS) and CDFW, the MSHCP designates 146 special-status animal and plant species as Covered Species, of which the majority have no project-specific survey/conservation requirements. The MSHCP provides mitigation for project-specific impacts to these species for Projects that are compliant/consistent with MSHCP requirements, such that the impacts are reduced to below a level of significance pursuant to CEQA.

The Covered Species that are not yet adequately conserved have additional requirements in order for these species to ultimately be considered "adequately conserved". A number of these species have survey requirements based on a project's occurrence within a designated MSHCP survey area and/or based on the presence of suitable habitat. These include Narrow Endemic Plant Species (MSHCP *Volume I, Section 6.1.3*), as identified by the Narrow Endemic Plant Species Survey Areas (NEPSSA); Criteria Area Plant Species (MSHCP *Volume I, Section 6.3.2*)

identified by the Criteria Area Plant Species Survey Areas (CAPSSA); animals species (burrowing owl, mammals, amphibians) identified by survey areas (MSHCP *Volume I, Section 6.3.2*); and species associated with riparian/riverine areas and vernal pool habitats, i.e., least Bell's vireo, southwestern willow flycatcher, western yellow-billed cuckoo, and three species of listed fairy shrimp (MSHCP *Volume I, Section 6.1.2*). An additional 28 species (MSHCP *Volume I, Table 9.3*) not yet adequately conserved have species-specific objectives in order for the species to become adequately conserved. However, these species do not have project-specific survey requirements.

The goal of the MSHCP is to have a total Conservation Area in excess of 500,000 acres, including approximately 347,000 acres on existing Public/Quasi-Public (PQP) Lands, and approximately 153,000 acres of Additional Reserve Lands targeted within the MSHCP Criteria Area. The MSHCP is divided into 16 separate Area Plans, each with its own conservation goals and objectives. Within each Area Plan, the Criteria Area is divided into Subunits, and further divided into Criteria Cells and Cell Groups (a group of criteria cells). Each Cell Group and ungrouped, independent Cell has designated "criteria" for the purpose of targeting additional conservation lands for acquisition. Projects located within the Criteria Area are subject to the Habitat Evaluation and Acquisition Negotiation Strategy (HANS) process to determine if lands are targeted for inclusion in the MSHCP Reserve. In addition, all Projects located within the Criteria Area are subject to the Joint Project Review (JPR) process, where the Project is reviewed by the Regional Conservation Authority (RCA) to determine overall compliance/consistency with the biological requirements of the MSHCP.

1.4.2 Relationship of the Project to the MSHCP

The Project is located within the Mead Valley Area Plan of the MSHCP, but is not located within the MSHCP Criteria Area, and as such the Project does not require a Joint Project Review. The Project is located within the MSHCP Survey Area for the burrowing owl (*Athene cunicularia*) but is not located within the Mammal or Amphibian Survey Areas, Narrow Endemic Plant Species Survey Area (NEPSSA), or Criteria Area Plant Species Survey Area (CAPSSA) [Exhibit 4 – MSHCP Overlay Map].

Within the designated Survey Areas, the MSHCP requires habitat assessments and focused surveys within areas of suitable habitat. For locations with positive survey results, the MSHCP requires that 90 percent of those portions of the property that provide for long-term conservation value for the identified species shall be avoided until it is demonstrated that conservation goals for the particular species have been met throughout the MSHCP. Findings of equivalency shall be made demonstrating that the 90-percent standard has been met, if applicable. If equivalency findings cannot be demonstrated, then "biologically equivalent or superior preservation" must be provided.

2.0 METHODOLOGY

In order to adequately identify biological resources in accordance with the requirements of CEQA, Glenn Lukos Associates (GLA) assembled biological data consisting of the following main components:

- Delineation of aquatic resources (including wetlands and riparian habitat) subject to the
 jurisdiction of the U.S. Army Corps of Engineers (Corps), Regional Water Quality
 Control Board (Regional Board), CDFW, and the MSHCP riparian/riverine area and
 vernal pool policy;
- Performance of general biological surveys;
- Performance of vegetation mapping for the Study Area;
- Performance of habitat assessments and site-specific biological surveys to evaluate the presence/absence of special-status species in accordance with the requirements of CEQA and the MSHCP;
- Performance of a focused survey for rare plants; and
- Performance of a focused survey for burrowing owl.

The focus of the biological surveys was determined through initial site reconnaissance, a review of the CNDDB (CDFW 2022), CNPS 9th edition online inventory (CNPS 2022), Natural Resource Conservation Service soil data (NRCS 2022), MSHCP species and habitat maps and sensitive soil maps (Dudek 2003), other pertinent literature, and knowledge of the region. Table 2-1 provides a summary list of survey dates, survey types and personnel.

Table 2-1. Summary of Biological Surveys for the Study Area

Survey Type	2022 Survey Dates	Biologist(s)
General Biological	3/22	DS/BL
Survey/Habitat Assessment		
Evaluation of MSHCP Vernal	3/22	DS/BL
Pools and Fairy Shrimp Habitat		
Focused Burrowing Owl	3/22	DS/BL
Surveys	4/19	BL/CW
	5/17 & 6/21	DS/BL, DS/BL
Focused Rare Plant Survey	3/30	SC/JS
Evaluation of MSHCP	8/16	BL/LLG
Riparian/Riverine Areas		
Delineation of Federal and State	8/16	BL/LLG
Jurisdictional Waters		

SC = Stephanie Cashin, JS = Jillian Stephens, DS = David Smith, BL = Brinna Lee, CW = Chris Waterston, LLG = Lesley Lokovic Gamber

Individual plants and wildlife species were evaluated in this report based on their "special-status." For this report, plants were considered "special-status" based on one or more of the following criteria:

- Listing through the Federal and/or State Endangered Species Act (ESA); and/or
- Occurrence in the CNPS Rare Plant Inventory (Rank 1A, 1B, 2A, 2B, 3, or 4).

Wildlife species were considered "special-status" based on one or more of the following criteria:

- Listing through the Federal and/or State ESA; and
- Designation by the State as a Species of Special Concern (SSC) or California Fully Protected (FP) species.

Vegetation communities and habitats were considered "special-status" based on one or more of the following criteria:

- Global (G) and/or State (S) ranking of category 3 or less based on CDFW (see Section 3.2.2 below for further explanation); and
- Riparian/riverine habitat.

2.1 Botanical Resources

A site-specific survey program was designed to accurately document the botanical resources within the Study Area, and consisted of five components: (1) a literature search; (2) preparation of a list of target special-status plant species and sensitive vegetation communities that could occur within the Study Area; (3) general field reconnaissance survey(s); (4) vegetation mapping; and (5) habitat assessments and focused surveys for special-status plants (including those with MSHCP requirements).

2.1.1 Literature Search

Prior to conducting fieldwork, pertinent literature on the flora of the region was examined. A thorough archival review was conducted using available literature and other historical records. These resources included the following:

- California Native Plant Society, Rare Plant Program. Inventory of Rare and Endangered Plants of California (online edition, v9-01 1.5, CNPS 2022); and
- CNDDB for the USGS 7.5-minute Steele Peak quadrangle and eight surrounding quadrangles (CDFW 2022).

2.1.2 Vegetation Mapping

Vegetation communities within the Study Area were mapped according to Holland (1986) when possible. Deviations in nomenclature were made when existing habitat descriptions did not accurately characterize the vegetation communities present. As such, certain vegetation communities were named based on the dominant plant species present. Plant communities were mapped in the field directly onto a 200-scale (1"=200') aerial photograph. A vegetation map is included as Exhibit 5. Representative site photographs are included as Exhibit 6.

2.1.3 Special-Status Plant Species and Habitats Evaluated for the Study Area

A literature search was conducted to obtain a list of special-status plants with the potential to occur within the Study Area. The CNDDB was initially consulted to determine well-known occurrences of plants and habitats of special concern in the region. Other sources used to develop a list of target species for the survey program included the CNPS online inventory (2022) and the MSHCP (Dudek 2003).

The Study Area is not located within the MSHCP Narrow Endemic Plant Species Survey Area (NEPSSA) or Criteria Area Plant Species Survey Area (CAPSSA). As such, focused plant surveys are not required pursuant to the MSHCP.

Based on this information, vegetation profiles and a list of target sensitive plant species and habitats that could occur within the Study Area were developed and incorporated into a mapping and survey program to achieve the following goals: (1) characterize the vegetation associations and land use; (2) prepare a detailed floristic compendium; (3) identify the potential for any special-status plants that may occur within the Study Area; and (4) prepare a map showing the distribution of any sensitive botanical resources associated with the Study Area, if applicable.

2.1.4 Botanical Surveys

GLA biologists Jillian Stephens and Stephanie Cashin visited the site on March 30, 2022, to conduct focused plant surveys. This survey was conducted in accordance with accepted botanical survey guidelines (CDFW 2018, CNPS 2001, Nelson 1984, USFWS 2000). As applicable, surveys were conducted at appropriate times based on precipitation and flowering periods. An aerial photograph, a soil map, and/or a topographic map were used to determine the community types and other physical features that may support sensitive and uncommon taxa or communities within the Study Area. Surveys were conducted by following meandering transects within target areas of suitable habitat. All plant species encountered during the field surveys were identified and recorded following the above-referenced guidelines. A complete list of the plant species observed is provided in Appendix A. Scientific nomenclature and common names used in this report follow Baldwin et al. (2012), and Munz (1974).

2.2 Wildlife Resources

Wildlife species were evaluated and detected during the field surveys by sight, call, tracks, and scat. Site reconnaissance was conducted in such a manner as to allow inspection of the entire Study Area by direct observation, including the use of binoculars. Observations of physical evidence and direct sightings of wildlife were recorded in field notes during the visits. A complete list of wildlife species observed within the Study Area is provided in Appendix B. Scientific nomenclature and common names for vertebrate species referred to in this report follow the Complete List of Amphibian, Reptile, Bird, and Mammal Species in California (CDFW 2016), Standard Common and Scientific Names for North American Amphibians, Turtles, Reptiles, and Crocodilians 6th Edition, Collins and Taggart (2009) for amphibians and reptiles, and the American Ornithological Society Checklist of Middle and North American Birds (Chesser et al. 2022) for birds. The methodology (including any applicable survey

protocols) utilized to conduct general surveys, habitat assessments, and/or focused surveys for special-status animals are included below.

2.2.1 General Surveys

Birds

During the general biological and reconnaissance survey within the Study Area, birds were identified incidentally within each habitat type. Birds were detected by both direct observation and by vocalizations and were recorded in field notes.

Mammals

During general biological and reconnaissance survey within the Study Area, mammals were identified incidentally within each habitat type. Mammals were detected both by direct observations and by the presence of diagnostic sign (i.e., tracks, burrows, scat, etc.).

Reptiles and Amphibians

During general biological and reconnaissance surveys within the Study Area, reptiles and amphibians were identified incidentally during surveys within each habitat type. Habitats were examined for diagnostic reptile sign, which include shed skins, scat, tracks, snake prints, and lizard tail drag marks. All reptiles and amphibian species observed, as well as diagnostic sign, were recorded in field notes.

2.2.2 Special-Status Animal Species Evaluated for the Study Area

A literature search was conducted to obtain a list of special-status wildlife species with the potential to occur within the Study Area. Species were evaluated based on three factors, including: 1) species identified by the CNDDB as occurring (either currently or historically) on or in vicinity of the Study Area, (2) species survey areas as identified by the MSHCP for the Study Area; and 3) any other special-status animals that are known to occur within the vicinity of the Study Area, or for which potentially suitable habitat occurs on the Study Area.

2.2.3 Habitat Assessment for Special-Status Animal Species

The Study Area is located within the MSHCP survey area for the burrowing owl. GLA biologists David Smith and Brinna Lee conducted a habitat assessment for special-status animal species on March 22, 2022, including a focused burrow survey as part of the burrowing owl habitat assessment. An aerial photograph, soil map and/or topographic map were used to determine the community types and other physical features that may support special-status and uncommon taxa within the Study Area.

2.2.4 Focused Surveys for Special-Status Animals Species

Burrowing Owl

The Study Area is located entirely within the MSHCP survey area for the burrowing owl [Exhibit 4 – MSHCP Overlay Map]. GLA biologists David Smith, Brinna Lee, and Chris Waterston conducted focused surveys for the burrowing owl for all suitable habitat areas within the Study Area. Surveys were conducted in accordance with survey guidelines described in the 2006 MSHCP Burrowing Owl Survey Instructions. The guidelines stipulate that four focused-survey visits be conducted on separate dates between March 1 and August 31. Within areas of suitable habitat, the MSHCP requires a focused burrow survey to map all potentially suitable burrows. The burrow survey was conducted on March 22, 2022, along with the first focused owl survey. The remaining survey visits were conducted on April 19, May 17, and June 21, 2022. The burrowing owl survey visits need to be conducted within a period from one hour prior to sunrise to two hours after sunrise or two hours before sunset to one hour after sunset.

Both the burrow and owl surveys were conducted during weather that was conducive to observing owls outside their burrows and detecting burrowing owl sign and not during rain, high winds (> 20 mph), dense fog, or temperatures over 90°F. Additionally, the focused burrow survey was performed more than 5 days after a rain event.

Surveys were conducted by walking meandering transects throughout areas of suitable habitat. Transects were spaced no more than 30 meters (100 feet) apart, adjusting for vegetation height and density, in order to provide adequate visual coverage of the survey areas. At the start of each transect, and at least every 100 meters (320 feet) along transects, the survey area was scanned for burrowing owls using binoculars. All suitable burrows were inspected for diagnostic owl sign (e.g., pellets, prey remains, whitewash, feathers, bones, and/or decoration) in order to identify potentially occupied burrows. Transect locations are provided on Exhibit 7, along with the 500-foot buffer area. Table 2-2 summarizes the burrowing owl survey visits. The results of the burrowing owl surveys are documented in Section 4.0 of this report.

Table 2-2. Summary of Burrowing Owl Surveys

Survey Date	Biologist(s)	Start/End Time	Start/End Temperature (°F)	Start/End Wind Speed (mph)	Cloud Cover (%)
03/22/2022	DS/BL	0715-0945	54-72	0-1	0
04/19/2022	BL/CW	0615-0845	57-68	0-2	10
05/17/22	DS/BL	0630-0830	57-59	0-1	0
06/21/22	DS/BL	0600-0800	64-73	0-1	0

DS = David Smith, BL = Brinna Lee, CW = Chris Waterston

2.3 **Jurisdictional Waters**

The Study Area was delineated to identify the limits of jurisdictional waters, including waters of the U.S. (including wetlands) subject to the jurisdiction of the Corps and Regional Board, and waters of the State (including riparian vegetation) subject to the jurisdiction of CDFW. Prior to

beginning the field delineation a 200-scale color aerial photograph and the previously cited USGS topographic maps were examined to determine the locations of potential areas of Corps/CDFW jurisdiction. Suspected jurisdictional areas were field checked for the presence of definable channels and/or wetland vegetation, soils and hydrology. Potential wetland habitats at the subject site were evaluated using the methodology set forth in the U.S. Army Corps of Engineers 1987 Wetland Delineation Manual¹ (Wetland Manual) and the 2008 Regional Supplement to the Corps of Engineers Wetland Delineation Manual: Arid West Supplement (Arid West Supplement)². The presence of an Ordinary High Water Mark (OHWM) was determined using the 2008 Field Guide to Identification of the Ordinary High Water Mark (OHWM) in the Arid West Region of the Western United States³ in conjunction with the Updated Datasheet for the Identification of the Ordinary High Water Mark (OHWM) in the Arid West Region of the Western United States.⁴ While in the field the limits of CDFW jurisdiction were recorded using GPS technology and/or on copies of the aerial photography. Other data were recorded onto the appropriate datasheets.

2.4 MSHCP Riparian/Riverine Areas and Vernal Pools

Volume I, Section 6.1.2 of the MSHCP describes the process through which protection of riparian/riverine areas and vernal pools would occur within the MSHCP Plan Area. The purpose is to ensure that the biological functions and values of these areas throughout the MSHCP Plan Area are maintained such that habitat values for species inside the MSHCP Conservation Area are maintained. The MSHCP requires that as projects are proposed within the overall Plan Area, the effect of those projects on riparian/riverine areas and vernal pools must be addressed.

The MSHCP defines riparian/riverine areas as lands which contain Habitat dominated by trees, shrubs, persistent emergent mosses and lichens, which occur close to or which depend upon soils moisture from a nearby fresh water source; or areas with fresh water flow during all or a portion of the year.

The MSHCP defines vernal pools as seasonal wetlands that occur in depression areas that have wetlands indicators of all three parameters (soils, vegetation, and hydrology) during the wetter portion of the growing season but normally lack wetland indictors of hydrology and/or vegetation during the drier portion of the growing season.

⁻

¹ Environmental Laboratory. 1987. <u>Corps of Engineers Wetlands Delineation Manual</u>, Technical Report Y-87-1, U.S. Army Engineer Waterways Experimental Station, Vicksburg, Mississippi.

² U.S. Army Corps of Engineers. 2008. <u>Regional Supplement to the Corps of Engineers Wetland Delineation</u> <u>Manual: Arid West Supplement (Version 2.0)</u>. Ed. J.S. Wakeley, R.W. Lichvar, and C.V. Noble. ERDC/EL TR-06-16. Vicksburg, MS: U.S. Army Engineer Research and Development Center.

³ Lichvar, R. W., and S. M. McColley. 2008. <u>A Field Guide to the Identification of the Ordinary High Water Mark (OHWM) in the Arid West Region of the Western United States</u>. ERDC/CRREL TR-08-12. Hanover, NH: U.S. Army Engineer Research and Development Center, Cold Regions Research and Engineering Laboratory. (http://www.crrel.usace.army.mil/library/technicalreports/ERDC-CRREL-TR-08-12.pdf).

⁴ Curtis, Katherine E. and Robert Lichevar. 2010. <u>Updated Datasheet for the Identification of the Ordinary High Water Mark (OHWM) in the Arid West Region of the Western United States</u>. ERDC/CRREL TN-10-1. Hanover, NH: U.S. Army Engineer Research and Development Center, Cold Regions Research and Engineering Laboratory.

With the exception of wetlands created for the purpose of providing wetlands habitat or resulting from human actions to create open waters or from the alteration of natural stream courses, areas demonstrating characteristics as described above which are artificially created are not included in these definitions.

GLA surveyed the Study Area for riparian/riverine areas and vernal pool/seasonal pool habitat, including features with the potential to support fairy shrimp. To assess for vernal/seasonal pools (including fairy shrimp habitat), GLA biologists evaluated the topography of the site, including whether the site contained depressional features/topography with the potential to become inundated; whether the site contained soils associated with vernal/seasonal pools; and whether the site supported plants that suggested areas of localized ponding.

3.0 REGULATORY SETTING

The proposed Project is subject to state and federal laws and regulations associated with a number of regulatory programs. These programs often overlap and were developed to protect natural resources, including state and federally listed plants and animals; aquatic resources including rivers and creeks, ephemeral streambeds, wetlands, and areas of riparian habitat; special-status species which are not listed as threatened or endangered by the state or federal governments; and special-status vegetation communities.

3.1 Endangered Species Acts

3.1.1 California Endangered Species Act

California's Endangered Species Act (CESA) defines an endangered species as "a native species or subspecies of a bird, mammal, fish, amphibian, reptile, or plant which is in serious danger of becoming extinct throughout all, or a significant portion, of its range due to one or more causes, including loss of habitat, change in habitat, overexploitation, predation, competition, or disease." The State defines a threatened species as "a native species or subspecies of a bird, mammal, fish, amphibian, reptile, or plant that, although not presently threatened with extinction, is likely to become an endangered species in the foreseeable future in the absence of the special protection and management efforts required by this chapter. Any animal determined by the commission as rare on or before January 1, 1985 is a threatened species." Candidate species are defined as "a native species or subspecies of a bird, mammal, fish, amphibian, reptile, or plant that the commission has formally noticed as being under review by the department for addition to either the list of endangered species or the list of threatened species, or a species for which the commission has published a notice of proposed regulation to add the species to either list." Candidate species may be afforded temporary protection as though they were already listed as threatened or endangered at the discretion of the Fish and Game Commission. Unlike the Federal Endangered Species Act (FESA), CESA does not list invertebrate species.

Article 3, Sections 2080 through 2085, of the CESA addresses the taking of threatened, endangered, or candidate species by stating "No person shall import into this state, export out of this state, or take, possess, purchase, or sell within this state, any species, or any part or product

thereof, that the commission determines to be an endangered species or a threatened species, or attempt any of those acts, except as otherwise provided." Under the CESA, "take" is defined as "hunt, pursue, catch, capture, or kill, or attempt to hunt, pursue, catch, capture, or kill." Exceptions authorized by the state to allow "take" require permits or memoranda of understanding and can be authorized for endangered species, threatened species, or candidate species for scientific, educational, or management purposes and for take incidental to otherwise lawful activities. Sections 1901 and 1913 of the California Fish and Game Code provide that notification is required prior to disturbance.

3.1.2 Federal Endangered Species Act

The FESA of 1973 defines an endangered species as "any species that is in danger of extinction throughout all or a significant portion of its range." A threatened species is defined as "any species that is likely to become an endangered species within the foreseeable future throughout all or a significant portion of its range." Under provisions of Section 9(a)(1)(B) of the FESA it is unlawful to "take" any listed species. "Take" is defined in Section 3(18) of FESA: "...harass, harm, pursue, hunt, shoot, wound, kill, trap, capture, or collect, or to attempt to engage in any such conduct." Further, the USFWS, through regulation, has interpreted the terms "harm" and "harass" to include certain types of habitat modification that result in injury to, or death of species as forms of "take." These interpretations, however, are generally considered and applied on a case-by-case basis and often vary from species to species. In a case where a property owner seeks permission from a federal agency for an action that could affect a federally listed plant and animal species, the property owner and agency are required to consult with USFWS. Section 9(a)(2)(b) of the FESA addresses the protections afforded to listed plants.

3.1.3 State and Federal Take Authorizations

Federal or state authorizations of impacts to or incidental take of a listed species by a private individual or other private entity would be granted in one of the following ways:

- Section 7 of the FESA stipulates that any federal action that may affect a species listed as threatened or endangered requires a formal consultation with USFWS to ensure that the action is not likely to jeopardize the continued existence of the listed species or result in destruction or adverse modification of designated critical habitat. 16 U.S.C. 1536(a)(2).
- In 1982, the FESA was amended to give private landowners the ability to develop Habitat Conservation Plans (HCP) pursuant to Section 10(a) of the FESA. Upon development of an HCP, the USFWS can issue incidental take permits for listed species where the HCP specifies at minimum, the following: (1) the level of impact that will result from the taking, (2) steps that will minimize and mitigate the impacts, (3) funding necessary to implement the plan, (4) alternative actions to the taking considered by the applicant and the reasons why such alternatives were not chosen, and (5) such other measures that the Secretary of the Interior may require as being necessary or appropriate for the plan.
- In certain circumstances, Section 2080.1 of the California Fish and Game Code allows CDFW to adopt the federal incidental take statement or the 10(a) permit as its own based on its findings that the federal permit adequately protects the species under state law.

3.1.4 Take Authorizations Pursuant to the MSHCP

The Western Riverside County MSHCP was adopted on June 17, 2003, and an Implementing Agreement (IA) was executed between the federal and state wildlife agencies and participating entities. The MSHCP is a comprehensive habitat conservation-planning program for western Riverside County. The intent of the MSHCP is to preserve native vegetation and meet the habitat needs of multiple species, rather than focusing preservation efforts on one species at a time. As such, the MSHCP is intended to streamline review of individual projects with respect to the species and habitats addressed in the MSHCP, and to provide for an overall Conservation Area that would be of greater benefit to biological resources than would result from a piecemeal regulatory approach. The MSHCP provides coverage (including take authorization for listed species) for special-status plant and animal species, as well as mitigation for impacts to sensitive species pursuant to Section 10(a) of the FESA.

Through agreements with the U.S. Fish and Wildlife Service (USFWS) and the California Department of Fish and Wildlife (CDFW), the MSHCP designates 146 special-status animal and plant species that receive some level of coverage under the plan. Of the 146 "Covered Species" designated under the MSHCP, the majority of these species have no additional survey/conservation requirements. In addition, through project participation with the MSHCP, the MSHCP provides mitigation for project-specific impacts to Covered Species so that the impacts would be reduced to below a level of significance pursuant to CEQA. As noted above, project-specific survey requirements exist for species designated as "Covered Species not yet adequately conserved". These include Narrow Endemic Plant Species, as identified by the Narrow Endemic Plant Species Survey Areas (NEPSSA); Criteria Area Plant Species identified by the Criteria Area Species Survey Areas (CASSA); animal species as identified by survey area; and plant and animal species associated with riparian/riverine areas and vernal pool habitats (*Volume I, Section 6.1.2* of the MSHCP document).

For projects that have a federal nexus such as through federal Clean Water Act Section 404 permitting, take authorization for federally listed covered species would occur under Section 7 (not Section 10) of FESA and that USFWS would provide a MSHCP consistency review of the proposed project, resulting in a biological opinion. The biological opinion would require no more compensation than what is required to be consistent with the MSHCP.

3.2 California Environmental Quality Act

3.2.1 CEQA Guidelines Section 15380

CEQA requires evaluation of a project's impacts on biological resources and provides guidelines and thresholds for use by lead agencies for evaluating the significance of proposed impacts. Sections 5.1.1 and 5.2.2 below set forth these thresholds and guidelines. Furthermore, pursuant to the CEQA Guidelines Section 15380, CEQA provides protection for non-listed species that could potentially meet the criteria for state listing. For plants, CDFW recognizes that plants assigned a California Rare Plant Rank (CRPR) of 1A, 1B, or 2 by the CNPS *Inventory of Rare and Endangered Plants in California* may meet the criteria for listing and should be considered under CEQA. CDFW also recommends protection of plants that are regionally important, such as

locally rare species, disjunct populations of more common plants, or plants with a CRPR of 3 or 4.

3.3.2 Special-Status Plants, Wildlife and Vegetation Communities Evaluated Under CEQA

Federally Designated Special-Status Species

Within recent years, the USFWS instituted changes in the listing status of candidate species. Former C1 (candidate) species are now referred to simply as candidate species and represent the only candidates for listing. Former C2 species (for which the USFWS had insufficient evidence to warrant listing) and C3 species (either extinct, no longer a valid taxon or more abundant than was formerly believed) are no longer considered as candidate species. Therefore, these species are no longer maintained in list form by the USFWS, nor are they formally protected. This term is employed in this document but carries no official protections. All references to federally protected species in this report (whether listed, proposed for listing, or candidate) include the most current published status or candidate category to which each species has been assigned by USFWS.

For this report the following acronyms are used for federal special-status species:

•	FE	Federally listed as Endangered
•	FT	Federally listed as Threatened
•	FPE	Federally proposed for listing as Endangered
•	FPT	Federally proposed for listing as Threatened
•	FC	Federal Candidate Species (former C1 species)

State-Designated Special-Status Species

Some mammals and birds are protected by the state as Fully Protected (SFP) Mammals or Fully Protected Birds, as described in the California Fish and Game Code, Sections 4700 and 3511, respectively. California SSC are designated as vulnerable to extinction due to declining population levels, limited ranges, and/or continuing threats. This list is primarily a working document for the CDFW's CNDDB project. Informally listed taxa are not protected but warrant consideration in the preparation of biotic assessments. For some species, the CNDDB is only concerned with specific portions of the life history, such as roosts, rookeries, or nest sites.

For this report the following acronyms are used for State special-status species:

•	SE	State-listed as Endangered
•	ST	State-listed as Threatened
•	SR	State-listed as Rare
•	SCE	State Candidate for listing as Endangered
•	SCT	State Candidate for listing as Threatened
•	FP	State Fully Protected
•	SSC	State Species of Special Concern

California Native Plant Society

CNPS is a private plant conservation organization dedicated to the monitoring and protection of sensitive species in California. The CNPS Ninth Edition of the *California Native Plant Society's Inventory of Rare and Endangered Plants of California* separates plants of interest into six California Rare Plant Ranks based on geographic distribution and potential threats to existing populations. The CNPS Inventory is used by CDFW as the candidate list for species that may be state listed as threatened and endangered. CNPS has developed five categories of rarity that are summarized in Table 3-1.

Table 3-1. CNPS Ranks 1, 2, 3, & 4, and Threat Code Extensions

CRPR	Comments
Rank 1A – Plants Presumed	Thought to be extinct in California based on a lack of observation or
Extirpated in California and	detection for many years.
Either Rare or Extinct	
Elsewhere	
Rank 1B – Plants Rare,	Species, which are generally rare throughout their range that are also
Threatened, or Endangered in	judged to be vulnerable to other threats such as declining habitat.
California and Elsewhere	
Rank 2A – Plants presumed	Species that are presumed extinct in California but more common
Extirpated in California, But	outside of California
Common Elsewhere	
Rank 2B – Plants Rare,	Species that are rare in California but more common outside of
Threatened or Endangered in	California
California, But More	
Common Elsewhere	
Rank 3 – Plants About Which	Species that are thought to be rare or in decline but CNPS lacks the
More Information Is Needed	information needed to assign to the appropriate list. In most instances,
(A Review List)	the extent of surveys for these species is not sufficient to allow CNPS
	to accurately assess whether these species should be assigned to a
	specific rank. In addition, many of the Rank 3 species have associated
	taxonomic problems such that the validity of their current taxonomy is
D 1 4 DI CITI I	unclear.
Rank 4 – Plants of Limited	Species that are currently thought to be limited in distribution or range
Distribution (A Watch List)	whose vulnerability or susceptibility to threat is currently low. In some
	cases, as noted above for Rank 3 species, CNPS lacks survey data to
	accurately determine status in California. Many species have been
	placed on Rank 4 in previous editions of the "Inventory" and have
	been removed as survey data has indicated that the species are more
	common than previously thought. CNPS recommends that species currently included on this list should be monitored to ensure that
	future substantial declines are minimized.
Evtonsion	
Extension	Comments
.1 – Seriously endangered in	Species with over 80% of occurrences threatened and/or have a high
California	degree and immediacy of threat.
.2 – Fairly endangered in	Species with 20-80% of occurrences threatened.
California	0 1 14 2007 6 4 4 1 14
.3 – Not very endangered in	Species with <20% of occurrences threatened or with no current
California	threats known.

3.3 **Jurisdictional Waters**

3.3.1 Army Corps of Engineers

Pursuant to Section 404 of the Clean Water Act, the Corps regulates the discharge of dredged and/or fill material into waters of the United States. The term "waters of the United States" is defined in Corps regulations at 33 CFR Part 328.3(a) as:

- (1) All waters which are currently used, or were used in the past, or may be susceptible to use in interstate or foreign commerce, including all waters which are subject to the ebb and flow of the tide;
- (2) All interstate waters including interstate wetlands;
- (3) All other waters such as intrastate lakes, rivers, streams (including intermittent streams), mudflats, sandflats, wetlands, sloughs, prairie potholes, wet meadows, playa lakes, or natural ponds, the use, degradation or destruction of which could affect foreign commerce including any such waters:
 - (i) Which are or could be used by interstate or foreign travelers for recreational or other purposes; or
 - (ii) From which fish or shellfish are or could be taken and sold in interstate or foreign commerce; or
 - (iii) Which are used or could be used for industrial purpose by industries in interstate commerce...
- (4) All impoundments of waters otherwise defined as waters of the United States under the definition;
- (5) Tributaries of waters identified in paragraphs (a) (1)-(4) of this section;
- (6) The territorial seas;
- (7) Wetlands adjacent to waters (other than waters that are themselves wetlands) identified in paragraphs (a) (1)-(6) of this section.
- (8) Waters of the United States do not include prior converted cropland. Notwithstanding the determination of an area's status as prior converted cropland by any other federal agency, for the purposes of the Clean Water Act, the final authority regarding Clean Water Act jurisdiction remains with the EPA.

Waste treatment systems, including treatment ponds or lagoons designed to meet the requirements of CWA (other than cooling ponds as defined in 40 CFR 123.11(m) which also meet the criteria of this definition) are not waters of the United States.

In the absence of wetlands, the limits of Corps jurisdiction in non-tidal waters, such as intermittent streams, extend to the OHWM which is defined at 33 CFR 328.3(e) as:

...that line on the shore established by the fluctuation of water and indicated by physical characteristics such as clear, natural line impressed on the bank, shelving, changes in the character of soil, destruction of terrestrial vegetation, the presence of litter and debris, or other appropriate means that consider the characteristics of the surrounding areas.

Wetland Definition Pursuant to Section 404 of the Clean Water Act

The term "wetlands" (a subset of "waters of the United States") is defined at 33 CFR 328.3(b) as "those areas that are inundated or saturated by surface or ground water at a frequency and duration sufficient to support...a prevalence of vegetation typically adapted for life in saturated soil conditions." In 1987 the Corps published the Wetland Manual to guide its field personnel in determining jurisdictional wetland boundaries. The methodology set forth in the Wetland Manual and the Arid West Supplement generally require that, in order to be considered a wetland, the vegetation, soils, and hydrology of an area exhibit at least minimal hydric characteristics. While the Wetland Manual and Arid West Supplement provide great detail in methodology and allow for varying special conditions, a wetland should normally meet each of the following three criteria:

- More than 50 percent of the dominant plant species at the site must be hydrophytic in nature as published in the most current national wetland plant list;
- Soils must exhibit physical and/or chemical characteristics indicative of permanent or periodic saturation (e.g., a gleyed color, or mottles with a matrix of low chroma indicating a relatively consistent fluctuation between aerobic and anaerobic conditions); and
- Whereas the Wetland Manual requires that hydrologic characteristics indicate that the ground is saturated to within 12 inches of the surface for at least five percent of the growing season during a normal rainfall year, the Arid West Supplement does not include a quantitative criteria with the exception for areas with "problematic hydrophytic vegetation", which require a minimum of 14 days of ponding to be considered a wetland.

Solid Waste Agency of Northern Cook County v. United States Army Corps of Engineers, et al.

Pursuant to Article I, Section 8 of the U.S. Constitution, federal regulatory authority extends only to activities that affect interstate commerce. In the early 1980s the Corps interpreted the interstate commerce requirement in a manner that restricted Corps jurisdiction on isolated (intrastate) waters. On September 12, 1985, the U.S. Environmental Protection Agency (EPA) asserted that Corps jurisdiction extended to isolated waters that are used or could be used by migratory birds or endangered species, and the definition of "waters of the United States" in Corps regulations was modified as quoted above from 33 CFR 328.3(a).

On January 9, 2001, the Supreme Court of the United States issued a ruling on *Solid Waste Agency of Northern Cook County v. United States Army Corps of Engineers, et al.* (SWANCC). In this case the Court was asked whether use of an isolated, intrastate pond by migratory birds is a sufficient interstate commerce connection to bring the pond into federal jurisdiction of Section 404 of the Clean Water Act.

The written opinion notes that the court's previous support of the Corps' expansion of jurisdiction beyond navigable waters (*United States v. Riverside Bayview Homes, Inc.*) was for a wetland that <u>abutted</u> a navigable water and that the court did not express any opinion on the

question of the authority of the Corps to regulate wetlands that are not adjacent to bodies of open water. The current opinion goes on to state:

In order to rule for the respondents here, we would have to hold that the jurisdiction of the Corps extends to ponds that are not adjacent to open water. We conclude that the text of the statute will not allow this.

Therefore, we believe that the court's opinion goes beyond the migratory bird issue and says that no isolated, intrastate water is subject to the provisions of Section 404(a) of the Clean Water Act (regardless of any interstate commerce connection). However, the Corps and EPA have issued a joint memorandum which states that they are interpreting the ruling to address only the migratory bird issue and leaving the other interstate commerce clause nexuses intact.

Rapanos v. United States and Carabell v. United States

On June 5, 2007, the EPA and Corps issued joint guidance that addresses the scope of jurisdiction pursuant to the Clean Water Act in light of the Supreme Court's decision in the consolidated cases *Rapanos v. United States* and *Carabell v. United States* ("Rapanos"). The chart below was provided in the joint EPA/Corps guidance.

For sites that include waters other than Traditional Navigable Waters (TNWs) and/or their adjacent wetlands or Relatively Permanent Waters (RPWs) tributary to TNWs and/or their adjacent wetlands, as set forth below, the Corps must apply the "significant nexus" standard.

For "isolated" waters or wetlands, the joint guidance also requires an evaluation by the Corps and EPA to determine whether other interstate commerce clause nexuses, not addressed in the SWANCC decision are associated with isolated features on project sites for which a jurisdictional determination is being sought from the Corps.

The Corps and EPA will assert jurisdiction over the following waters:

- Traditional navigable waters.
- Wetlands adjacent to traditional navigable waters.
- Non-navigable tributaries of traditional navigable waters that are relatively permanent where the tributaries typically flow year-round or have continuous flow at least seasonally (e.g., typically three months).
- Wetlands that directly abut such tributaries.

The Corps and EPA will decide jurisdiction over the following waters based on a fact-specific analysis to determine whether they have a significant nexus with a TNW:

- Non-navigable tributaries that are not relatively permanent.
- Wetlands adjacent to non-navigable tributaries that are not relatively permanent.
- Wetlands adjacent to but that do not directly abut a relatively permanent non-navigable tributary.

The agencies generally will not assert jurisdiction over the following features:

- Swales or erosional features (e.g., gullies, small washes characterized by low volume, infrequent or short duration flow).
- Ditches (including roadside ditches) excavated wholly in and draining only uplands and that do not carry a relatively permanent flow of water.

The agencies will apply the significant nexus standard as follows:

- A significant nexus analysis will assess the flow characteristics and functions of the tributary itself and the functions performed by all wetlands adjacent to the tributary to determine if they significantly affect the chemical, physical and biological integrity of downstream traditional navigable waters.
- Significant nexus includes consideration of hydrologic and ecologic factors.

3.3.2 Regional Water Quality Control Board

The State Water Resource Control Board and each of its nine Regional Boards regulate the discharge of waste (dredged or fill material) into waters of the United States⁵ and waters of the State. Waters of the United States are defined above in Section II.A and waters of the State are defined as "any surface water or groundwater, including saline waters, within the boundaries of the state" (California Water Code 13050[e]).

Section 401 of the CWA requires certification for any federal permit or license authorizing impacts to waters of the U.S. (i.e., waters that are within federal jurisdiction), such as Section 404 of the CWA and Section 10 of the Safe Rivers and Harbors Act, to ensure that the impacts do not violate state water quality standards. When a project could impact waters outside of federal jurisdiction, the Regional Board has the authority under the Porter-Cologne Water Quality Control Act to issue Waste Discharge Requirements (WDRs) to ensure that impacts do not violate state water quality standards. Clean Water Act Section 401 Water Quality Certifications, WDRs, and waivers of WDRs are also referred to as orders or permits.

State Wetland Definition

The State Roard Wetland

The State Board Wetland Definition and Procedures define an area as wetland as follows: An area is wetland if, under normal circumstances, (1) the area has continuous or recurrent saturation of the upper substrate caused by groundwater, or shallow surface water, or both; (2)

⁵ Therefore, wetlands that meet the current definition, or any historic definition, of waters of the U.S. are waters of the state. In 2000, the State Water Resources Control Board determined that all waters of the U.S. are also waters of the state by regulation, prior to any regulatory or judicial limitations on the federal definition of waters of the U.S. (California Code or Regulations title 23, section 3831(w)). This regulation has remained in effect despite subsequent changes to the federal definition. Therefore, waters of the state includes features that have been determined by the U.S. Environmental Protection Agency (U.S. EPA) or the U.S. Army Corps of Engineers (Corps) to be "waters of the U.S." in an approved jurisdictional determination; "waters of the U.S." identified in an aquatic resource report verified by the Corps upon which a permitting decision was based; and features that are consistent with any current or historic final judicial interpretation of "waters of the U.S." or any current or historic federal regulation defining "waters of the U.S." under the federal Clean Water Act.

the duration of such saturation is sufficient to cause anaerobic conditions in the upper substrate; and (3) the area's vegetation is dominated by hydrophytes or the area lacks vegetation.

The following wetlands are waters of the State:

- 1. Natural wetlands;
- 2. Wetlands created by modification of a surface water of the state;⁶ and
- 3. Artificial wetlands⁷ that meet any of the following criteria:
 - a. Approved by an agency as compensatory mitigation for impacts to other waters of the state, except where the approving agency explicitly identifies the mitigation as being of limited duration;
 - b. Specifically identified in a water quality control plan as a wetland or other water of the state;
 - c. Resulted from historic human activity, is not subject to ongoing operation and maintenance, and has become a relatively permanent part of the natural landscape; or
 - d. Greater than or equal to one acre in size, unless the artificial wetland was constructed, and is currently used and maintained, primarily for one or more of the following purposes (i.e., the following artificial wetlands are not waters of the state unless they also satisfy the criteria set forth in 2, 3a, or 3b):
 - i. Industrial or municipal wastewater treatment or disposal,
 - ii. Settling of sediment,
 - iii. Detention, retention, infiltration, or treatment of stormwater runoff and other pollutants or runoff subject to regulation under a municipal, construction, or industrial stormwater permitting program,
 - iv. Treatment of surface waters,
 - v. Agricultural crop irrigation or stock watering,
 - vi. Fire suppression,
 - vii. Industrial processing or cooling,
 - viii. Active surface mining even if the site is managed for interim wetlands functions and values,
 - ix. Log storage,
 - x. Treatment, storage, or distribution of recycled water, or
 - xi. Maximizing groundwater recharge (this does not include wetlands that have incidental groundwater recharge benefits); or
 - xii. Fields flooded for rice growing.⁸

⁶ "Created by modification of a surface water of the state" means that the wetland that is being evaluated was created by modifying an area that was a surface water of the state at the time of such modification. It does not include a wetland that is created in a location where a water of the state had existed historically, but had already been completely eliminated at some time prior to the creation of the wetland. The wetland being evaluated does not become a water of the state due solely to a diversion of water from a different water of the state.

⁷ Artificial wetlands are wetlands that result from human activity.

⁸ Fields used for the cultivation of rice (including wild rice) that have not been abandoned due to five consecutive years of non-use for the cultivation of rice (including wild rice) that are determined to be a water of the state in accordance with these Procedures shall not have beneficial use designations applied to them through the Water Quality Control Plan for the Sacramento and San Joaquin River Basins, except as otherwise required by federal law

All artificial wetlands that are less than an acre in size and do not satisfy the criteria set forth in 2, 3.a, 3.b, or 3.c are not waters of the state. If an aquatic feature meets the wetland definition, the burden is on the applicant to demonstrate that the wetland is not a water of the state.

3.3.3 California Department of Fish and Wildlife

Pursuant to Division 2, Chapter 6, Sections 1600-1603 of the California Fish and Game Code, the CDFW regulates all diversions, obstructions, or changes to the natural flow or bed, channel, or bank of any river, stream, or lake, which supports fish or wildlife.

CDFW defines a stream (including creeks and rivers) as "a body of water that flows at least periodically or intermittently through a bed or channel having banks and supports fish or other aquatic life. This includes watercourses having surface or subsurface flow that supports or has supported riparian vegetation." CDFW's definition of "lake" includes "natural lakes or man-made reservoirs." CDFW also defines a stream as "a body of water that flows, or has flowed, over a given course during the historic hydrologic regime, and where the width of its course can reasonably be identified by physical or biological indicators."

It is important to note that the Fish and Game Code defines fish and wildlife to include: all wild animals, birds, plants, fish, amphibians, invertebrates, reptiles, and related ecological communities including the habitat upon which they depend for continued viability (FGC Division 5, Chapter 1, section 45 and Division 2, Chapter 1 section 711.2(a) respectively). Furthermore, Division 2, Chapter 5, Article 6, Section 1600 et seq. of the California Fish and Game Code does not limit jurisdiction to areas defined by specific flow events, seasonal changes in water flow, or presence/absence of vegetation types or communities.

4.0 RESULTS

This section provides the results of general biological surveys, vegetation mapping, habitat assessments and focused surveys for special-status plants and animals, an assessment for MSHCP riparian/riverine areas and vernal pools, and a jurisdictional delineation for Waters of the United States (including wetlands) subject to the jurisdiction of the Corps and Regional Board, and streams (including riparian vegetation) and lakes subject to the jurisdiction of CDFW.

_

for fields that are considered to be waters of the United States. Further, agricultural inputs legally applied to fields used for the cultivation of rice (including wild rice) shall not constitute a discharge of waste to a water of the state. Agricultural inputs that migrate to a surface water or groundwater may be considered a discharge of waste and are subject to waste discharge requirements or waivers of such requirements pursuant to the Water Board's authority to issue or waive waste discharge requirements or take other actions as applicable.

4.1 Existing Conditions

Based on historic aerial photography, the Study Area and environs have been mechanically disturbed regularly since the 1990s. The Study Area consists of vacant land that supports disturbed non-native grassland and other disturbed areas. The entire perimeter of the Project site is mowed and/or disked on a regular basis for weed abatement and fire protection. The Study Area is bordered by Perry Street to the north, light industrial warehouse developments to the west, Martin Street to the south, and Harvill Avenue to the east. The offsite impacts associated with the Project are immediately adjacent to and surrounding the Project and total approximately 1.54 acres.

The Study Area is generally flat with gentle sloping from west to east, with elevations ranging from approximately 1,515 to 1,534 feet above mean sea level (AMSL). The Study Area supports two ephemeral drainages on the northern side of the property. The Study Area is dominated with ruderal species discussed in more detail below.

Soils on site consist of Arlington fine sandy loam, deep, 2 to 8 percent slopes, Greenfield sandy loam, 2 to 8 percent slopes, eroded, and Hanford coarse sandy loam, 2 to 8 percent slopes [Exhibit 8 – Soils Map].

4.2 <u>Vegetation Mapping</u>

The overall Study Area (Project site and offsite impact area) supports the following vegetation types/land uses: Disturbed, Disturbed Ruderal, and Disturbed Non-Native Grassland. Tables 4-1 and 4-2 provide a summary of the vegetation types and their corresponding acreage⁹. Descriptions of each vegetation type follow the tables. A Vegetation Map is attached as Exhibit 5. Photographs depicting the Study Area are shown in Exhibit 6.

Table 4-1. Summary of Vegetation/Land Use Types for the Project Site

VEGETATION/LAND USE TYPE	ONSITE	ONSITE	PROJECT SITE
	IMPACT	NOT IMPACT	TOTAL (acres)
	(acres)	(acres)	
Developed	0.13	0.70	0.83
Disturbed	5.67	0.01	5.68
Disturbed Non-Native Grassland	11.69	0.002	11.69
Disturbed Ruderal	0.83	0.0003	0.83
Total	18.32	0.71	19.03

_

⁹ In some instances, the totals in the tables do not match acreages presented above in Section 1.1 and 1.3 due to rounding error. The acreages presented in Section 1.1 and Section 1.3 represent the official acreages for representing the "Project site" and other boundaries.

Table 4-2. Summary of Offsite Vegetation/Land Use Types

VEGETATION/LAND USE TYPE	OFFSITE IMPACT (acres)
Developed	0.25
Disturbed	0.57
Disturbed Non-Native Grassland	0
Disturbed Ruderal	0
Total	0.82

Developed

The Study Area contains 1.08 acre (0.83 acre onsite, 0.25 acre offsite) of developed lands. These areas are comprised of existing sidewalks and roads.

Disturbed

The Study Area contains 6.25 acres (5.68 acres onsite, 0.57 acres offsite) of disturbed lands. These areas have been graded and disked and have minimal vegetative cover. At the time surveys were conducted, the northwestern portion of the Study Area was being graded as part of ongoing development by the adjacent landowner.

Disturbed Non-Native Grassland

The Study Area contains 11.69 acres onsite of disturbed non-native grasslands. These lands cover the majority of the Study Area. These areas are routinely disked for weed abatement, as was the case during the biological study. Dominant plant species observed included foxtail barley (*Hordeum murinum*), slender wild oat (*Avena barbata*), ripgut brome (*Bromus diandrus*), red brome (*Bromus madritensis* ssp. *rubens*), red-stemmed filaree (*Erodium cicutarium*), fascicled tarweed (*Deinandra fasciculata*), and stinknet (*Oncosiphon piluliferum*).

Disturbed Ruderal

The Study Area contains 0.83 acres onsite of disturbed/ruderal lands. These areas are associated with an ephemeral drainage (Drainage A) discussed in more detail in Section 4.2. Dominant plant species observed include common vetch (*Vicia sativa*), silverleaf nightshade (*Solanum elaeagnifolium*), fascicled tarweed, and common sunflower (*Helianthus annuus*).

4.3 **Special-Status Vegetation Communities**

The CNDDB identifies the following seven special-status vegetation communities for the Steele Peak and surrounding quadrangle maps: Canyon Live Oak Ravine Forest, Southern California Arroyo Chub/Santa Ana Sucker Stream, Southern Coast Live Oak Riparian Forest, Southern Cottonwood Willow Riparian Forest, Southern Riparian Forest, Southern Sycamore Alder Riparian Woodland, and Southern Willow Scrub. The Study Area does not contain any special-status vegetation types, including those identified by the CNDDB.

4.4 Special-Status Plants

One special-status plant was detected at the Study Area: smooth tarplant (*Centromadia pungens* ssp. *laevis*). However, as noted above the Study Area is not within the CAPSSA and therefore is

not in a MSHCP survey area for smooth tarplant. The Study Area is also not located within a MSHCP smooth tarplant criteria cell. Regardless, smooth tarplant is further discussed below following Table 4-2, which provides a list of special-status plants evaluated for the Study Area through general biological surveys, habitat assessments, and focused surveys. Species were evaluated based on the following factors: 1) species with a California Rare Plant Rank (CRPR) identified by the CNDDB and CNPS as occurring (either currently or historically) on or in the vicinity of the Study Area, 2) applicable MSHCP survey areas, and 3) any other special-status plants that are known to occur within the vicinity of the Study Area, or for which potentially suitable habitat occurs within the site.

Table 4-3. Special-Status Plants Evaluated for the Study Area

Species Name	Status	Habitat Requirements	Occurrence
Brand's star phacelia	Federal: None	Coastal dunes and coastal sage	Does not occur.
Phacelia stellaris	State: None CRPR: Rank 1B.1 MSHCP: MSHCP(b)	scrub.	
Buxbaum's sedge Carex buxbaumii	Federal: None State: None CRPR: Rank 4.2 MSHCP: None	Bogs and fens, Meadows and seeps (mesic) and marshes and swamps.	Does not occur.
California Orcutt grass Orcuttia californica	Federal: FE State: SE CRPR: Rank 1B.1 MSHCP: MSHCP(b)	Vernal pools	Does not occur.
California screw moss Tortula californica	Federal: None State: None CRPR: Rank 1B.2 MSHCP: None	Sandy soil in chenopod scrub, and valley and foothill grassland.	Does not occur.
Chaparral ragwort Senecio aphanactis	Federal: None State: None CRPR: Rank 2B.2 MSHCP: None	Chaparral, cismontane woodland, coastal scrub. Sometimes associated with alkaline soils.	Does not occur.
Chaparral sand-verbena Abronia villosa var. aurita	Federal: None State: None CRPR: Rank 1B.1 MSHCP: None	Sandy soils in chaparral, coastal sage scrub.	Does not occur.
Cleveland's bush monkeyflower Diplacus (Mimulus) clevelandii	State: None CRPR: Rank 4.2	Gabbroic soils, often in disturbed areas, openings, rocky. Chaparral, cismontane woodland, lower montane coniferous forest.	Does not occur.
Coulter's goldfields <i>Lasthenia glabrata</i> ssp. <i>coulteri</i>	Federal: None State: None CRPR: Rank 1B.1 MSHCP: MSHCP(d)	Playas, vernal pools, marshes and swamps (coastal salt).	Does not occur.
Coulter's matilija poppy Romneya coulteri	Federal: None State: None CRPR: Rank 4.2 MSHCP: MSHCP	Often in burns in chaparral and coastal scrub.	Does not occur.

Species Name	Status	Habitat Requirements	Occurrence
Davidson's saltscale Atriplex serenana var. davidsonii	Federal: None State: None CRPR: Rank 1B.2 MSHCP: MSHCP(d)	Alkaline soils in coastal sage scrub, coastal bluff scrub.	Does not occur.
Engelmann oak Quercus engelmannii	Federal: None State: None CRPR: Rank 4.2 MSHCP: MSHCP	Chaparral, cismontane woodland, riparian woodland, valley and foothill grassland.	Does not occur.
Fish's milkwort Polygala cornuta var. fishiae	Federal: None State: None CRPR: Rank 4.3 MSHCP: None	Chaparral, cismontane woodland, riparian woodland.	Does not occur.
Hall's monardella Monardella macrantha ssp. hallii	Federal: None State: None CRPR: Rank 1B.3 MSHCP: MSHCP	Occurs on dry slopes and ridges within openings in broadleaved upland forest, chaparral, lower montane coniferous forest, cismontane woodland, and valley and foothill grassland.	Does not occur.
Heart-leaved pitcher sage Lepechinia cardiophylla	Federal: None State: None CRPR: Rank 1B.2 MSHCP: MSHCP(d)	Closed-cone coniferous forest, chaparral, and cismontane woodland.	Does not occur.
Intermediate mariposa-lily Calochortus weedii var. intermedius	Federal: None State: None CRPR: Rank 1B.2 MSHCP: MSHCP	Rocky soils in chaparral, coastal sage scrub, valley and foothill grassland.	Does not occur.
Intermediate monardella Monardella hypoleuca ssp.intermedia	Federal: None State: None CRPR: Rank 1B.3 MSHCP: None	Usually in the understory of chaparral, cismontane woodland, and lower montane coniferous forest (sometimes).	Does not occur.
Little mousetail Myosurus minimus ssp. apus	Federal: None State: None CRPR: Rank 3.1 MSHCP: MSHCP(d)	Valley and foothill grassland, vernal pools (alkaline soils).	Does not occur.
Long-spined spineflower Chorizanthe polygonoides var. longispina	Federal: None State: None CRPR: Rank 1B.2 MSHCP: MSHCP	Clay soils in chaparral, coastal sage scrub, meadows and seeps, and valley and foothill grasslands.	Does not occur.
Many-stemmed dudleya Dudleya multicaulis	Federal: None State: None CRPR: Rank 1B.2 MSHCP: MSHCP(b)	Chaparral, coastal sage scrub, valley and foothill grassland. Often occurring in clay soils.	Does not occur.
Marsh sandwort Arenaria paludicola	Federal: FE State: SE CRPR: Rank 1B.1 MSHCP: None	Bogs and fens, freshwater marshes and swamps.	Does not occur.
Mesa horkelia Horkelia cuneata var. puberula	Federal: None State: None CRPR: Rank 1B.1 MSHCP: None	Sandy or gravelly soils in chaparral (maritime), cismontane woodland, and coastal scrub.	Does not occur.

Species Name	Status	Habitat Requirements	Occurrence
Munz's onion	Federal: FE	Clay soils in chaparral, coastal	Does not occur.
Allium munzii	State: ST	sage scrub, and valley and	
	CRPR: Rank 1B.1	foothill grasslands.	
	MSHCP:		
	MSHCP(b)		
Nevin's barberry	Federal: FE	Sandy or gravelly soils in	Does not occur.
Berberis nevinii	State: SE	chaparral, cismontane woodland,	
	CRPR: Rank 1B.1	coastal scrub, and riparian scrub.	
	MSHCP:		
	MSHCP(d)		
Ocellated humboldt lily	Federal: None	Chaparral, cismontane	Does not occur.
Lilium humboldtii ssp.	State: None	woodland, coastal sage scrub,	
ocellatum	CRPR: Rank 4.2	lower montane coniferous forest,	
	MSHCP: MSHCP(f)	riparian woodland. Occurring in	
Dalmar's grannlinghook	Federal: None	openings. Chaparral, coastal sage scrub,	Does not occur.
Palmer's grapplinghook Harpagonella palmeri	State: None	valley and foothill grassland.	Does not occur.
Turpagonena paimeri	CRPR: Rank 4.2	Occurring in clay soils.	
	MSHCP: MSHCP	occurring in ciay sons.	
Palomar monkeyflower	Federal: None	Sandy or gravelly soils in	Does not occur.
Erythranthe diffusa	State: None	chaparral, lower montane	Does not occur.
	CRPR: Rank 4.3	coniferous forest.	
	MSHCP: MSHCP		
Paniculate tarplant	Federal: None	Usually in vernally mesic,	Confirmed absent.
Deinandra paniculata	State: None	sometimes sandy soils in coastal	
_	CRPR: Rank 4.2	scrub, valley and foothill	
	MSHCP: None	grassland, and vernal pools.	
Parish's brittlescale	Federal: None	Chenopod scrub, playas, vernal	Does not occur.
Atriplex parishii	State: None	pools.	
	CRPR: Rank 1B.1		
	MSHCP:		
	MSHCP(d)		
Parry's spineflower	Federal: None	Sandy or rocky soils in open	Does not occur.
Chorizanthe parryi var. parryi	State: None	habitats of chaparral and coastal	
	CRPR: Rank 1B.1	sage scrub.	
D	MSHCP: MSHCP	G 1	D
Payson's jewelflower	Federal: None	Sandy or granitic soils in	Does not occur.
Caulanthus simulans	State: None CRPR: Rank 4.2	chaparral and coastal scrub.	
	MSHCP: MSHCP		
Peninsular spineflower	Federal: None	Alluvial fan, granitic. Chaparral,	Does not occur
Chorizanthe leptotheca	State: None	coastal scrub, lower montane	Does not occur.
Chorizanine teptoineca		coniferous forest.	
	MSHCP: MSHCP	connerous rorest.	
Plummer's mariposa lily	Federal: None	Granitic, rock soils within	Does not occur.
Calochortus plummerae	State: None	chaparral, cismontane woodland,	
care energia priminio de	CRPR: Rank 4.2	coastal sage scrub, lower	
	MSHCP: MSHCP	montane coniferous forest,	
		valley and foothill grassland.	
Robinson's pepper grass	Federal: None	Chaparral, coastal sage scrub	Does not occur.
Lepidium virginicum var.	State: None		
robinsonii	CRPR: Rank 4.3		
	MSHCP: None		

Species Name	Status	Habitat Requirements	Occurrence
Salt marsh bird's-beak	Federal: FE	Coastal dune, coastal salt	Does not occur.
Chloropyron maritimum ssp. maritimum	State: SE CRPR: Rank 1B.2	marshes and swamps.	
mariimum	MSHCP: None		
San Bernardino aster	Federal: None	Cismontane woodland, coastal	Does not occur.
Symphyotrichum defoliatum	State: None	scrub, lower montane coniferous	
	CRPR: Rank 1B.2 MSHCP: None	forest, meadows and seeps,	
	MSHCP: None	marshes and swamps, valley and foothill grassland (vernally	
		mesic).	
San Diego ambrosia	Federal: FE	Chaparral, coastal sage scrub,	Does not occur.
Ambrosia pumila	State: None	valley and foothill grassland,	
	CRPR: Rank 1B.1	vernal pools. Often in disturbed habitats.	
	MSHCP: MSHCP(b)	nabitats.	
San Diego County viguiera	Federal: None	Chaparral, coastal sage scrub.	Does not occur.
Viguiera laciniata	State: None		
	CRPR: Rank 4.3 MSHCP: None		
San Diego sagewort	Federal: None		Does not occur.
Artemisia palmeri	State: None	chaparral, coastal scrub, riparian	
	CRPR: Rank 4.2	forest, riparian scrub, and	
	MSHCP: None	riparian woodland.	
San Jacinto Valley crownscale	Federal: FE	Alkaline soils in chenopod scrub,	Does not occur.
Atriplex coronata var. notatior	State: None CRPR: Rank 1B.1	valley and foothill grassland,	
	MSHCP:	vernal pools.	
	MSHCP(d)		
San Miguel savory	Federal: None	Rocky, gabbroic, or	Does not occur.
Clinopodium chandleri	State: None	metavolcanic soils in chaparral,	
	CRPR: Rank 1B.2	cismontane woodland, coastal	
	MSHCP:	sage scrub, riparian woodland,	
Santa Ana River woolly star	MSHCP(b) Federal: FE	valley and foothill grassland. Alluvial fan sage scrub,	Does not occur.
Eriastrum densifolium ssp.	State: SE	chaparral. Occurring on sandy or	
sanctorum	CRPR: Rank 1B.1	rocky soils.	
	MSHCP: MSHCP		_
Santiago Peak phacelia	Federal: None	Closed-cone coniferous forest,	Does not occur.
Phacelia keckii	State: None CRPR: Rank 1B.3	and chaparral.	
	MSHCP: None		
Slender-horned spineflower	Federal: FE		Does not occur.
Dodecahema leptoceras	State: SE	chaparral, cismontane woodland.	
	CRPR: Rank 1B.1		
	MSHCP: MSHCP(b)		
Small-flowered microseris	Federal: None	Clay soils in cismontane	Does not occur.
Microseris douglasii ssp.	State: None	woodland, coastal scrub, valley	
platycarpha	CRPR: Rank 4.2	and foothill grassland, and vernal	
	MSHCP: None	pools.	
Small-flowered morning-glory	Federal: None		Does not occur.
Convolvulus simulans	State: None	sage scrub, valley and foothill	
	CRPR: Rank 4.2	grassland. Occurring on clay	
	MSHCP: MSHCP	soils and serpentinite seeps.	

Species Name	Status	Habitat Requirements	Occurrence
Smooth tarplant	Federal: None	Alkaline soils in chenopod scrub,	Confirmed present.
Centromadia pungens ssp.	State: None	meadows and seeps, playas,	
laevis	CRPR: Rank 1B.1	riparian woodland, valley and	
	MSHCP:	foothill grasslands, disturbed	
	MSHCP(d)	habitats.	
Southern California black	Federal: None	Chaparral, cismontane	Confirmed absent.
walnut	State: None	woodland, coastal sage scrub,	
Juglans californica	CRPR: Rank 4.2	alluvial surfaces.	
	MSHCP: MSHCP		
Spreading navarretia	Federal: FT	Vernal pools, playas, chenopod	Does not occur.
Navarretia fossalis	State: None	scrub, marshes and swamps	
, and the second	CRPR: Rank 1B.1	(assorted shallow freshwater).	
	MSHCP:		
	MSHCP(b)		
Sticky dudleya	Federal: None	Coastal bluff scrub, chaparral,	Does not occur.
Dudleya viscida	State: None	coastal sage scrub. Occurring on	
	CRPR: Rank 1B.2	rocky soils.	
	MSHCP: MSHCP(f)		
Tecate cypress	Federal: None	Closed-cone coniferous forest,	Does not occur.
Hesperocyparis forbesii	State: None	chaparral.	Boes not occur.
liesperoeypurus joroesu	CRPR: Rank 1B.1		
	MSHCP: None		
Thread-leaved brodiaea	Federal: FT	Clay soils in chaparral	Does not occur.
Brodiaea filifolia	State: SE	(openings), cismontane	Boes not occur.
Broataca jiigotta	CRPR: Rank 1B.1	woodland, coastal sage scrub,	
	MSHCP:	playas, valley and foothill	
	MSHCP(d)	grassland, vernal pools.	
Vernal barley	Federal: None	Coastal dunes, coastal sage	Does not occur.
Hordeum intercedens	State: None	scrub, valley and foothill	Boes not occur.
Horaeum imerceaens	CRPR: Rank 3.2	grassland (saline flats and	
	MSHCP: MSHCP	depressions), vernal pools.	
Western spleenwort	Federal: None	Rocky soils in chaparral,	Does not occur.
Asplenium vespertinum	State: None	cismontane woodland, and	Does not occur.
aspienium vesperimum	CRPR: Rank 4.2	coastal scrub.	
	MSHCP: MSHCP	Coastai scrub.	
White rabbit-tobacco	Federal: None	Sandy or gravelly soils in	Does not occur.
Pseudognaphalium	State: None	chaparral, cismontane woodland,	
leucocephalum	CRPR: Rank 2B.2	coastal scrub, and riparian	
<i>еисосернанит</i>	MSHCP: None	woodland.	
White-bracted spineflower	Federal: None	Coastal scrub (alluvial fans),	Does not occur.
Chorizanthe xanti var.	State: None	Mojavean desert scrub, pinyon	Does not occur.
leucotheca	CRPR: Rank 1B.2	and juniper woodland.	
<i>leucoineca</i>	MSHCP: None	and jumper woodiand.	
Woven-spored lichen	Federal: None	On soil, small mammal pellets,	Does not occur.
Texosporium sancti-jacobi	State: None	dead twigs, and on Selaginella	Does not occur.
1 exosporium sancu-jacobl	CRPR: Rank 3	spp. Chaparral (openings).	
	MSHCP: None	spp. Chaparrai (openings).	
Whichtle thiches		Allraling gaile in d	Dogg not
Wright's trichocoronis	Federal: None State: None	Alkaline soils in meadows and	Does not occur.
Trichocoronis wrightii var.		seeps, marshes and swamps,	
wrightii	CRPR: Rank 2B.1	riparian scrub, vernal pools.	
	MSHCP:		
	MSHCP(b)		1

Species Name	Status	Habitat Requirements	Occurrence
Allium marvinii	Federal: None State: None CRPR: Rank 1B.2 MSHCP:	Chaparral (clay, openings).	Does not occur.
	MSHCP(b)		

STATUS

Federal State

FE – Federally Endangered SE – State Endangered FT – Federally Threatened ST – State Threatened

FC - Federal Candidate

CNPS/CRPR

Rank 1A – Plants presumed extirpated in California and either rare or extinct elsewhere.

Rank 1B – Plants rare, threatened, or endangered in California and elsewhere.

Rank 2A – Plants presumed extirpated in California, but common elsewhere.

Rank 2B - Plants rare, threatened, or endangered in California, but more common elsewhere.

Rank 3 – Plants about which more information is needed (a review list).

Rank 4 – Plants of limited distribution (a watch list).

Threat Code extension

- .1 Seriously endangered in California (over 80% occurrences threatened)
- .2 Fairly endangered in California (20-80% occurrences threatened)
- .3 Not very endangered in California (<20% of occurrences threatened or no current threats known)

MSHCP

MSHCP = No additional action necessary

MSHCP(a) = Surveys may be required as part of wetlands mapping

MSHCP(b) = Surveys may be required within the Narrow Endemic Plant Species survey area

MSHCP(c) = Surveys may be required within locations shown on survey maps

MSHCP(d) = Surveys may be required within Criteria Area

MSHCP(e) = Conservation requirements identified in species-specific conservation objectives need to be met before classified as a Covered Species

MSHCP(f) = Covered species when a Memorandum of Understanding is executed with the Forest Service Land

OCCURRENCE

- Does not occur The site does not contain habitat for the species and/or the site does not occur within the geographic range of the species.
- Confirmed absent The site contains suitable habitat for the species, but the species has been confirmed absent through focused surveys.
- Not expected to occur The species is not expected to occur onsite due to low habitat quality, however absence cannot be ruled out.
- Potential to occur The species has a potential to occur based on suitable habitat, however its presence/absence
 has not been confirmed.
- Confirmed present The species was detected onsite incidentally or through focused surveys

4.4.1 Special-Status Plants Detected at the Study Area

Smooth tarplant (*Centromadia pungens* ssp. *laevis*) – Smooth tarplant is a member of the sunflower family (Asteraceae) that is designated as a CRPR 1B.1 species but is not a state or federal listed species. This annual herb is known to occur in chenopod scrub, meadows and

seeps, playas, riparian woodland and saline valley and foothill grasslands below 640 meters (2,100 feet) MSL. Smooth tarplant is known to occur from Riverside, San Bernardino and San Diego Counties and is known to bloom from April through September.

Two smooth tarplant individuals were detected during biological surveys, although much of the Study Area has the potential to support the species. As noted above, the Study Area is not within the CAPSSA, including for smooth tarplant. As such, there are no MSHCP avoidance or mitigation requirements that pertain to the Study Area for smooth tarplant.

4.5 Special-Status Animals

No special-status animals were detected at the Study Area. Table 4-3 provides a list of special-status animals evaluated for the Study Area through general biological surveys, habitat assessments, and focused surveys. Species were evaluated based on the following factors, including: 1) species identified by the CNDDB as occurring (either currently or historically) on or in the vicinity of the Study Area, 2) applicable MSHCP survey areas, and 3) any other special-status animals that are known to occur within the vicinity of the Study Area, for which potentially suitable habitat occurs on the site.

Table 4-4. Special-Status Animals Evaluated for the Study Area

Species Name	Status	Habitat Requirements	Occurrence		
Invertebrates					
Crotch bumble bee Bombus crotchii	Federal: None State: None MSHCP: Not Covered	Relatively warm and dry sites, including the inner Coast Range of California and margins of the Mojave Desert.	Not expected to occur.		
Quino checkerspot butterfly Euphydryas editha quino	Federal: FE State: None MSHCP: MSHCP	Larval and adult phases each have distinct habitat requirements tied to host plant species and topography. Larval host plants include <i>Plantago erecta</i> and <i>Castilleja exserta</i> . Adults occur on sparsely vegetated rounded hilltops and ridgelines, and are known to disperse through disturbed habitats to reach suitable nectar plants.	Does not occur.		
Riverside fairy shrimp Streptocephalus woottoni	Federal: FE State: None MSHCP: MSHCP(a)	Restricted to deep seasonal vernal pools, vernal pool-like ephemeral ponds, and stock ponds.	Does not occur.		
San Diego fairy shrimp Branchinecta sandiegonensis	Federal: FE State: None MSHCP: Not Covered	Seasonal vernal pools.	Does not occur.		

Species Name	Status	Habitat Requirements	Occurrence
Vernal pool fairy shrimp Branchinecta lynchi	Federal: FT State: None MSHCP: MSHCP(a)	Seasonal vernal pools.	Does not occur.
Fish			
Arroyo chub Gila orcutti	Federal: None State: SSC MSHCP: MSHCP	Slow-moving or backwater sections of warm to cool streams with substrates of sand or mud.	Does not occur.
Santa Ana speckled dace Rhinichthys osculus ssp. 3	Federal: None State: SSC MSHCP: Not Covered	Occurs in the headwaters of the Santa Ana and San Gabriel Rivers. May be extirpated from the Los Angeles River system. Requires permanent flowing streams with summer water temperatures of 17-20 C. Usually inhabits shallow cobble and gravel riffles.	Does not occur.
Santa Ana sucker Catostomus santaanae	Federal: FT State: None MSHCP: MSHCP	Small, shallow streams, less than 7 meters in width, with currents ranging from swift in the canyons to sluggish in the bottom lands. Preferred substrates are generally coarse and consist of gravel, rubble, and boulders with growths of filamentous algae, but occasionally they are found on sand/mud substrates.	Does not occur.
Southern steelhead - southern California DPS Oncorhynchus mykiss irideus	Federal: FE State: None MSHCP: Not Covered	Clear, swift moving streams with gravel for spawning. Federal listing refers to populations from Santa Maria river south to southern extent of range (San Mateo Creek in San Diego county.)	Does not occur.
Amphibians			
Western spadefoot Spea hammondii	Federal: None State: SSC MSHCP: MSHCP	Seasonal pools in coastal sage scrub, chaparral, and grassland habitats.	Does not occur.
Reptiles			
California glossy snake Arizona elegans occidentalis	Federal: None State: SSC MSHCP: Not Covered	Inhabits arid scrub, rocky washes, grasslands, chaparral.	Does not occur.
Coastal whiptail Aspidoscelis tigris stejnegeri (multiscutatus)	Federal: None State: SSC MSHCP: MSHCP	Open, often rocky areas with little vegetation, or sunny microhabitats within shrub or grassland associations.	Not expected to occur.

Species Name	Status	Habitat Requirements	Occurrence
Coast horned lizard Phrynosoma blainvillii	Federal: None State: SSC MSHCP: MSHCP	Occurs in a variety of vegetation types including coastal sage scrub, chaparral, annual grassland, oak woodland, and riparian woodlands.	Not expected to occur.
Coast patch-nosed snake Salvadora hexalepis virgultea	Federal: None State: SSC MSHCP: Not Covered	Occurs in coastal chaparral, desert scrub, washes, sandy flats, and rocky areas.	Does not occur.
Red-diamond rattlesnake Crotalus ruber	Federal: None State: SSC MSHCP: MSHCP	Habitats with heavy brush and rock outcrops, including coastal sage scrub and chaparral.	Does not occur.
San Bernardino ringneck snake Diadophis punctatus modestus	Federal: None State: None MSHCP: Not Covered	Moist habitats including woodlands, forest, grasslands, chaparral, farms, and gardens.	Does not occur.
Southern California legless lizard Anniella stebbinsi	Federal: None State: SSC MSHCP: Not Covered	Broadleaved upland forest, chaparral, coastal dunes, coastal scrub; found in a broader range of habitats that any of the other species in the genus. Often locally abundant, specimens are found in coastal sand dunes and a variety of interior habitats, including sandy washes and alluvial fans	Not expected to occur.
Western pond turtle Emys marmorata	Federal: None State: SSC MSHCP: MSHCP	Slow-moving permanent or intermittent streams, small ponds and lakes, reservoirs, abandoned gravel pits, permanent and ephemeral shallow wetlands, stock ponds, and treatment lagoons. Abundant basking sites and cover necessary, including logs, rocks, submerged vegetation, and undercut banks.	Does not occur.
Birds			<u> </u>
Bald eagle (nesting & wintering) Haliaeetus leucocephalus	Federal: Delisted State: SE, FP MSHCP: MSHCP	Primarily in or near seacoasts, rivers, swamps, and large lakes. Perching sites consist of large trees or snags with heavy limbs or broken tops.	Does not occur.

Species Name	Status	Habitat Requirements	Occurrence
Burrowing owl (burrow sites & some wintering sites) Athene cunicularia	Federal: None State: SSC MSHCP: MSHCP(c)	Shortgrass prairies, grasslands, lowland scrub, agricultural lands (particularly rangelands), coastal dunes, desert floors, and some artificial, open areas as a year-long resident. Occupies abandoned ground squirrel burrows as well as artificial structures such as culverts and underpasses.	Confirmed absent.
California black rail Laterallus jamaicensis coturniculus	Federal: None State: ST, FP MSHCP: Not Covered	Nests in high portions of salt marshes, shallow freshwater marshes, wet meadows, and flooded grassy vegetation.	Does not occur.
Coastal California gnatcatcher Polioptila californica californica	Federal: FT State: SSC MSHCP: MSHCP	Low elevation coastal sage scrub and coastal bluff scrub.	Does not occur.
Golden eagle Aquila chrysaetos	Federal: None State: WL, FP MSHCP: MSHCP	In southern California, occupies grasslands, brushlands, deserts, oak savannas, open coniferous forests, and montane valleys. Nests on rock outcrops and ledges.	Does not occur.
Least Bell's vireo (nesting) Vireo bellii pusillus	Federal: FE State: SE MSHCP: MSHCP(a)	Dense riparian habitats with a stratified canopy, including southern willow scrub, mule fat scrub, and riparian forest.	Does not occur.
Loggerhead shrike (foraging) Lanius ludovicianus	Federal: None State: SSC MSHCP: MSHCP	Forages over open ground within areas of short vegetation, pastures with fence rows, old orchards, mowed roadsides, cemeteries, golf courses, riparian areas, open woodland, agricultural fields, desert washes, desert scrub, grassland, broken chaparral and beach with scattered shrubs.	Potential to occur.
Long-eared owl (nesting) Asio otus	Federal: None State: SSC MSHCP: MSHCP	Riparian habitats are required by the long-eared owl, but it also uses live-oak thickets and other dense stands of trees.	Does not occur.
Swainson's hawk (foraging) Buteo swainsoni	Federal: None State: ST MSHCP: MSHCP	Summer in wide open spaces of the American West. Nest in grasslands, but can use sage flats and agricultural lands. Nests are placed in lone trees.	Potential to occur for foraging.

Species Name	Status	Habitat Requirements	Occurrence
Tricolored blackbird (nesting colony) Agelaius tricolor	Federal: None State: CE, SSC MSHCP: MSHCP	Breeding colonies require nearby water, a suitable nesting substrate, and open- range foraging habitat of natural grassland, woodland, or agricultural cropland.	Does not occur.
Western snowy plover (nesting) Charadrius alexandrinus nivosus	Federal: FT State: SSC MSHCP: Not Covered	Sandy or gravelly beaches along the coast, estuarine salt ponds, alkali lakes, and at the Salton Sea.	Does not occur.
Western yellow-billed cuckoo (nesting) Coccyzus americanus occidentalis	Federal: FT State: SE MSHCP: MSHCP(a)	Dense, wide riparian woodlands with well-developed understories.	Does not occur.
White-tailed kite (foraging) Elanus leucurus	Federal: None State: FP MSHCP: MSHCP	Low elevation open grasslands, savannah-like habitats, agricultural areas, wetlands, and oak woodlands. Dense canopies used for nesting and cover.	Potential to occur.
Yellow-breasted chat (nesting) Icteria virens	Federal: None State: SSC MSHCP: MSHCP	Dense, relatively wide riparian woodlands and thickets of willows, vine tangles, and dense brush with well-developed understories.	Does not occur.
Yellow rail Coturnicops noveboracensis	Federal: None State: SSC MSHCP: Not Covered	Shallow marshes, and wet meadows; in winter, drier freshwater and brackish marshes, as well as dense, deep grass, and rice fields.	Does not occur.
Yellow warbler (nesting) Setophaga petechia	Federal: None State: SSC MSHCP: MSHCP	Breed in lowland and foothill riparian woodlands dominated by cottonwoods, alders, or willows and other small trees and shrubs typical of low, open-canopy riparian woodland. During migration, forages in woodland, forest, and shrub habitats.	Does not occur.
Mammals	I		I
American badger Taxidea taxus	Federal: None State: SSC MSHCP: Not Covered	Most abundant in drier open stages of most scrub, forest, and herbaceous habitats, with friable soils.	Does not occur.
Dulzura pocket mouse Chaetodipus califronicus femoralis	Federal: None State: SSC MSHCP: Not Covered	Coastal scrub, grassland, and chaparral, especially at grass-chaparral edges	Does not occur.
Los Angeles pocket mouse Perognathus longimembris brevinasus	Federal: None State: SSC MSHCP: MSHCP(c)	Fine, sandy soils in coastal sage scrub and grasslands.	Not expected to occur.

Species Name	Status	Habitat Requirements	Occurrence
Northwestern San Diego pocket mouse Chaetodipus fallax fallax	Federal: None State: SSC MSHCP: MSHCP	Coastal sage scrub, sage scrub/grassland ecotones, and chaparral.	Not expected to occur.
Pocketed free-tailed bat Nyctinomops femorosaccus	Federal: None State: SSC WBWG: M MSHCP: Not Covered	Rocky areas with high cliffs in pine-juniper woodlands, desert scrub, palm oasis, desert wash, and desert riparian.	Does not occur.
San Bernardino kangaroo rat Dipodomys merriami parvus	Federal: FE State: SSC MSHCP: MSHCP(c)	Typically found in Riversidean alluvial fan sage scrub and sandy loam soils, alluvial fans and floodplains, and along washes with nearby sage scrub.	Does not occur.
San Diego desert woodrat Neotoma lepida intermedia	Federal: None State: SSC MSHCP: MSHCP	Occurs in a variety of shrub and desert habitats, primarily associated with rock outcrops, boulders, cacti, or areas of dense undergrowth.	Not expected to occur.
Southern grasshopper mouse Onychomys torridus ramona	Federal: None State: SSC MSHCP: Not Covered	Desert areas, especially scrub habitats with friable soils for digging. Prefers low to moderate shrub cover.	Does not occur.
Stephens' kangaroo rat Dipodomys stephensi	Federal: FT State: ST MSHCP: MSHCP/SKR HCP: Covered	Open grasslands or sparse shrublands with less than 50% vegetation cover during the summer.	Potential to occur.
Western mastiff bat Eumops perotis californicus	Federal: None State: SSC WBWG: H MSHCP: Not Covered	Occurs in many open, semi- arid to arid habitats, including conifer and deciduous woodlands, coastal scrub, grasslands, and chaparral. Roosts in crevices in cliff faces, high buildings, trees, and tunnels.	Does not occur.
Western yellow bat Lasiurus xanthinus	Federal: None State: SSC WBWG: H MSHCP: Not Covered	Found in valley foothill riparian, desert riparian, desert wash, and palm oasis habitats. Roosts in trees, particularly palms. Forages over water and among trees.	Does not occur.
Yuma myotis Myotis yumanensis	Federal: None State: None WBWG: LM MSHCP: Not Covered	Optimal habitats are open forests and woodlands with sources of water over which to feed. Distribution is closely tied to bodies of water. Maternity colonies in caves, mines, buildings or crevices.	Does not occur.

STATUS

Federal State

 $\begin{array}{lll} FE-Federally \ Endangered & SE-State \ Endangered \\ FT-Federally \ Threatened & ST-State \ Threatened \\ FPT-Federally \ Proposed \ Threatened & SC-State \ Candidate \\ \end{array}$

FC – Federal Candidate FP – California Fully-Protected Species BGEPA– Bald and Golden Eagle Protection Act SSC – Species of Special Concern

MSHCP

MSHCP = No additional action necessary

MSHCP(a) = Surveys may be required as part of wetlands mapping

MSHCP(b) = Surveys may be required within the Narrow Endemic Plant Species survey area

MSHCP(c) = Surveys may be required within locations shown on survey maps

MSHCP(d) = Surveys may be required within Criteria Area

MSHCP(e) = Conservation requirements identified in species-specific conservation objectives need to be met before classified as a Covered Species

MSHCP(f) = Covered species when a Memorandum of Understanding is executed with the Forest Service Land

Western Bat Working Group (WBWG)

H – High Priority

LM – Low-Medium Priority

M – Medium Priority

MH – Medium-High Priority

OCCURRENCE

- Does not occur The site does not contain habitat for the species and/or the site does not occur within the geographic range of the species.
- Confirmed absent The site contains suitable habitat for the species, but the species has been confirmed absent through focused surveys.
- Not expected to occur The species is not expected to occur onsite due to low habitat quality, however absence cannot be ruled out.
- Potential to occur The species has a potential to occur based on suitable habitat, however its presence/absence
 has not been confirmed.
- Confirmed present The species was detected onsite incidentally or through focused surveys

4.5.1 Special-Status Wildlife Species Observed within the Study Area

No special-status wildlife, which include state- or federally- listed species, were detected within the Study Area.

4.5.2 Special-Status Wildlife Species Not Observed but with a Potential to Occur at the Study Area

Birds

Loggerhead Shrike (*Lanius Iudovicianus*) – The loggerhead shrike is designated as a CDFW Species of Special Concern when nesting and a covered species under the MSHCP without additional survey or conservation requirements. The loggerhead shrike is known to forage over open ground within areas of short vegetation, pastures with fence rows, old orchards, mowed roadsides, cemeteries, golf courses, riparian areas, open woodland, agricultural fields, desert

washes, desert scrub, grassland, broken chaparral and beach with scattered shrubs (Unitt 1984; Yosef 1996).

The Study Area supports approximately 18.77 acres of potential foraging habitat (disturbed, disturbed non-native grassland, disturbed ruderal) but does not support suitable nesting habitat. The loggerhead shrike was not detected during the GLA biological surveys.

Swainson's Hawk (*Buteo swainsonii*) – The Swainson's hawk is listed as Threatened by the state and is also designated as a CDFW Species of Special Concern for nesting. It is also a covered species under the MSHCP without additional survey or conservation requirements. The Swainson's hawk does not breed in western Riverside County but does migrate through as a transient in the spring and fall and may occasionally winter within the area.

The Study Area supports approximately 18.77 acres of potential foraging habitat (disturbed, disturbed non-native grassland, disturbed ruderal). The Swainson's hawk was not detected during the biological surveys.

White-tailed Kite (*Elanus leucurus*) – The white-tailed kite is designated as a California Fully Protected Species by CDFW and is a covered species under the MSHCP without additional survey or conservation requirements. As a covered species, the MSHCP allows for the loss of habitat for white-tailed kites; however, the MSHCP does not allow for the direct take of Fully Protected Species, including the white-tailed kite.

The white-tailed kite inhabits low elevation, open grasslands, savannah-like habitats, agricultural areas, wetlands, and oak woodlands. Riparian areas adjacent to open areas are used for nesting (Dunk 1995). Substantial groves of dense, broad-leafed deciduous trees are used for nesting and roosting (Brown and Amadon 1968).

The Study Area supports approximately 18.77 acres of potential foraging habitat (disturbed, disturbed non-native grassland, disturbed ruderal) and does not support suitable nesting habitat. The white-tailed kite was not detected during GLA's biological surveys.

Mammals

Los Angeles Pocket Mouse (*Perognathus longimembris brevinasus*) – The Los Angeles pocket mouse is designated as a CDFW Species of Special Concern and is a covered species under the MSHCP with special survey requirements. However, the Study Area does not occur within a mammal survey area. Habitat of the Los Angeles pocket mouse has never been specifically defined, although Grinnell (1933) indicated that the subspecies "inhabits open ground of fine sandy composition" (cited in Brylski et al. 1993). This observation is supported by others who also state that the Los Angeles pocket mouse prefers fine, sandy soils and may utilize these soil types for burrowing (e.g., Jameson and Peters 1988). This subspecies may be restricted to lower elevation grassland and coastal sage scrub (Patten et al. 1992).

Vegetation associations probably are important for the Los Angeles pocket mouse and, like other heteromyid species, it probably prefers sparsely vegetated habitats. However, soil characteristics

probably also must be appropriate for a site to support the Los Angeles pocket mouse. Nonetheless, the habitat associated with the Los Angeles pocket mouse include non-native grassland, Riversidean sage scrub, Riversidean alluvial fan sage scrub, chaparral and redshank chaparral.

Although the Study Area is disturbed and no burrows or evidence of occupation was detected, the Study Area contains an estimated 12.52 acres of potential habitat for the Los Angeles pocket mouse (disturbed ruderal and disturbed non-native grassland) and therefore, the pocket mouse may be present.

Northwestern San Diego Pocket Mouse (*Chaetodipus fallax fallax*) – The northwestern San Diego pocket mouse is designated as a CDFW Species of Special Concern and is a covered species under the MSHCP without additional survey or conservation requirements. The northwestern San Diego pocket mouse inhabits coastal sage scrub, sage scrub/grassland ecotones, and chaparral communities.

Although the Study Area is disturbed and no burrows or evidence of occupation was detected, the Study Area contains an estimated 12.52 acres of potential habitat for the northwestern San Diego pocket mouse (disturbed ruderal and disturbed non-native grassland) and therefore, the pocket mouse may be present. As previously stated, this species is covered under the MSHCP.

Stephens' Kangaroo Rat (*Dipodomys stephensi*) – Stephens' kangaroo rat (SKR) is a federally Threatened species and a state Threatened species.

The SKR has a relatively small geographic range (about 1,108 sq. miles) for a mammal species and is restricted to Riverside County and adjacent northern-central San Diego County, California (Bleich 1977; USFWS 1997). The SKR is found almost exclusively in open grasslands or sparse shrublands with cover of less than 50 percent during the summer (e.g., Bleich and Schwartz 1974; Grinnell 1933; Lackey 1967; O'Farrell 1990; Thomas 1973). O'Farrell (1990) further clarified this association and argues that the proportion of annual forbs and grasses is important because SKR avoid dense grasses (for example, non-native bromes [*Bromus* spp.]) and are more likely to inhabit areas where the annual forbs disarticulate in the summer and leave more open areas.

Although the Study Area is disturbed and no burrows or evidence of occupation was detected, the Study Area contains an estimated 12.52 acres of potential habitat for the SKR (disturbed ruderal and disturbed non-native grassland) and therefore, the SKR may be present. The Study Area is located within the Fee Area Boundary of the SKR HCP. Focused surveys for SKR are not required within the Fee Area, regardless of habitat suitability. Take authorization for SKR is covered through the HCP.

4.5.3 Special-Status Wildlife Species Confirmed Absent Through Focused Surveys at the Study Area

Burrowing Owl (*Athene cunicularia*) - The burrowing owl is designated as a CDFW Species of Special Concern. The burrowing owl is a covered species not adequately conserved under the

MSHCP, which means that projects located within the burrowing owl survey area may have to evaluate avoidance measures if burrowing owls are present.

The burrowing owl occurs in shortgrass prairies, grasslands, lowland scrub, agricultural lands (particularly rangelands), prairies, coastal dunes, desert floors, and some artificial, open areas as a year-long resident (Haug, et al. 1993). They require large open expanses of sparsely vegetated areas on gently rolling or level terrain with an abundance of active small mammal burrows. As a critical habitat feature need, they require the use of rodent or other burrows for roosting and nesting cover.

The burrowing owl was not detected in the Study Area during focused burrowing owl surveys conducted by GLA biologists. The biologists did not observe burrowing owls, or evidence of burrowing owls (e.g., cast pellets, preened feathers, or whitewash clustered at a burrow). GLA did confirm that the entirety of the Study Area (19.85 acres) has the potential to support the burrowing owl.

4.5.4 Raptor Use

The Study Area provides suitable foraging and breeding habitat for a number of raptor species, including special-status raptors.

Southern California holds a diversity of birds of prey (raptors), and many of these species are in decline. For most of the declining species, foraging requirements include extensive open, undisturbed, or lightly disturbed areas, especially grasslands. This type of habitat has declined severely in the region, affecting many species, but especially raptors. A few species, such as redtailed hawk (*Buteo jamaicensis*) and American kestrel (*Falco sparverius*), are somewhat adaptable to low-level human disturbance and can be readily observed adjacent to neighborhoods and other types of development. These species still require appropriate foraging habitat and low levels of disturbance in vicinity of nesting sites.

Many of the raptors that would be expected to forage and nest within Western Riverside County are covered species under the MSHCP, with the MSHCP providing the necessary conservation to offset project impacts to foraging and/or nesting habitats. Some common raptor species (e.g., American kestrel and red-tailed hawk) are not covered by the MSHCP but are expected to be conserved with implementation of the Plan due to the parallel habitat needs with those raptors covered under the Plan. It is important to understand that the MSHCP does not provide MBTA and Fish and Game Code take for raptors covered under the Plan.

The Study Area provides foraging habitat for raptors, including several special-status raptors. During the general biological surveys and focused burrowing owl surveys, GLA did detect raptor species within the Study Area. Red-tailed hawks (*Buteo jamaicensis*) were observed in the Study Area, and pellets from a raptor were seen under a perching area. Cooper's hawk (*Accipiter cooperii*), and red-tailed hawk were also observed in adjacent project sites. Small mammal burrows were detected, and the Study Area supports some habitat for lizards, snakes, and invertebrates. As described in section 4.5.2 above, there is potential for ferruginous hawk, Swainson's hawk, northern harrier, and white-tailed kite to forage in the Study Area. A total of

18.77 acres of undeveloped potential foraging habitat is present for raptors. The Study Area does not support potential nesting habitat on site.

4.6 Nesting Birds

The Study Area contains one tree, shrubs, and ground cover that provide suitable habitat for nesting native birds. Native nesting birds are protected under the Migratory Bird Treaty Act (MBTA) and California Fish and Game Code.^[1] Bird diversity within the Study Area is low due to the disturbed nature of the Study Area and proximity to major streets, and residential and commercial buildings.

Common bird species observed on the Study Area included white-crowned sparrow (*Zonotrichia leucophrys*), Say's phoebe (*Sayornis saya*), western meadowlark (*Sturnella neglecta*), house finch (*Haemorhous mexicanus*), American Crow (*Corvus brachyrhynchos*), savannah sparrow (*Passerculus sandwichensis*), red tail hawk (*Buteo jamaicensis*), cliff swallow (*Petrochelidon pyrrhonota*), horned lark (*Eremophila alpestris*) and rock pigeon (*Columba livia*).

Birds anticipated to nest on the Study Area are mostly ground-nesting birds associated with disturbed habitats and could potentially include horned lark, mourning dove (*Zenaida macroura*), lark sparrow (*Chondestes grammacus*), and killdeer (*Charadrius vociferus*).

4.7 Wildlife Linkages/ Corridors and Nursery Sites

Habitat linkages are areas which provide a connection between two or more other habitat areas which are often larger or superior in quality to the linkage. Such linkage sites can be quite small or constricted, but may can be vital to the long-term health of connected habitats. Linkage values are often addressed in terms of "gene flow" between populations, with movement taking potentially many generations.

Corridors are similar to linkages but provide specific opportunities for individual animals to disperse or migrate between areas, generally extensive but otherwise partially or wholly separated regions. Adequate cover and tolerably low levels of disturbance are common requirements for corridors. Habitat in corridors may be quite different than that in the connected areas, but if used by the wildlife species of interest, the corridor will still function as desired.

Wildlife nurseries are sites where wildlife concentrate for hatching and/or raising young, such as rookeries, spawning areas, and bat colonies. Nurseries can be important to both special-status species as well as commonly occurring species.

4.8 <u>Critical Habitat</u>

The Study Area is not located within USFWS-designated Critical Habitat areas.

-

^[1] The MBTA makes it unlawful to take, possess, buy, sell, purchase, or barter any migratory bird listed in 50 C.F.R. Part 10, including feathers or other parts, nests, eggs, or products, except as allowed by implementing regulations (50 C.F.R.21). In addition, sections 3505, 3503.5, and 3800 of the California Department of Fish and Game Code prohibit the take, possession, or destruction of birds, their nests or eggs.

4.9 **Jurisdictional Waters**

4.9.1 Corps Jurisdiction

Corps jurisdiction associated with the Study Area is limited to Drainage A and Drainage B. Corps jurisdiction associated with the Study Area totals 0.16 acre (817 linear feet), none of which consists of jurisdictional wetlands. The extent of Corps jurisdiction is depicted on Exhibit 9A. The jurisdictional delineation report is included as Appendix C.

4.9.2 Regional Board Jurisdiction

Regional Board jurisdictional is equal to Corps jurisdictional waters subject to regulation pursuant to Section 401 and 404 of the CWA and do not need to be addressed separately pursuant to Section 13260 of the CWC, the Porter-Cologne Act.

4.9.3 CDFW Jurisdiction

CDFW jurisdiction associated with the Study Area totals 0.16 acre (817 linear feet), none of which consists of riparian habitat. The extent of CDFW jurisdiction is depicted on Exhibit 9B.

4.10 MSHCP Riparian/Riverine Areas and Vernal Pools

Vegetation communities associated with riparian systems and vernal pools are depleted natural vegetation communities because, similar to coastal sage scrub, they have declined throughout Southern California during past decades. In addition, they support a large variety of special-status wildlife species. Most species associated with riparian/riverine are covered species under the MSHCP (under Section 6.1.2 of the Plan). The MSHCP has specific policies and procedures regarding the evaluation and conservation of riparian/riverine resources (including riparian vegetation) and vernal pools because it supports MSHCP covered species. Thus, the MSHCP classification of riparian/riverine includes both riparian (depleted natural vegetation communities) as well as ephemeral drainages that are natural in origin but may lack riparian vegetation.

The riparian/riverine jurisdiction in the Study Area is identical to that of CDFW jurisdiction, and totals 0.16 acre of riverine area, none of which consists of riparian habitat [Exhibit 10 – MSHCP Riverine Map].

No vernal or seasonal pools are present within the Study Area. As discussed above, no ponding was observed at the site during biological surveys, including those that occurred following periods of substantial rainfall. The site lacks the suitable topography (including localized depressions) to support prolonged inundation necessary to support fairy shrimp. The site slopes slightly from west to east, with the central portion of the site containing drainage features that convey flows from west to east. As a result of the sloping topography and drainage, there is no opportunity for water to pond at the site. Furthermore, the site does not contain any artificial depressional features, including tire tracks and stock ponds, that could support prolonged inundation. In addition, the site is mapped as containing sandy loam soils, which are generally

not associated with vernal pools. Observations of the soils at the site showed a lack of clay soil components. Lastly, no plants were observed at the site that are associated with vernal pools and similar habitats that experience prolonged inundation.

5.0 IMPACT ANALYSIS

The following discussion examines the potential impacts to plant and wildlife resources that would occur as a result of the proposed project. Impacts (or effects) can occur in two forms, direct and indirect. Direct impacts are considered to be those that involve the loss, modification or disturbance of plant communities, which in turn, directly affect the flora and fauna of those habitats. Direct impacts also include the destruction of individual plants or animals, which may also directly affect regional population numbers of a species or result in the physical isolation of populations thereby reducing genetic diversity and population stability.

Indirect impacts pertain to those impacts that result in a change to the physical environment, but which is not immediately related to a project. Indirect (or secondary) impacts are those that are reasonably foreseeable and caused by a project but occur at a different time or place. Indirect impacts can occur at the urban/wildland interface of projects, to biological resources located downstream from projects, and other offsite areas where the effects of the project may be experienced by plants and wildlife. Examples of indirect impacts include the effects of increases in ambient levels of noise or light; predation by domestic pets; competition with exotic plants and animals; introduction of toxics, including pesticides; and other human disturbances such as hiking, off-road vehicle use, unauthorized dumping, etc. Indirect impacts are often attributed to the subsequent day-to-day activities associated with project build-out, such as increased noise, the use of artificial light sources, and invasive ornamental plantings that may encroach into native areas. Indirect effects may be both short-term and long-term in their duration. These impacts are commonly referred to as "edge effects" and may result in a slow replacement of native plants by non-native invasive species, as well as changes in the behavioral patterns of wildlife and reduced wildlife diversity and abundance in habitats adjacent to project sites.

Cumulative impacts refer to two or more individual effects which, when considered together, are considerable or which compound or increase other environmental impacts. A cumulative impact can occur from multiple individual effects from the same project, or from several projects. The cumulative impact from several projects is the change in the environment resulting from the incremental impact of the project when added to other closely related past, present, and reasonably foreseeable probable future projects. Cumulative impacts can result from individually minor but collectively significant projects taking place over a period of time.

5.1 California Environmental Quality Act (CEQA)

5.1.1 Thresholds of Significance

Environmental impacts to biological resources are assessed using impact significance threshold criteria, which reflect the policy statement contained in CEQA, Section 21001(c) of the

California Public Resources Code. Accordingly, the State Legislature has established it to be the policy of the State of California:

"Prevent the elimination of fish or wildlife species due to man's activities, ensure that fish and wildlife populations do not drop below self-perpetuating levels, and preserve for future generations representations of all plant and animal communities..."

Determining whether a project may have a significant effect, or impact, plays a critical role in the CEQA process. According to CEQA, Section 15064.7 (Thresholds of Significance), each public agency is encouraged to develop and adopt (by ordinance, resolution, rule, or regulation) thresholds of significance that the agency uses in the determination of the significance of environmental effects. A threshold of significance is an identifiable quantitative, qualitative or performance level of a particular environmental effect, non-compliance with which means the effect will normally be determined to be significant by the agency and compliance with which means the effect normally will be determined to be less than significant. In the development of thresholds of significance for impacts to biological resources CEQA provides guidance primarily in Section 15065, Mandatory Findings of Significance, and the CEQA Guidelines, Appendix G, Environmental Checklist Form. Section 15065(a) states that a project may have a significant effect where:

"The project has the potential to substantially degrade the quality of the environment, substantially reduce the habitat of a fish or wildlife species, cause a fish or wildlife population to drop below self-sustaining levels, threaten to eliminate a plant or wildlife community, reduce the number or restrict the range of an endangered, rare, or threatened species, ..."

Therefore, for the purpose of this analysis, impacts to biological resources are considered potentially significant (before considering offsetting mitigation measures) if one or more of the following criteria discussed below would result from implementation of the proposed project.

5.1.2 Criteria for Determining Significance Pursuant to CEQA

Appendix G of the 2018 State CEQA guidelines indicate that a project may be deemed to have a significant effect on the environment if the project is likely to:

- a) Have a substantial adverse effect, either directly or through habitat modifications, on any species identified as a candidate, sensitive, or special status species in local or regional plans, policies, or regulations, or by the California Department of Fish and Game or U.S. Fish and Wildlife Service.
- b) Have a substantial adverse effect on any riparian habitat or other sensitive natural community identified in local or regional plans, policies, regulations or by the California Department of Fish and Game or U.S. Fish and Wildlife Service.

- c) Have a substantial adverse effect on state or federally protected wetlands (including, but not limited to, marsh, vernal pool, coastal, etc.) through direct removal, filling, hydrological interruption, or other means.
- d) Interfere substantially with the movement of any native resident or migratory fish or wildlife species or with established native resident or migratory wildlife corridors, or impede the use of native wildlife nursery sites.
- e) Conflict with any local policies or ordinances protecting biological resources, such as a tree preservation policy or ordinance.
- f) Conflict with the provisions of an adopted Habitat Conservation Plan, Natural Community Conservation Plan, or other approved local, regional, or state habitat conservation plan.

5.2 **Special-Status Species**

Appendix G(a) of the CEQA guidelines asks if a project is likely to "have a substantial adverse effect, either directly or through habitat modifications, on any species identified as a candidate, sensitive, or special status species in local or regional plans, policies, or regulations, or by the California Department of Fish and Game or U.S. Fish and Wildlife Service."

5.2.1 Special-Status Plants

The proposed Project will result in the loss of one special-status plant: smooth tarplant.

Smooth tarplant (*Centromadia pungens* ssp. *laevis*) – Two smooth tarplant individuals were detected within the Study Area during GLA's biological surveys. Smooth tarplant is designated as a CRPR 1B.1 species but is not a state or federal listed species. The Study Area is not within the CAPSSA, including for smooth tarplant. As such, impacts to smooth tarplant are covered by the MSHCP without any avoidance or mitigation requirements. Impacts to just two tarplant individuals would not be considered as a substantial adverse impact under CEQA, although due the below-normal rainfall for the 2021-2022 rainfall season, the tarplant population at the Study Area would presumably be larger in relatively wetter years. Regardless, any potentially significant impacts would be reduced below significance with the coverage afforded by the MSHCP.

5.2.2 Special-Status Animals

Impacts to Listed Species

The proposed Project will remove habitat with the potential to support two listed species, SKR (Federal Threatened and State Threatened), and Swainson's hawk (State Threatened).

SKR. An estimated 12.52 acres of potential habitat for SKR occurs within the Study Area. No potential SKR burrows or evidence of occupation (including burrows, scat, tail drags, or dust

baths) were detected on the Study Area, however, there is low potential for SKR. Impacts to SKR occupied habitat could be a potentially significant impact under CEQA; however, the proposed Study Area occurs within the SKR Fee Assessment Area of the SKR HCP. Any impacts to the SKR would be covered under the SKR HCP with payment of the fee, which also would reduce any significant impacts to a less than significant level.

Swainson's Hawk. Development of the proposed Project would remove 18.77 acres of potential foraging habitat for migrating Swainson's hawks during spring/fall and winter. Although this species is listed as Threatened by the state of California, CESA does not protect migrant habitat unless the habitat supports breeding/nesting, thus protection under CESA would not be triggered by the Project. Furthermore, the loss of the limited amount of potential foraging habitat would not be a significant impact under CEQA. Regardless, as Swainson's hawk is a MSHCP Covered Species, any loss of habitat by the Project would be covered through compliance with the MSHCP including the payment of MSHCP development fees.

Impacts to Non-Listed Species

In addition to the listed species discussed above, the proposed Project would remove habitat with the potential to support the following non-listed species that are MSHCP Covered Species: 1) Birds: burrowing owl, loggerhead shrike, and white-tailed kite; and 2) Mammals: Los Angeles pocket mouse, and northwestern San Diego pocket mouse.

Burrowing Owl. Burrowing owls were confirmed absent during focused surveys conducted by GLA in 2022. However, pursuant to the 2006 MSHCP Burrowing Owl Survey Instructions, preconstruction owl surveys must be performed no more than 30 days prior to disturbance. If burrowing owls are detected during pre-construction surveys, then owls must be relocated from the site outside of the breeding season following accepted protocols, and subject to the approval of the Regional Conservation Authority (RCA), CDFW, and USFWS.

Other Non-Listed Species. The loss of habitat with the potential to support the loggerhead shrike (foraging role only), white-tailed kite, Los Angeles pocket mouse, and northwestern San Diego pocket mouse, would be less than significant under CEQA. This is based on the limited amount of potential habitat to be affected relative to the range of each species. Regardless, as these species are designated as MSHCP Covered Species, the loss of habitat would be covered through compliance with the MSHCP, including the payment of MSHCP development fees.

5.3 Sensitive Vegetation Communities

Appendix G(b) of the CEQA guidelines asks if a project is likely to "have a substantial adverse effect on any riparian habitat or other sensitive natural community identified in local or regional plans, policies, regulations or by the California Department of Fish and Game or U.S. Fish and Wildlife Service."

The proposed Project would permanently impact approximately 19.14 acres (18.32 acres onsite, 0.82 acres offsite) of lands through grading, including areas of remedial grading that will not be restored to pre-project conditions. Permanent impacts include approximately 0.38 acre of

developed areas, 6.24 acres of disturbed areas, 11.69 acres of disturbed non-native grassland, and 0.83 acre of disturbed ruderal areas. Table 5-1 and Table 5-2 provide a summary of impacts to vegetation/land use types.

Table 5-1. Summary of Onsite Vegetation/Land Use Impacts

VEGETATION/LAND USE TYPE	ONSITE IMPACT (acres)
Developed	0.13
Disturbed	5.67
Disturbed Non-Native Grassland	11.69
Disturbed Ruderal	0.83
Total	18.32

Table 5-2. Summary of Offsite Vegetation/Land Use Impacts

VEGETATION/LAND USE TYPE	OFFSITE IMPACT (acres)
Developed	0.25
Disturbed	0.57
Disturbed Non-Native Grassland	0
Disturbed Ruderal	0
Total	0.82

5.4 Wetlands

Appendix G(c) of the CEQA guidelines asks if a project is likely to "have a substantial adverse effect on state or federally protected wetlands (including, but not limited to, marsh, vernal pool, coastal, etc.) through direct removal, filling, hydrological interruption, or other means".

The Study Area does not contain any state or federally protected wetlands.

5.5 Wildlife Movement and Native Wildlife Nursery Sites

Appendix G(d) of the State CEQA guidelines asks if a project is likely to "interfere substantially with the movement of any native resident or migratory fish or wildlife species or with established native resident or migratory wildlife corridors or impede the use of native wildlife nursery sites."

The Study Area lacks migratory wildlife corridors/linkages and wildlife nursery sites. Therefore, the proposed Project would not interfere or impact (1) the movement of native resident or migratory fish or wildlife species or (2) established native resident or migratory wildlife corridors, or (3) impede the use of native wildlife nursery sites.

The project has the potential to impact active bird nests if vegetation is removed during the nesting season (February 1 to September 15). Impacts to nesting birds are prohibited by the MBTA and California Fish and Game Code.

Although impacts to native birds are prohibited by MBTA and similar provisions of California Fish and Game Code, impacts to native birds by the proposed Project would not be a significant impact under CEQA. The native birds with potential to nest on the Study Area would be those that are extremely common to the region and highly adapted to human landscapes (e.g., house finch, killdeer). The number of individuals potentially affected by the Project would not significantly affect regional or local populations of such species. A measure is identified in Section 6.0 of this report to avoid impacts to nesting birds.

Local Policies or Ordinances

Appendix G(e) of the State CEQA guidelines asks if a project is likely to "conflict with any local policies or ordinances protecting biological resources, such as a tree preservation policy or ordinance."

The Project will not conflict with any local policies or ordinances protecting biological resources.

5.7 Habitat Conservation Plans

Appendix G(f) of the State CEQA guidelines asks if a project is likely to "conflict with the provisions of an adopted Habitat Conservation Plan, Natural Community Conservation Plan, or other approved local, regional, or state habitat conservation plan."

As discussed throughout this report, the Project is within the Western Riverside County MSHCP. Section 7.0 of this report analyzes compliance of the Project with the Reserve Assembly and species/habitat requirements of the MSHCP. Through compliance with the applicable requirements, the Project will not conflict with the provisions of the MSHCP.

5.8 **Jurisdictional Waters**

Implementation of the proposed Project would permanently impact 0.16 acre (817 linear feet of ephemeral streambed) of potential federal jurisdiction and 0.16 acre (817 linear feet of nonriparian streambed) of potential non-riparian state jurisdiction, none of which consists of jurisdictional wetlands or riparian habitat. All of Drainage A and Drainage B would be permanently removed by the Project [Exhibit 9A and 9B]. These features do not support riparian vegetation (herbaceous or woody) and would support water flow only during and shortly after rainfall. These features do not provide habitat to plant or wildlife species beyond what the adjacent uplands provide. Although removal of these features trigger CWA Sections 401 and 404 and Fish and Game Code Section 1602 permitting/authorizations, the removal of 0.16 acre of federal waters and 0.16 acre of state waters, consisting of shallow, ephemeral drainages would not significantly impact water resources or associated biological resources in the vicinity or at a regional level. As such, the proposed impact would be less than significant without mitigation incorporated under CEQA. Regardless of the need for mitigation pursuant to CEQA, the loss of jurisdictional waters will require mitigation in order to obtain permits from the Corps, Regional Board and CDFW. Mitigation for impacts to jurisdictional waters is discussed below in Section 6.0.

5.9 MSHCP Riparian/Riverine Areas

Pursuant to Volume I, Section 6.1.2 of the MSHCP, projects must consider alternatives providing for 100 percent avoidance of riparian/riverine areas. If avoidance is infeasible, then mitigation must be provided for the unavoidable impacts and a Determination of Biologically Equivalent or Superior Preservation (DBESP) is required.

The Project would permanently remove 0.16 acre of riverine resources that are shallow ephemeral features that do not provide habitat for plants and animals beyond that of the adjacent uplands [Exhibit 10]. No riparian vegetation is present (herbaceous or woody). As discussed in Section 5.8 above, the removal of these drainages poses a less than significant impact to water and biological resources, with mitigation incorporated. However, the unavoidable impacts to MSHCP riverine resources will require the approval of a DBESP, including mitigation, which is addressed below in Section 6.0 and 7.0 of this report.

5.10 Indirect Impacts to Biological Resources

In the context of biological resources, indirect effects are those effects associated with developing areas adjacent to adjacent native open space. Projects located in the MSHCP that are adjacent to the MSHCP Conservation Area are required to implement measures pursuant to the MSHCP Urban/Wildlands Interface Guidelines (*Volume I, Section 6.1.4* of the MSHCP). These guidelines are intended to address indirect effects associated with locating projects (particularly development) in proximity to the MSHCP Conservation Area. However, because the Project is not located adjacent to the MSHCP Conservation Area, the Urban/Wildland Interface Guidelines do not apply to the Project.

5.11 <u>Cumulative Impacts to Biological Resources</u>

Cumulative impacts are defined as the direct and indirect effects of a proposed project which, when considered alone, would not be deemed a substantial impact, but when considered in addition to the impacts of related projects in the area, would be considered potentially significant. "Related projects" refers to past, present, and reasonably foreseeable probable future projects, which would have similar impacts to the proposed project.

Anticipated cumulative impacts are addressed by the MSHCP, which, as currently adopted, addresses 146 "Covered Species" that represent a broad range of habitats and geographical areas within Western Riverside County, including threatened and endangered species and regionally-or locally sensitive species that have specific habitat requirements and conservation and management needs. The MSHCP addresses biological impacts for take of Covered Species within the MSHCP area. Impacts to Covered Species and establishment and implementation of a regional conservation strategy and other measures included in the MSHCP are intended to address the federal, state, and local mitigation requirements for these species and their habitats. Specifically, Section 4.4 of the MSHCP states that:

The MSHCP was specifically designed to cover a large geographical area so that it would protect numerous endangered species and habitats throughout the region. It is the projected

cumulative effect of future development that has required the preparation and implementation of the MSHCP to protect multiple habitats and multiple endangered species.

Of the biological resources present (or potentially present), the proposed Project might cause potentially significant impacts to SKR, if present. As such, the Project could contribute to cumulatively significant impacts to SKR when compared with other local projects in the region. Regardless, the SKR is a covered species under the SKR HCP. Consistency with the HCP would mitigate any potential cumulative impacts under CEQA.

The proposed Project would remove potential low-quality habitat for loggerhead shrike (foraging role only), Swainson's hawk (foraging role only), and white-tailed kite (foraging role only). The Study Area is not expected to provide valuable habitat for any of these species due to the disturbed nature of the site. Given the low number of individuals potentially affected, the MSHCP Covered status of each species, and the small amount of potential habitat proposed for removal, the Project would not make a cumulatively considerable contribution to the regional decline of these species.

6.0 MITIGATION OR AVOIDANCE MEASURES

The following discussion provides project-specific mitigation or avoidance measures for actual or potential impacts to special-status resources.

6.1 Burrowing Owl

The Study Area contains suitable habitat for burrowing owls; however, burrowing owls were not detected onsite during focused surveys. MSHCP Objective 6 for burrowing owls requires preconstruction surveys prior to site grading. As such, the following measure is recommended to avoid direct impacts to burrowing owls and to ensure consistency with the MSHCP.

• **Pre-Construction Survey.** A 30-day pre-construction survey for burrowing owls is required prior to future ground-disturbing activities (e.g., vegetation clearing, clearing and grubbing, tree removal, site watering, equipment staging, etc.) to ensure that no owls have colonized the site in the days or weeks preceding the ground-disturbing activities. If burrowing owls have colonized the Project site prior to the initiation of ground-disturbing activities, the project proponent will immediately inform the Regional Conservation Authority (RCA) and the Wildlife Agencies and will need to coordinate in the future with the RCA and the Wildlife Agencies, including the possibility of preparing a Burrowing Owl Protection and Relocation Plan, prior to initiating ground disturbance. If ground-disturbing activities occur, but the site is left undisturbed for more than 30 days, a preconstruction survey will again be necessary to ensure that burrowing owl have not colonized the site since it was last disturbed. If burrowing owls are found, the same coordination described above will be necessary.

Nesting Birds

The Study Area contains vegetation with the potential to support native nesting birds. As discussed above, the California Fish and Game Code prohibits mortality of native birds, including eggs. The following measure is recommended to avoid mortality to nesting birds. Potential impacts to native birds were not considered a biologically significant impact under CEQA, however to comply with state law, the following is recommended:

• As feasible, vegetation clearing should be conducted outside of the nesting season, which is generally identified as February 1 through September 15. If avoidance of the nesting season is not feasible, then a qualified biologist shall conduct a nesting bird survey within three days prior to any disturbance of the site, including disking, demolition activities, and grading. If active nests are identified, the biologist shall establish suitable buffers around the nests, and the buffer areas shall be avoided until the nests are no longer occupied and the juvenile birds can survive independently from the nests.

6.3 Jurisdictional Waters/MSHCP Riverine Areas

Disturbances within the Study Area, as proposed, will result in permanent impact to 0.16 acre of Corps/Regional Board jurisdiction, none of which consists of jurisdictional wetlands, and 0.16 acre of CDFW/MSHCP Riverine jurisdiction, none of which consists of vegetated riparian habitat. A total of 817 linear feet of ephemeral streambed will be permanently disturbed.

Based on the overall impact to Corps/Regional Board and CDFW/MSHCP Riverine jurisdiction resulting from the proposed permanent fill of ephemeral streambed, the following is recommended to comply with state law:

• The Project Proponent shall compensate for permanent impact to 0.16 acre of Corps/Regional Board jurisdiction and 0.16 acre of CDFW/MSHCP Riverine jurisdiction at a minimum 1:1 mitigation-to-impact ratio through the purchase of rehabilitation, reestablishment, and/or establishment mitigation credits the Riverpark Mitigation Bank. If mitigation is not available at the Riverpark Mitigation Bank, mitigation credits shall be purchased through the Inland Empire Resource Conservation District (IERCD). The mitigation receipt from this fee payment will be provided to the Lead Agency prior to permanent disturbance to the drainage features on site.

7.0 MSHCP CONSISTENCY ANALYSIS

The purpose of this section is to provide an analysis of the proposed Project with respect to compliance with biological aspects of the Western Riverside County MSHCP. Specifically, this analysis evaluates the proposed Project with respect to the Project's consistency with MSHCP Reserve assembly requirements, *Section 6.1.2* (Protection of Species Associated with Riparian/Riverine Areas and Vernal Pools), *Section 6.1.3* (Protection of Narrow Endemic Plant Species), *Section 6.1.4* (Guidelines Pertaining to the Urban/Wildlands Interface), and *Section 6.3.2* (Additional Survey Needs and Procedures).

7.1 <u>Project Relationship to Reserve Assembly</u>

The Project is located within the Mead Valley Area Plan of the MSHCP; but is not located within the MSHCP Criteria Area [Exhibit 4 – MSHCP Overlay]. As such, the proposed Project has not been identified by the MSHCP for Reserve Assembly and is not subject to the HANS process or the JPR process.

7.2 Protection of Species Associated with Riparian/Riverine Areas and Vernal Pools

As discussed in Section 5.9 of this report, the proposed Project will permanently impact 0.16 acre of MSHCP riverine areas. As such, a DBESP is required, pursuant to *Volume I, Section 6.1.2* of the MSHCP.

7.3 Protection of Narrow Endemic Plants

Volume I, Section 6.1.3 of the MSHCP requires that within identified Narrow Endemic Plant Species Survey Areas (NEPSSA), site-specific focused surveys for Narrow Endemic Plants Species will be required for all public and private projects where appropriate soils and habitat are present. The proposed Project does not occur within the NEPSSA. As such, focused surveys are not required by the MSHCP for NEPSSA species, and the proposed Project is consistent with *Volume I, Section 6.1.3* of the MSHCP.

7.4 Guidelines Pertaining to the Urban/Wildland Interface

The MSHCP Urban/Wildland Interface Guidelines are intended to address indirect effects associated with locating development in proximity to the MSHCP Conservation Area. As the MSHCP Conservation Area is assembled, development is expected to occur adjacent to the Conservation Area. Future development in proximity to the MSHCP Conservation Area may result in edge effects with the potential to adversely affect biological resources within the Conservation Area. To minimize such edge effects, the guidelines shall be implemented in conjunction with review of individual public and private development projects in proximity to the MSHCP Conservation Area and address the following:

- Drainage;
- Toxics;
- Lighting;
- Noise;
- Invasive species;
- Barriers;
- Grading/Land Development.

As discussed in Section 5.0 of this report, the Study Area is not adjacent to the MSHCP Conservation Area, and therefore the Urban/Wildland Interface Guidelines do not apply to the Project.

7.5 Additional Survey Needs and Procedures

Volume I, Section 6.3.2 of the MSHCP identifies that in addition to the Narrow Endemic Plant Species addressed in Section 6.1.3 of the MSHCP, additional surveys may be needed for other certain plant and animal species in conjunction with MSHCP implementation in order to achieve full coverage for these species. Within areas of suitable habitat, focused surveys are required if a project site occurs within a designated CAPSSA, or special animal species survey area (i.e., burrowing owl, amphibians, and mammals). The proposed Project site does not occur within the amphibian or mammal survey areas, or within the CAPSSA, but is within the burrowing owl survey area. Focused burrowing owl surveys were conducted for the proposed Study Area, and no burrowing owls were detected. As indicated in Section 6.0 of this report, pre-construction burrowing owl surveys will occur within the 30 days of site disturbance in conjunction with MSHCP requirements. The proposed Project will be consistent with MSHCP Volume I, Section 6.3.2.

7.6 Conclusion of MSHCP Consistency

As outlined above, the proposed Project will be consistent with the biological requirements of the MSHCP; specifically pertaining to the Project's relationship to reserve assembly, *Section 6.1.2* (Protection of Species Associated with Riparian/Riverine Areas and Vernal Pools), *Section 6.1.3* (Protection of Narrow Endemic Plant Species), *Section 6.1.4* (Guidelines Pertaining to the Urban/Wildlands Interface), and *Section 6.3.2* (Additional Survey Needs and Procedures).

8.0 REFERENCES

- Baldwin, B.G., D.H. Goldman, D.J. Keil, R. Patterson, T.J. Rosatti, and D.H. Wilken. 2012. The Jepson Manual: Vascular Plants of California, Second Edition. University of California Press. 1,568 pp.
- Bleich, V.C. 1977. Dipodomys stephensi. Mammalian Species 73:1-3.
- Bleich, V.C. and O.A. Schwartz. 1974. Western range extension of Stephens' kangaroo rat (*Dipodomys stephensi*), a threatened species. California Department of Fish and Game 60:208-210
- Brown, L., and D. Amadon. 1968. Eagles, hawks and falcons of the world. 2 Vols. Country Life Books, London. 945pp.
- Brylski, P., L. Barkley, B. McKernan, S.J. Montgomery, R. Minnich, and M. Price. 1993. Proceedings of the Biology and Management of Rodents in Southern California Symposium. San Bernardino County Museum, Redlands, California, June 26, 1993. Presented by the Southern California Chapter of the Wildlife Society.
- California Department of Fish and Wildlife. 2016. Complete List of Amphibian, Reptile, Bird and Mammal Species in California.
- California Department of Fish and Wildlife. 2021. California Natural Community List. California Natural Resources Agency, August 18, 2021.
- California Department of Fish and Wildlife. 2018. Protocols for Surveying and Evaluating Impacts to Special Status Native Plant Populations and Sensitive Natural Communities. State of California, Natural Resources Agency, Department of Fish and Wildlife. March 20, 2018.
- California Department of Fish and Wildlife. 2022. Special Animals List. State of California Natural Resources Agency, April 2022.
- California Department of Fish and Wildlife. 2022. State and Federally Listed Endangered and Threatened Animals of California. State of California Natural Resources Agency. Sacramento, California. April 2022.
- California Invasive Plant Council. Cal-IPC Inventory. Accessed March 7, 2022. https://www.cal-ipc.org/plants/inventory/.http://cal-ipc.org/paf/.
- California Native Plant Society. 2001. Inventory of Rare and Endangered Plants of California (sixth edition). Rare Plant Scientific Advisory Committee, David P. Tibor, Convening Editor. California Native Plant Society. Sacramento, CA. x + 388pp.

- California Native Plant Society, Rare Plant Program. 2022. Inventory of Rare and Endangered Plants of California (online edition, v9-01 1.5). Accessed March 7, 2022. http://www.rareplants.cnps.org.
- California Natural Diversity Database (CNDDB). 2022. RareFind 5. Records of occurrence for USGS 7.5-minute quadrangle maps: Alberhill, Lake Elsinore, Lake Mathews, Perris, Riverside East, Riverside West, Romoland, Steele Peak, and Sunnymead. California Department of Fish and Wildlife, State of California Natural Resources Agency. Sacramento, California. Accessed March 7, 2022. https://wildlife.ca.gov/Data/CNDDB/Maps-and-Data.
- Chesser, R.T. et al. 2022. Check-list of North American Birds (online). American Ornithological Society. Accessed March 7, 2022. http://checklist.americanornithology.org/taxa.
- Collins, Joseph T. and Travis W. Taggart. 2009. Standard Common and Current Scientific Names for North American Amphibians, Turtles, Reptiles, and Crocodilians, Sixth Edition. Publication of The Center for North American Herpetology, Lawrence, Kansas. iv+44p.
- Dudek & Associates. 2003. Western Riverside County Multiple Species Habitat Conservation Plan. Volumes 1 5. Prepared for the Transportation and Land Management Agency, County of Riverside, California as part of the Riverside County Integrated Project. https://www.rctlma.org/Portals/0/mshcp/index.html.
- Dunk, J. R. 1995. White-tailed kite (*Elanus leucurus*). *In* The Birds of North America, No. 178 (A. Poole and F. Gill, eds.). The Academy of Natural Sciences, Philadelphia, and The American Ornithologists' Union, Washington, D.C.
- Garrett, K. and J. Dunn. 1981. Birds of Southern California: Status and Distribution. Los Angeles Audubon Society. 407 pp.
- Grinnell, J. 1933. Review of the recent mammal fauna of California. University of California Publications in Zoology 40:1-124.
- Haug, E. A., B. A. Millsap, and M. S. Martell. 1993. Burrowing Owl (*Speotyto cunicularia*). In The Birds of North America, No. 130 (A. Poole and F. Gill, Eds.). Philadelphia: The Academy of Natural Sciences; Washington, D.C.: The American Ornithologists' Union.
- Holland, R. F. 1986. Preliminary Descriptions of the Terrestrial Natural Communities of California. Nongame-Heritage Program, California Department of Fish and Wildlife.
- Jameson, E.W. Jr. and H.J. Peters. 1988. *California Mammals*. University of California Berkeley Press. 403 pp.
- Lackey, J.A. 1967. Biosystematics of *heermanni* group kangaroo rats in southern California. Transactions of the San Diego Society of Natural History 14:313-344.

- Munz, P.A. 1974. A Flora of Southern California. University of California Press. 1,086 pp.
- Nelson, J. 1984. Rare plant survey guidelines. In: Inventory of Rare and Endangered Vascular Plants of California. J. Smith and R. York (eds.). Special Publication No. 1. California Native Plant Society.
- National Resources Conservation Service. 2022. Soil Survey Staff, United States Department of Agriculture. Web Soil Survey. Accessed March 7, 2022. https://websoilsurvey.sc.egov.usda.gov/.
- O'Farrell, M.J. 1990. Stephens' kangaroo rat: natural history, distribution, and current status. In P.J. Bryant and J. Remington (eds.) Memoirs of the Natural History Foundation of Orange County 3:77-84.
- Patten, M.A., S. J. Myers, C. McGaugh, and J.R. Easton. ca 1992. Los Angeles pocket mouse (*Perognathus longimembris brevinasus*). Unpublished report by Tierra Madre Consultants, Riverside, California.
- Riverside County Habitat Conservation Agency. 1996. Habitat Conservation Plan for the Stephens' Kangaroo Rat in Western Riverside County, California.
- Sawyer, J.O, T. Keeler-Wolf, and J.M. Evens. 2009. A Manual of California Vegetation. Second Edition. California Native Plant Society Press. Sacramento, California. 1,300 pp.
- Sogge, M.K., Ahlers, D., and Sferra, S.J. 2010. A Natural History Summary and Survey Protocol for the Southwestern Willow Flycatcher. U.S Geological Survey Techniques and Methods 2A-10
- Stebbins, R. C. 1954. Amphibians and Reptiles of Western North America. McGraw-Hill, New York. 536pp.
- Stebbins, R.C. 1985. A Field Guide to Western Reptiles and Amphibians, 2nd ed. Houghton Mifflin Co., Boston, Massachusetts.
- Thomas, S.R. 1973. Stephens' kangaroo rat survey. California Department of Fish and Game, Special Wildlife Investigation, Job II-5.6 (final report), 10 pp.
- Unitt, P. 1984. The birds of San Diego County. San Diego Society of Natural History: Memoir 13, San Diego, California. 276pp.
- U.S. Fish and Wildlife Service. 2000. Guidelines for Conducting and Reporting Botanical Inventories for Federally Listed, Proposed and Candidate Plants. Sacramento, CA: U.S. Fish and Wildlife Service. Unpublished memorandum; January 2000.
- U.S Fish and Wildlife Service. 2001. Least Bell's Vireo Survey Guidelines. January 19, 2001

Western Riverside County Regional Conservation Authority. 2006. Burrowing Owl Survey Instructions for the Western Riverside County Multiple Species Habitat Conservation Plan Area. March 29, 2006. https://www.wrc-rca.org/species/survey_protocols/burrowing_owl_survey_instructions.pdf

Yosef, R. 1996. Loggerhead shrike (*Lanius ludovicianus*). *In* The Birds of North America, No. 231 (A. Poole and F. Gill, eds.). The Academy of Natural Sciences, Philadelphia, and The American Ornithologists' Union, Washington, D.C.

9.0 CERTIFICATION

I hereby certify that the statements furnished above and in the attached exhibits present data and information required for this biological evaluation, and that the facts, statements, and information presented are true and correct to the best of my knowledge and belief.

Signed: Date: December 20, 2022

p:0849-68b.biotech.docx



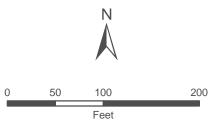


Project Site - 19.03 ac.

On-Site Impacts - 18.32 ac.

Off-Site Impacts - 0.82 ac.


On-Site Not Impacted - 0.71 ac.



BUILDING 13 AT THE MAJESTIC FREEWAY BUSINESS CENTER PROJECT

Site Plan Map

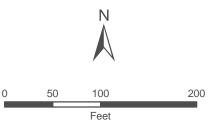








Burrowing Owl Survey Area

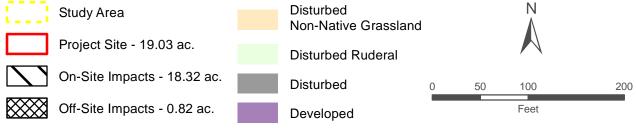


BUILDING 13 AT THE MAJESTIC FREEWAY BUSINESS CENTER PROJECT

Site Plan Map







BUILDING 13 AT THE MAJESTIC FREEWAY BUSINESS CENTER PROJECT

Vegetation Map



GLENN LUKOS ASSOCIATES



Photograph 1: View from northeast corner of the Project Site looking southwest showing disturbed area in the foreground, disturbed ruderal in the middlegound, and disturbed non-native grassland in the background.



Photograph 2: View from northwest corner of Project Site looking east showing disturbed area.

Site Photographs

Exhibit 6 – Page 2





Photograph 3: View from southeast corner of the Project Site looking northeast showing disturbed area in the foreground and disturbed nonnative grassland in the background.



Photograph 4: View from southeast corner of the Project Site looking west showing disturbed area in the foreground and disturbed non-native grassland in the background.

Site Photographs






500' Visual Survey Area

Transect

0 100 200 400 Feet BUILDING 13 AT THE
MAJESTIC FREEWAY
BUSINESS CENTER PROJECT

Burrowing Owl Survey Area Map





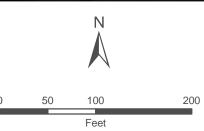


Arlington fine sandy loam, deep, 2 to 8 percent slopes

GyC2

Greenfield sandy loam, 2 to 8 percent slopes, eroded

Hanford coarse sandy loam, 2 to 8 percent slopes



1 inch = 100 feet



Soils Map









Project Site - 19.03 ac.



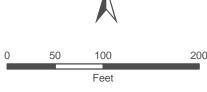
On-Site Impacts - 18.32 ac. Off-Site Impacts - 0.82 ac.



On-Site Not Impacted - 0.71 ac.

Potential Corps Non-Wetland Waters of the U.S./ RWQCB Non-Wetland Waters of the State





200

Corps/RWQCB Jurisdictional Delineation Map







Project Site - 19.03 ac.

On-Site Impacts - 18.32 ac.

Off-Site Impacts - 0.82 ac.

On-Site Not Impacted - 0.71 ac.

CDFW Non-Riparian Stream Width in Feet # Photo Location 50 100

BUILDING 13 AT THE MAJESTIC FREEWAY BUSINESS CENTER PROJECT

CDFW Jurisdictional Delineation Map

GLENN LUKOS ASSOCIATES



Feet

200





Study Area



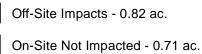
Photo Location

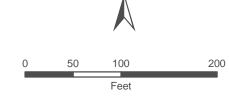


On-Site Impacts - 18.32 ac.

Project Site - 19.03 ac.







BUILDING 13 AT THE MAJESTIC FREEWAY BUSINESS CENTER PROJECT

MSHCP Riverine Map





FLORAL COMPENDIUM

The floral compendium lists all species identified during floristic level/focused plant surveys conducted for the Project site. Scientific names follow Baldwin et al. (2012). Common plant names are taken from Baldwin et al. (2012), Munz (1974), and Roberts et al (2004) and Roberts (2008). An asterisk (*) denotes a non-native species.

SCIENTIFIC NAME

MAGNOLIOPHYTA

MONOCOTYLEDONS

CYPERACEAE

Cyperus eragrostis

POACEAE

- * Avena barbata
- * Bromus diandrus
- * Bromus madritensis subsp. rubens
- * Hordeum murinum
- * Cynodon dactylon

EUDICOTYLEDONS

AMARANTHACEAE

* Salsola tragus

ASTERACEAE

Artemisia dracunculus

- * Centaurea solstitialis
 - Centromadia pungens ssp. laevis Corethrogyne filaginifolia

Deinandra fasciculata

Helianthus annuus

- * Lactuca serriola
 - Lasthenia californica
 - Lessingia glandulifera
- * Oncosiphon piluliferum

BORAGINACEAE

Amsinckia menziesii var. intermedia Cryptantha intermedia Pectocarya linearis Plagiobothrys nothofulvus

COMMON NAME

FLOWERING PLANTS

MONOCOTS

Sedge Family

Tall cyperus

Grass Family

slender wild oat

ripgut brome

red brome

foxtail barley

Bermuda grass

EUDICOTS

Amaranth Family

Russian-thistle

Sunflower Family

tarragon

yellow starthistle

smooth tarplant

common sand aster

fascicled tarweed

common sunflower

prickly lettuce

coastal goldfields

valley vinegar weed

stink-net

Borage Family

common fiddleneck common cryptantha

slender pectocarya

rusty haired popcorn-flower

BRASSICACEAE

- * Hirschfeldia incana
- * Raphanus sativus
- * Sisymbrium irio

EUPHORBIACEAE

Euphorbia polycarpa

FABACEAE

Lupinus bicolor

- * Medicago polymorpha
- * Vicia sativa

GERANIACEAE

* Erodium cicutarium

MYRTACEAE

* Eucalyptus globulus

SOLANACEAE

Datura stramonium

* Solanum elaeagnifolium

Mustard Family

summer mustard wild radish London rocket

Spurge Family

smallseed sandmat

Legume Family

miniature lupine California burclover common vetch

Geranium Family

red-stemmed filaree

Myrtle Family

blue gum

Nightshade Family

Jimson weed silverleaf nightshade

APPENDIX B FAUNAL COMPENDIUM

The faunal compendium lists species that were either observed within or adjacent to the Study Area (denoted by a '*'), or that have some potential to occur within or adjacent to the Study Area (denoted by a '+'). Taxonomy and common names are taken from the California Wildlife Habitat Relationships System (CDFW 2016); American Ornitological Society (Chesser et al. 2022) and CDFW (2016) for birds; Stebbins (1985), Collins (1990), Jones et al. (1992), and CDFW (2016) for reptiles and amphibians; and CDFW (2016) for mammals.

REPTILIA

PHRYNOSOMATIDAE

Uta stansburiana Sceloporus occidentalis

AVES

ACCIPITRIDAE

Buteo jamaicensis

COLUMBIDAE

* Columba livia

TYRANNIDAE

Sayornis saya

CORVIDAE

Corvus brachyrhynchos

ALAUDIDAE

Eremophila alpestris

EMBERIZIDAE

Passerculus sandwichensis

ICTERIDAE

Sturnella neglecta

FRINGILLIDAE

Haemorhous mexicanus

REPTILES

Phrynosomatid Lizards

common side-blotched lizard western fence lizard

BIRDS

Hawks and Old World Vultures

red-tailed hawk

Pigeons And doves

rock pigeon

Tyrant Flycatchers

Say's phoebe

Crows and Jays

American crow

Larks

horned lark

Emberizids

savannah sparrow

Blackbirds

western meadowlark

Fringilline and Cardueline Finches and

Allies

house finch

HIRUNDINIDAE

Petrochelidon pyrrhonota

PASSERELLIDAE

Zonotrichia leucophrys

MAMMALIA

SCIURIDAE

Otospermophilus beecheyi

CANIDAE

Canis latrans

Swallows

cliff swallow

New World Sparrows

white-crowned sparrow

MAMMALS

Squirrels, Chipmunks, and Marmots

California ground squirrel

Foxes, Wolves, and Allies

coyote



December 14, 2022

Jerrica Harding **T&B Planning** 3665 Ruffin Road, Suite 208 San Diego, California 92123

SUBJECT: Jurisdictional Delineation for the Building 13 at the Majestic Freeway Business

Center Project, a 19.85-Acre Study Area Located in Unincorporated Mead Valley,

Riverside County, California

Dear Ms. Harding:

This letter report summarizes our preliminary findings of U.S. Army Corps of Engineers (Corps), Regional Water Quality Control Board (Regional Board), and California Department of Fish and Wildlife (CDFW) jurisdiction for the Building 13 at the Majestic Freeway Business Center Project (Project site) located in unincorporated Mead Valley, Riverside County, California [Exhibit 1 – Regional Map].¹

The Project site comprises approximately 19.03 acres and contains no blue line streams as depicted on the U.S. Geological Survey (USGS) topographic map Steele Peak, California, California [Exhibit 2 – Vicinity Map]. The Project site is located at latitude at 33.846531 and longitude -117.258298, within Section 1 of Township 4 South and Range 4 West. The Project site is generally bounded by Perry Street to the north, Martin Street to the south, Harvill Avenue to the east, and Seaton Avenue to the west and is comprised of Assessor's Parcel Numbers: 314-130-015, 314-130-023, 314-130-024, 314-130-026, and 314-1300-27.

For this report, the term "Project site" is defined as the limits of the property owned by the Applicant and equals 19.03 acres. The total "Study Area" equals 19.85 and is defined as all areas within the Project site and offsite [Exhibit 3 – Study Area Map].

On August 16, 2022, regulatory specialists of Glenn Lukos Associates, Inc. (GLA) examined the Study Area to determine the presence and limits of (1) Corps jurisdiction pursuant to Section 404 of the Clean Water Act (CWA), (2) Regional Board jurisdiction pursuant to Section 401 of the

¹ This report presents our best effort at estimating the subject jurisdictional boundaries using the most up-to-date regulations and written policy and guidance from the regulatory agencies. Only the regulatory agencies can make a final determination of jurisdictional boundaries.

CWA and Section 13260 of the California Water Code (CWC), and (3) CDFW jurisdiction pursuant to Division 2, Chapter 6, Section 1600 of the Fish and Game Code. Enclosed are two 100-scale maps [Exhibits 4A and 4B] that depict the areas of potential Corps/Regional Board and CDFW jurisdiction. Photographs to document the topography, vegetative communities, and general widths of the identified features are provided as Exhibit 5, and a map depicting the soils is provided as Exhibit 6.

Potential Corps/Regional Board jurisdiction within the Study Area totals 0.16 acre, none of which consists of jurisdictional wetlands. A total of 817 linear feet of ephemeral drainage is present.

Potential CDFW jurisdiction within the Study Area totals approximately 0.16 acre, none of which consists of riparian habitat. A total of 817 linear feet of ephemeral drainage is present.

I. METHODOLOGY

Prior to beginning the field delineation, a color aerial photograph, a topographic base map of the property, the previously cited USGS topographic map, and a soils map were examined to determine the locations of potential areas of Corps, Regional Board, and CDFW jurisdiction. Suspected jurisdictional areas were field checked for evidence of stream activity and/or wetland vegetation, soils and hydrology. Where applicable, reference was made to the 2008 Field Guide to the Identification of the Ordinary High Water Mark (OHWM) in the Arid West Region of the Western United States (OWHM Manual)² to identify the width of Corps jurisdiction, and suspected federal wetland habitats on the site were evaluated using the methodology set forth in the U.S. Army Corps of Engineers 1987 Wetland Delineation Manual³ (Wetland Manual) and the 2008 Regional Supplement to the Corps of Engineers Wetland Delineation Manual: Arid West Supplement (Arid West Supplement).⁴ Reference was also made to the 2019 State Wetland Definition and Procedures for Discharges of Dredged or Fill Material to Waters of the State (State Board Wetland Definition and Procedures) to identify suspected State wetland habitats.⁵ While in the field, the potential limits of jurisdiction were recorded with a sub-meter Trimble GPS device in conjunction with a color aerial photograph using visible landmarks.

² U.S. Army Corps of Engineers. 2008. A Field Guide to the Identification of the Ordinary High Water Mark (OHWM) in the Arid West Region of the Western United States

³ Environmental Laboratory. 1987. Corps of Engineers Wetlands Delineation Manual, Technical Report Y-87-1, U.S. Army Engineer Waterways Experimental Station, Vicksburg, Mississippi.

⁴ U.S. Army Corps of Engineers. 2008. Regional Supplement to the Corps of Engineers Wetland Delineation Manual: Arid West Region (Version 2.0), ed. J. S. Wakeley, R. W. Lichvar, and C. V. Noble. ERDC/EL TR-08-28. Vicksburg, MS: U.S. Army Engineer Research and Development Center.

⁵ State Water Resources Control Board. 2019. State Wetland Definition and Procedures for Discharges of Dredged or Fill Material to Waters of the State.

The National Cooperative Soil Survey (NCSS) has mapped the following soil types as occurring in the general vicinity of the project site:

- Arlington Fine Sandy Loam, Deep, 2 to 8 Percent Slopes (AoC)
- Greenfield Sandy Loam, 2 to 8 Percent Slopes, eroded (GyC2)
- Hanford Coarse Sandy Loam, 2 to 8 Percent Slopes (HcC)

II. JURISDICTION

A. Army Corps of Engineers

Pursuant to Section 404 of the CWA, the Corps regulates the discharge of dredged and/or fill material into waters of the United States. The term "waters of the United States" is defined in Corps regulations at 33 CFR Part 328.3(a) as:

- (1) All waters which are currently used, or were used in the past, or may be susceptible to use in interstate or foreign commerce, including all waters which are subject to the ebb and flow of the tide;
- (2) All interstate waters including interstate wetlands;
- (3) All other waters such as intrastate lakes, rivers, streams (including intermittent streams), mudflats, sandflats, wetlands, sloughs, prairie potholes, wet meadows, playa lakes, or natural ponds, the use, degradation or destruction of which could affect foreign commerce including any such waters:
 - (i) Which are or could be used by interstate or foreign travelers for recreational or other purposes; or
 - (ii) From which fish or shellfish are or could be taken and sold in interstate or foreign commerce; or
 - (iii) Which are used or could be used for industrial purpose by industries in interstate commerce...
- (4) All impoundments of waters otherwise defined as waters of the United States under the definition;
- (5) Tributaries of waters identified in paragraphs (a) (1)-(4) of this section;
- (6) The territorial seas:
- (7) Wetlands adjacent to waters (other than waters that are themselves wetlands) identified in paragraphs (a) (1)-(6) of this section.
- (8) Waters of the United States do not include prior converted cropland.

 Notwithstanding the determination of an area's status as prior converted cropland by any other federal agency, for the purposes of the Clean Water Act, the final authority regarding Clean Water Act jurisdiction remains with the EPA.

Waste treatment systems, including treatment ponds or lagoons designed to meet the requirements of CWA (other than cooling ponds as defined in 40 CFR 123.11(m) which also meet the criteria of this definition) are not waters of the United States.

In the absence of wetlands, the limits of Corps jurisdiction in non-tidal waters, such as intermittent streams, extend to the OHWM which is defined at 33 CFR 328.3(e) as:

...that line on the shore established by the fluctuation of water and indicated by physical characteristics such as clear, natural line impressed on the bank, shelving, changes in the character of soil, destruction of terrestrial vegetation, the presence of litter and debris, or other appropriate means that consider the characteristics of the surrounding areas.

1. Wetland Definition Pursuant to Section 404 of the Clean Water Act

The term "wetlands" (a subset of "waters of the United States") is defined at 33 CFR 328.3(b) as "those areas that are inundated or saturated by surface or ground water at a frequency and duration sufficient to support...a prevalence of vegetation typically adapted for life in saturated soil conditions." In 1987 the Corps published the Wetland Manual to guide its field personnel in determining jurisdictional wetland boundaries. The methodology set forth in the Wetland Manual and the Arid West Supplement generally require that, in order to be considered a wetland, the vegetation, soils, and hydrology of an area exhibit at least minimal hydric characteristics. While the Wetland Manual and Arid West Supplement provide great detail in methodology and allow for varying special conditions, a wetland should normally meet each of the following three criteria:

- More than 50 percent of the dominant plant species at the site must be hydrophytic in nature as published in the most current national wetland plant list;
- Soils must exhibit physical and/or chemical characteristics indicative of permanent or periodic saturation (e.g., a gleyed color, or mottles with a matrix of low chroma indicating a relatively consistent fluctuation between aerobic and anaerobic conditions); and
- Whereas the Wetland Manual requires that hydrologic characteristics indicate that the ground is saturated to within 12 inches of the surface for at least five percent of the growing season during a normal rainfall year, the Arid West Supplement does not include a quantitative criterion with the exception for areas with "problematic hydrophytic vegetation", which require a minimum of 14 days of ponding to be considered a wetland.

2. Solid Waste Agency of Northern Cook County v. United States Army Corps of Engineers, et al.

Pursuant to Article I, Section 8 of the U.S. Constitution, federal regulatory authority extends only to activities that affect interstate commerce. In the early 1980s the Corps interpreted the interstate commerce requirement in a manner that restricted Corps jurisdiction on isolated (intrastate) waters. On September 12, 1985, the U.S. Environmental Protection Agency (EPA) asserted that Corps jurisdiction extended to isolated waters that are used or could be used by migratory birds or endangered species, and the definition of "waters of the United States" in Corps regulations was modified as quoted above from 33 CFR 328.3(a).

On January 9, 2001, the Supreme Court of the United States issued a ruling on *Solid Waste Agency of Northern Cook County v. United States Army Corps of Engineers, et al.* (SWANCC). In this case the Court was asked whether use of an isolated, intrastate pond by migratory birds is a sufficient interstate commerce connection to bring the pond into federal jurisdiction of Section 404 of the Clean Water Act.

The written opinion notes that the court's previous support of the Corps' expansion of jurisdiction beyond navigable waters (*United States v. Riverside Bayview Homes, Inc.*) was for a wetland that <u>abutted</u> a navigable water and that the court did not express any opinion on the question of the authority of the Corps to regulate wetlands that are not adjacent to bodies of open water. The current opinion goes on to state:

In order to rule for the respondents here, we would have to hold that the jurisdiction of the Corps extends to ponds that are not adjacent to open water. We conclude that the text of the statute will not allow this.

Therefore, we believe that the court's opinion goes beyond the migratory bird issue and says that no isolated, intrastate water is subject to the provisions of Section 404(a) of the CWA (regardless of any interstate commerce connection). However, the Corps and EPA have issued a joint memorandum which states that they are interpreting the ruling to address only the migratory bird issue and leaving the other interstate commerce clause nexuses intact.

3. Rapanos v. United States and Carabell v. United States

On June 5, 2007, the EPA and Corps issued joint guidance that addresses the scope of jurisdiction pursuant to the CWA in light of the Supreme Court's decision in the consolidated cases *Rapanos v. United States* and *Carabell v. United States* ("Rapanos"). The chart below was provided in the joint EPA/Corps guidance.

For sites that include waters other than Traditional Navigable Waters (TNWs) and/or their adjacent wetlands or Relatively Permanent Waters (RPWs) tributary to TNWs and/or their adjacent wetlands, as set forth below, the Corps must apply the "significant nexus" standard.

For "isolated" waters or wetlands, the joint guidance also requires an evaluation by the Corps and EPA to determine whether other interstate commerce clause nexuses, not addressed in the SWANCC decision are associated with isolated features on project sites for which a jurisdictional determination is being sought from the Corps.

The Corps and EPA will assert jurisdiction over the following waters:

- Traditional navigable waters.
- Wetlands adjacent to traditional navigable waters.
- Non-navigable tributaries of traditional navigable waters that are relatively permanent where the tributaries typically flow year-round or have continuous flow at least seasonally (e.g., typically three months).
- Wetlands that directly abut such tributaries.

The Corps and EPA will decide jurisdiction over the following waters based on a fact-specific analysis to determine whether they have a significant nexus with a TNW:

- Non-navigable tributaries that are not relatively permanent.
- Wetlands adjacent to non-navigable tributaries that are not relatively permanent.
- Wetlands adjacent to but that do not directly abut a relatively permanent non-navigable tributary.

The agencies generally will not assert jurisdiction over the following features:

- Swales or erosional features (e.g., gullies, small washes characterized by low volume, infrequent or short duration flow).
- Ditches (including roadside ditches) excavated wholly in and draining only uplands and that do not carry a relatively permanent flow of water.

The agencies will apply the significant nexus standard as follows:

- A significant nexus analysis will assess the flow characteristics and functions of the tributary itself and the functions performed by all wetlands adjacent to the tributary to determine if they significantly affect the chemical, physical and biological integrity of downstream traditional navigable waters.
- Significant nexus includes consideration of hydrologic and ecologic factors.

B. Regional Water Quality Control Board

The State Water Resource Control Board and each of its nine Regional Boards regulate the discharge of waste (dredged or fill material) into waters of the United States⁶ and waters of the State. Waters of the United States are defined above in Section II.A and waters of the State are defined as "any surface water or groundwater, including saline waters, within the boundaries of the state" (California Water Code 13050[e]).

Section 401 of the CWA requires certification for any federal permit or license authorizing impacts to waters of the U.S. (i.e., waters that are within federal jurisdiction), such as Section 404 of the CWA and Section 10 of the Safe Rivers and Harbors Act, to ensure that the impacts do not violate state water quality standards. When a project could impact waters outside of federal jurisdiction, the Regional Board has the authority under the Porter-Cologne Water Quality Control Act to issue Waste Discharge Requirements (WDRs) to ensure that impacts do not violate state water quality standards. Clean Water Act Section 401 Water Quality Certifications, WDRs, and waivers of WDRs are also referred to as orders or permits.

1. State Wetland Definition

The State Board Wetland Definition and Procedures define an area as wetland as follows: An area is wetland if, under normal circumstances, (1) the area has continuous or recurrent saturation of the upper substrate caused by groundwater, or shallow surface water, or both; (2) the duration of such saturation is sufficient to cause anaerobic conditions in the upper substrate; and (3) the area's vegetation is dominated by hydrophytes or the area lacks vegetation.

The following wetlands are waters of the State:

- 1. Natural wetlands:
- 2. Wetlands created by modification of a surface water of the state; 7 and

⁶ Therefore, wetlands that meet the current definition, or any historic definition, of waters of the U.S. are waters of the state. In 2000, the State Water Resources Control Board determined that all waters of the U.S. are also waters of the state by regulation, prior to any regulatory or judicial limitations on the federal definition of waters of the U.S. (California Code or Regulations title 23, section 3831(w)). This regulation has remained in effect despite subsequent changes to the federal definition. Therefore, waters of the state includes features that have been determined by the U.S. Environmental Protection Agency (U.S. EPA) or the U.S. Army Corps of Engineers (Corps) to be "waters of the U.S." in an approved jurisdictional determination; "waters of the U.S." identified in an aquatic resource report verified by the Corps upon which a permitting decision was based; and features that are consistent with any current or historic final judicial interpretation of "waters of the U.S." or any current or historic federal regulation defining "waters of the U.S." under the federal Clean Water Act.

⁷ "Created by modification of a surface water of the state" means that the wetland that is being evaluated was created by modifying an area that was a surface water of the state at the time of such modification. It does not include a wetland that is created in a location where a water of the state had existed historically, but had already

- 3. Artificial wetlands⁸ that meet any of the following criteria:
 - a. Approved by an agency as compensatory mitigation for impacts to other waters of the state, except where the approving agency explicitly identifies the mitigation as being of limited duration;
 - b. Specifically identified in a water quality control plan as a wetland or other water of the state;
 - c. Resulted from historic human activity, is not subject to ongoing operation and maintenance, and has become a relatively permanent part of the natural landscape; or
 - d. Greater than or equal to one acre in size, unless the artificial wetland was constructed, and is currently used and maintained, primarily for one or more of the following purposes (i.e., the following artificial wetlands are not waters of the state unless they also satisfy the criteria set forth in 2, 3a, or 3b):
 - i. Industrial or municipal wastewater treatment or disposal,
 - ii. Settling of sediment,
 - iii. Detention, retention, infiltration, or treatment of stormwater runoff and other pollutants or runoff subject to regulation under a municipal, construction, or industrial stormwater permitting program,
 - iv. Treatment of surface waters,
 - v. Agricultural crop irrigation or stock watering,
 - vi. Fire suppression,
 - vii. Industrial processing or cooling,
 - viii. Active surface mining even if the site is managed for interim wetlands functions and values,
 - ix. Log storage,
 - x. Treatment, storage, or distribution of recycled water, or
 - xi. Maximizing groundwater recharge (this does not include wetlands that have incidental groundwater recharge benefits); or
 - xii. Fields flooded for rice growing. 9

been completely eliminated at some time prior to the creation of the wetland. The wetland being evaluated does not become a water of the state due solely to a diversion of water from a different water of the state.

⁸ Artificial wetlands are wetlands that result from human activity.

⁹ Fields used for the cultivation of rice (including wild rice) that have not been abandoned due to five consecutive years of non-use for the cultivation of rice (including wild rice) that are determined to be a water of the state in accordance with these Procedures shall not have beneficial use designations applied to them through the Water Quality Control Plan for the Sacramento and San Joaquin River Basins, except as otherwise required by federal law for fields that are considered to be waters of the United States. Further, agricultural inputs legally applied to fields used for the cultivation of rice (including wild rice) shall not constitute a discharge of waste to a water of the state. Agricultural inputs that migrate to a surface water or groundwater may be considered a discharge of waste and are subject to waste discharge requirements or waivers of such requirements pursuant to the Water Board's authority to issue or waive waste discharge requirements or take other actions as applicable.

All artificial wetlands that are less than an acre in size and do not satisfy the criteria set forth in 2, 3.a, 3.b, or 3.c are not waters of the state. If an aquatic feature meets the wetland definition, the burden is on the applicant to demonstrate that the wetland is not a water of the state.

C. California Department of Fish and Wildlife

Pursuant to Division 2, Chapter 6, Sections 1600-1617 of the California Fish and Game Code, the CDFW regulates all diversions, obstructions, or changes to the natural flow or bed, channel, or bank of any river, stream, or lake, which supports fish or wildlife.

CDFW defines a stream (including creeks and rivers) as "a body of water that flows at least periodically or intermittently through a bed or channel having banks and supports fish or other aquatic life. This includes watercourses having surface or subsurface flow that supports or has supported riparian vegetation." CDFW's definition of "lake" includes "natural lakes or manmade reservoirs." CDFW also defines a stream as "a body of water that flows, or has flowed, over a given course during the historic hydrologic regime, and where the width of its course can reasonably be identified by physical or biological indicators."

It is important to note that the Fish and Game Code defines fish and wildlife to include: all wild animals, birds, plants, fish, amphibians, invertebrates, reptiles, and related ecological communities including the habitat upon which they depend for continued viability (FGC Division 5, Chapter 1, section 45 and Division 2, Chapter 1 section 711.2(a) respectively). Furthermore, Division 2, Chapter 5, Article 6, Section 1600 et seq. of the California Fish and Game Code does not limit jurisdiction to areas defined by specific flow events, seasonal changes in water flow, or presence/absence of vegetation types or communities.

III. RESULTS

A. Corps Jurisdiction

Potential Corps jurisdiction associated with the Study Area totals approximately 0.16 acre, none of which consists of jurisdictional wetlands. A total of 817 linear feet of ephemeral drainage is present.

Corps jurisdiction within the Study Area consists of two ephemeral drainages, described herein as Drainage A and Drainage B. Both Drainage A and B are considered ephemeral non-RPW features originating offsite with respective easterly and northerly flows. Neither drainage exhibits wetland characteristics. These features exhibit low function and value due to a general lack of

native habitat, marginal stream flow indictors, regularly disked surroundings, and being bordered by developed land-use types, such as rural and commercial/industrial development.

Tables 1 and 2 below outline the total acreage and linear feet of Corps jurisdiction within the Study Area. The boundaries of Corps jurisdictional features are depicted in Exhibit 4A.

Table 1 – Summary of Potential Corps Jurisdiction Within Project Site

Drainage Name	Corps Non-Wetland Waters of the U.S. (acres)	Corps Wetland Waters of the U.S. (acres)	Drainage Length (Linear feet)
Drainage A	0.14	0	602
Drainage B	0.02	0	205
Total	0.16	0	817

Table 2 – Summary of Potential Off-Site Corps Jurisdiction

Drainage Name	Corps Non-Wetland Waters of the U.S. (acres)	Corps Wetland Waters of the U.S. (acres)	Drainage Length (Linear feet)
Drainage A	0.003	0	10
Drainage B	0	0	0
Total	0.003	0	10

1. Drainage A

Potential Corps jurisdiction associated with Drainage A totals 0.14 acre (0.14 acre within Project site, 0.003 acre offsite), none of which consists of jurisdictional wetlands. Drainage A is an ephemeral feature that traverses the Study Area from the northwestern property boundary to the northeastern boundary where flows are directed into a storm drain located at the Harvill Avenue and Perry Street intersection, for a total of 612 linear feet. Drainage A supports a marginal OHWM averaging 10 feet in width as evidenced by changes in soil characteristics, presence of bent vegetation, and seasonal flow patterns. Flowing and/or standing water was absent during the field delineation.

Vegetation associated with Drainage A consists predominantly of disturbed/ruderal species, including milk vetch (*Vicia sativa*, FACU), silverleaf nightshade (*Solanum crassifolia*, UPL), ripgut

¹⁰ The field delineation occurred in August 2022 during a drier than normal year; therefore, flow patterns were observed on Google Earth aerial imagery and were confirmed in the field through observation of physical and biological field indicators.

brome (*Bromus diandrus*, UPL), common sunflower (*Helianthus annuus*, FACU), Russian thistle (*Salsola tragus*, FACU), fascicled tarweed (*Deinandra fasciculata*, FACU), shortpod mustard (*Hirschfeldia incana*, UPL), jimsonweed (*Datura stramonium*, UPL), Bermuda grass (*Cynodon dactylon*, FACU), fiddleneck (*Amsinckia intermedia*, UPL), yellow starthistle (*Centaurea solstitialis*, UPL), smallseed sandmat (*Euphorbia polycarpa*, UPL) and tarragon (*Artemisia dracunculus*, UPL).

2. Drainage B

Potential Corps jurisdiction associated with Drainage B totals 0.02 acre, none of which consists of jurisdictional wetlands. Drainage B is an ephemeral feature located on the western border of the Study Area that flows in a northerly direction for a total of approximately 205 linear feet. During high storm years, this feature conveys a surficial connection to Drainage A. The OHWM ranges from two to five feet in width as evidenced by changes in soil characteristics, defined channel banks in the upstream reach, and seasonal flow patterns. ¹¹ Flowing and/or standing water was absent during the field delineation.

Vegetation associated with Drainage B consists predominately of non-native grass and ruderal species, including slender wild oat (*Avena barbata*, UPL), ripgut brome, shortpod mustard, common sunflower, valley vinegar weed (*Lessingia glandulifera*, FACU), stinknet (*Oncosiphon piluliferum*, FACU), prickly lettuce (*Lactuca serriola*, FACU), yellow star thistle, and tall cyperus (*Cyperus eragrostis*, FACW).

B. Regional Board Jurisdiction

Drainage A and Drainage B have been determined to be potential Corps jurisdictional waters subject to regulation pursuant to Section 404 of the CWA, and therefore would be regulated under Section 401 of the CWA. As such, they do not need to be addressed separately pursuant to Section 13260 of the CWC, the Porter-Cologne Act.

C. <u>CDFW Jurisdiction</u>

Potential CDFW jurisdiction within the Study Area totals approximately 0.16 acre, none of which consists of riparian habitat. A total of 817 linear feet of ephemeral drainage is present.

CDFW jurisdiction within the Study Area consists of two ephemeral drainages, described herein as Drainage A and Drainage B. Both Drainage A and B are considered ephemeral features with respective easterly and northerly flows. Neither drainage exhibits riparian habitat characteristics.

¹¹ The field delineation occurred in August 2022 during a drier than normal year; therefore, flow patterns were observed on Google Earth aerial imagery and were confirmed in the field through observation of physical and biological field indicators.

These features exhibit low function and value due to a general lack of native habitat, marginal stream flow indictors, regularly disked surroundings, and being bordered by developed land-use types, such as rural and commercial/industrial development.

Tables 3 and 4 below outline the total acreage and linear feet of CDFW jurisdiction within the Study Area. The boundaries of CDFW jurisdictional features are depicted in Exhibit 4B.

Table 3 – Summary of Potential CDFW Jurisdiction Within Project Site

Drainage Name	CDFW Non-Riparian Stream (acres)	CDFW Riparian Stream (acres)	Drainage Length (Linear feet)
Drainage A	0.14	0	602
Drainage B	0.02	0	205
Total	0.16	0	817

Table 4 – Summary of Potential Off-Site CDFW Jurisdiction

Drainage Name	CDFW Non-Riparian Stream (acres)	CDFW Riparian Stream (acres)	Drainage Length (Linear feet)
Drainage A	0.003	0	10
Drainage B	0	0	0
Total	0.003	0	10

1. Drainage A

Potential CDFW jurisdiction associated with Drainage A totals 0.14 acre (0.14 acre within Project site, 0.003 acre off-site), none of which consists of riparian habitat. Drainage A is an ephemeral drainage feature that traverses the Study Area from the northwestern property boundary to the northeastern boundary where flows are directed into a storm drain located at the Harvill Avenue and Perry Street intersection. Drainage A averages 10 feet in width as evidenced by changes in soil characteristics, presence of bent vegetation, and seasonal flow patterns. ¹² Flowing and/or standing water was absent during the field delineation.

Vegetation associated with Drainage A consists of ruderal species including milk, silverleaf nightshade, ripgut brome, common sunflower, Russian thistle, fascicled tarweed, shortpod

¹² The field delineation occurred in August 2022 during a drier than normal year; therefore, flow patterns were observed on Google Earth aerial imagery and were confirmed in the field through observation of physical and biological field indicators.

mustard, jimsonweed, Bermuda grass, fiddleneck, yellow star thistle, smallseed sandmat, and tarragon.

2. Drainage B

Potential CDFW jurisdiction associated with Drainage B totals 0.02 acre, none of which consists of riparian habitat. Drainage B is an ephemeral feature located on the western border of the Study Area that flows in a northerly direction for a total of approximately 205 linear feet. The drainage exhibits flow patterns extending up to five feet in width as evidenced by changes in soil characteristics and defined channel banks in the upstream reach. ¹³ Flowing and/or standing water was absent during the field delineation.

Vegetation associated with Drainage B consists predominately of non-native grass and ruderal species, including slender wild oat, ripgut brome, shortpod mustard, common sunflower, valley vinegar weed, stinknet, prickly lettuce, yellow star thistle, and tall cyperus.

If you have any questions about this letter report, please contact Martin Rasnick at (949) 837-0404.

Sincerely,

GLENN LUKOS ASSOCIATES, INC.

Brinna Lee

Regulatory Specialist

p: 0849-68a.jd.rpt

¹³ The field delineation occurred in August 2022 during a drier than normal year; therefore, flow patterns were observed on Google Earth aerial imagery and were confirmed in the field through observation of physical and biological field indicators.





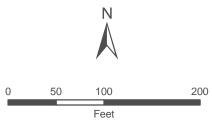
Study Area



Project Site - 19.03 ac.



Offsite - 0.82 ac.



BUILDING 13 AT THE MAJESTIC FREEWAY BUSINESS CENTER PROJECT

Study Area Map

GLENN LUKOS ASSOCIATES







Study Area



Project Site - 19.03 ac.



Offsite - 0.82 ac.


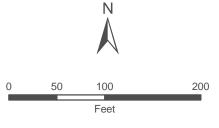


Photo Location

Width in Feet (#)

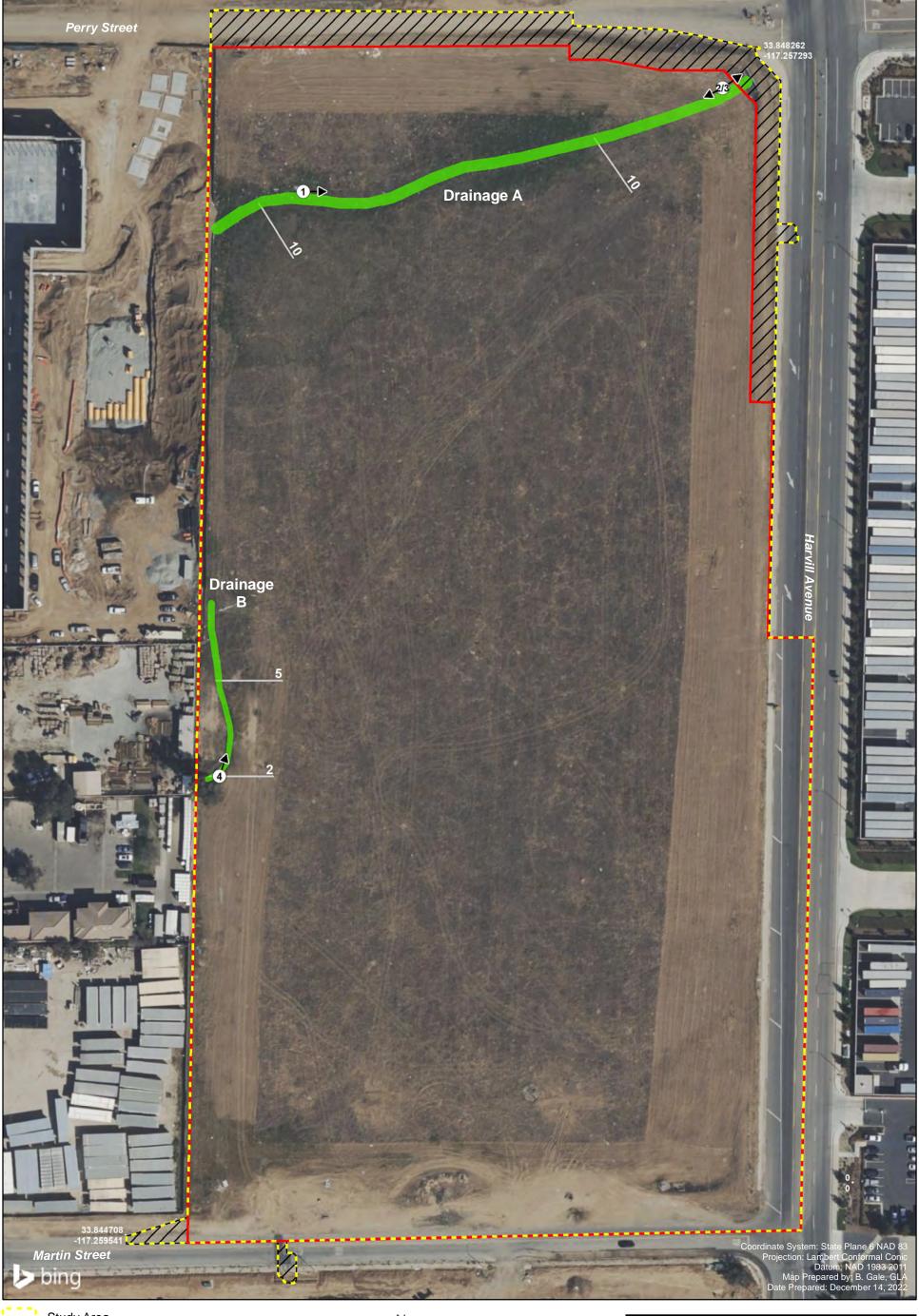


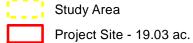
BUILDING 13 AT THE MAJESTIC FREEWAY BUSINESS CENTER PROJECT

Corps/RWQCB Jurisdictional Delineation Map

GLENN LUKOS ASSOCIATES







Offsite - 0.82 ac.

Non-Riparian Stream Width in Feet

Photo Location

200 Feet

BUILDING 13 AT THE MAJESTIC FREEWAY BUSINESS CENTER PROJECT

CDFW Jurisdictional Delineation Map











Photograph 1: Taken August 16, 2022, with view of Drainage A at the western project boundary facing approximately east, dominated by ruderal plant species.



Photograph 2: Taken August 16, 2022, with view of Drainage A at the eastern project boundary facing approximately west.

NG 13 MAJESTIC FR

Site Photographs






Photograph 3: Taken August 16, 2022, with view of Drainage A at the northeastern project boundary facing approximately east, depicting storm drain located at the Harvill Avenue and Perry Street intersection.



Photograph 4: Taken August 16, 2022, with view of Drainage B at the western project boundary facing approximately northeast, dominated by non-native grasses.

DING 13 MAJESTIC FR

Site Photographs





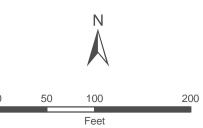
Study Area

Arlington fine sandy loam, deep, 2 to 8 percent slopes

GyC2

Greenfield sandy loam,

2 to 8 percent slopes, eroded Hanford coarse sandy loam, 2 to 8 percent slopes



1 inch = 100 feet

BUILDING 13 AT THE MAJESTIC FREEWAY BUSINESS CENTER PROJECT

Soils Map

GLENN LUKOS ASSOCIATES

