

# PHASE I ENVIRONMENTAL SITE ASSESSMENT



Vacant Land 307-070-003, -004, -005; 307-080-005, -006, -007, -008; 307-090-001, -002, -004, -005, -006; 307-100-001, -003, -004, -005; 307-110-003, -004, -007, -008; 307-220-001, -002; 307-230-019, -020 Perris, California 92571

Prepared For:

Richland Developers, Inc. 3161 Michelson Drive, Suite 425 Irvine, California 92612

Hillmann Project Number C3-7440

April 10, 2019



April 10, 2019

Mr. Brian Hardy Richland Developers, Inc. 3161 Michelson Drive, Suite 425 Irvine, California 92612

#### **RE:** Phase I Environmental Site Assessment

Vacant Land 307-070-003, -004, -005; 307-080-005, -006, -007, -008; 307-090-001, -002, -004, -005, -006; 307-100-001, -003, -004, -005; 307-110-003, -004, -007, -008; 307-220-001, -002; 307-230-019, -020 Perris, California Hillmann Project No: C3-7440

Dear Mr. Hardy:

Hillmann Consulting, LLC, is pleased to provide the results of our Phase I Environmental Site Assessment of the above referenced property. This assessment was performed in general accordance with the scope and limitations of ASTM Practice E 1527-13, which is the latest version of the E1527 standard published by the ASTM.

We appreciate the opportunity to provide environmental due diligence services. If you have any questions concerning this report, or if we can assist you in any other matter, please contact our office at 714-634-9500.

Sincerely, Hillmann Consulting, LLC

Davis Tang Environmental Scientist

Christopher W. Baker Vice President of Operations

Your Property. Our Priority. Making a better future for all the communities we touch. www.HillmannConsulting.com

# TABLE OF CONTENTS

1.0 1.1 1.2 1.3 1.4	Summary of Project De Findings Summary Tab Findings and Conclusio	S, AND CONCLUSIONS tails lens onal Statement	
2.0 2.1 2.2 2.3 2.4 2.5 2.6	Purpose and Scope Property Location/Lega Data Gaps User Reliance Significant Assumption	l Description s l Exceptions	
3.0 3.1 3.2 3.3	Prior Environmental Re User Questionnaire	FORMATION ports/Documentation Phase I ESA	
4.0 4.1 4.2 4.3 4.4	Physical Setting Source Historical Use – Proper Standard Environmenta	s ty and Adjoining Properties l Record Sources tal Record Sources	
5.0 5.1 5.2 5.3	Methodology and Limit General Site Setting	NCE ing Conditions	
6.0 6.1 6.2	Interviews with Past and	d Present Owners and Occupants nd/or Local Government Officials	
7.0 7.1 7.3 7.4	Asbestos-Containing M Radon	MENTAL RISKSaterial (ACM)e	
8.0	REFERENCES		
9.0	APPENDICES Appendix A Appendix B Appendix C Appendix D Appendix E Appendix F Appendix G	Site Diagram/Vicinity Map Site Photographs Questionnaires / User Provided Information Historical Records Documentation Regulatory Records Documentation Other Documents Project Personnel Qualifications	27

#### List of Abbreviations/Acronyms

Hillmann may use the following abbreviations and acronyms for common terminology described in our report. Not all abbreviations or acronyms may be applicable to this report:

ACM	– Asbestos Containing Material
AOC	– Area of Concern
AST	– Aboveground Storage Tank
ASTM	– American Society for Testing Materials
BER	– Business Environmental Risk
CEA	– Classification Exception Area
CERCLA	- Comprehensive Environmental Response Compensation and Liability Act
CERCLIS	- Comprehensive Environmental Response Compensation and Liability Information System
CESQG	- Conditionally Exempt Small Quantity Generator
COC	- Chemicals of Concern
CORRACTS	– Corrective Action Sites
CREC	<ul> <li>Controlled Recognized Environmental Condition</li> </ul>
DNPL	- Delisted National Priority List
ENG	– Engineering
EPA	- Environmental Protection Agency
ERNS	– Emergency Response Notification System
FOI/FOIA/FOIL	- Freedom of Information / Freedom of Information Act / Freedom of Information Letter
HVAC	- Heating Ventilation & Air Conditioning
HREC	- Historic Recognized Environmental Condition
IAO	- Indoor Air Quality
INST	– Institutional
ISRA	- Industrial Site Recovery Act
LBP	- Lead-Based Paint
LQG	– Large Quantity Generator
LTANK	– Leaking Storage Tank
LUST	– Leaking Underground Storage Tank
SDS/MSDS	- Safety Data Sheet / Material Safety Data Sheet
NA	– Not Applicable
NCDOH	– Nassau County Department of Health
NFA	– No Further Action
NFRAP	– No Further Remedial Actions Planned
NJDEP	- California Department of Environmental Protection
NPDES	- National Pollutant Discharge Elimination System
NPL	– National Priority List
SBCGC	- San Bernardino County Government Center
SBCAO	- San Bernardino County Assessor's Office
OPRA	– Open Public Records Act
PADEP	- Pennsylvania Department of Environmental Protection
PAH	– Polycyclic Aromatic Hydrocarbon
PCE	– Perchloroethylene
RAO	– Response Action Outcome
RCRA	<ul> <li>Resource Conservation and Recovery Act</li> </ul>
RCRIS	<ul> <li>Resource Conservation and Recovery Information System</li> </ul>
REC	– Recognized Environmental Condition
SDG	– Significant Data Gap
SEMS	– Superfund Enterprise Management System
SRP	- Site Remediation Program
SQG	– Small Quantity Generator
SVOC	- Semi-Volatile Organic Compound
TCE	– Trichloroethylene
TSDF	- Treatment Storage and/or Disposal Facility
USEPA	- United States Environmental Protection Agency
UST	– Underground Storage Tank
VEC	- Vapor Encroachment Condition
VOC	– Volatile Organic Compound

# 1.0 FINDINGS, OPINIONS, AND CONCLUSIONS

Hillmann Consulting, LLC (Hillmann) performed a Phase I Environmental Site Assessment (ESA) of the vacant land at Ramona Expressway, Perris, California (the Property). This assessment has been conducted in accordance with our contracted scope of work and the ASTM Standard Practice E 1527-13 for Phase I Environmental Site Assessments and All Appropriate Inquiries (AAI) Final Rule 40 CFR Part 312. This section contains a summary of findings, opinions and conclusions made by this assessment. However, this section, alone, does not constitute the complete assessment. The report must be read in its entirety.

Project Name:		N/A				
Primary Street Address:		Ramona Expressway				
City:	Perris	County:	Riverside	State:	California	
Tax ID/Parcel Number:		307-070-003, -004, -005; 307-080-005, -006, -007, -008; 307-090-001, -002, -004, -005, -006; 307-100-001, -003, -004, -005; 307-110-003, -004, -007, -008; 307-220-001, -002; 307-230-019, -020				
Property	y Owner:	Ranch Hav	en LLC, Robert V. M	lasenga, Fra	nk Lauda	
Zoning Designation:		Agricultura	1			
Approx.	Approx. Property Area:		755 acres			
Buildings/# of Floors		No structures are present				
Approx. Building Area:		NA				
Approx. Year Built:		NA				
Commen	rcial Occupants:	None				
Current	Use:	Vacant land				
Prior Us	es:	Agricultural, vacant land				
Inspecte	Inspected By:		Mr. Davis Tang			
Property Contact/Company:		Mr. Brian Hardy / Richland Developers, Inc.				
Property	Property Escort/Company:		None			
Inspectio	Inspection Date:		April 4, 2019			
Weather	· Conditions:	Clear, 75 ° F				

## **1.1 Summary of Project Details**

#### **1.2 Findings Summary Table**

PHASE I ENVIRONMENTAL SITE ASSESSMENT							
Assessment Subject	No Notable Finding	Notable Findings	REC?	Rpt. Ref.			
User Provided Info	Х			3.0			
Data Gaps	Х			2.3			
Property Regulatory Records Review	Х			4.3.1			
Property Historical Records Review		Historical site uses include agricultural uses from approximately 1938 to 1985.	REC	4.2			
		Hillmann notes that the Property was overgrown with vegetation.	No				
Site Reconnaissance		Hillmann observed a water pipeline on the Property.NoHillmann observed nuisance trash and debris dumped on the Property.No		5.0			
Interviews	Х			6.0			
Adjoining & Nearby Properties	Х			4.3.2 5.2.8			
F	BUSINESS E	NVIRONMENTAL RISKS / NON-ASTM SCOPE	-				
BER	Not Applicable	Findings		Rep. Ref.			
Asbestos Containing Materials (ACM)	Х			7.1			
Lead Based Paint (LBP)	Х			7.2			
Radon		The Property located in USEPA Radon Zone 2, an area of 'modera potential.	te' radon	7.3			
Mold	Х			7.4			

#### **1.3** Findings and Conclusions

#### **1.3.1 Recognized Environmental Conditions**

Hillmann has performed a Phase I Environmental Site Assessment in accordance with the scope and limitations of ASTM Practice E 1527-13 of the Property as described in Section 2 of this report. Any additions to, exceptions to, or deletions from this practice are also described in Section 2 of this report. This assessment has revealed no evidence of *recognized environmental conditions* in connection with the Property, except for the following:

RECOGNIZED ENVIRONMENTAL CONDITIONS				
REC #1	The Property was historically developed for agricultural uses as early as 1938 until at least 1985. This use suggests the historical application of pesticides during this time, which could have accumulated in the shallow soils at that time. The Property remained as vacant land since the late 1980s. The former			
	use of the Property as agricultural land may have contributed to accumulated pesticides in the shallow soils and is considered to be a REC in connection with the Property.			

HISTORICAL RECOGNIZED ENVIRONMENTAL CONDITIONS				
No HRECs were identified.				
CONTROLLED RECOGNIZED ENVIRONMENTAL CONDITIONS				
No CRECs were identified.				
SIGNIFICANT DATA GAPS				
No SDGs were identified.				

#### **1.3.2 REC Response Action Recommendations**

The following table presents recommended response actions to the identified RECs for further investigation and/or corrective action:

REC RESPONSE ACTION SUMMARY TABLE				
REC # Response Action				
REC #1 Hillmann recommends a Phase II investigation.				

#### **1.3.3 Additional Findings**

The following environmental conditions were identified, but are not considered to be a REC in connection with the Property:

	NOTABLE ENVIRONMENTAL CONDITIONS				
1.	Hillmann notes that the entire Property was overgrown with vegetation, which caused difficulty associated with				
	clear visual observations of the ground.				
2.	Hillmann observed a buried water pipeline associated with the Eastern Municipal Water District (EMWD) at the				
	north central portion of the Property. Hillmann notes that additional buried pipelines may exists in other areas of the				
	Property and recommends contacting the EMWD prior to excavation activities.				
3.	Hillmann observed evidence of nuisance trash and debris dumped in various locations throughout the Property.				

#### 1.4 Environmental Professional Statement

I declare that, to the best of my professional knowledge and belief, I meet the definition of *Environmental Professional* as defined in §312.10 of 40 CFR 312. I have the specific qualifications based on education, training and experience to assess a *property* of the nature, history and setting of the subject *property*. I have developed and performed all appropriate inquiries in conformance with the standards and practices set forth in 40 CFR Part 312.

Christopher W. Baker Environmental Professional

# 2.0 INTRODUCTION

## 2.1 Purpose and Scope

This assessment was conducted utilizing generally accepted Phase I ESA industry standards in accordance with the ASTM Standard Practice E 1527-13. The ASTM describes these methodologies as representing good commercial and customary practice in the United States of America for conducting an environmental site assessment of a parcel of commercial real estate with respect to the range of contaminants within the scope of the Comprehensive Environmental Response, Compensation and Liability Act (CERCLA) and petroleum products. As such, this practice is intended to permit a user to satisfy one of the requirements to qualify for the innocent landowner, contiguous property owner or bona fide prospective purchaser limitations on CERCLA liability (hereinafter, the "landowner liability protections," or "LLPs"): that is, the practice that constitutes all appropriate inquiries into the previous ownership and uses the property consistent with good commercial and customary practice as defined at 42 U.S.C. §9601(35) (B). The primary goal of the processes established by ASTM E1527-13 is to identify *recognized environmental conditions* in connection with the Property.

The term *recognized environmental condition (REC)* is defined by the ASTM as the presence or likely presence of any hazardous substances or petroleum products in, on or at a property: (1) due to a release to the environment; (2) under conditions indicative of a release to the environment; or (3) under conditions that pose a material threat of a future release to the environment.

The ASTM has also defined the terms *historical recognized environmental conditions* and *controlled recognized environmental conditions* as two additional types of RECs. The term *historical recognized environmental condition (HREC)* is defined as a past release of any hazardous substances or petroleum products that has occurred in connection with the Property and has been addressed to the satisfaction of the applicable regulatory authority or meeting unrestricted use criteria established by a regulatory authority, without subjecting the Property to any required controls (for example, property use restrictions, activity and use limitations, institutional controls or engineering controls).

The term *controlled recognized environmental condition (CREC)* is defined as a recognized environmental condition resulting from a past release of hazardous substances or petroleum products that has been addressed to the satisfaction of the applicable regulatory authority, with hazardous substances or petroleum products allowed to remain in place subject to the implementation of required controls.

Conditions determined to be "*de minimis conditions*" are not considered to be RECs, HRECs or CRECs. *De minimis condition* is defined by the ASTM, "...as a condition that generally does not present a threat to human health or the environment and that generally would not be the subject of an enforcement action if brought to the attention of appropriate governmental agencies."

The chief components of this assessment are generally described as follows:

• A non-invasive visual reconnaissance of the Property and adjoining properties in accordance with ASTM guidelines for evidence of RECs.

- Interviews of past and present owners and occupants and state and local government officials, seeking information related to the potential presence of RECs at the Property.
- A review of standard physical record sources for available topographic, geologic and groundwater data.
- A review of standard historic record sources, such as fire insurance maps, city directories, aerial photographs, prior reports and interviews, etc., to determine prior uses of the Property from the present, back to the Property's first developed use, or back to 1940, whichever is earlier.
- A review of standard environmental record sources including federal and state environmental databases, and additional environmental record sources, to identify potential regulatory concerns with the Property, adjoining properties and properties located within the surrounding area.

An evaluation of environmental or other regulatory compliance matters is excluded from the scope of this assessment.

These methodologies are described as representing good commercial and customary practice for conducting an Environmental Site Assessment of a property for the purpose of identifying recognized environmental conditions.

## 2.1.1 Business Environmental Risks/Non-ASTM Scope Considerations

In accordance with our contract agreement, Hillmann may have addressed the following potential environmental subject matters that are outside of the requirements of the ASTM E1527-13 standard:

<u>Asbestos-Containing Materials (ACM)</u>: A cursory non-intrusive visual screening for the presence of suspect ACM within the accessed areas of buildings built prior to 1990 on the Property. It is emphasized that this cursory non-intrusive visual screening does not constitute an asbestos survey/inspection of the premises. An asbestos survey/inspection should be sought by the report User(s) if more certainty is desired regarding ACM and potential asbestos hazards at the Property. Furthermore, a review of regulatory compliance matters pertaining to asbestos is excluded from the scope of work.

<u>Lead-Based Paint (LBP)</u>: A cursory non-intrusive visual screening of the condition of painted surfaces in the accessed areas of residential buildings/units built prior to 1980 on the Property. It is emphasized that this cursory non-intrusive visual screening does not constitute a comprehensive survey for LBP or potential lead hazards. A comprehensive inspection should be sought by the report User(s) if more certainty is desired regarding LBP at the Property. Furthermore, a review of regulatory compliance matters pertaining to lead-based paint is excluded from the scope of work.

<u>USEPA Designated Radon Potential:</u> Review of general non-site specific data published by the USEPA regarding the Radon Zone classification for the area of the Property.

Mold: A cursory non-intrusive visual screening within the accessed areas of buildings on the Property for evidence of systemic microbial problems, including visible mold growth, water

damaged building materials or musty odors. It is emphasized that this cursory non-intrusive visual screening does not constitute a comprehensive survey for moisture/mold/microbial damage. A more comprehensive inspection should be sought by the report User(s) if more certainty is desired regarding the potential for moisture/mold/microbial damages at the Property.

## 2.2 Property Location/Legal Description

Primary Street Address:		Ramona Expressway				
City:	Perris	County:	Riverside	State:	California	
Tax ID/Parcel Number:		307-070-003, -004, -005; 307-080-005, -006, -007, -008; 307-090-001, -002, -004, -005, -006; 307-100-001, -003, -004, -005; 307-110-003, -004, -007, -008; 307-220-001, -002; 307-230-019, -020				
Approx. Land Area:		755 acres				
Approx. Latitude/Longitude:		North 33.821374 degrees/ West -117.163087 degrees				
Additional Details (if appl.):		The Property consist of twenty-four (24) mostly adjoining parcels				

Property location and legal description details are described as follows:

#### 2.3 Data Gaps

A *data gap* is defined by the ASTM as a lack of or inability to obtain information required by this practice despite good faith efforts by the environmental professional to gather such information. A data gap is only significant if other information and/or professional experience raises reasonable concerns involving the data gap and the ability to determine the presence or absence of recognized environmental conditions. The following table summarizes data gaps encountered during the assessment as well as a discussion of their significance.

Data Gap:	Significant (Yes/No)?	Discussion
Historical records data failure	No	See Section 4.2.9
Response to agency records requests not received as of date of report.	No	Any additional information indicative of a REC will be forwarded upon receipt.

# 2.4 User Reliance

This report is for the exclusive use of the User(s) named on the front cover. No other party(ies) shall have any right to rely on the content of this report without first obtaining the consent of the original report User; and without obtaining written consent from Hillmann in the form of a letter of reliance or report recertification.

## 2.5 Significant Assumptions

The following significant assumptions are made:

- Hillmann has assumed that the site operations at the time of the site visit reflect typical site conditions relative to potential environmental conditions and that no concealment of environmental conditions or releases by site owners or occupants has occurred. Likewise, Hillmann has also assumed that no areas of the Property with potential environmental concerns or RECs were concealed or otherwise not made known to us, intentionally or unknowingly, by the Property owners/occupants and/or site escort at the time of the site visit.
- For the purpose of estimating the approximate direction of groundwater flow in the absence of site specific groundwater data, unless indicated otherwise, Hillmann has assumed that the gradient of groundwater flow follows the surface topography of the Property and immediate surrounding area.

## 2.6 General Limitations and Exceptions

# 2.6.1 Limitations

The report turnaround time specified by the contract agreement for this assessment may present a limitation to Hillmann's ability to access and review pertinent regulatory agency records. Such limitations, if encountered, are further specified in Section 4.4.

Significant limitations related to the condition or accessibility of the Property at the time of the site reconnaissance, if encountered, are reported in Section 5.1.

# 2.6.2 Other Exceptions or Deletions

No other exceptions or deletions from the ASTM Standard E 1527-13 are reported.

# 2.6.3 Special Terms and Conditions

Hillmann has prepared this Phase I Environmental Site Assessment using reasonable efforts in each phase of its work to identify recognized environmental conditions associated with hazardous substances, wastes and petroleum products at the Property. Findings within this report are based on information collected from observations made on the day of the site reconnaissance and from reasonably ascertainable information obtained from governing public agencies and private sources.

This report is not definitive and should not be assumed to be a complete or specific definition of the conditions above or below grade. Information in this report is not intended to be used as a construction document and should not be used for demolition, renovation, site development, redevelopment, or other construction purposes. Hillmann makes no representation or warranty that the past or current operations at the Property are, or have been, in compliance with all applicable federal, state and local laws, regulations and codes.

Findings, conclusions and recommendations presented in this report are based on our visual observations of the Property, interviews conducted, the records reviewed, information provided by

the Client, and/or a review of readily available and supplied drawings and documents. Hillmann relies upon the information, whether written, graphic or verbal, provided by the Property contact(s) or as shown on any documents reviewed or received from the Property contact, owner or agent, or municipal source; and assumes that information to be true and correct. Although there may have been some degree of overlap in the information provided by these various sources, Hillmann did not attempt to independently verify the accuracy or completeness of all information reviewed or received during the course of this assessment. Hillmann can neither warrant nor guarantee the accuracy or completeness of information that was obtained from ostensibly knowledgeable individuals, regulatory agency representatives or other secondary sources.

Regardless of the findings stated in this report, Hillmann is not responsible for consequences or conditions arising from facts that were concealed, withheld or not fully disclosed at the time the assessment was conducted.

This report does not warrant against future operations or conditions, nor does it warrant against operations or conditions present of a type or at a location not investigated.

The regulatory database report provided is based on an evaluation of the data collected and compiled by a contracted data research company. The regulatory research is designed to meet the requirements of ASTM Standard E 1527-13. Hillmann can neither warrant nor guarantee the accuracy or completeness of the information obtained from the regulatory database report provider during the course of this assessment.

Subsurface conditions may differ from the conditions implied by the surface observations and can only be reliably evaluated through intrusive techniques.

Reasonable efforts have been made during this assessment to identify aboveground and underground storage tanks and ancillary equipment. "Reasonable efforts" are limited to information gained from visual observation of largely unobstructed areas, recorded database information held in public record and available information gathered from interviews. Such methods may not identify surficial and subsurface features that may have been hidden from view due to parked automobiles and other vehicles, snow cover, vegetative growth, pavement, construction or debris pile storage or incorrect information from sources.

Hillmann is not a professional title insurance firm and makes no guarantee, explicit or implied, that the records which were reviewed represent a comprehensive or precise delineation of past Property ownership or tenancy for legal purposes.

The ASTM E1527-13 standard states that recommendations are not required to be included in a Phase I ESA report; however, further that recommendations are an additional service that may be useful in the User's analysis of landowner liability protections or business environmental risks; and that the User should consider whether recommendations for additional inquiries or other services are desired.

The recommended response actions to the identified RECs presented in Section 1.3, if any, are not intended to represent the only course(s) of action to take; nor does it imply any opinion as to the timing of the action. Furthermore, it is emphasized that additional response actions may become warranted depending on the outcome of the initial action(s) taken. Hillmann advises that

consultation with legal counsel familiar with environmental and real estate law may be beneficial to the decision making process for the type and timing of a response action to identified RECs, if any.

Due to the limited nature of our review of potential Business Environmental Risks, the User of the report should consider whether to take additional action(s) to further define, properly manage and/or mitigate potential BERs.

In the event of any conflict between the terms and conditions of this report and the terms and conditions of the consulting services agreement for this project, the consulting services agreement shall control.

# 3.0 USER PROVIDED INFORMATION

The term "User" is defined by ASTM as the party seeking to use Practice E1527 to complete an environmental site assessment of the Property; specifically, the entities named on the front cover to which the report has been addressed.

#### 3.1 Prior Environmental Reports/Documentation

No prior environmental reports or documentation were obtained.

#### 3.2 User Questionnaire

Section 6 of the ASTM E1527-13 standard describes certain tasks required to be performed by the report User in order to qualify for landowner liability protections to CERCLA liability. To assist the report User to meet these requirements, and as recommended by the ASTM E1527-13 standard, a Questionnaire of inquiries (User Questionnaire) specified in 40 CFR 312.25, 312.28, 312.29, 312.30, and 312.31 has been provided to the original report User. The following is a summary of the User's response:

Question:	Yes/No:	Detail:
Environmental liens that are filed or recorded against the		
property:		
Did a search of recorded land title records identify any	No	
environmental liens filed or recorded against the property under		
federal, tribal, state or local law?		
Activity and use limitations that are in place on the property		
or that have been filed or recorded against the property:		
Did a search of recorded land title records (or judicial records		
where appropriate, identify any AULs, such as engineering	No	
controls, land use restrictions or institutional controls that are in		
place at the property and/or have been filed or recorded against		
the property under federal, tribal, state or local law?		
Specialized knowledge or experience of the person seeking to		
qualify for the LLP:		
Do you have any specialized knowledge or experience related to		
the property or nearby properties? For example, are you	No	
involved in the same line of business as the current or former	110	
occupants of the property or an adjoining property so that you		
would have specialized knowledge of the chemicals and		
processes used by this type of business?		
Relationship of the purchase price to the fair market value		
of the property if it were not contaminated:		
Does the purchase price being paid for this property reasonably		
reflect the fair market value of the property? If you conclude	Yes	
that there is a difference, have you considered whether the lower	105	
purchase price is because contamination is known or believed to		
be present at the property?		

<b>Commonly Known or Reasonably Ascertainable</b> <b>Information:</b> Are you aware of commonly known or reasonably ascertainable information about the property that would help the environmental professional to identify conditions indicative of releases or threatened releases? For example,		
-Do you know the past uses of the property?	No	
-Do you know of specific chemicals that are present or were once present at the property?	No	
-Do you know of spills or other chemical releases that have taken place at the property?	No	
-Do you know of any environmental cleanups that have taken place at the property?	No	
The degree of obviousness of the presence or likely presence of contamination at the property, and the ability to detect the contamination by appropriate investigation: Based on your knowledge and experience related to the property are there any obvious indicators that point to the presence or likely presence of releases at the property?	No	
<b>Litigation/Administrative Proceedings/Government Notices</b> As the User of this ESA, do you have knowledge of (1) any pending, threatened, or past litigation relevant to hazardous substances or petroleum products in, on, or from the property; (2) any pending, threatened, or past administrative proceedings relevant to hazardous substances or petroleum products in, on or from the property; and (3) any notices from any governmental entity regarding any possible violation of environmental laws or possible liability relating to hazardous substances or petroleum products.	No	

NR-no response

#### 3.3 Reason for Performing Phase I ESA

Hillmann assumes that the Phase I ESA was being performed in order to qualify for landowner liability protection to CERCLA liability.

# 4.0 **RECORDS REVIEW**

#### 4.1 Physical Setting Sources

The following physical setting sources were reviewed:

Source	Discussion
USGS 7.5 minute	The Property lies at an elevation of approximately 1,400 to 1,550 feet above mean sea level
Topographic Map	on the Perris, California Quadrangle map. The topography indicated by the map appeared
Data: (EDR Geocheck-	to be sloping downward towards the east-southeast. The closest downgradient waterbody
Physical Setting Source Addendum)	is an unnamed channel adjoining to the southeast of the Property.
USDA SCS Soil Data:	The dominant soil component at the Property is identified as Greenfield. Greenfield soils
(EDR Geocheck-Physical	have a sandy loam surface texture with moderate infiltration rates. They have deep and
Setting Source Addendum)	moderately deep, moderately well and well drained soils with moderately coarse textures.
Geologic Data:	The geologic formation in the vicinity of the Property is described as a stratified sequence
(EDR Geocheck-Physical	of the Mesozoic Era, Cretaceous System, and Cretaceous Granitic Rock Series.
Setting Source Addendum)	
Additional Sources/	N/A
Data:	
Groundwater Flow	Based on a review of the above information as well as observation of the site, the direction
Discussion:	of shallow groundwater flow at the site is inferred to be generally towards the east-
	southeast.

## 4.2 Historical Use – Property and Adjoining Properties

Hillmann has conducted research in order to help identify the likelihood of past uses having led to recognized environmental conditions in connection with the Property. Standard historical sources have been sought in an attempt to document the past uses of the Property as far back as it can be shown that the Property contained structures; or from the time the Property was first used for residential, agricultural, commercial, industrial or governmental purposes.

#### 4.2.1 Fire Insurance Maps

Hillmann obtained a Certified Sanborn Map Report from EDR in order to research published historic fire insurance maps for the Property and surrounding area. A copy of the report is included in Appendix D. The following is a summary of site use information interpreted from a review of the report:

Year(s)	Description		
	Property	(no coverage)	
	Adjoining		
	Properties		

## 4.2.2 City Directories

The following is a generalized summary of the findings of City Directory Research for past occupants of the Property, indicating occupants and the years indicated by the listings.

Property		
Occupant(s)	Appr. Date Range	
None identified		

Hillmann also reviewed the EDR City Directory Abstract report for listings of historic occupants of the adjoining properties. The following is a general summary of listings of historic adjoining property occupants:

Adjoining Properties			
Address(es)Historic Occupant(s)Appr. Date Range			
	None identified.		

## 4.2.3 Historical Topographic Map Review

Hillmann reviewed historic topographic maps of the Property online at <u>www.historicaerials.com</u>. The following details related to site usage were indicated by the topographic maps:

Year(s)		Summary		
1901	Property	Several unpaved roads are depicted on the Property. No improvements or other special depictions are shown.		
1901	Adjoining Properties	The Lakeview Line railroad tracks are depicted adjoining to the southeast. No improvements or other special depictions are shown.		
1942, 1943,	Property	An unpaved road runs north to south and east to west. A levee associated with a channel is located at the southeastern corner of the Property. No improvements or other special depictions are shown.		
•	Adjoining Properties	An aqueduct is adjoining to the north and a levee associated with an unnamed channel is adjoining to the southeast. No improvements or other special depictions are shown.		
1967, 1973,	Property	Martin Street is present at the northwestern corner of the Property. An unpaved road runs east to west. No improvements or other special depictions are shown.		
1979	Adjoining Properties	Residential or small commercial structures are depicted to the northwest and to the west; no improvements are depicted to the north, east, and south.		
2012	Property	Several paved roads are on the northern portion of the Property. The San Jacinto River runs through the southeastern corner of the Property. No improvements or other special depictions are shown.		
	Adjoining Properties	The Colorado River Aqueduct is adjoining to the north. The San Jacinto River is adjoining to the southeast. No improvements or other special depictions are shown.		

## 4.2.4 Aerial Photograph Review

Hillmann reviewed historic aerial photographs of the Property online at <u>www.historicaerials.com</u>. The following interpretation of land usage was made by review of the aerial photographs:

Year(s)	Summary			
	Property	The Property appears to be agricultural land. What appears to be a stream or creek		
1938		bisects the southeastern corner of the Property.		
1750	Adjoining	The west adjoining area appears to be agricultural land. What appears to be a stream		
	Properties	or creek is adjoining to the east. The other surrounding areas appear to be vacant land.		
	Property	The Property appears to be agricultural land. What appears to be a stream or creek		
1040 1052		bisects the southeastern corner of the Property.		
1949, 1953, 1966, 1976	Adjoining	The north, east, and west adjoining areas appear to be agricultural land. What appears		
1900, 1970	Properties	to be a stream or creek is adjoining to the east. The other surrounding areas appear to		
		be vacant land.		
	<b>Property</b> The Property appears to be agricultural land. What appears to be a stream or			
		bisects the southeastern corner of the Property.		
1980, 1985 <b>Adjoining</b>		The northeast, east, and southeast adjoining areas appear to be agricultural land. What		
	Properties	appears to be a stream or creek is adjoining to the east. A pond is present on the south		
		adjoining site. The other surrounding areas appear to be vacant land.		
1994, 1996,	Property	The Property appears to be vacant land.		
2002, 2005,	Adjoining	The southeast adjoining area appears to be agricultural land. What appears to be a		
2010, 2014,	Properties	stream or creek is adjoining to the east. A pond is present on the south adjoining site.		
2016	_	The other surrounding areas appear to be vacant land.		

## 4.2.5 EDR High-Risk Historical Records

The EDR Radius  $Map^{TM}$  report, which will be discussed in greater detail in Section 4.3, provided a search of proprietary databases of potential historical high-risk uses at or in the vicinity of the Property. These databases include EDR Historic Cleaners – a database of property addresses with records of historical occupancy by suspected cleaners businesses; EDR Historic Auto – a database of property addresses with records of historical occupancy by potential automotive gas/filling stations and repair facilities; and EDR MGP - a database of sites historically occupied by manufactured gas plants and related facilities.

EDR Historic Cleaners	No on-site or adjoining listings identified.	
EDR Historic Auto	No on-site or adjoining listings identified.	
EDR MGP	No listings identified within 1-mile search distance.	

#### 4.2.6 Petroleum/Natural Gas Well Review

Hillmann reviewed historical record sources for evidence of historic petroleum and/or natural gas wells at the Property. In addition, Hillmann conducted a search of the property location on the Division of Oil, Gas & Geothermal Resources (DOGGR) Well Finder database (<u>http://maps.conservation.ca.gov/doggr/index.html</u>). No record of any historical petroleum/natural gas wells at the Property was identified.

#### 4.2.7 Additional Historical Data

No additional historical data was obtained.

#### 4.2.8 Summary of Identified Historic Uses

The following table presents a summary of the types and approximate timeframes of identified prior uses of the Property:

Property			
Years (Approx.) Use			
1938 to 1996	Agricultural land		
2002 to Present	Undeveloped land		

The following table presents a summary of the types of identified prior uses of the adjoining properties:

Adjoining Properties				
Years (Approx.) Use				
1938 to Present	Undeveloped or agricultural land			

#### 4.2.9 Historical Records Data Failure

The ASTM E1527-13 standard defines data failure as a failure to achieve the ASTM specified historical research objectives after reviewing the standard historical sources that are reasonably ascertainable and likely to be useful. The objective is to identify all obvious uses of the property from the present, back to the property's first developed use, or back to 1940, whichever is earlier. Furthermore, records of historic use/conditions should be sought in intervals no less than approximately five years, unless the property conditions appear unchanged over a longer interval.

Objective	Met?	Detail	Significant Data Gap?
First developed use/date determined?	Yes	Earliest records indicate agricultural uses in 1938.	No
Record sources at 5-year intervals back to 1940 or first developed use?	No	Records gaps between 1943 and 1949, 1953 and 1966, 1967 and 1973, 1985 and 1994, and 1996 and 2002; however, site conditions likely unchanged during these intervals.	No
All obvious prior uses identified?	Yes	See Section 4.2.8.	No

Please refer to Section 2.3 for additional discussion of data gaps and their significance to the findings of the assessment.

#### 4.2.10 Historic Uses REC Discussion

The Property was historically developed for agricultural uses as early as 1938 until at least 1985. This use suggests the historical application of pesticides during this time, which could have accumulated in the shallow soils at that time. The Property remained as vacant land since the late 1980s. The former use of the Property as agricultural land may have contributed to accumulated pesticides in the shallow soils and is considered to be a REC in connection with the Property.

## 4.3 Standard Environmental Record Sources

Hillmann obtained a regulatory database report, titled EDR Radius Map<sup>TM</sup> Report, from Environmental Data Resources of Shelton, CT. The report provided a search of standard

environmental record sources in general accordance with the requirements of the ASTM E1527-13. Hillmann has reviewed the regulatory database report, and a summary of findings has been presented in the following tables and report sections. Hillmann has also reviewed the list of unmapped sites (a.k.a. "Orphan List" sites). Unmapped sites identified as falling within an applicable specific search distance or warranting discussion in the report, if any, have been included in the information presented below. Detailed descriptions of the meaning and significance of the regulatory databases can be found in the regulatory database report in Appendix E.

Regulatory Database	Search Distance	Property Listed?	Adj. Properties Listed?	Total Listings Within Search Distance
Fed. NPL/Proposed NPL	1-mile	No	No	0
Fed. Delisted NPL	<sup>1</sup> /2-mile	No	No	0
Fed. SEMS	<sup>1</sup> /2-mile	No	No	0
Fed. SEMS-ARCHIVE	<sup>1</sup> /2-mile	No	No	0
Fed. RCRA CORRACTS	1-mile	No	No	0
Fed. RCRA TSD	<sup>1</sup> /2-mile	No	No	0
Fed. RCRA LQG	Site & Adj.	No	No	
Fed. RCRA SQG	Site & Adj.	No	No	
Fed. RCRA CESQG	Site & Adj.	No	No	
Fed. ENG Control List	Site	No		
Fed. INST Control List	Site	No		
Fed. ERNS	Site	No		
State/Tribal Hazardous Waste Site	1-mile	No	No	6
State/Tribal Landfill/Solid Waste	<sup>1</sup> /2-mile	No	No	0
State/Tribal Leaking Storage Tanks	<sup>1</sup> /2-mile	No	No	3
State/Tribal Registered Storage Tanks	Site & Adj.	No	No	
State/Tribal Eng. Control List	Site	No		
State/Tribal Inst. Control List	Site	No		
State/Tribal Voluntary Cleanup Sites	<sup>1</sup> /2-mile	No	No	0
State/Tribal Brownfields	¹⁄₂-mile	No	No	0
Supplemental Regulatory Databases	Site & Adj.	No	No	

# 4.3.1 Property Listings

The Property was not identified on the databases searched by EDR.

# 4.3.2 Adjoining Property Listings

The adjoining properties were not identified on the databases searched by EDR.

# 4.3.3 ASTM Search Distance Findings

The following is a summary of the findings of the regulatory database review with regard to sites identified as located within the ASTM specified search distance surrounding the Property. In order to keep this report informative and yet concise, Hillmann has provided a brief discussion of the listed site(s) for each database category that appears most likely to impact the Property based on distance, topography and/or case status. A copy of the full regulatory database report, including available details of all listed sites, is included in Appendix E.

Note that listings for the following databases, if identified, would be discussed above in Sections 4.3.1 and 4.3.2: Registered Storage Tanks, Federal RCRA Generators, Federal and State INST and ENG Controls, ERNS.)

Federal NPL: No NPL listings were identified within a one-mile radius of the Property.

Federal Delisted NPL: No DNPL listings were identified within a <sup>1</sup>/<sub>2</sub>-mile radius of the Property.

**Federal SEMS (formerly CERCLIS):** No SEMS listings were identified within a <sup>1</sup>/<sub>2</sub>-mile radius of the Property.

**Federal SEMS-ARCHIVE (former CERC-NFRAP):** No SEMS-ARCHIVE listings were identified within <sup>1</sup>/<sub>2</sub>-mile radius of the Property.

**Federal RCRA-CORRACTS:** No CORRACTS listings were identified within a one-mile radius of the Property.

Federal RCRA-TSD: No TSD listings were identified within a <sup>1</sup>/<sub>2</sub>-mile radius of the Property.

**State/Tribal Hazardous Waste Sites:** Six (6) SHWS listings were identified within a one-mile radius of the Property on the EnviroStor database. The closest off-site listing identified as Preissman Ranch Elem/Mid (2100 Rider Street), is located approximately 3,538 feet to the west-northwest and is upgradient relative to the Property. This is listed as a school investigation by the DTSC due to potential pesticide contamination from previous agricultural uses. The current status is listed as "No Further Action" as of September 26, 2001. Based on the distance and the status, this facility is not considered a REC in connection to the Property.

Based on the distance and/or status, none of the other listings are considered RECs in connection with the Property.

**State/Tribal Landfill/Solid Waste Disposal Sites:** No SWF/LF listings were identified within a <sup>1</sup>/<sub>2</sub>-mile radius of the Property.

**State/Tribal Leaking Storage Tanks:** Three (3) LUST listings were identified within a <sup>1</sup>/<sub>2</sub>-mile radius of the Property. The closest off-site listing identified as Tava Development (12<sup>th</sup> Street), is located approximately 4,440 feet to the east-southeast and is downgradient relative to the Property. This site is listed on the LUST database due to impacts to soil with gasoline. The LUST case received regulatory closure on July 27, 1993. Based on the regulatory closure received, this site is not considered a REC in connection with the Property.

Based on the distance and/or status, none of the other listings are considered RECs in connection with the Property.

**State/Tribal Voluntary Cleanup Sites:** No VCP listings were identified within a <sup>1</sup>/<sub>2</sub>-mile radius of the Property.

**State/Tribal Brownfields:** No BROWNFIELDS listings were identified within a <sup>1</sup>/<sub>2</sub>-mile radius of the Property.

Review of the sites identified within the ASTM search parameters did not identify any nearby or surrounding area sites that are considered to be a REC in connection with the Property, unless as discussed otherwise previously in this section.

## 4.3.4 Tier I Vapor Encroachment Screening

Hillmann reviewed adjoining and vicinity database sites to identify potential off-site sources of subsurface vapor encroachment. This review was based upon the current ASTM "Standard Guide for Vapor Encroachment Screening on Property Involved in Real Estate Transactions" (ASTM E 2600-15); and also utilizing the "Methodology for Identifying the Area of Concern Around a Property Potentially Impacted by Vapor Migration from Nearby Contaminated Sources" (Buonicore, 2011-S-103-AWMA). Vicinity database sites pertaining to non-petroleum product releases within 1,760 feet of the Property in the up-gradient direction, 365 feet of the Property in the cross gradient direction and 100 feet of the Property in the down gradient direction; and vicinity database sites pertaining to petroleum product releases within 528 feet of the Property in the up-gradient direction, 165 feet of the Property in the cross gradient direction and 100 feet of the Property in the down gradient direction were reviewed to identify active contamination sites with the potential to affect subsurface vapor conditions at the subject property. The potential for vapor encroachment was considered in assessing whether or not a REC exists in connection with the Property when reviewing applicable sites within those distances.

Hillmann did not identify sites with active petroleum or non-petroleum releases within the search criteria specified in the preceding paragraph that are considered to be RECs due to a risk of vapor encroachment.

## 4.4 Additional Environmental Record Sources

# 4.4.1 Supplemental Database Listings

Hillmann reviewed the regulatory database report for listings on supplemental databases that were searched in addition to the Standard Environmental Record Sources. Any property or adjoining property listings on such databases, if identified, would be discussed in Section 4.3.1 and 4.3.2. None of the other supplemental database listings identified by the regulatory database report are considered to be a REC in connection with the Property.

# 4.4.2 Local Agency & Internet Research

Hillmann has submitted requests to local and municipal agencies for pertinent records pertaining to the Property, particularly with regard to potential environmental concerns such as petroleum storage tanks, storage and usage of hazardous substances and petroleum products, and/or known or suspected environmental contamination. Hillmann also conducted online research of government environmental regulatory databases where available, as well as a general cursory internet search of the Property address, for information indicative of a REC. The following table summarizes the findings of the research:

Source	Type of Request	Outcome
Environmental Protection Agency (EPA)	FOIA Request	This agency is unable to conduct a search without a proper address.
Riverside County Agricultural Commission	FOIA Request	A response has not been received.
Department of Toxic Substances Control (DTSC)	FOIA Request	This agency is unable to conduct a search without a proper address.
Regional Water Quality Control Board (RWQCB)	FOIA Request	This agency is unable to conduct a search without a proper address.
South Coast Air Quality Management District (SCAQMD)	FOIA Request	This agency is unable to conduct a search without a proper address.
Riverside County Geographical Information System (GIS)	On-line search	No information indicative of a REC was identified.
CA DTSC EnviroStor database <u>http://www.envirostor.</u> dtsc.ca.gov/public/	Internet	The Property area was searched, no results for the Property were found.
CA GeoTracker database http://geotracker.water boards.ca.gov/	Internet	The Property area was searched, no results for the Property were found.
USEPA Envirofacts search http://www.epa.gov/enviro/i ndex.html	Internet	The Property area was searched, no results for the Property were found.
www.google.com	On-line search	Search results did not identify evidence of RECs associated with the Property.
www.realquest.com	On-line search	Basic Property information such as parcel number was collected. Pertinent information, where obtained, is referenced in the appropriate sections of this report.
Other:	NA	

# 5.0 SITE RECONNAISSANCE

## 5.1 Methodology and Limiting Conditions

The site reconnaissance consisted of visual and/or physical observations of the Property and improvements, adjoining properties as viewed from the Property boundaries and the surrounding area based on visual observations from adjoining public thoroughfares. Building exteriors were observed at ground level, unless otherwise indicated. Where applicable, Hillmann accessed and observed representative areas of building interiors to the extent they were made safely accessible with the cooperation of the site escort.

Site Inspection Personnel:	Mr. Davis Tang
Property Escort/Company:	None
Inspection Date:	April 4, 2019
Weather Conditions:	Clear, 75 ° F

## 5.1.1 Significant Inaccessible Areas

No significant areas were excluded from Hillmann's visual inspection. However, Hillmann notes that the entire Property was overgrown with vegetation, which caused difficulty associated with clear visual observations of the ground.

## 5.2 General Site Setting

## 5.2.1 Site and Vicinity Characteristics

The Property is characterized as undeveloped and overgrown with vegetation. The vicinity is characterized as undeveloped and agricultural land.

Hillmann observed a buried water pipeline associated with the Eastern Municipal Water District (EMWD) at the north central portion of the Property. Hillmann notes that additional buried pipelines may exists in other areas of the Property and recommends contacting the EMWD prior to excavation activities.

## 5.2.2 Topographic Characteristics

The terrain of the Property appeared to be mostly flat with portions of a mountain and hill. Hillmann did not observe evidence of standing or pooling liquids on the Property.

## 5.2.3 General Description of Structures

The Property is undeveloped and there are no structures present.

## 5.2.4 Sources of Heating and Cooling

The Property is undeveloped and there are no sources of heating or cooling.

## 5.2.5 Potable Water Source/Sewage Disposal System

Potable water and sewage disposal services are provided to the area by the public utility.

#### 5.2.6 Current Use(s) of the Property

The Property is currently undeveloped.

#### 5.2.7 Past Use(s) of the Property

No obvious indication of past Property usage likely to have involved the use, treatment, storage, disposal or generation of hazardous substances or petroleum products was observed at the time of the site visit. Please refer to Section 4.4 for findings of historical site use research.

#### 5.2.8 Current Use(s) of the Adjoining Properties

The following table describes the current uses of the adjoining properties:

Dir	Street Address	Description
Ν	None	Vacant land
E	None	Vacant land
SE	Unknown	Agricultural land
S	None	Vacant land
W	None	Vacant land

#### **5.2.9** Past Use(s) of the Adjoining Properties

No indication of past uses of the adjoining properties was noted at the time of the site visit. Please refer to Section 4.2 for the findings of historical site use research.

#### 5.2.10 Current/Past Uses of Surrounding Area

The vicinity of the Property consists primarily of undeveloped or agricultural land. No indications of past Property uses that differ substantially from current conditions were observed at the time of the site visit.

## 5.3 Interior & Exterior Observations

## 5.3.1 Storage/Usage of Hazardous Substances and Petroleum Products

The following hazardous substances and petroleum products were observed to be stored and used by property occupants:

Occupant	Substance	<b>Qty/Container Type</b>	Storage Conditions
(none)			

#### 5.3.2 Drums

No drums were observed on the Property at the time of the site reconnaissance.

#### 5.3.3 Unidentified Substance Containers

No unidentified containers suspected of containing hazardous substances or petroleum products were observed on the Property at the time of site reconnaissance.

#### 5.3.4 Other Hazardous Substances/Petroleum Products

No other hazardous substances or petroleum products were observed on the Property at the time of site reconnaissance.

#### 5.3.5 Bulk Petroleum/Hazardous Material Storage Tanks

The following storage tanks for bulk petroleum or hazardous material storage were identified or reported to be present; or are suspected to be present based on visual observations:

AST/ UST	Product	Capacity	Construction	Year Installed	Status	Location/Notes
(none)						

#### 5.3.6 PCBs in Electrical/Hydraulic Equipment

No electrical or hydraulic equipment suspected of containing PCBs was identified at the Property.

#### 5.3.7 Odors

No strong, unusual or pungent odors were noted on the Property at the time of site reconnaissance.

#### 5.3.8 Pools of Liquid

No standing water or pools of liquid likely to contain hazardous substances or petroleum products were observed at the Property at the time of site reconnaissance.

#### 5.3.9 Interior Stains or Corrosion

No interior stains or corrosion due to hazardous substance/petroleum products spills/releases were observed on the Property.

#### 5.3.10 Interior Drains/Sumps

No floor drains or sump pits were noted at the Property other than for storm water or sewage management.

## 5.3.11 Exterior Pits/Ponds/Lagoons

No evidence of exterior pits, ponds or lagoons was identified on the Property in connection with waste treatment or disposal.

## 5.3.12 Stained Soil, Pavement/Stressed Vegetation

No stained soil, pavement or stressed vegetation was observed at the Property.

## 5.3.13 On-Site Solid Waste Disposal/Fill Material

Hillmann observed evidence of nuisance trash and debris dumped in various locations throughout the Property.

No evidence of recently deposited fill materials was observed at the Property at the time of site reconnaissance.

## 5.3.14 Wastewater

Storm water runoff generated on-site are discharged into a nearby catch basin or the southeast adjoining stream/creek. No other waste discharges were observed at the Property.

# 5.3.15 Septic Systems

No indication of a septic system was noted on the Property.

# 5.3.16 Wells

No indication of a well was observed on the Property.

# 5.3.17 Railroad Spurs

No railroad spurs were observed on the Property.

# 6.0 INTERVIEWS

Subject	Name/Affiliation	Summary
Property Owner / Representative	Not applicable	The Property owner / representative was not available for interview at the time of the assessment.
Property Occupants	Not applicable	Property occupants were not available for interview at the time of the assessment.
Past Owners, Occupants, Operators	Not applicable	Past owners/occupants of the Property were not available for interview at the time of the assessment.
Owners/Occupants of Adjoining or Nearby Properties	Not applicable	The Property was not an abandoned property with evidence of unauthorized uses or uncontrolled access; therefore, interviews with adjoining or nearby property owners or occupants were not conducted.

#### 6.1 Interviews with Past and Present Owners and Occupants

#### 6.2 Interviews with State and/or Local Government Officials

Written and on-line requests for environmental records of the Property from State and Local governmental agencies are detailed in Section 4.4.2.

# 7.0 BUSINESS ENVIRONMENTAL RISKS

In accordance with the contract agreement for this assessment, Hillmann has performed cursory reviews of several potential Business Environmental Risks (also known as "Non-Scope Considerations"). The ASTM E1527-13 standard defines the term business environmental risk (BER) as, "a risk which can have a material environmental or environmentally-driven impact on the business associated with the current or planned use of a parcel of commercial real estate, not necessarily limited to those environmental issues required to be investigated in this practice."

#### 7.1 Asbestos-Containing Material (ACM)

The contracted scope of work included a cursory visual screening of the accessed portions of buildings at the Property built prior to 1990 for suspect asbestos containing materials (ACM). The information provided in this section, where applicable, is limited to identification of potential suspect materials and their general condition. This is not intended to be a comprehensive survey for the presence of ACM, and no testing has been conducted.

There are no permanent buildings on the Property. Therefore, a screening for asbestos is not applicable to this assessment

## 7.2 Lead-Based Paint

The contracted scope of work included a cursory visual screening of the condition of painted surfaces in the accessed areas of residential buildings/units built prior to 1980. This is not intended to constitute a comprehensive survey for LBP or potential lead hazards, and no testing has been conducted.

There are no permanent buildings on the Property. Therefore, a screening for lead-based paint is not applicable to this assessment.

#### 7.3 Radon

Hillmann reviewed data compiled by the USEPA, as summarized by the regulatory database report, which indicated that the Property is located in an area with a moderate potential for radon concentrations that exceed current USEPA action guidelines. Riverside County is classified as a Zone 2 or 'moderate risk' area for radon.

## 7.4 Mold/Microbial Damage

As per the contracted scope of work, Hillmann conducted a cursory visual screening of the accessed areas of the building for evidence of significant damage to building materials and finishes as result of moisture intrusion and/or mold/microbial growth.

There are no permanent buildings on the Property. Therefore, a screening for mold is not applicable to this assessment.

# 8.0 REFERENCES

ASTM E1527-13-Standard Practice for Environmental Site Assessments: Phase I Environmental Site Assessment Process; ASTM International, 2013

ASTM E12600-15-Standard Guide for Vapor Encroachment Screening on Property Involved in Real Estate Transaction, ASTM International, 2015

EDR Radius Map Report with GeoCheck<sup>TM</sup>, Environmental Data Resources, 2017

EDR City Directory Abstract Report, Environmental Data Resources, 2017

EDR Aerial Photo Decade Package, Environmental Data Resources, 2017

EDR Historical Topo Map Report, Environmental Data Resources, 2017

EDR Sanborn Map Report, Environmental Data Resources, 2017

www.historicaerials.com

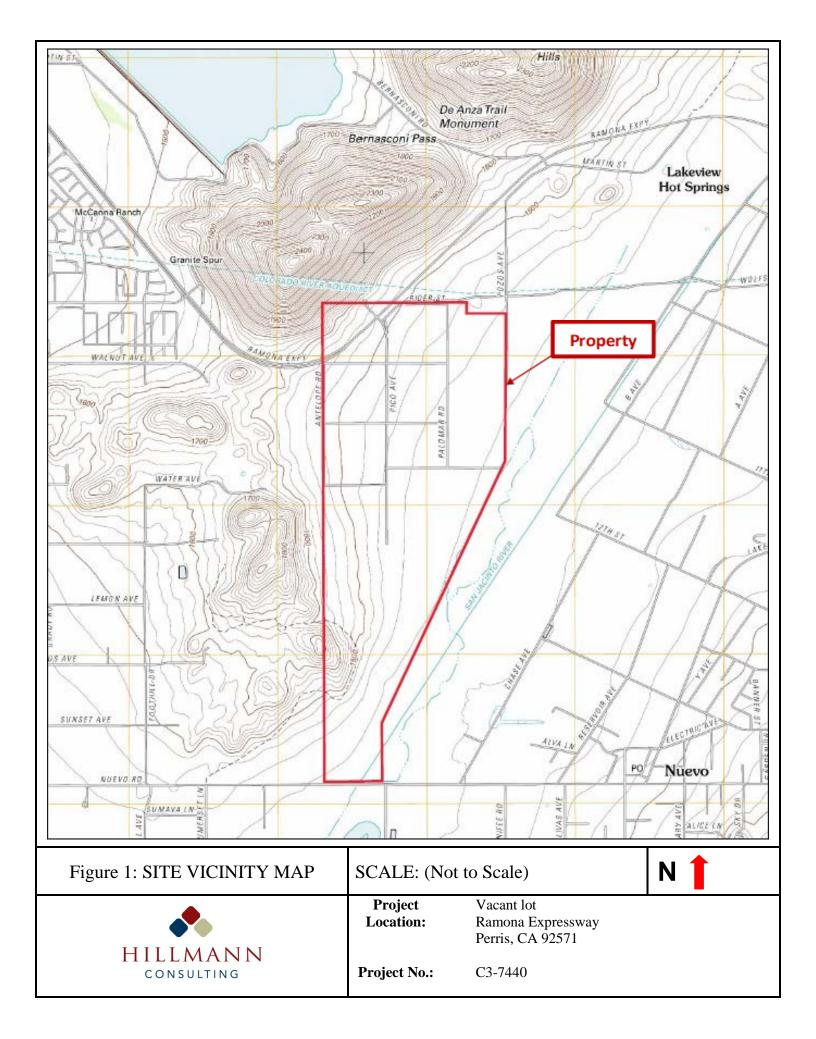
Methodology for Identifying the Area of Concern Around a Property Potentially Impacted by Vapor Migration from Nearby Contaminated Sources; A. Buonicore, 2011.

# 9.0 APPENDICES

Appendix A	Site Diagram / Vicinity Map
Appendix B	Site Photographs
Appendix C	Questionnaires / User Provided Information
Appendix D	Historical Records Documentation
Appendix E	Regulatory Records Documentation
Appendix F	Other Documents
Appendix G	Project Personnel Qualifications

# APPENDIX A

# SITE DIAGRAM / VICINITY MAP







Vacant lot Ramona Expressway Perris, CA 92571

Project No.: C3-7440

Project

Location:

# APPENDIX B

# SITE PHOTOGRAPHS

#### PHOTO LOG Ramona Expressway Perris, CA 92571 C3-7440



View of the northwestern portion of the Property, facing northwest




View of a stormwater drainage hub



View of the northwestern portion of the Property, facing west



View of the interior of the drainage hub



View of the central portion of the Property, facing east



View of the central portion of the Property, facing west

#### PHOTO LOG Ramona Expressway Perris, CA 92571 C3-7440



View of the EMWD water pipeline



View of the nuisance trash on the Property.



View of the southern portion of the Property, facing east



View of the southern portion of the Property, facing west



View of the catch basin



View of the southern portion of the Property, facing north

## **APPENDIX C**

## QUESTIONNAIRES/USER PROVIDED INFORMATION



## PHASE I ESA - ENVIRONMENTAL QUESTIONNAIRE

<u>Instructions</u>: This questionnaire should be completed by the property owner, or representative(s) designated by the owner as being most knowledgeable of the physical characteristics, site use history and environmental condition of the subject property. Please complete, sign at bottom of page 5, and return to Hillmann via email, or in person during the site inspection. *Hillmann contact name*: \_\_\_\_\_\_*Email*:\_\_\_\_\_@*hillmannconsulting.com* 

<u>Document Request/Environmental Report Disclosure:</u> Copies of existing environmental reports and other documents pertinent to the environmental condition of the Property are requested for review. This includes, but is not necessarily limited to, the following types of documents.

- Environmental assessments (Phase I ESA, Transaction screen ESA, Preliminary Assessments, etc.)
- Subsurface or water testing: (Phase II, site investigation, subsurface testing, drinking water, groundwater monitoring, etc.)
- Site remediation documents, and any associated regulatory correspondences
- Petroleum storage tank testing/closure reports, and any associated regulatory documents.
- Building survey/inspection/testing reports for asbestos, lead, mold or radon; any associated O&M documents
- Environmental permits/registrations/certifications (bulk petroleum, waste discharge, emissions, potable wells, etc.).
- Environmental/health/fire code regulatory violations or citations

	Property Details				
Street address(es) City, ST ZIP:	Property ownership entity and primary contact person: (name/company/ph#/email):				
Tax ID: (block/lot or APN)	Contact's affiliation to owner: (if other than the owner)				
Property size: (acres or SF)	Questionnaire completed by: (if different than above)				
Total bldg. area:	No. of years at, or familiar, with the Property:				
Number of residential units If residential:	No. of years-current ownership:				
Date(s) of bldg construction:	Prior owner name/contact info: (if owned <5 yrs)				

Current Non-Residential Occupants & Type of Use (For facilities with $\geq 10$ non-residential occupants, please provide a copy of the latest rent roll in lieu of completing the table below)					
Occupant Name:	Type of Use:	NAICS # (if known)	Appx # yrs at Property		

Your Property. Our Priority. Making a better future for all the communities we touch. www.HillmannConsulting.com



Utilities and Services:									
Туре	Yes	No	NA	Name of Provider	Туре	Yes	No	NA	Name of Provider
Water:					Fuel Oil:				
Sewer:					HVAC Maint:				
Power:					Elev Maint:				
Nat Gas:					Septic Maint:				
Pest Control:					Pool Maint:				

Please a	nswer each question. Check "D/K" for "Don't Know". Additional space for comments/details is pro	<u>vided o</u>	on Page	e 5.
	Previous Environmental Investigations			
1.	Have any previous environmental investigations (see list on Page 1) been performed at the			
	Property? If YES, please briefly elaborate below and forward copies of the report(s):	Yes	No	D/K
		1		
	Property & Adjoining Usage			
2.	To the best of your knowledge, is the Property or any adjoining property currently occupied or	P	ropert	y:
	formerly occupied for industrial purposes? If YES, please elaborate below:			
		Yes	No	D/K
		Adj.	. Prop	erty:
		Yes	No	D/K
3.	Is the property or any adjoining property currently used, or have they ever been used, as a gasoline	P	ropert	y:
	filling station, dry cleaning facility, automotive service/repair shop, auto body repair shop,			
	commercial printing facility, photo development laboratory shop, junkyard, landfill, or as a waste	Yes	No	D/K
	treatment, storage disposal, recycling or processing facility? If YES, please elaborate below:	Adj.	. Prop	erty:
		Yes	No	D/K
4.	Have any hazardous substances or petroleum products, unidentified waste materials, tires,			
	automotive or industrial batteries, or any other waste materials been dumped above grade, buried			
	and/or burned on the property?	Yes	No	D/K
	Bulk Storage Tanks			
5.	Are there currently, or have there been previously, any registered or unregistered above ground or	Cı	urrent	ly:
	underground storage tanks located at the Property? If YES, please provide number, size, age of			
	tanks, permits, closure reports, regulatory agency correspondence, and related information.	Yes	No	D/K
		Pr	evious	ly:
				<b>č</b>
		Yes	No	D/K
6.	Are there currently, or have there been previously, any vent pipes, or access ways indicating a fill		urrent	
	pipe protruding from the ground on the property or adjacent to any structure located on the			
	property? If YES, please elaborate below:	Yes	No	D/K
		Pr	evious	ly:
		Yes	No	D/K
7.	Are there currently, or have there been previously, any leakage of hazardous substances or	Cı	urrent	ly:
	petroleum products from above ground or underground storage tank systems at the Property?			
	If YES, please elaborate below:	Yes	No	D/K
		Pr	evious	ly:
		Yes	No	D/K



	Spills, Releases, Wastes			
8.	Are there currently, or have there been previously, any waste discharges on or adjacent to the property, other than storm water or into a municipal sanitary sewer system? <i>If YES, please elaborate below:</i>	Yes	Irrent No evious No	D/K
9.	Are there currently, or have there been previous, any septic systems, dry wells or leach fields on the property? <i>If YES, please elaborate below:</i>	Cu Yes	No No No	ly: D/K
10.	Are there currently, or have there been previously, any flooring, drains or walls located within the facility that are, or have been, stained by substances (or, in the case of drains, used for) other than water or are emanating foul odors? <i>If YES, please elaborate below:</i>	Yes	Irrent No evious No	D/K
11.	Are there currently, or have there been previously, any spills or releases of hazardous substances or petroleum products within the building(s) or on the exterior of the Property? <i>If YES, please elaborate below:</i>	Yes	nrent No evious No	D/K
12.	Has any non-native and/or contaminated fill material been deposited on the Property? <i>If YES, please elaborate below:</i>	Yes	No	D/K
13.	Have any current or former property occupants generated hazardous wastes or other wastes (such as waste oil, or medical wastes) that required non-conventional storage, handling and/or disposal methods? <i>If YES, please indicate type of waste and the name of the waste handling contractor:</i>	Yes	No	D/K
	Transformers/Hydraulic Equipment			
14.	Are any power transformers, capacitors, oil-filled switchgear or hydraulic equipment present at the Property? <i>If YES, please elaborate below; and indicate approximate age and ownership:</i>	Yes	No	D/K
15.	If hydraulic equipment is present, indicate approximate age of equipment & ownership:			
	Regulatory Disclosure			
16.	Have there been any environmental liens or governmental notification or involvement relating to past or current use or disposal of hazardous substances with respect to the property of any facility or structure located on the property? <i>If YES, please elaborate below:</i>	Yes	No	D/K
17.	If the property is served by a private well or non-public water system, have contaminants been identified in the well or system that exceed guidelines applicable to the water system, or has the well been designated as contaminated by any government environmental/health agency? ( <i>If YES, please elaborate below. If not applicable, please check</i> NO)	Yes	No	D/K



18.	Is there any environmental litigation, administrative action or cleanup action involving the property			
10.	related to a release or threatened release of any hazardous substance or petroleum product? <i>If YES</i> ,			
	please elaborate below:	Yes	No	D/K
19.	Are you aware of testing of any environmental media (soil, groundwater, surface water, etc.) at the			
	property which identified levels of contaminants in excess of regulatory standards and/or cleanup			
	guidelines? If YES, please elaborate below:	Yes	No	D/K
	Sudemies. If This, preuse endorme below.			
	Additional Environmental/Building Conditions			
20.a.	Has testing of building materials for asbestos ever been conducted at the Property? <i>If YES, please</i>		[	1
20.a.	forward a copy of test results and/or survey reports:	<b>X</b> 7		D/IZ
201		Yes	No	D/K
20.b.	Are any asbestos containing materials known to be present at the Property? If YES, please			
	elaborate:	Yes	No	D/K
20	$\mathbf{L} = \{\mathbf{L} \in \mathcal{L} : \mathbf{L} : \mathbf{L} \in \mathcal{L} : \mathbf{L} :$			1
20.c.	Is there an Asbestos Operations & Maintenance (O&M) program in place? If YES, please forward	<b>X</b> 7	NT	D/IZ
	a copy.	Yes	No	D/K
21.a.	Has lead paint testing/risk assessment ever been conducted at the Property? If YES, please forward			
	a copy of test results.	Yes	No	D/K
21.b.	Is lead-based paint known to be present at the Property? If YES, please elaborate:			
		Yes	No	D/K
		105	110	D/IX
21.c.	Is there a lead paint Operations & Maintenance (O&M) (or equivalent) program in place? If YES,			
	please forward a copy.	Yes	No	D/K
21.d.	For any residential buildings built prior to 1987, has any testing for lead in drinking water been			
21.0.	performed? If YES, please provide a copy of all test results.	Yes	No	D/K
01		103	110	D/K
21.e.	If Yes to 23.d., has any lead testing of drinking water indicated results exceeding 15 parts per			
	billion (or microgram per liter)? If YES, please elaborate and forward documentation of any	Yes	No	D/K
	mitigation performed to reduce lead concentration in drinking water.			
22.a.	Has radon testing ever been conducted at the Property? If YES, please forward a copy of test results.			1
22.a.	Thas radon testing ever been conducted at the Property? If TES, pieuse forward a copy of test results.			
		Yes	No	D/K
22.b.	Are there any radon mitigations systems at the Property? If YES, please provide details of the			
	systems including the most recent service records.	Yes	No	D/K
23.a.	Are there any problems with water intrusion, water damaged surfaces or excessive mold growth			
23.a.	within the buildings? If YES, please elaborate:			
	within the bundings: 1j 125, pieuse etuborate.	Yes	No	D/K
				•
23.b.	Is there a Moisture Control (or Mold Management) Program in place If YES, please forward a copy.			
		Yes	No	D/K
24.a.	Are any pest control, pesticides or herbicides products utilized or applied at the Property? If YES,			
	please elaborate.			
		Yes	No	D/K
24.b.	If Yes to 24.a., are all products applied by licensed pest control contractor? If YES, provide company			
	name and any applicable license #s if available. <u>If NO</u> , please describe what products are utilized,	Yes	No	D/K
	who applies them and/or how they are applied or utilized.	105	110	D/IX



### **Additional Details/Comments:**

For any questions that warrant further elaboration, please use the following space as necessary, and/or provide documentation along with the completed questionnaire:

### Certification

I,, state to the best of my knowledge, information and belief, that all of the facts stated in response to the questions and requests for information contained in this Environmental Questionnaire are true.					
Signature:	Date:				
Title:					
On behalf of:					



**Instructions:** This form should be completed by a representative of the <u>USER</u> of the Phase I ESA report and returned to Hillmann via email, or in person during the site inspection. Typically, the report USER is the entity on whose behalf the report is being prepared.

In order to qualify for one of the Landowner Liability Protections (LLPs)187 offered by the Small Business Liability Relief and Brownfields Revitalization Act of 2001 (the "Brownfields Amendments"),188 the user must conduct the following inquiries required by 40 CFR 312.25, 312.28, 312.29, 312.30, and 312.31. These inquiries must also be conducted by EPA Brownfield Assessment and Characterization grantees. The user should provide the following information to the environmental professional. Failure to conduct these inquiries could result in a determination that "all appropriate inquiries" is not complete. Please complete the following questionnaire and provide any of the referenced information (if available) to Hillmann.

Respondent Name:	Brian Hardy
Company/Affiliation:	Richland Communities
Address:	3161 Michelson Dr. Suite 425 Irvine, CA 92612
Response Date:	1/15/21

1. Environmental liens that are filed or recorded against the property (40 CFR 312.25).

Did a search of recorded land title records identify any environmental liens filed or recorded against the property under federal, tribal, state or local law?



## 2. Activity and use limitations that are in place on the property or that have been filed or recorded against the property (40 CFR 312.26(a)(1)(v) and vi)).

Did a search of recorded land title records (or judicial records where appropriate, identify any AULs, such as engineering controls, land use restrictions or institutional controls that are in place at the property and/or have been filed or recorded against the property under federal, tribal, state or local law?



#### 3. Specialized knowledge or experience of the person seeking to qualify for the LLP (40 CFR 312.28).

Do you have any specialized knowledge or experience related to the property or nearby properties? For example, are you involved in the same line of business as the current or former occupants of the property or an adjoining property so that you would have specialized knowledge of the chemicals and processes used by this type of business?







## 4. Relationship of the purchase price to the fair market value of the property if it were not contaminated (40 CFR 312.29).

Does the purchase price being paid for this property reasonably reflect the fair market value of the property? If you conclude that there is a difference, have you considered whether the lower purchase price is because contamination is known or believed to be present at the property?



#### 5. Commonly Known or Reasonably Ascertainable Information

Are you aware of commonly known or reasonably ascertainable information about the property that would help the environmental professional to identify conditions indicative of releases or threatened releases? For example,

5a. Do you know the past uses of the property?



5b.

Do you know of specific chemicals that are present or were once were present at the property?



5c. Do you know of spills or other chemical releases that have taken place at the property?



5d. Do you know of any environmental cleanups that have taken place at the property?



6. The degree of obviousness of the presence or likely presence of contamination at the property, and the ability to detect the contamination by appropriate investigation:

Based on your knowledge and experience related to the property are there any obvious indicators that point to the presence or likely presence of releases at the property?



#### 7. Litigation/Administrative Proceedings/Government Notices

As the User of this ESA, do have knowledge of (1) any pending, threatened, or past litigation relevant to *hazardous substances* or *petroleum products* in, on, or from the *property*; (2) any pending, threatened, or past administrative proceedings relevant to *hazardous substances* or *petroleum products* in, on or from the *property*; and (3) any notices from any governmental entity regarding any possible violation of environmental laws or possible liability relating to *hazardous substances* or *petroleum products*.



Where applicable, provide additional details regarding any questions that were answered "Yes".

# 8. Reason for Performing Phase I ESA: \_\_\_\_\_



## APPENDIX D

## HISTORICAL RECORDS DOCUMENTATION

## **Ramona Expressway**

Ramona Expressway Perris, CA 92571

Inquiry Number: 5601374.8 March 28, 2019

# **The EDR Aerial Photo Decade Package**



6 Armstrong Road, 4th floor Shelton, CT 06484 Toll Free: 800.352.0050 www.edrnet.com

EDR Aerial Photo Decade Package				
Site Name:	Client Name:			
Ramona Expressway	Hillmann Environmental Co.			

Ramona Expressway Perris, CA 92571 EDR Inquiry # 5601374.8 Hillmann Environmental Co. 1745 W Orangewood Avenue Orange, CA 92868-0000 Contact: Davis Tang



03/28/19

Environmental Data Resources, Inc. (EDR) Aerial Photo Decade Package is a screening tool designed to assist environmental professionals in evaluating potential liability on a target property resulting from past activities. EDR's professional researchers provide digitally reproduced historical aerial photographs, and when available, provide one photo per decade.

Search	Results:			
<u>Year</u>	<u>Scale</u>	Details	Source	
2016	1"=1000'	Flight Date: January 01, 2016	USGS	
2014	1"=1000'	Flight Date: January 01, 2014	USGS	
2010	1"=1000'	Flight Date: January 01, 2010	USGS	
2005	1"=1000'	Flight Date: January 01, 2005	USGS	
2002	1"=1000'	Flight Date: January 01, 2002	USGS	
1996	1"=1000'	Flight Date: January 01, 1996	USGS	
1994	1"=1000'	Flight Date: January 01, 1994	USGS	
1985	1"=1000'	Flight Date: January 01, 1985	USGS	
1980	1"=1000'	Flight Date: January 01, 1980	USGS	
1976	1"=1000'	Flight Date: January 01, 1976	USGS	
1966	1"=1000'	Flight Date: January 01, 1966	USGS	
1953	1"=1000'	Flight Date: January 01, 1953	USDA	
1949	1"=1000'	Flight Date: January 01, 1949	USDA	
1938	1"=1000'	Flight Date: January 01, 1938	USDA	

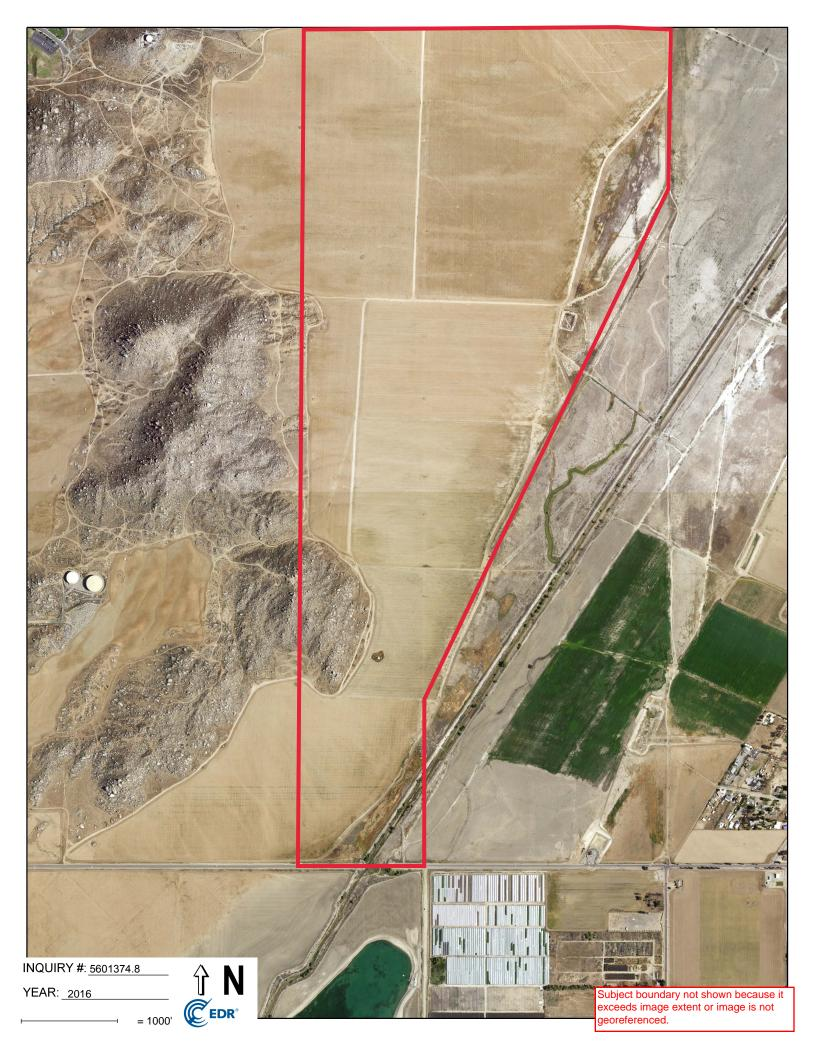
When delivered electronically by EDR, the aerial photo images included with this report are for ONE TIME USE ONLY. Further reproduction of these aerial photo images is prohibited without permission from EDR. For more information contact your EDR Account Executive.

#### **Disclaimer - Copyright and Trademark Notice**

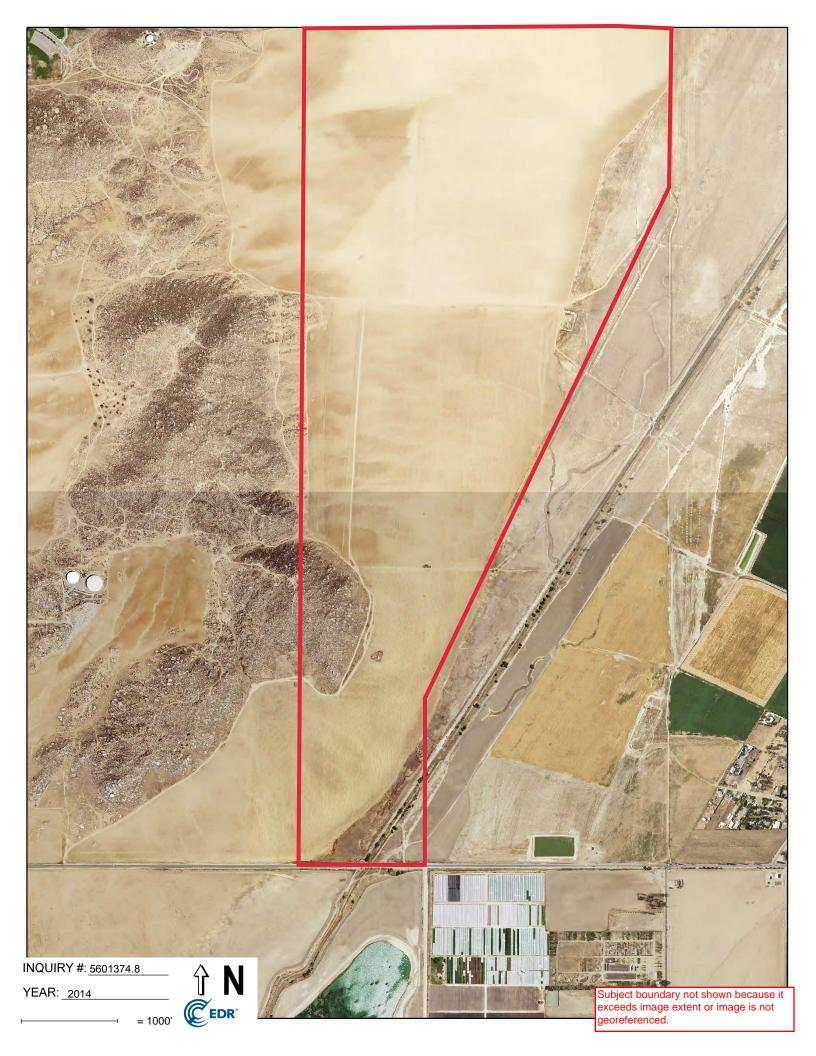
This Report contains certain information obtained from a variety of public and other sources reasonably available to Environmental Data Resources, Inc. It cannot be concluded from this Report that coverage information for the target and surrounding properties does not exist from other sources. NO WARRANTY EXPRESSED OR IMPLIED, IS MADE WHATSOEVER IN CONNECTION WITH THIS REPORT. ENVIRONMENTAL DATA RESOURCES, INC. SPECIFICALLY DISCLAIMS THE MAKING OF ANY SUCH WARRANTIES, INCLUDING WITHOUT LIMITATION, MERCHANTABILITY OR FITNESS FOR A PARTICULAR USE OR PURPOSE. ALL RISK IS ASSUMED BY THE USER. IN NO EVENT SHALL ENVIRONMENTAL DATA RESOURCES, INC. BE LIABLE TO ANYONE, WHETHER ARISING OUT OF ERRORS OR OMISSIONS, NEGLIGENCE, ACCIDENT OR ANY OTHER CAUSE, FOR ANY LOSS OF DAMAGE, INCLUDING, WITHOUT LIMITATION, SPECIAL, INCIDENTAL, CONSEQUENTIAL, OR EXEMPLARY DAMAGES. ANY LIABILITY ON THE PART OF ENVIRONMENTAL DATA RESOURCES, INC. IS STRICTLY LIMITED TO A REFUND OF THE AMOUNT PAID FOR THIS REPORT. Purchaser accepts this Report "AS IS". Any analyses, estimates, ratings, environmental risk levels or risk codes provided in this Report are provided for illustrative purposes only, and are not intended to provide, nor should they be interpreted as providing any facts regarding, or prediction or forecast of, any environmental risk for any property. Only a Phase I Environmental Site Assessment performed by an environmental professional can provide information regarding the environmental risk for any property. Additionally, the information provided in this Report is not to be construed as legal advice.

Copyright 2019 by Environmental Data Resources, Inc. All rights reserved. Reproduction in any media or format, in whole or in part, of any report or map of Environmental Data Resources, Inc., or its affiliates, is prohibited without prior written permission.

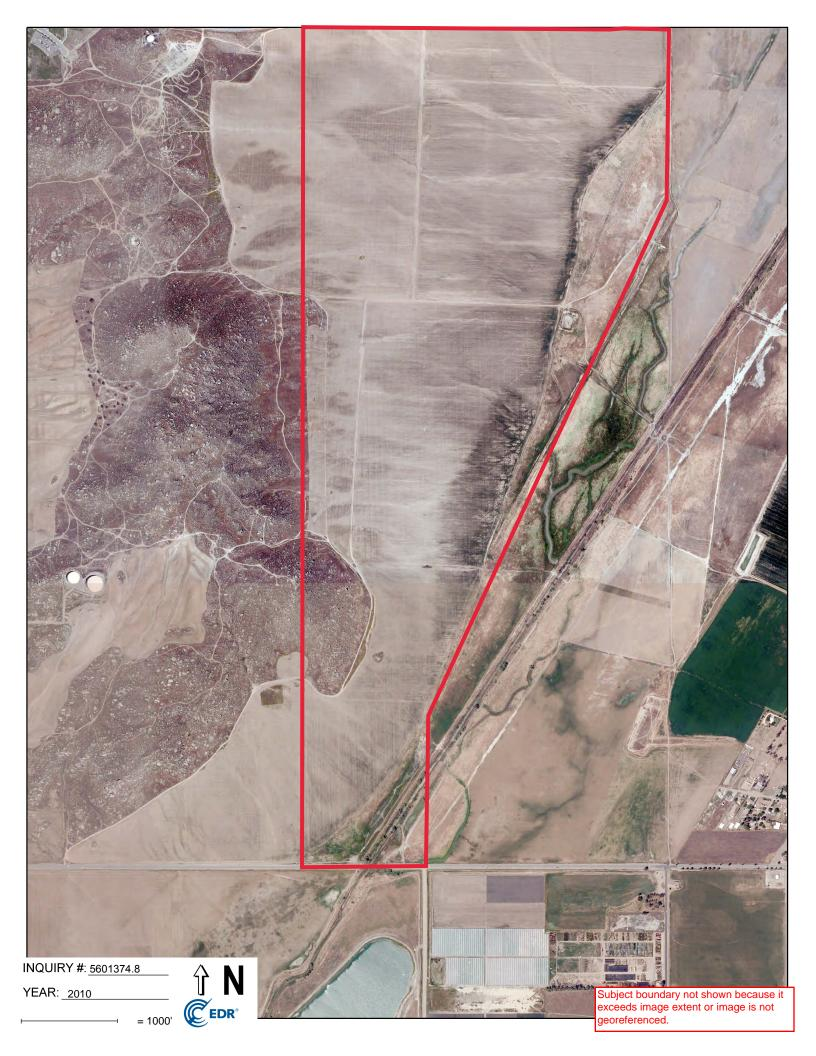
EDR and its logos (including Sanborn and Sanborn Map) are trademarks of Environmental Data Resources, Inc. or its affiliates. All other trademarks used herein are the property of their respective owners.

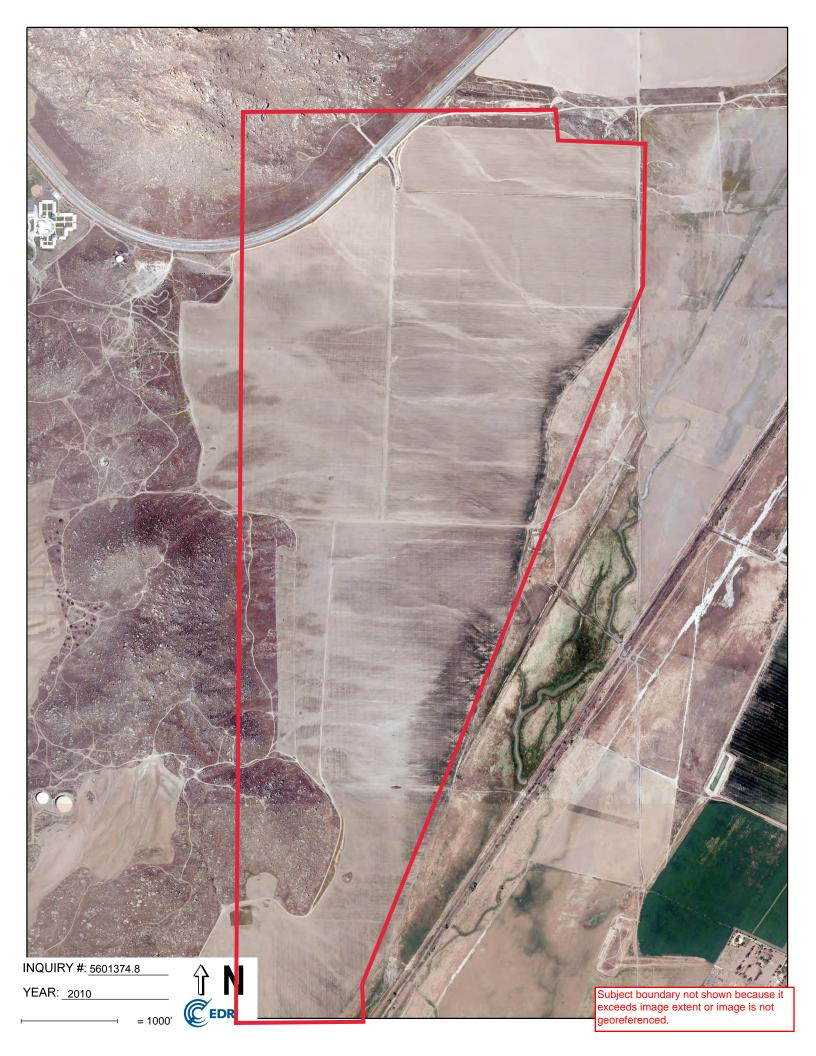


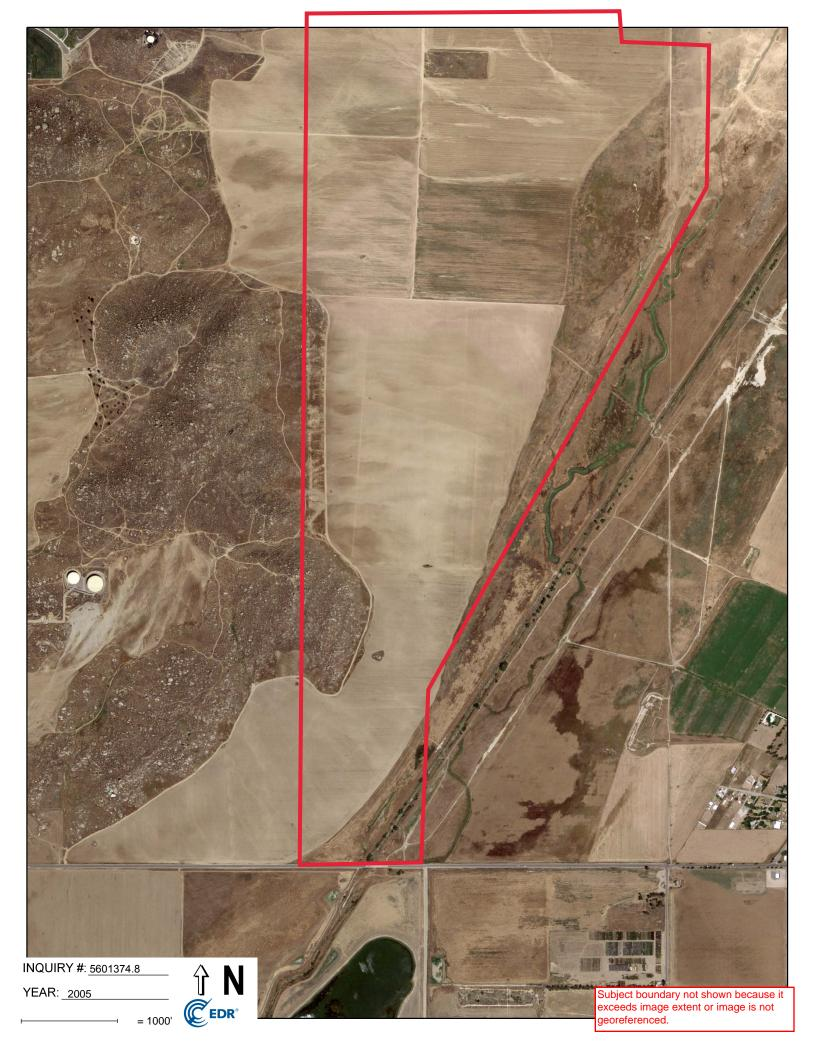


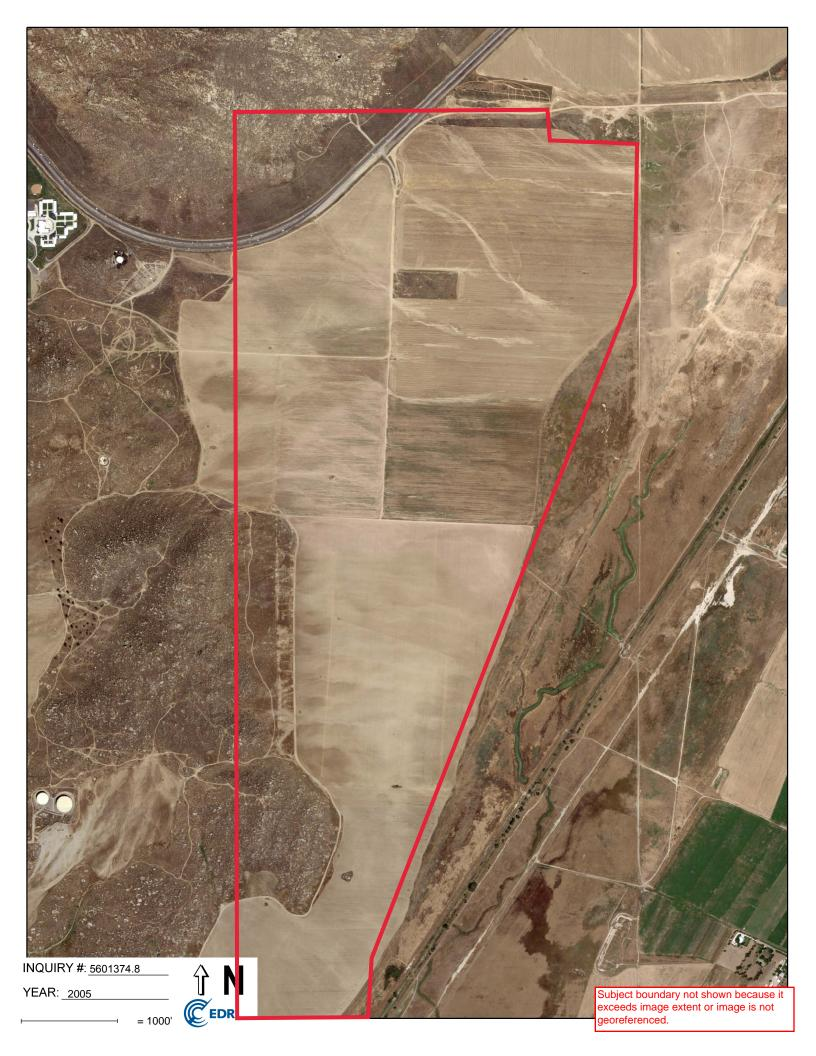













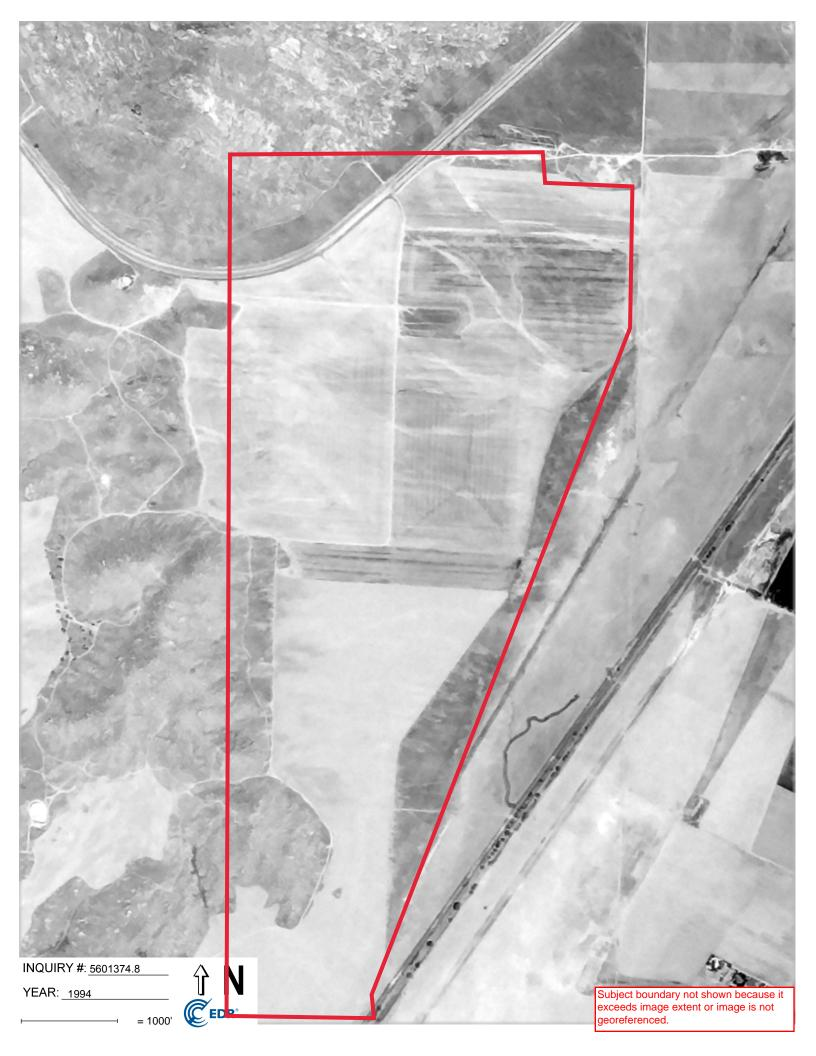


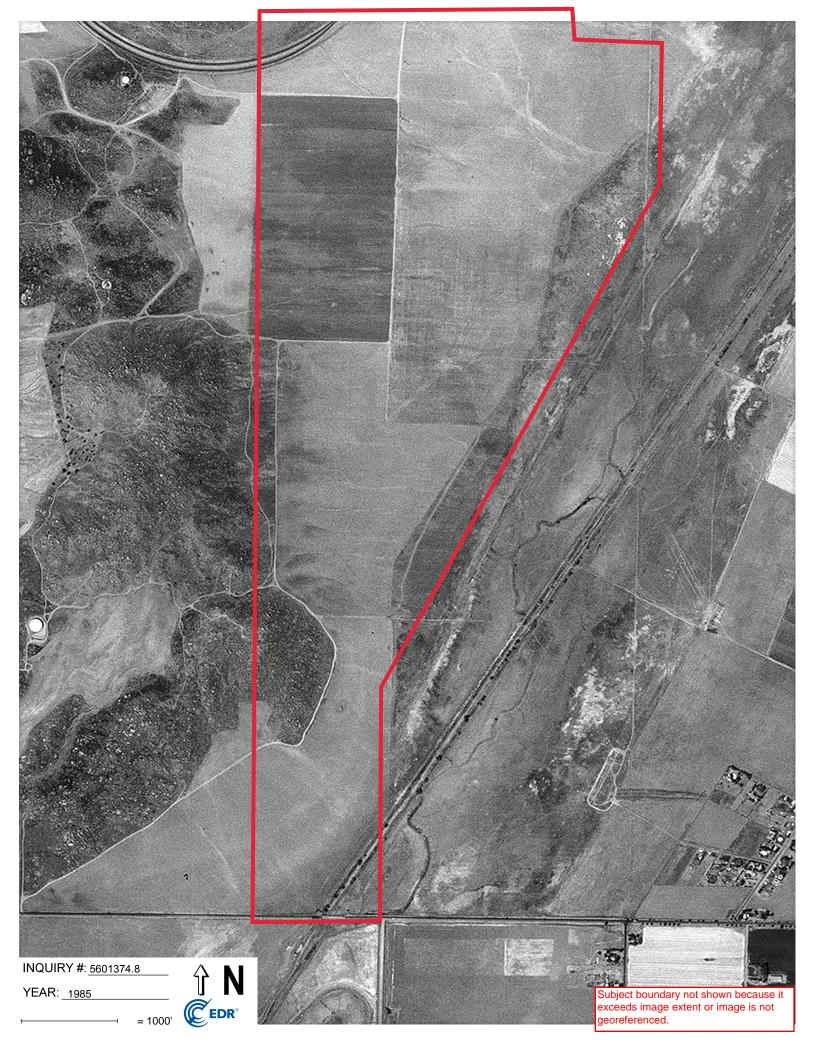













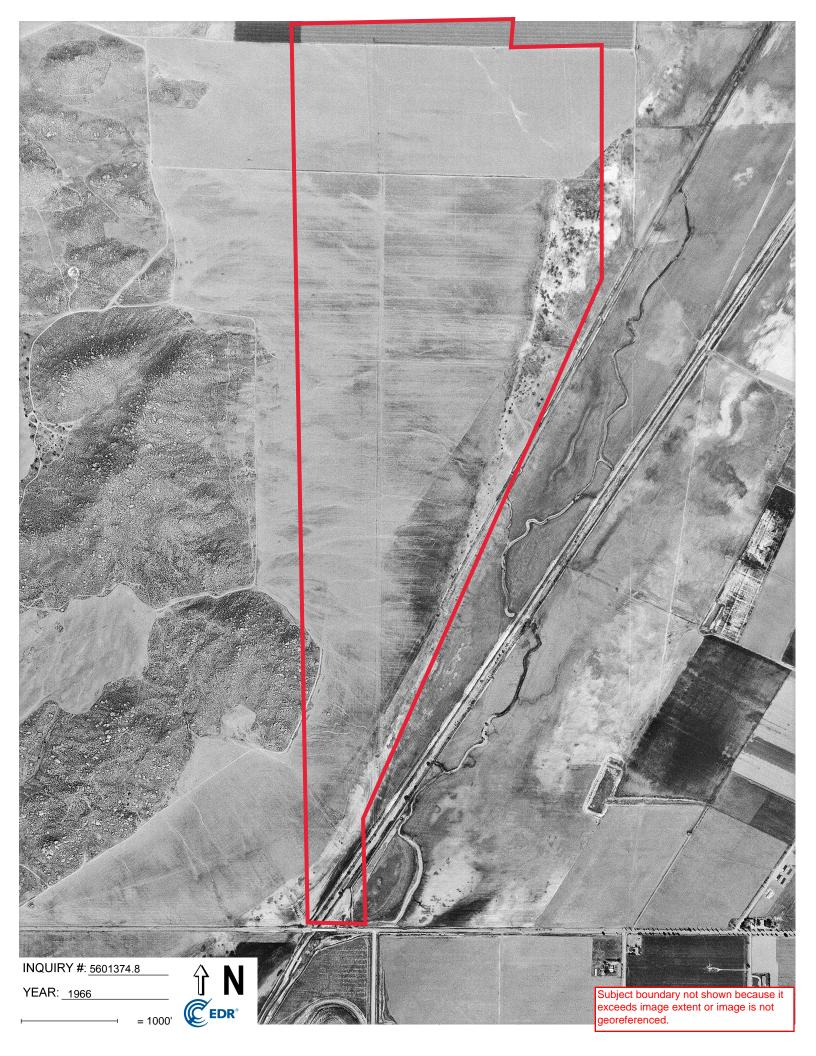


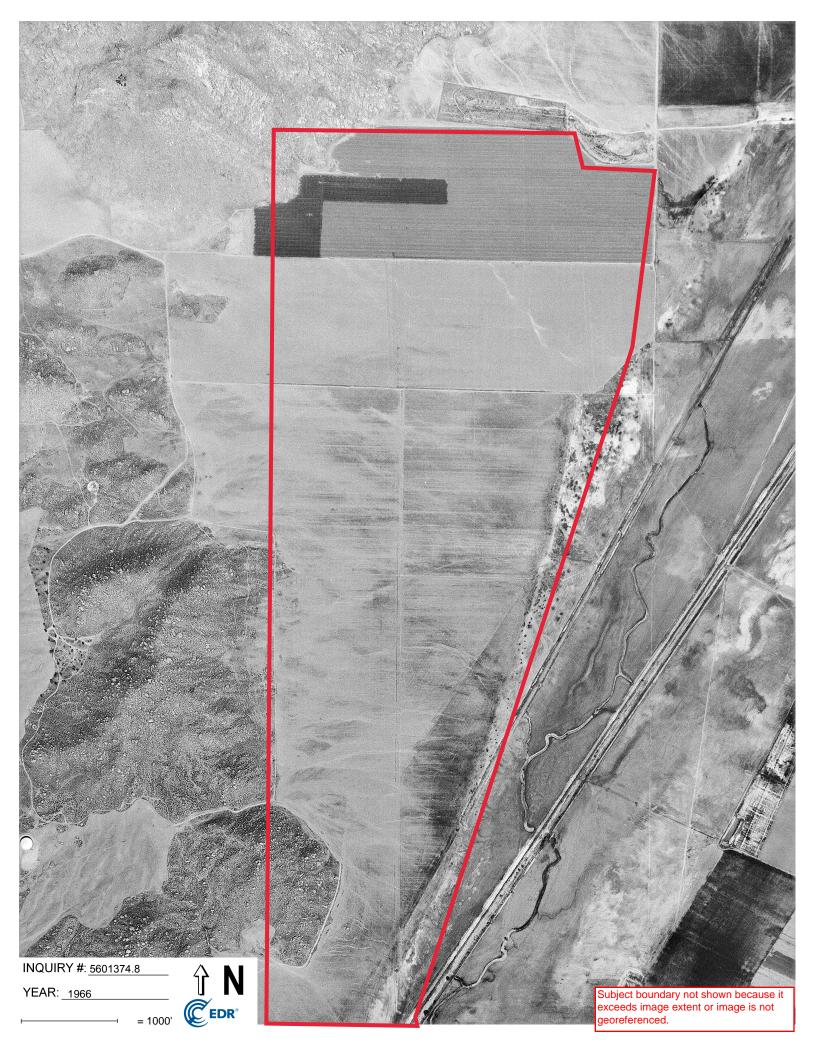






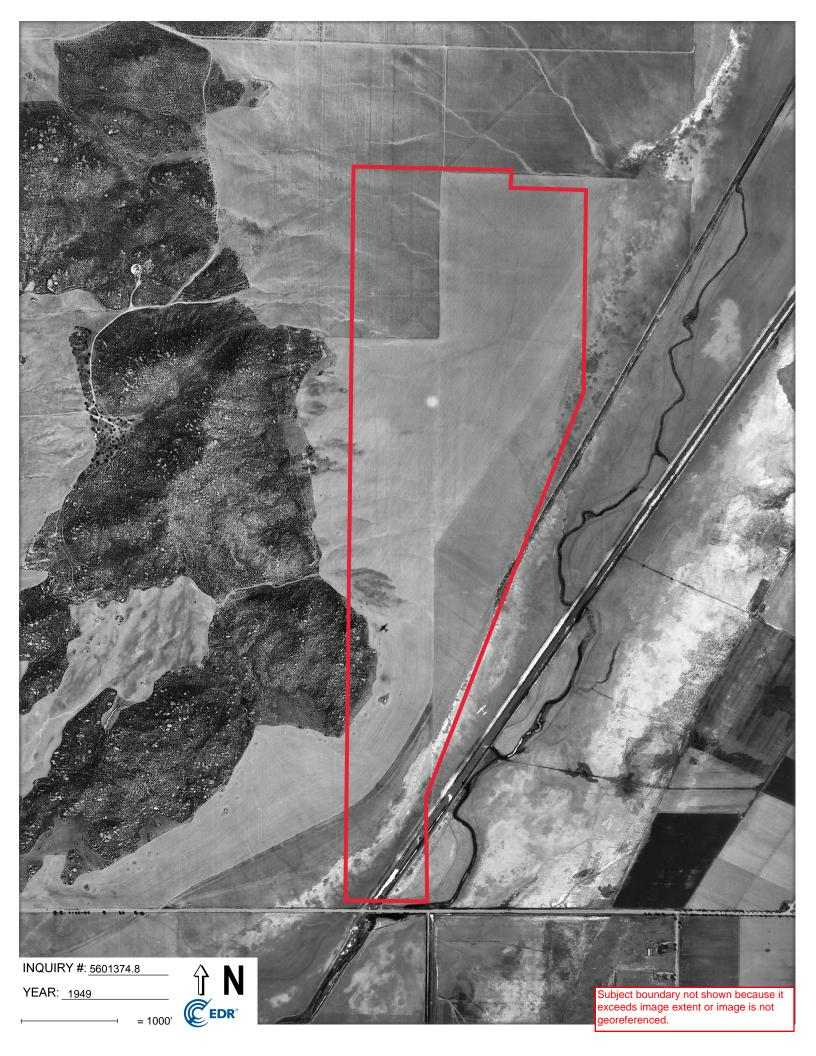


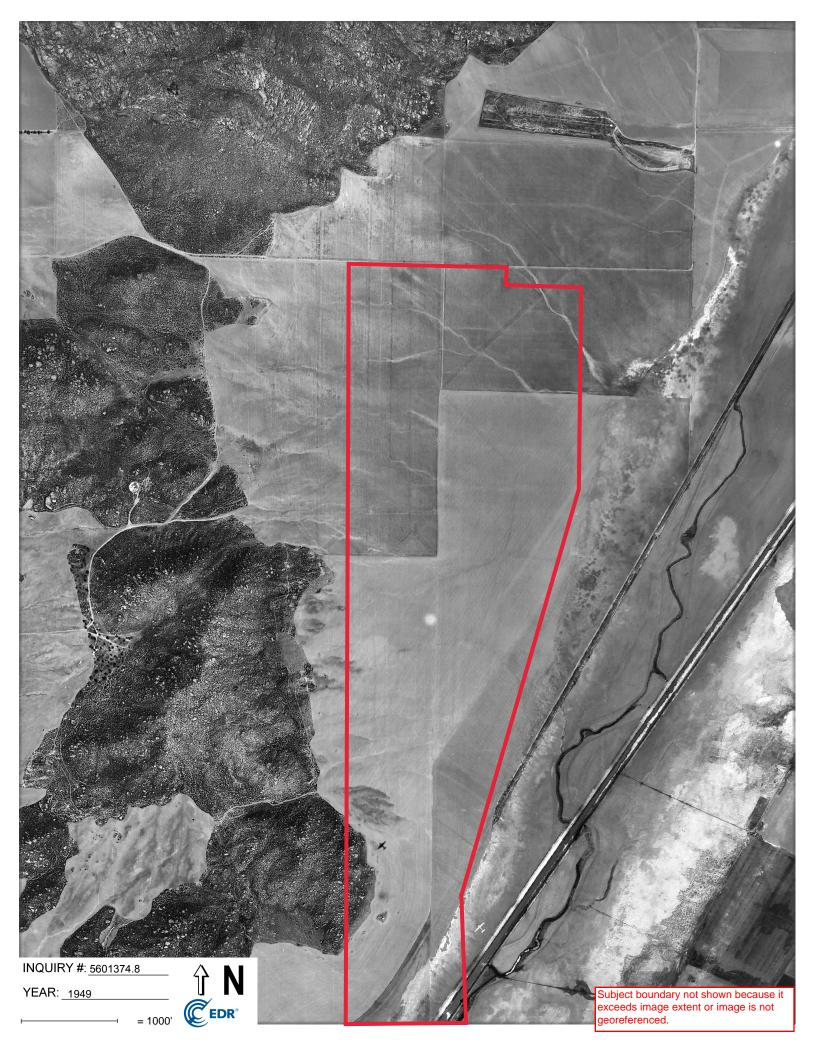


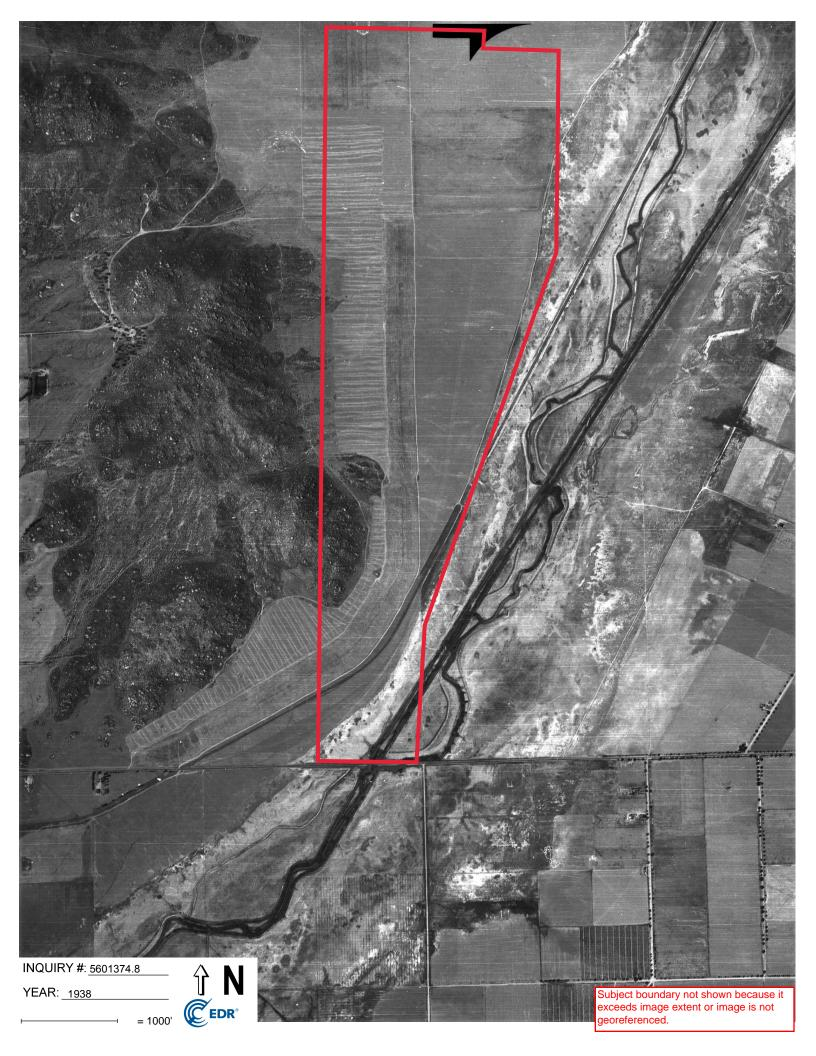


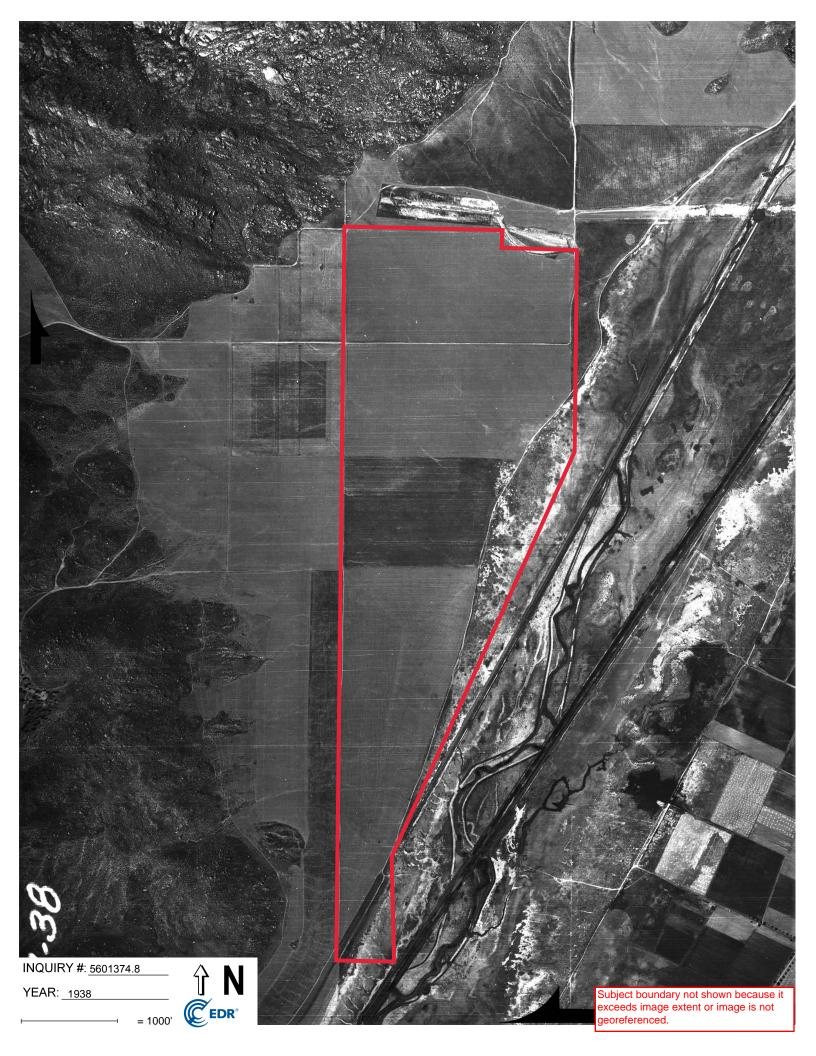












### Ramona Expressway

Ramona Expressway Perris, CA 92571

Inquiry Number: 5601374.5 April 01, 2019

# The EDR-City Directory Image Report



6 Armstrong Road Shelton, CT 06484 800.352.0050 www.edrnet.com

### **TABLE OF CONTENTS**

### **SECTION**

**Executive Summary** 

Findings

**City Directory Images** 

*Thank you for your business.* Please contact EDR at 1-800-352-0050 with any questions or comments.

#### **Disclaimer - Copyright and Trademark Notice**

This Report contains certain information obtained from a variety of public and other sources reasonably available to Environmental Data Resources, Inc. It cannot be concluded from this Report that coverage information for the target and surrounding properties does not exist from other sources. NO WARRANTY EXPRESSED OR IMPLIED, IS MADE WHATSOEVER IN CONNECTION WITH THIS REPORT. ENVIRONMENTAL DATA RESOURCES, INC. SPECIFICALLY DISCLAIMS THE MAKING OF ANY SUCH WARRANTIES, INCLUDING WITHOUT LIMITATION, MERCHANTABILITY OR FITNESS FOR A PARTICULAR USE OR PURPOSE. ALL RISK IS ASSUMED BY THE USER. IN NO EVENT SHALL ENVIRONMENTAL DATA RESOURCES, INC. BE LIABLE TO ANYONE, WHETHER ARISING OUT OF ERRORS OR OMISSIONS, NEGLIGENCE, ACCIDENT OR ANY OTHER CAUSE, FOR ANY LOSS OR DAMAGE, INCLUDING. WITHOUT LIMITATION, SPECIAL, INCIDENTAL, CONSEQUENTIAL, OR EXEMPLARY DAMAGES. ANY LIABILITY ON THE PART OF ENVIRONMENTAL DATA RESOURCES, INC. IS STRICTLY LIMITED TO A REFUND OF THE AMOUNT PAID FOR THIS REPORT. Purchaser accepts this Report "AS IS". Any analyses, estimates, ratings, environmental risk levels or risk codes provided in this Report are provided for illustrative purposes only, and are not intended to provide, nor should they be interpreted as providing any facts regarding, or prediction orforecast of, any environmental risk for any property. Only a Phase I Environmental Site Assessment performed by an environmental professional can provide information regarding the environmental risk for any property. Additionally, the information provided in this Report is not to be construed as legal advice.

Copyright 2017 by Environmental Data Resources, Inc. All rights reserved. Reproduction in any media or format, in whole or in part, of any report or map of Environmental Data Resources, Inc. or its affiliates is prohibited without prior written permission.

EDR and its logos (including Sanborn and Sanborn Map) are trademarks of Environmental Data Resources, Inc. or its affiliates. All other trademarks used herein are the property of their respective owners.

### **EXECUTIVE SUMMARY**

### DESCRIPTION

Environmental Data Resources, Inc.'s (EDR) City Directory Report is a screening tool designed to assist environmental professionals in evaluating potential liability on a target property resulting from past activities. EDR's City Directory Report includes a search of available city directory data at 5 year intervals.

#### **RECORD SOURCES**

EDR's Digital Archive combines historical directory listings from sources such as Cole Information and Dun & Bradstreet. These standard sources of property information complement and enhance each other to provide a more comprehensive report.

EDR is licensed to reproduce certain City Directory works by the copyright holders of those works. The purchaser of this EDR City Directory Report may include it in report(s) delivered to a customer. Reproduction of City Directories without permission of the publisher or licensed vendor may be a violation of copyright.



### **RESEARCH SUMMARY**

The following research sources were consulted in the preparation of this report. A check mark indicates where information was identified in the source and provided in this report.

<u>Year</u>	Target Street	<u>Cross Street</u>	<u>Source</u>
2014	$\checkmark$		EDR Digital Archive
2011	$\checkmark$	$\checkmark$	Haines Criss-Cross Directory
2005	$\checkmark$	$\checkmark$	Haines Criss-Cross Directory
2000	$\checkmark$	$\checkmark$	Haines Criss-Cross Directory
1995	$\checkmark$	$\checkmark$	Haines Criss-Cross Directory
1990	$\checkmark$	$\checkmark$	Haines Criss-Cross Directory
1985		$\checkmark$	Haines Criss-Cross Directory
1981		$\checkmark$	Haines Criss-Cross Directory
1975		$\checkmark$	Haines Criss-Cross Directory
1971			Haines Criss-Cross Directory

### FINDINGS

### TARGET PROPERTY STREET

Ramona Expressway Perris, CA 92571

<u>Year</u>	<u>CD Image</u>	<u>Source</u>	
<u>RAMONA</u>	EXPY		
2014	pg A1	EDR Digital Archive	
2011	pg A3	Haines Criss-Cross Directory	
2011	pg A4	Haines Criss-Cross Directory	
2005	pg A7	Haines Criss-Cross Directory	
2000	pg A10	Haines Criss-Cross Directory	
1995	pg A13	Haines Criss-Cross Directory	
1990	pg A15	Haines Criss-Cross Directory	
1985	-	Haines Criss-Cross Directory	Street not listed in Source
1981	-	Haines Criss-Cross Directory	Street not listed in Source
1975	-	Haines Criss-Cross Directory	Street not listed in Source
1971	-	Haines Criss-Cross Directory	Street not listed in Source

### FINDINGS

<u>Source</u>

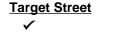
### **CROSS STREETS**

<u>CD Image</u>

<u>Year</u>

NUEVO RD			
2014	-	EDR Digital Archive	Target and Adjoining not listed in Source
2011	pg. A2	Haines Criss-Cross Directory	
2005	pg. A5	Haines Criss-Cross Directory	
2005	pg. A6	Haines Criss-Cross Directory	
2000	pg. A8	Haines Criss-Cross Directory	
2000	pg. A9	Haines Criss-Cross Directory	
1995	pg. A11	Haines Criss-Cross Directory	
1995	pg. A12	Haines Criss-Cross Directory	
1990	pg. A14	Haines Criss-Cross Directory	
1985	pg. A16	Haines Criss-Cross Directory	
1981	pg. A17	Haines Criss-Cross Directory	
1981	pg. A18	Haines Criss-Cross Directory	
1975	pg. A19	Haines Criss-Cross Directory	
1971	-	Haines Criss-Cross Directory	Street not listed in Source

**City Directory Images** 



-

# RAMONA EXPY 2014

64	MC DONALDS
85	SEDULOUS HOLDINGS INC
	THERAPY CENTER
115	GODS HELPING HAND
118	JIFFY LUBE 3294
120	PJ CLEVELAND LLC
145	MI OFICINA INCOME TAX
	US JOES EXPRESS SMOG
165	ALBERTOS MEXICAN FOOD
	BCMG PERFUMES
185	DIANAS NAILS
	EXPRESSWAY TIRES
375	CAMPER RESORTS OF AMERICA INC
	PETERS, SUSA A
	PONCE, ABRIEL
	TALIAFERRO, JAMES E
730	LOFT, HAIR
748	HARRYS CAFE
780	NARA HOOKAH LOUNGE
	VALENTINOS PIZZA BBQ
	ZAIN INC
796	LAKE CHEVRON
	NUSA INC

-

Cross Street ✓ Source Haines Criss-Cross Directory

	E MIEVO DO SOTO	-
	E NUEVO RD 92571 PERRIS	
	WEALTH CODE 2.0	
7	X N PERRIS BLVD	
	150 MEADOWVIEW APTS ACOSTA Silvia 951-943-8072	2
		2
4	Isabel	
3	CHACON Jose 951-443-4929 DESANTIAGO Rosario 951-943-5169	í .
	23 FIGUEROA Jesus 951-943-4697 23 FIGUEROA Jesus G 951-657-3513	
+0	51 HERRERA Brenda 951-443-4188 22 HUERTA Patricia 951-940-4546	
4	7 INMAN Maurice 951-943-4617	
	58 LUNA Jose 951-943-7482	
	PADILLA Carlos 951-490-4765 58 PENA Joe 951-042, 7482	
	48 ROBINS Toby 951-657-5932 SANTIAGO Azimel 951-940-0203	*
	57 VARELA Emma 951-657-9982 19 VELAZQUEZ Azucena 951-640-1091 35 WEBSTER Phillips 951-940-7947	+
		1
206	175 * PERRIS UN HGH SC 951-657-2171 DST PRRS HI * R O P STUDENT 951-943-0216 STORE	
2	STORE * RENU HOPE 951-657-8068 FOUNDATION	1
6	X RUBY DR	
0	X EMERALD WAY	
3	250 XXXX 00 262 XXXX 00	
4	274 XXXX 00 286 PLACENCIA Julian 951-943-9429	7
	356 XXXX 00	2
4	368 MUNOZ Belen 951-943-7584 374 XXXX 00	+0
4	386 XXXX 00	
3	392         FOSTER Emest         951-657-8159           398         XXXX         OO           400         ORTEGA Margarito         951-943-6514	9
3	406 XXXX 00 412 • MAESTAS Tabby 951-943- 2483	3
3	418 XXXX 00 424 ORTIZ Domitilo 951.943, 5040	5
	430 XXXX 00 436 XXXX 00	Ĭ
	X GLENVIEW DR	
5	X WILSON AVE	
	610 + + HAZIT MARKET 951-657-9114 + *KINDERCARE 951-943-4476 PERRIS	9
	CAREAPRESCHOOL	
	650 APARTMENTS BATTLE Tiffaney 951-657-7231	9
	JOYNER Cassandra 951-657-0141 +     IESTER Perma	0
	▲LOPEZ B 951-940-4944 ▲MCGRIGGS Dominic 951-443-1123 +	9
	▲ MILLER Kenji 951-657-8044 +     ▲ MILLER Sherry 951-943-5843 +     650	000
	X MURRIETA RD	
	830 * NUEVO ROAD 951-657- 1957 ANIMAL HOSPITAL	T
	X DUNLAP DR	
*	7 BUS 51 RES 11 NEW	
1	W NUEVO RD 92571 PERRIS	
	15 + + DONUT STAR 951-657- 5358	
	DEDDIS	
	PERRIS ▲ ★ ROUND TABLE 951-943-2268 PIZZA PERRIS ▲ ★ SUBWAY 951-943-4943 SANDWICHES &	
	PERRIS + ROUND TABLE 951-943-2268 PLZA PERRIS + SUBWAY 951-943-4943 SANDWICHES 4 SALADS 3 * PERRIS LINION 76 951-940-4111	
	PERRIS + ROUND TABLE 951-943-2268 PIZZA PERRIS * SUBWAY SANOWCHES & SALADS 3 * PERRIS UNION 76 951-940-4111 47 * STATER BROTHERS 951-951-1823 MARKET	
	PERRIS + #CRUND TABLE 951-043-2268 PEZA PERRIS 3 AUX01 10 1431 951-043-043 3 AUX01 10 145 3 +PERRIS UNION 76 951-040-0111 47 * STATER BROTHERS 951-057-1823 9 * CARL 3 REPRIS 951-057-1823 9 * CARL 3 REPRIS 951-057-1823 9 * CARL 3 REPRIS 951-057-1823 7	
	PERRIS + *ROUNT FALE 951-043-2288 PPC2A PERRIS * SIGNWTS 4 SALADS 3 *PERRIS UNION 76 9 51-043-0443 3 *PERRIS UNION 76 9 51-043-04111 47 *STATER BROTHERS S1-043-0411 47 *STATER BROTHERS S1-043-0411 S1-043-041 MARCE 951-043-041 S1-04	
	PERRIS + *ROUNT ABLE 951-043-2268 PPC2A PERRIS * \$300WF3.8 34.A05 33 *PERRIS UNION 76 951-043-0443 33 *PERRIS UNION 76 951-043-04411 47 *STATER BROTHERS 951-057-1823 MARKET 59 *CARL 3.4 REFRIS 91-043-2266 * CEBCK N G0 951-057-3725 * COBC TOBACC 951-043-256 * CARL 5.4 REFRIS * CEBCK N G0 951-057-3725 * COBC TOBACC 951-043-255 * COBC TOBACC 951-047-7566 * CARL 5.4 REFRIS * CEBCK N G0 951-057-3725 * COBC TOBACC 951-047-7566 * CARL 5.4 REFRIS * CARL 5.4 REFRIS * CEBCK N G0 951-057-3725 * COBC * CEBCK N G0 951-057-3725 * CEBCK * CEBCK N G0 951-057-3725 * CEBCK * CEBCK	
	PERRS + €ROUND TABLE 951-043-2268 + SIDWAY 5 951-043-2268 + SIDWAY 5 951-043-2268 + SIDWAY 5 951-043-2268 3 SALADS 3 SALADS 5 + CALS 2 951-057-1823 + STATER BROTHERS 5 + CALS 3 R FERRS 5 + CALS 3	
	PERRIS + #00/U007AB/LE 951-043-2288 + \$300WAY 951-043-2288 3ANDWAY 951-043-4843 3ANDWAY 951-043-4843 13 #PERRIS 91-043-1823 #33 #PERRIS 91-043-1823 #34 #34 #160 ************************************	8
	PERRS + ★ROIND TABLE 91-043-2268 PC21 PERRS 3ANOWCRE & 91-043-2268 PC21 PERRS 91-043-2268	8
	PERRIS         School PARLE         School PARLE           + # ROUND TABLE         School PARLE         School PARLE           + # SIBWAY         School PARLE         School PARLE           3 SARDWAY B         School PARLE         School PARLE           4 * STATER BROTHERS         School PARLE         School PARLE           5 * CARLE SLIP REPRIS         School PARLE         School PARLE           6 * BOLE SCHOOL PARLE         School PARLE         School PARLE           6 * MLEYS PROFETIONS         School PARLE         School PARLE           6 * MLEYS PROFETION         School PARLE         School PARLE           6 * MLEYS PROFETION         School PARLE         School PARLE           6 * MLEYS PROFETION         School PARLE         School PARLE	8
	PERRIS + *ROUND TABLE 91-043-2268 *PC21/PERRIS 3ANOWCRE & 191-043-2268 *PC21/PERRIS 3ANOWCRE & 191-043-268 *PC20/PERRIS 91-057-1523 3*PC20/PERRIS 91-067-1523 9*CARL SPECTORS 91-043-7153 9*CARL SPECTORS 91-043-266 75BUILDING + *CIECK NG 0 91-043-2753 *CARLS PLORENT 91-057-1310 0*CARL 920-057-1310 0*CARL 920-057-1310 0*CARLS 951-057-1310 0*CARLS 951-057	8
	PERRIS         Sector 201403           + #CDUND TABLE         51-643-2286           + #SURWAY         51-643-2286           + #SURWAY         51-643-2286           3 #ALDOS         91-643-6443           33 #ALDOS         91-643-6443           34 #ALDOS         91-643-2484           13 #ALDOS         91-643-21821           # STATERINON TFS         91-647-1823           # STATERINON TO SACCO         91-643-2266           75BULDING         +677-1823           # CARUS REPERTOR         91-647-2824           # DECINECTIONS         91-647-2824           # PERRIS         91-647-2834           # CORUN TOBACCO         91-647-1803           OVER 190         91-667-1803           OVER 190         91-667-1803           OVER 190         91-667-1803           ØVER 190         91-667-1803           ØVER 190         91-667-1803           ØVER 190         91-667-1803           ØVER 190         91-647-2334           ØVER 190         91-647-2335           ØVER 190         91-647-2335           ØVER 190         91-647-2335           ØVER 190         91-647-2335           ØVER 190         91-648-3072 </td <td>8</td>	8
	PERRIS + *ROUND TABLE PT221 PERRIS PT221 PERRIS PT221 PERRIS SANOWCRE & A SANOWCRE & A SANOWCRE & A SANOWCRE & A SALADS 3 *PERRIS UNION 76 9 * CARL SAN FERENT 9 * S	8
	PERRS         PERRS         PERRS           ▲ * RCIND TABLE         \$91-843-2268           PPCZA PERRS         \$91-943-4943           \$ARNOWCRE & A         \$91-943-4943           \$ARNOWCRE & A         \$91-943-4943           \$ARNOWCRE & A         \$91-943-4943           \$TOTATER ROTHERS         \$91-647-1823           \$PERRS BUILDIN 76         \$91-943-4943           \$0 * CARL \$80 REPRINT \$91-943-71823         \$91-667-1823           \$0 * CARL \$80 REPRINT \$91-963-733         \$91-667-71823           \$# CROWN TOBLOCOM \$91-943-9733         \$91-667-1823           \$# CROWN TOBLOCOM \$91-943-9733         \$91-667-1823           \$# CROWN TOBLOCOM \$91-943-9733         \$91-667-1823           \$# CROWN TOBLOCOM \$91-943-9733         \$91-637-1823           \$# CROWN TOBLOCOM \$91-943-9733         \$91-637-1823           \$# CROWN TOBLOCOM \$91-943-9734         \$91-637-1823           \$# CAN'S FLORERS         \$91-637-1823           \$# WOUCO PERRS         \$91-637-1823           \$# WOUCO PERRS         \$91-647-1823           \$# WOUCO PERRS         \$91-943-4483           \$# OUTLANEEX         \$91-943-4821           \$# TOTALANEEX         \$91-943-4821           \$# OUTLANEEX         \$91-940-4821           \$# OUTLANEEX	8
	PERRIS         PERRIS         PERRIS           + #020/W0 7AB/E         \$91-843-2286           + #309WAY         \$91-843-2286           - # SJEWAY         \$91-843-2481           3 ARADICS         \$91-843-4813           3 ARADICS         \$91-843-2484           13 #ALDIS         \$91-847-1821           # STATER BROTHESS         \$91-847-1821           # STATER BROTHESS         \$91-847-1822           75BULDING         +           - # CARL SI R FERRIS         \$91-847-1822           75BULDING         +           - # CARL SI R FERRIS         \$91-847-1824           - # CARL SI R FERRIS         \$91-847-1823           - # CROWN TOBACCO         \$95-843-7824           - # CROWN TOBACCO         \$91-847-1824           - # CROWN TOBACCO         \$91-847-1823           - WORD PERRIS         \$91-867-1803           - WORD PERRIS         \$91-867-1803           - WORD PERRIS         \$91-867-1823           - WORD PERRIS         \$91-867-1233           - WORD PERRIS         \$91-867-1233           - WORD PERRIS         \$91-867-1233           - WORD PERRIS         \$91-867-1233           - WORD PERRIS         \$91-843-972           - # TH	8
	PERRIS         Sector         Sector         Sector                ◆ ROJNO TABLE ◆ SIDWAY SANDWAY	8
	PERRS + ★RUND TABLE PTC21 PERRS PTC21 PE	8
	■ PERRIS	8
	■ PERRIS         ■ 10-10-10 ABLE         ■ 10-10-10 ABLE           ■ * BOLNO TABLE         951-43-2286           ■ * SIDIWAY         \$91-43-2286           ■ * SIDIWAY         \$91-43-2481           3 SANDWOYES &         \$91-43-1483           3 SALADS         \$91-43-21821           ■ * SIDIWAY         \$91-43-21821           ■ * SIDIWAY         \$91-43-21821           ■ * SIDIWAY         \$91-43-21821           ■ * SIDIWAY         \$91-43-21821           ■ * * SIDIWAY         \$91-43-21821           ■ * * SIDIWAY         \$91-43-21821           ■ * CARS BULDING         \$91-43-2286           > * CODYN TOBACCO         \$91-43-2286           ■ * CARS FLORETONS         \$91-467-7275           ■ * WARYS FLORETONS         \$91-467-7275           ■ * WARYS FLORETONS         \$91-467-7281           ■ * WARYS FLORETONS         \$91-467-7130           ■ * WARYS FLORETONS         \$91-467-7130           ■ * WARYS FLORETONS         \$91-467-7130           ■ * WARYS GETEN         \$91-467-7130           ■ * THUNCER         \$91-467-9142<	8
	PERRIS         Sector         Sector           + #CRUND TABLE         Sel-43-2286           - #SUPWAY         Sector         Sel-43-2286           - #SUPWAY         Sector         Sel-43-2483           3 #CRUND TABLE         Sel-43-2484         Sector           3 #CRUPATER BOUTHERS         Sel-43-2484         Sector           4 #CRUPE REDUCTERS         Sel-44-118         Sector           5 #CARL SUPER BOUTHERS         Sel-467-1822         Sector           6 # CARL SUPERBOUTHERS         Sel-467-1822         Sector           5 # CARL SUPERTONS         Sel-467-7825         Sector           6 # CARL SUPERTONS         Sel-467-7825         Sector           6 # CLOS WINNE         Sel-467-7130         Sector           6 # CLOS WINNE         Sector         Sector           0 # CARL SUPERTONS         Sector         Sector           0 # CARL SUPPERTONS         Sector         Sector           0 # CORS WINNE         Sector         Sector           0 # CORS WINNE         Sector         Sector           10 # CORS WINNE         Sector         Sector           11 # COLOTIS         Sector         Sector           12 # COLOTIS         Sector         Sector <t< td=""><td>8</td></t<>	8
	■ PERRIS         ■ 10-10-10 ALLE         ■ 10-10-10 ALLE           ■ * PERRIS         ■ 10-20-10 FRANCE         ■ 10-40-10 FRANCE           ■ ALADS         ■ 10-40-10 FRANCE         ■ 10-40-10 FRANCE           ■ ALADS         ■ 10-40-10 FRANCE         ■ 10-40-10 FRANCE           ■ * PERRIS UNION TERS         ■ 10-40-10 FRANCE         ■ 10-40-10 FRANCE           ● * CARL S.R. FRERIS         ■ 10-40-10 FRANCE         ■ 10-40-10 FRANCE           ● * CARL S.R. FRERIS         ■ 10-40-10 FRANCE         ■ 10-40-10 FRANCE           ● * CARL S.R. FRERIS         ■ 10-40-10 FRANCE         ■ 10-40-10 FRANCE           ● * CARL S.R. FRERIS         ■ 10-40-10 FRANCE         ■ 10-40-10 FRANCE           ● * CARL S.R. FRANCE GETS N         ■ 10-40-140-140-140-140-140-140-140-140-14	8
	■ PERRIS         ■ 10-10-10 ALLE         ■ 10-10-10 ALLE           ■ * PERRIS         ■ 10-20-10 FRANCE         ■ 10-40-10 FRANCE           ■ ALADS         ■ 10-40-10 FRANCE         ■ 10-40-10 FRANCE           ■ ALADS         ■ 10-40-10 FRANCE         ■ 10-40-10 FRANCE           ■ * PERRIS UNION TERS         ■ 10-40-10 FRANCE         ■ 10-40-10 FRANCE           ● * CARL S.R. FRERIS         ■ 10-40-10 FRANCE         ■ 10-40-10 FRANCE           ● * CARL S.R. FRERIS         ■ 10-40-10 FRANCE         ■ 10-40-10 FRANCE           ● * CARL S.R. FRERIS         ■ 10-40-10 FRANCE         ■ 10-40-10 FRANCE           ● * CARL S.R. FRERIS         ■ 10-40-10 FRANCE         ■ 10-40-10 FRANCE           ● * CARL S.R. FRANCE GETS N         ■ 10-40-140-140-140-140-140-140-140-140-14	8
	PERRIS         PERRIS         PERRIS           + #020M07ABLE         \$21-43-2286           + #309WAY         \$91-43-2286           - #309WAY         \$91-43-286           3 #ALOS         \$91-43-286           13 #ALOS         \$91-43-286           14 #37ATERDB017FES \$91-43-286         \$91-43-286           75	8
	■ PERRIS         ■ 10-10-10           ■ # DOUND TABLE         91-043-2286           ■ * SUBWAY         91-043-2286           ■ * SUBWAY         91-043-2286           > * SUBWAY         91-043-2481           3 SANDWOYES & ASUBWAY         91-043-4431           13 SALADS         91-043-2484           14 * STATER BROTHES & 91-043-21821         # STATER BROTHES & 91-043-21821           15 * CARLS & RERRIS         91-043-2286           15 * CARLS & RERRIS         91-043-2286           16 * CORUN TOBACCO         91-043-1733           2 * DOLEDING         91-047-725           2 * CARLS & RORES         93-167-725           2 * DOLEDING         91-047-725           2 * CARLS & RORES         93-167-725           4 * CARLS & RORES         93-167-725           5 * CARLS & RORES         93-167-7120           0 E * NUEVO PERRIS         93-167-7120           0 E * NUEVO PERRIS         93-167-7120           4 * FORICO * VELOS         93-163-7120           4 * THUNCER         93-443-7228           * STALARS PERRIS         95-467-7288           * CARLS & NUEVO PERRIS         95-467-7380           * CARLS & NUEVO PERRIS         95-467-7380           * CARLS & NUEVO PERRIS	8
	■ PERRS         ■ PERRS         ■ PERRS           • ● ROUND TABLE         91-843-2286           • ● SUPWAY         91-843-2286           • ● SUPWAY         91-843-2481           3 SANDWOYES &         91-843-4431           3 SANDWOYES &         91-843-2481           • ● SUPWAY         91-843-2481           • ● START ER BROTHERS         91-847-1821           • ● CARLS & REPRIN         91-847-2286           • ● CARLS & REPRIN         91-847-2286           • ● CARLS & REPRIN         91-847-2326           • ● CARLS & REPRIN         91-847-2328           • ● CARLS & REPRINS         91-847-2328           • NUEVO PERRIS         91-847-238           • NUEVO PERRIS         91-847-238           • NUEVO PERRIS         91-847-2484 </td <td>8</td>	8

Target Street Cross Street ✓

-

<u>Source</u> Haines Criss-Cross Directory

# RAMONA EXPY 2011

RAMONA EXPY PERRIS	52511	
X N PERRIS	BLVD	
18 + + JIFFY LUBE	951-943-2200	8
64 * MCDONALD'S	951-943-9191	0
85 BUILDING	301-340-3131	
5 * ANTOJITOS MEXICANOS	951-940-5570	8
2 * AUI HOME FINANCE	951-940-7417	6
+ * EMPIRE VALLEY	951-657-6050	6
REALTY		
+ * JAMON INC	951-943-0486	6
13 # LAKE PERRIS	951-940-4000	
MARKET	351-340- 4000	
+ + LULU BBQ	951-657-2387	6
+ * MONEY PRO	951-657-9158	8
8 * NANCY PUEBLA	951-657-2704	
RESTAURANT		
6 * RANCHO DENTAL	951-943-7171	6
GROUP	051.047 6616	6
CLINIC	301-343-0010	0
+ TEE BABY'S SOUL	951-443-0696	8
FOOD		
THERAPY CENTER	951-943-8573	8
9 * VERO POSTAL	951-657-2014	7
TERMINAL	051 042 5848	
XTRI BUSINESS SERVICES INC	951-943-6848	3
85		
115 + CASA Mexicana	951-943-4755	6
1 * CASA MEXICANA	951-657-1039	
RSTRNT AND BAR		
★ ★ GOD'S HELPING	951-443-3701	- 4
HAND		1.0
120 8 * CASA GRILL	951-940-9900	- 8
A * MARLIN LLC	951-943-3843	9
+ * PAPA JOHNS PIZZA	951-657-8448	8
	951-943-6862	9
COFFEE	331-343-0002	
+ TAQUERIA Don Jose	951-940-4467	+0
145 + * 99 CENT	951-443-2600	6
DISCOUNT STORE		
A * FARMER BOYS RSTRNT	951-943-6844	
A * MENDEZ MEAT	951-657-8424	5
MARKET	201-001-0454	0
+ * PANADERIA LAS	951-657-8777	6
CONCHITAS		
SMOG N RUN	951-943-1222	6
♣ ★ US JOES	951-943-6912	9
EXPRESS SMOG		
165 A # D'LAGO TAX SERVICE	951-940-5569	
3 * JUGOS Y BIONICOS	951-940-0064	4
EL PARAISO		
3 * NARVAEZ CALIXTO	951-940-0064	8
+ * PERRIS EXPRESS	951-657-5099	4
BARBERSHOP		
+ * PERRIS WATER	951-443-3440	4
PLUS + RAMONA	951-940-9581	8
		0

✓

Target Street Cross Street

-

<u>Source</u> Haines Criss-Cross Directory

#### RAMONA EXPY 2011

185	COMNTY TRAINING PROGRAM	951-657-2984	6
	+ * EXTREME MARINE	951-443-3529	6
	<ul> <li>SINTEK Performance &amp; Tires</li> </ul>	951-940-4035	+0
Х	INDIAN ST		
375	APARTMENT	S	
	ALVAREZ J	951-943-5858	+0
	BREAK It Out Demolition	951-943-5696	
	BROWERS John	951-657-0844	9
	* CAMPER RESORTS OF AM RSRVTNS	951-657 - 7471	
	* CAMPER RSRTS OF AM ADM&OPRTNS	951-657-7497	
	CHAVEZ Hector	951-943-6365	+0
	CISNEROS Alicia	951-943-1498	8
	MORAN Leo	951-443-0604	6
	PURDY Jason	951-443-1661	+0
	TOVAR Patricia	951-943-1818	8
375 764	A * PREMIER LOAN	951-657- 6956	9
	+ * REALTY EXECUTIVES	951-436- 5926	+ 0
780	A * CASH PLUS 207	951-443-1800	9
	A TL3 NAILS & SPA	951-943-7447	9
F	* OLD CHICAGO PIZZA & SPORTS BAR	951-943-1565	9
	RAMONA SUBWAY 41227	951-657 - 4663	9
	RUMZ SMOKE SHOP	951-943-7558	9
796	* CHEVRON	951-943-1033	9
X	BARRETT	AVE	
46	BUS 11 RES	6 NEW	1

-

Cross Street ✓ Source Haines Criss-Cross Directory

	JEVO RD 92 RIS	5/1	
	1110		
	WEALTH CODE 2		
86	XXXXX	00	
91	XXXXX	00	
X	N PERRIS	BLVD	
101	XXXXX	00	
50	MEADOWVIEW APTS		÷.,
	ALVAREZ Maria C BATISTA Esteban	951-443-1589 951-943-8373	+4
	BURKS Ronald	951-943-7075	+4
	CALDERON Gontran	951-943-3086	+4
	CEBELLOS Alva	951-943-1492	-3
52	CHACON Jose CORONADO Rodolfo	951-443-4929 951-943-3831	5
51	CORREA Noemi	951-657-5276	8
	DEPAZ Victor	951-443-0321	0
	DEROMO Carmen	951-940-0623	3
	ESPARZA Mary Lu	951-943-5062	3
	FIGUEROA Jesus Gutierrez	951-657-3513	7
	FLORES Genoveba	951-940-9169	3
	ELORES Manuel	951-940-5680	0
	G6RCALDina	951-443-0331	+4
	Geronimo 2PEREZ	951-657-9530	3
61	INMAN Machicals	951-657-8632	+4
27		951-943-4617	2
	MARIN Benjamin	951-940-7728	+4
	NAVARRO Silvia	951-940-8496	+4
67	ORNELAS Yida THORNE Barbara	951-940-9669	3
0/	VARELLA Emma W	951-440-8284 951-663-0089	+4
	VILLALOBOS Ana L	951-967-9982	+4
50			0
175	* PERRIS UN HI SC	951-657-2	
	*R O P STUDENT STOR	-2171 E 951-943-02	3
	* RENU HOPE	951-657-8016	
	FOUNDATION	1068	3
	* RENU HOPE	951-940-1812	
×	FOUNDATION RUBY DR	10/W/812	+4
0		MANAN	
250	EMERALD	VVAY	
262	HUIZAR Mateo	951-940-9369	3
274	DELGADILLO Soledad	951-443-3025	+4
298	XXXX	00	
355	XXXXX	00	
356 362	XXXX TRUJILLO Steve	00	
368	SAAVEDRA Ramon	951-443-4137 951-657-6871	+4
374	XXXX	00	
380	MESTAZ Alexander	951-940-8390	+4
386	VARGAS Jose	951-657-3058	+4
392 398	FOSTER Emist	951-657-7730 OO	0
400		951-943-6514	+4
X		VE	
610	* MULBERRY CHILD	951-943-6476	9
640	CARE&PRESCHOOL * HAZIT MARKET	951-657-9114	7
660	XXXX	00	1
705	XXXXX	00	
X	MURRIET	ARD	
830	AHMED Majid	00	+4
	* AHMED MAJID DVM	951-657-1957	1
	* NUEVO ROAD ANIMAL HOSPITAL	951-657-1957	1
	HUSPILAL		

-

Cross Street ✓ Source Haines Criss-Cross Directory

	NUEVURD	2005	_
	UEVO RD 92	E71	
		5/1	
PER	RIS		
	WEALTH CODE 1.4		
15	* DONUT STAR		
10	* ROUND TABLE PIZZA	951-657-5358 951-943-2268	
	* SUBWAY	951-943-4943	
	SANDWICHES&SALAD		
33	* PERRIS UNION 76	951-940-4111	
47	* STATER BROS MKT	951-657-1823	
69	* CARL'S JR	951-943-3266	
	RESTAURANT	State that share	
75	* CHECK N GO OF	951-657-9725	+4
	CALIFORNIA INC		
	* CROWN TOBACCO	951-943-6753	3
	* ELEGANT MOMENT	951-443-4384	3
	* KAY'S FLORIST	951-657-2154	
	+ L A'S NOTHING OVER	9 951-657-1310	3
	99		
	* NUEVO PERRIS DENTAL	951-657-1203	
	* POSTAL ANNEX	951-657-8339	
	* PUEBLO VIEJO	951-943-4483	+4
	MEXICAN FOOD	991-949-4409	'
	* STYLE CUTS	951-943-5072	2
91	* SIZZLER	951-940-4021	
	RESTAURANTS PERRIS	S	
101	* PERRIS VALLEY CLNR	S 951-657-2388	
117	* EL POLLO LOCO	951-943-4626	9
119	* KRAGEN AUTO PARTS	951-657-1488	
	PERRIS		
135	* AGUA PURA	951-943-0629	0
	* H&R BLOCK	951-657-6310	3
	* HELP U SELL	951-657-8820	+4
	* LANI NAILS	951-657-7778	7
136	* HILZ STEVEN H OD	951-943-4949	2
	* J C BEAUTY SUPPLYASALON	951-943-9695	0
	LOC N Doc Consulting In		
	* NEW WORLD	951-940-4757	+5
	MORTGAGE	301-940-4/57	+4
	* PERRIS VALLEY VISION	951-943-4949	
	CENTER		
	* REALTY EXECUTIVES	951-940-4848	
	* VISION CENTER PERRI		1
	VALLEY	and the second second	
138	* BIG LOTS NO 259	951-657-9981	3
295	XXXXX	00	
*	30 BUS 2 RES	5 NEW	

Target Street Cross Street ✓

-

<u>Source</u> Haines Criss-Cross Directory

# RAMONA EXPY 2005

			and an and a second second	
	_	<b>ONA EXPY 9</b>	2571	
PE	R	RIS		
		WEALTH COOPE A		
		WEALTH CODE 2	Contraction of the second	
	64	* MCDONALDS	951-943-9191	1
	2	RESTAURANTS		
	85	* APOLLO PROPERTY	951-943-6848	1
		MANAGEMENT	1000	Ξ.
		* B KS DOUGHNUTS	951-657-9597	1
	17	* EL RANCHO GRANDE RESTAURANT	951-657-2704	
		+ LAKE PERRIS MARKET	951-940-4000	
		* MONEY PRO	951-657-9158	1
		* PERRIS VALLEY	951-657-4055	7
		PRINTING CO	TYRE .	
		* VAL VERDE TEACHERS ASSOCIATION	951-943-4416	6
		* XTRI BUSINESS	951-943-6848	
		SERVICES INC		-
3	X	N PERRIS	BIVD	
	15	+ CASA MEXICANA	951-943-4755	+4
1	10	+ GOD'S HELPING HAND		+4
		* SIZZLING STEER STK	951-657-1039	14
1	45	+ FARMER BOYS RSTRNT		
	-	* SMOG N RUN	951-943-1222	+4
1	65	* BLOODLINE	951-443-3830	+4
		+ D'LAGO TAX SERVICE	951-940-5569	8
		* NARVAEZ CALIXTO	951-940-0064	+4
		+ OLD CHICAGO	951-943-1565	7
		PIZZA&SPORTS BAR		
		* PERRIS EXPRESS	951-657-5099	+4
		BARBERSHOP		
		* SHOW TIME VIDEO	951-657-9192	+4
1	85	* ACTION SURVEYS * COMMUNITY TRAINING	951-943-0662	
		* COMMUNITY TRAINING PROGRAM	901-007-2904	1
		* EXTREME MARINE	951-443-3529	+4
		INTERIORS	and the second	
		* FISHING 25	951-940-6000	+4
	X	REDLAND	SAVE	
1	v.	MURRIETA		
1.1	2		951-657-7497	
3	75	* CAMPER RESORTS	301-00/-/43/	-
		* CAMPER RESORTS	951-657-7471	
		AMER RESERVATINS	an our rent	
		FREEMAN Betty	951-443-0680	+4
		LEWIS Mark	951-943-5985	+4
		NARVAEZ Calixto	951-940-1258	+4
1.	X	BARRETT	AVE	
	~	26 BUS 3 RES	13 NEW	
	1	a bus shes	The react	

-

Cross Street ✓ Source Haines Criss-Cross Directory

		VO RD E 925 RIS	71	
		WEALTH CODE 2.2		
	<b>91</b> 101	* SIZZLER RESTAURANT	909-940-4021 OO	2
150.		. MEADOWVIEW APTS		
	40	CAMERAS Noemi	909-657-9409	7
		CHACON Jose	909-443-1708	+0
		CHAVEZ Alicia	909-940-0590	7
	48	CORONA Evaristo	909-657-2642	6
		CORONADO Rodolfo	909-943-3831	5
	20	CRESPO Celida	909-657-4786	+0
		DE Paz Victor	909-443-0321	+0
		DE Romo Carmen	909-657-2582	9
	24	DOMINGUEZ Magdalena	909-657-9351	9
		ESPERANZA Jovita	909-943-6826	6
		FIGUEROA Jesus Gutierrez	909-657-3513	7
		FLORES Manuel	909-940-5680	+0
	28	GARCIA Dina	909-943-2138	
	28	GARCIA Jose	909-943-2138	
	46	GOMEZ Yolanda	909-943-1520	8
		HEREDIA Jose	909-940-0593	+0
		LOPEZ Dora	909-657-0505	7
		NAVARRO Jose	909-940-6410	+0
		O'Conner Ruvyde	909-940-0757	+0
		OREDONDO Maria	909-657-1359	+0
		RAZO Pedro	909-943-7502	
		ROUGHTONCO	909-940-1752	
		and the state of the second second	909-657-5074	
		SERNA E	939-857-9774	9
			909-943-2118	
			909-940-0728	
			909-943-2967	
		VILLALOBOS Ana M	909-657-9138	+0
150			000 657 0171	
			909-657-2171 909-657-2838	1
		* PERRIS HI SC CMTY SWMMNG POOL	11. 11.	
		* PERRIS HI SC SPECIAL ED	1	1
		* R O P STUDENT STORE • MUEHLHAUSEN Emey		

-

Source Haines Criss-Cross Directory

NUEVO RD E	92571 COM		N
262 PADILLA MacArio 286 RUBALCAVA Gonzalo	00	40	M
355 XXXX	00		
356  ROMERO William 362  RODGERS Michael	00	+0	
368 •SERRATO Luis	00	+0	
374 OHUNT Clarence D 380 OALVAREZ Dolores	9857-6545	+0	1
386 MCLERRAN Elvin C MCLERRAN Sylvia M	909-857-1324		1
392 •FOSTER E	909-657-7730	+0	1
	909-657-7730 909-943-0290	+0	1
@LOPEZ Lucia	00	+0	1
406 •SAGER Harold	00	+0 +0	1
412 •SAGER Harold 418 •OSER Clarence	00 909-657-9366	+0	
X GLENVIEW			1
424 ANAYA Manuel	00	+0	1
436 •BARCLAY Russell	00	+0	
442 •FRAZIER James X WILSON A	00	+0	
	00		1
610 * MULBERRY CHILD CARE&PRESCHOOL	909-943-6476	9	
640 + HAZIT MARKET	909-657-9114	7	1
	00		-
830 XXXX	00 29 NEW		
* 7 BUS 56 RES	29 NEW		
NUEVO RD W 925	571		
PERRIS			
WEALTH CODE 5.0			
15 + DONUT STAR	909-657-5358	1	
* ROUND TABLE PIZZA	909-943-2268	1	
* SUBWAY SANDWICHES&SALADS	909-943-4943	1	N
33 * PERRIS UNION 76 * PERRIS 76	909-940-4111 909-940-4111	2 2	N
47 * STATER BROS MKT	909-657-1823	-	
69 * CARLS JR RESTAURANT	909-943-3266	1	
75 BUILDING		5	
* BOZNER RICHARD P OD	909-943-4949		
* BRADLEYS FLORIST * CIGARETTES CHEAPER	909-657-2154	6	
* CIGARETTES	909-943-9521 909-943-9961	9	N
CHEAPTER 869 * FIXX THE	909-943-1913	6	E
* FORMAL OCCASIONS	909-657-4770 909-943-4949	8	
* HILZ STEVEN H OD * KAYS FLORIST	909-657-2154	8	
+ L A'S NOTHING OVER 9 99	909-657-1310	+0	
* NUEVO PERRIS	909-657-1203	2	
DENTAL * PERRIS VALLEY	909-657-0613	1	
TRAVEL * PERRIS VALLEY VISION	0101010000	5	
CENTER		7	
* PUEBLO VIEJO MEXICAN FOOD	909-943-4483	1	
* TRAVEL CONCEPTS * VISION CENTER PERRI	909-657-0613	1	
* VISION CENTER PERHI VALLEY			
75 101 * PERRIS VLY CLNRS	909-657-2388	1	
* RITE AID PHARMACIES	5 909-943-5868	9	1
117 + EL POLLO LOCO 119 + KRAGEN AUTO PARTS	909-943-4626 909-657-1488	9 2	0
135 * AGUA PURA * BLOCK HAR	909-943-0629 909-657-6310	+0	
* LANI NAILS	909-657-7778	7	
* PAKS LOCKSMITHASHOE	909-657-9974	8	
REPAIR	909-857-0811	9	
136 CALEY Barbara +HURTADO ARMANDO	909-443-1111	8	
REANTRY PUB + J C BEAUTY	909-943-9695	+0	
SUPPLY&SALON	909-943-2388		
* J C BEAUTY SUPPLY&SALON			
* REALTY EXECUTIVES 138 * PIC N SAVE NO 259	909-940-4848 909-657-9981		
295 XXXX	00		
a contract internet			1
ZIP CODE S	92570		
PERRIS			
WEALTH CODE 1.0			
WEALTH CODE 1.0			1
410 ADAMS A	909-657-610		
ADAMS Betty	909-657-810		
420 •VILLEGAS Paul 435 •BRISCOE Robert L	00 909-657-333		1
571 PRATT Jim	909-657-227 909-940-912	9	
	ES 909-940-507		
	00		18.1

Target Street Cross Street ✓

-

<u>Source</u> Haines Criss-Cross Directory

# RAMONA EXPY 2000

PER	ONA EXPSW	IY 9257	1
	WEALTH CODE 3.0		
	WEALTH CODE 30		
64	* MCDONALDS RESTAURANTS	909-943-9191	1
85	BUILDING	-	
	* B KS DOUGHNUTS * COLE VOCATIONAL SERVICES	909-657-9597 909-656-4111	
	* EL RANCHO GRANDE RESTAURANT	909-657-2704	•
	<b>*I GOTTA SEE IT VIDEO</b>	909-940-4513	+(
	* LAKE PERRIS MARKET	909-940-4000	
	* PERRIS VALLEY MORTGAGE 0CO	909-657-6832	1
	* PERRIS VALLEY PRINTING CO	909-657-4055	7
	* PERRIS VLY RLTY&DVLPMNT CO * VAL VERDE TEACHERS	909-940-9130	
	* VAL VENDE TEACHERS ASSOCIATION * WAYMAN CO	909-943-4410	+
85	* HATMAN CO	909-907-9139	-
115	* CALIFORNIA AUTO MART	909-940-0800	+(
	* SHOP&SAVE MARKET	909-940-0999	+(
	+ SIZZLING STEER STK	909-657-1039	1
145	* CLIFS SPCLZD FISHING&HUNTING	909-443-0071	+0
	* EXPRESS WAY AUTOMOTIVE	909-940-5517	+
	* FARMER BOYS RSTRNT		1
165	* CHICAGO PIZZERIA	909-943-1565 929-940-5569	1
	* D'LAGO TAX SERVICE * OLD CHICAGO PIZZA&SPORTS BAR	909-943-1565	1
185	* ACTION SURVEYS	909-943-0662	1
	* ALLSTATE INS SALES	909-657-4689	+0
	* COMNTY TRAINING PROGRAM	909-657-2984	1
	* GET WET WATER CRAFT RENTALS	909-943-1033	7
100	* LAKE PERRIS BOAT REPAIR	909-943-1033	1
375	* CAMPER RESORTS AMER ADMIN&OPER	909-657-7497	
	* CAMPER RESORTS AMER RESERVATNS	909-657-7471	
	* DOUBLE K GENERAL ST	909-943-2153	-
	* WKSH MANAGEMENT SALES 29 BUS 0 RES	and the	1

Target	Street

-

<u>Cross Street</u> ✓ Source Haines Criss-Cross Directory

1	a 1 BUS 21 RES	2 NEW
NUE	VO RD E 9257	1
		Korr Korr
PEF	INIS	
	WEALTH CODE 3.0	
91	*SIZZLER RESTAURANT	940-4021
101	XXXX	00
150	MEADOWVIEW APTS	1.
	BLACKMAN Earlene	943-0957
	CORONA Josefina	943-3122 +
	CORONADO Rodolfo	943-3831 +
	DIAS John Rev	943-2212 +
	FOLEY Ada	943-6320
	GARCIA Dina	943-2138
	GARCIA Jose	943-2138
	JONES Frances D	943-4476
	RAMIREZ Paul	943-0852
	SARPRONG Edmund	943-6506
	SCHNEIDER Cheryl	943-3008
	SUAZO Jesus	657-3330 +
	TILLMON J TREVINO Elizabeth	943-2118
	VERA Celia	943-3150 +
150	and and the second s	943-2967 +
175	*PERRIS UN HI	657-2171
	*PERRIS UN HI	940-5316
	*PERRIS UN HI	
	*PERRIS UN HI CAFE	940-5398 943-2418
	*PERRIS UN HILL P	940-4322
	*PERRIS UN HI POOL	657-2838
	* PERRIS UN HI SPCL	657-0461
	<b>*R O P STUDENT STORE</b>	943-0216

-

Source Haines Criss-Cross Directory

# NUEVO RD 1995

INC		1995
		ENSIDE .
	VO RD E	92571 CONT
	0 XXXX	00
		00
290		00
35	DOLUTION INTELL	00
		657-6716
	2 XXXX	00
368	BOLTON H L	657-5237
3/4		657-6545
386		657-1324
-	MCLERRAN Sylvia M	657-1324
392	FALER Edgar	657-9211
398		657-4667
400	LEDESMA Benito	
410		657-3072 2
430	OSER Clarence	
		657-7195
510		00 657-4269 2
610	*BRIGHT BGNNGS PRESC	047-6476
640	*HAZIT MARKET	943-6476 1
660		657-2588 1
705		00
830	+AHMED MA IID DVH	657 1057 O
	*NUEVO ROAD ANML HSP	657-1957 0
1175	SHIELDS Jeff	928-3573 +5
	* 13 BUS 37 RES	8 NEW
	ST HES	ONEW
		1.1
NU	EVO RD W 9257	1
PER	RRIS	
FER	GINE	
	WEALTH CODE 2.0	
	The section of the se	
15	*DONUT STAR	657-5358 1
	*ROUND TABLE PIZZA	943-2268
		943-4943 1
33		940-4111 2
	*STATER BROS MKT	657-1823 0
69	*CARLS JR RESTAURANT	943-3266 1
75		657-6310 1
	*BOZNER RICHARD P OD	
	*BRADLEYS FLORIST	
		943-7060 0
		940-0231+5
		943-9823+5
	*NUEVO PERRIS DENTAL	657-1203 2
		657-1203 2
	*PERRIS OPTOMETRICS	
	*PERRIS PET GROOMING	657-0335+5
	*PERRIS PET SUPPLY	657-8799 3
	*PERRIS VLY TRAVEL	657-0613 1
	*PERRIS VLY VISION	943-4949+5
	*TRAVEL CONCEPTS	657-0613 1
		940-0242 2
	<b>*VISION LAB</b>	943-4949+5
101	*PAY LESS DRUG PHARM	657-8848+5
	*PAY LESS DRUG PHARM *PAY LESS DRUG STORE	943-7855 0
	<b>*PAY LESS DRUG STORE</b>	943-0620 0
	*PAY LESS DRUG STORE	943-6868 0
	<b>*PAY LESS 1 HR PHOTO</b>	943-0701 2
	*PERRIS VLY CLEANERS	657-2388 1
117	*EL POLLO LOCO	943-4626 1
	*KRAGEN AUTO WORKS	657-1488 2
119		
119	*A CLSSC BTY SPL SLN	943-0420 2
	*DIAMOND KING	943-3664 3
	*DIAMOND KING *FORMAL OCCASIONS	943-3664 3 657-4770 1
	*DIAMOND KING *FORMAL OCCASIONS *LOOKN GOOD TNNG SLN	943-3664 3 657-4770 1 657-5114+5
	*DIAMOND KING *FORMAL OCCASIONS *LOOKN GOOD TNNG SLN *MUTUAL OF OMAHA	943-3664 3 657-4770 1 657-5114+5 242-6000 2
135	*DIAMOND KING *FORMAL OCCASIONS *LOOKN GOOD TNNG SLN *MUTUAL OF OMAHA *WALSH IMSURANCE	943-3664 3 657-4770 1 657-5114+5 242-6000 2 657-2525 2
	*DIAMOND KING *FORMAL OCCASIONS *LOOKN GOOD TNNG SLN *MUTUAL OF OMAHA *WALSH INSURANCE *L A NAIL SALON	943-3664 3 657-4770 1 657-5114+5 242-6000 2 657-2525 2 657-7778 2
135	*DIAMOND KING *FORMAL OCCASIONS *LOOKN GOOD TNNG SLN *MUTUAL OF OMAHA *WALSH INSURANCE *L A NAIL SALON *VIDEO TIME	943-3664 3 657-4770 1 657-5114+5 242-6000 2 657-2525 2 657-7778 2 943-3116 2
135 136 138	*DIAMOND KING *FORMAL OCCASIONS *LOOKN GOOD TNNG SLN *MUTUAL OF OMAHA *WALSH INSURANCE *L A NAIL SALON *VIDEO TIME *PIC N SAVE NO 259	943-3664 3 657-4770 1 657-5114 +5 242-6000 2 657-2525 2 657-7778 2 943-3116 2 657-9981 +5
135	*DIAMOND KING *FORMAL OCCASIONS *LOOKN GOOD TNNG SLN *MUTUAL OF OMAHA *WALSH INSURANCE *L A NAIL SALON *VIDEO TIME	943-3664 3 657-4770 1 657-5114+5 242-6000 2 657-2525 2 657-7778 2 943-3116 2
135 136 138	*DIAMOND KING *FORMAL OCCASIONS *LOOKN GOOD TNNG SLN *MUTUAL OF OMAHA *WALSH INSURANCE *L A NAIL SALON *VIDEO TIME *PIC N SAVE NO 259	943-3664 3 657-4770 1 657-5114 +5 242-6000 2 657-2525 2 657-7778 2 943-3116 2 657-9981 +5
135 136 138	*DIAMOND KING *FORMAL OCCASIONS *LOOKN GOOD TNNG SLN *MUTUAL OF OMAHA *WALSH IMSURANCE *L A NAIL SALON *VIDEO TIME *PIC N SAVE NO 259 XXXX	943-3664 3 657-4770 1 657-5114+5 242-6000 2 657-2525 2 657-7778 2 943-3116 2 657-9981+5 00
135 136 138	*DIAMOND KING *FORMAL OCCASIONS *LOOKN GOOD TNNG SLN *MUTUAL OF OMAHA *WALSH IMSURANCE *L A NAIL SALON *VIDEO TIME *PIC N SAVE NO 259 XXXX	943-3664 3 657-4770 1 657-5114+5 242-6000 2 657-2525 2 657-7778 2 943-3116 2 657-9981+5 00
135 136 138	*DIAMOND KING *FORMAL OCCASIONS *LOOKN GOOD TNNG SLN *MUTUAL OF OMAHA *WALSH INSURANCE *L A NAIL SALON *VIDEO TIME *PIC N SAVE NO 259	943-3664 3 657-4770 1 657-5114+5 242-6000 2 657-2525 2 657-7778 2 943-3116 2 657-9981+5 00
135 136 138	*DIAMOND KING *FORMAL OCCASIONS *LOOKN GOOD TNNG SLN *MUTUAL OF OMAHA *WALSH IMSURANCE *L A NAIL SALON *VIDEO TIME *PIC N SAVE NO 259 XXXX	943-3664 3 657-4770 1 657-5114+5 242-6000 2 657-2525 2 657-7778 2 943-3116 2 657-9981+5 00
135 136 138 295	*DIAMOND KING *FORMAL OCCASIONS *LOOKN GOOD TNNG SLN *MUTUAL OF OMAHA *WALSH IMSURANCE *L A NAIL SALON *VIDEO TIME *PIC N SAVE NO 259 XXXX	943-3664 3 657-4770 1 657-5114+5 242-6000 2 657-2525 2 657-7778 2 943-3116 2 657-9981+5 00
135 136 138 295	*DIAMOND KING *FORMAL OCCASIONS *LOOKN GOOD TNNG SLN *MUTUAL OF OMAHA *WALSH IHSURANCE *L A NAIL SALON *VIDEO TIME *PIC N SAVE NO 259 XXXX ZIP CODE 925	943-3664 3 657-4770 1 657-5114+5 242-6000 2 657-2525 2 657-7778 2 943-3116 2 657-9981+5 00
135 136 138 295	*DIAMOND KING *FORMAL OCCASIONS *LOOKN GOOD TNNG SLN *MUTUAL OF OMAHA *WALSH IMSURANCE *L A NAIL SALON *VIDEO TIME *PIC N SAVE NO 259 XXXX	943-3664 3 657-4770 1 657-5114+5 242-6000 2 657-2525 2 657-7778 2 943-3116 2 657-9981+5 00
135 136 138 295	*DIAMOND KING *FORMAL OCCASIONS *LOOKN GOOD TNNG SLN *MUTUAL OF OMAHA *WALSH IHSURANCE *L A NAIL SALON *VIDEO TIME *PIC N SAVE NO 259 XXXX ZIP CODE 925	943-3664 3 657-4770 1 657-5114+5 242-6000 2 657-2525 2 657-7778 2 943-3116 2 657-9981+5 00
135 136 138 295	+DIAMOND KING +FORMAL OCCASIONS +LOOKN GOOD TNNG SLN +MUTUAL OF OMAHA +WALSH INSURANCE +L A NAIL SALON +VIDEO TIME +PIC N SAVE NO 259 XXXX ZIP CODE 925 WEALTH CODE 1.4	943-3664 3 657-4770 1 657-5114+5 242-6000 2 657-2525 2 943-3116 2 657-778 2 943-3116 2 657-9981+5 00
135 136 138 295 410	+DIAMOND KING +FORMAL OCCASIONS +FORMAL OCCASIONS +ULOKN GODD TNNG SLN +WUTUAL OF OMAHA *WALSH INSURANCE +ULA NAIL SALON *VIDEO TIME *PIC N SAVE NO 259 XXXX ZIP CODE 925 WEALTH CODE 1.4 ADAMS AI	943-3664 3 657-4170 1 657-5114+5 242-6000 2 657-2525 2 943-3116 2 657-7778 2 943-3116 2 657-9981+5 00 70
135 136 138 295 410	+DIAMOND KING +FORMAL OCCASIONS +FORMAL OCCASIONS +ULOKN GOOD TNNG SLN +MUTUAL OF OMAHA *WALSH INSURANCE +VIDEO TIME *VIDEO TIME *PIC N SAVE NO 259 XXXX ZIP CODE 925 WEALTH CODE 1.4 ADAMS AI ADAMS Betty	943-3664 3 657-4170 1 657-5114+5 242-6000 2 657-2525 2 943-3116 2 657-9981+5 00 70
135 136 138 295 410 420	+DIAMOND KING +FORMAL OCCASIONS +LOOKN GOOD TNNG SLN +MUTUAL OF OMAHA +WALSH INSURANCE +L A NAIL SALON +VIDEO TIME +PIC N SAVE NO 259 XXXX ZIP CODE 925 WEALTH CODE 1.4 ADAMS AI ADAMS AI ADAMS Betty XXXX	943-3664 3 657-4770 1 657-5114+5 242-6000 2 657-2525 2 943-3116 2 657-778 2 943-3116 2 657-9981+5 00 70
135 136 138 295 410 420 435	+DIAMOND KING +FORMAL OCCASIONS +FORMAL OCCASIONS +UOKN GODD TNNG SLN +WUTUAL OF OMAHA *WALSH IMSURANCE +UA NAIL SALON *VIDEO TIME *PIC N SAVE NO 259 XXXX ZIP CODE 925 WEALTH CODE 1.4 ADAMS AI ADAMS Betty XXXX BRISCOE Robert L	943-3664 3 657-4170 1 657-5114+5 242-6000 2 657-2525 2 943-3116 2 657-9981+5 00 70
135 136 138 295 410 420 435 571	+DIAMOND KING +FORMAL OCCASIONS +FORMAL OCCASIONS +ULOKN GOOD TNNG SLN +WUTUAL OF OMAHA *WALSH INSURANCE +UDEO TIME *VIDEO TIME *PIC N SAVE NO 259 XXXX ZIP CODE 925 WEALTH CODE 1.4 ADAMS AI ADAMS AI ADAMS Betty XXXX BRISCOE Robert L PRATT Jim	943-3664 3 657-4170 1 657-5114+5 242-6000 2 657-2525 2 943-3116 2 657-9981+5 00 70 657-8101 657-8101 657-8101 00 657-3334 657-2279 9
135 136 138 295 410 420 435	+DIAMOND KING +FORMAL OCCASIONS +LOOKN GOOD TNNG SLN +MUTUAL OF OMAHA +WALSH INSURANCE +L A NAIL SALON +VIDEO TIME +PIC N SAVE NO 259 XXXX ZIP CODE 925 WEALTH CODE 1.4 ADAMS AI ADAMS Betty XXXX BRISCOE Robert L PRATT Jim +LOPER R V CONSTR	943-3664 3 657-4770 1 657-5114+5 242-6000 2 657-2525 2 943-3116 2 657-778 2 943-3116 2 657-9981+5 00 70 70 657-8101 657-8101 00 657-8101 00 657-334 657-2279 9 657-0279 9
135 136 138 295 410 420 435 571 638	+DIAMOND KING +FORMAL OCCASIONS +FORMAL OCCASIONS +UOKN GODD TNNG SLN +WUTUAL OF OMAHA *WALSH IMSURANCE +UA NAIL SALON *VIDEO TIME *PIC N SAVE NO 259 XXXX ZIP CODE 925 WEALTH CODE 1.4 ADAMS AI ADAMS Betty XXXX BRISCOE Robert L PRATT Jim *LOPER R V CONSTR SOMMEMMEYER Chas Sr	943-3664 3 657-4170 1 657-5114+5 242-6000 2 657-2525 2 943-3116 2 657-9981+5 00 70 657-8101 657-8101 657-8101 00 657-8101 657-8101 657-8101 657-3334 657-2279 9 657-0651+5 943-7757+5
135 136 138 295 410 420 571 638 645	+DIAMOND KING +FORMAL OCCASIONS +FORMAL OCCASIONS +ULOKN GOOD TNNG SLN +WITUAL OF OMAHA *WALSH INSURANCE +ULA NAIL SALON +VIDEO TIME +PIC N SAVE NO 259 XXXX ZIP CODE 925 WEALTH CODE 1.4 ADAMS AI ADAMS AI ADAMS Betty XXXX BRISCOE Robert L PRATT Jim +LOPER R V CONSTR SOMMERMEYER Chas Sr +PERRIS GREENHOUSES	943-3664 3 657-4170 1 657-5114+5 242-6000 2 657-2525 2 943-3116 2 657-778 2 943-3116 2 657-9981+5 00 70 657-8101 657-8101 657-3334 657-0651+5 943-7757+5 940-5070 3
135 136 138 295 410 420 435 571 638	+DIAMOND KING +FORMAL OCCASIONS +FORMAL OCCASIONS +UOKN GODD TNNG SLN +WUTUAL OF OMAHA *WALSH IMSURANCE +UA NAIL SALON *VIDEO TIME *PIC N SAVE NO 259 XXXX ZIP CODE 925 WEALTH CODE 1.4 ADAMS AI ADAMS Betty XXXX BRISCOE Robert L PRATT Jim *LOPER R V CONSTR SOMMEMMEYER Chas Sr	943-3664 3 657-4170 1 657-5114+5 242-6000 2 657-2525 2 943-3116 2 657-9981+5 00 70 657-8101 657-8101 657-8101 00 657-8101 657-8101 657-8101 657-3334 657-2279 9 657-0651+5 943-7757+5

5601374.5 Page: A12

Cross Street

-

Source Haines Criss-Cross Directory

	NONA EXPSWY	92571
85	*B KS DOUGHNUTS	657-0117 2
	*CASTANEDA ASSOCTS	940-4380 3
	*COLE VOCATIONAL SYS	943-7875 2
	TELHANCHU GHANDE	657-2704 2
	TUOLDENS TIDEO LAB	007-4027 2
	+WESTEN LINION PCK LIP	940-4000 3
115	+HANSEN F H BL FST	657-7300 2
	*RACEWAY HONDA	924-6632+5
	*RACEWAY HONDA	943-2061+5
	*RACEWAY SUZUKI	943-2061+5
	*RACEWAY SUZUKI	924-6632+5
- Anna	<b>*SIZZLING STEER STK</b>	657-1039 2
145	*ENGINE SWAP	940-4373+5
	*FARMER BOYS RSTRNT	943-6844 2
	*KELLY PERFORMANCE	940-4373+5
165	XXXX	00
185	*ACTION SURVEYS	943-0662 2
	*COMNTY TRAINING PRG	
3/5	*CAMPER RSRTS AM ADM	
	*CAMPER RSRTS AM RES *DOUBLE K GENERAL ST	
	*HAIRS MIKEY	657-1949+5
770	*JACK IN THE BOX	654-3374 3
	*R G R FARMING CO	654-8835 2
	XXXX	00
	PLATINGA BIII Jr	654-8225 9
		654-1161 9

-

Source Haines Criss-Cross Directory

ERRIS	00
150 MEADOWVIEW APTS	BARA LAND
BARRY Willie A CARTER Christoph C	00 . 8
CASTRO Raul R	00 4
CHENEY Theresa M	00 5
DENNIS Clara D	00 4 657-0141 7
DIAS John Rev GASCA Linda	00 +0
GIBSON Brenda A	00 5
HARRIS Livia	943-1875 +0
HENDERSON Queen E HIHN Jack E	943-5282 7 657-4409 4
HINTON Rosie L	00
HUNSICKER Mark S	00 943-5433 +0
JACKSON Bernard JAMES Calvin	00 4
KELLY Kim	943-2465 +0
KENNISON Leon	00 +0
LIGON Marcelett M J LIVINGSTON Waunita	00
MALONE Clarence E J	00
MCGRUDER Agnes R	00 657-5605 3
MCKEON Francis *MEADOWVIEW APTS 2	657-5605 3 657-1841 3
MOUNT Wm C	657-3630 3
NELSON Terry	943-0792 9
NORRIS Vickie I PERRY Alvin	00 4 657-7741 9
PHILLIPS Thelma J	00
PILLAR Victory L	00
RAMIREZ Mattie P REVELES Paul	00 657-0819 9
RHINEHART Charlene	00
RIVERA E	657-2472 7
ROBINSON Nadine M ROSS Theodore	657-6627 9 00
ROTA Wanda	943-1891 +0
SALAZAR Silvano R	00
SCHNEIDER Cheryl SMITH Beverly	943-3008 5 00
SWEENEY Julia A	00
TORRES Maria R	00 4
VILLEGAS Richard L	00 4 657-8578 +0
WALKER Mildred WILLIAMS Yolanda J	00 +0
WOODARD Ora	943-8909 9
150 175 *PERRIS UN HS PERRIS	657-2171 9
*R O P STUDENT STORE	943-0216 9
250 MARTINEZ Juan Jose	943-3458 +0
274 XXXX 298 SELBY Kenneth	00 657-4405 5
ZACHARY Ricard	657-4405 5
355 XXXX	00
358 ROMERO William	657-6716 00
368 BOLTON H L	657-5237
374 HUNT Clarence D	657-6545
380 XXXX 386 MCLERRAN Elvin C	00
MCLERRAN Sylvia M	657-1324
392 FALER Edgar	657-9211
398 ALVARADO Henry J 400 ERICKSON D N	657-4667 657-4408
406 XXXX	00
418 OSER Clarence	657-9366
424 XXXX	00 657-7195 1
430 CLINE E A 435 XXXX	00
A36 XXXX	00
442 BRYAN Dorothy	657-1490
660 XXXX	00
NOT HEALTH	00
830 *AHMED MAJID DVM *NUEVO ROAD ANML HS	657-1957 +0 657-1957 7
THUEYO HUAD ANME HS	00/-190/ /
BLADE Phillip J	00
TABER Bernard E	00 1
1175 XXXX * 5 BUS 74 RES	00 10 NEW
* 0000 Minus	Note of the second
NUEVO RD W 923 PERRIS	370
Statistics, distances in Manufactures in	A STREET STREET
47 *STATER BROS MARKET	042-7060+0
75 *FANTASTIC SAMS 101 *PAY LESS DRUG STOR	943-7060+0 E 943-7855+0
*PAY LESS DRUG STOR	E 943-0620+0
*PAY LESS DRUG STOR	E 943-6868+0
295 *HI LIFE HOMES 410 ADAMS AI	657-0636 5 657-8101
ADAMS Betty	657-8101
420 DINI M V	657-7090
435 BRISCOE Robert L 571 PRATT Jim	657-3334 1
OTI PRATI JIM	
645 *PERRIS VLY GREENHS	



Source Haines Criss-Cross Directory

✓ - Haines	Criss-Cross Directory
RAMONA EXPY 1990	
RAMONA EXPSWY PERRIS	92370
375 *CAMPER RSRTS AM ADM *CAMPER RSRTS AM RES *CAMPER RSRTS AM RES *CAMPER RSRTS AM SLS PRUIT Conniemar J STYRKER James F 1209 CROSS Jas 1283 PLATINGA BIII Jr 1312 BOUNDY Jack L 1387 ABATTI Santina A *HEMET VLY FEED * 4 BUS 6 RES	657-7497 9 657-7471 9 657-7457 9 00 4 00 +0 654-1598 9 654-8225 9 00 4 00 40 654-1161 9 2 NEW

-

Source Haines Criss-Cross Directory

	NUEVURD	900	
NUE	/O RD E 9230		33
PERF	RIS		13
101	XXXX	0000	Þ
150	MEADOWVIEW APTS	00	Г
	COTTON MARIL YN	657-8173 +5	L
	CUBERO EDIE	943-3094 +5	١.
	FOOTS MADOL YN	657-8117 3	Ľ
	HARBIN CLARA B	657-7943 3	1
	HIHN JACK E	657-4409 4	Ľ
	KEYES BILLY	657-5570 4	L
	LASTER BOOKER	657-7142 +5	
		657-8173 +5	L
	LONG LORETTA	657-4535 +5	Ľ
	MCKEON FRANCIS	657-5605 3	L
	MEADOWVIEW APTS 2	657-1841 3	Ŀ
	MOUNT WM C	657-3630 3	L
	QUEZADA JOSEFINA	943-2554 +5	
		943-3008 +5	L
	SCOGGINS FREDERICK	943-2243 4 943-2291 +5	Ľ
	THOMAS LUTHER JR	657-3877 +5	L
	WHARRIET W	657-8764 +5	L
	WHITE DEBRA	943-2568 4	L
150	THE DESIGN	045-2000 4	L
262	LOVINS ROBERT	657-1020 9	1
298	SELBY KENNETH	657-4405 +5	
	ZACHARY RICARD	657-4405 +5	Ľ
355	XXXX	00	
356	ROMERO WILLIAM	657-6716 9	L
362	CHAVEZ RICHARD	657-6521 +5	
368	BOLTON H L	657-5237	L
374	HUNT CLARENCE D	657-6545	
386	MCLERRAN ELVIN C	657-1324 9	
392	FALER EDGAR	657-9211 0	
398	ALVARADO HENRY J	657-4667	
400	ERICKSON D N PERRYMAN EVERETT	657-4408 943-3215 +5	
	And And And And		1
995 1175	AYO MARY DAVISON D	943-1856 +5 943-3356 +5	
*	1 BUS 34 RES	16 NEW	
NUE	O RD W 9237	0	
PERF	RIS	a la calla a	
295	HI LIFE HOMES	657-0636+5	1
410	ADAMS AL	657-8101 1	
412	SAGER HAROLD B	657-4529	
418	OSER CLARENCE	657-9366 0	
420	RINI M V	657-7090 6	
430	CLINE E A	657-7195 1	
435	BRISCOE ROBERT L	657-3334 1	
442	BRYAN RONALD	657-1490 2	
571	PRATT JIM	657-2279 6	
645	MOORE RAY	943-4368 +5	
	PERRIS VLY GREENHSE	657-8191 9	
683	2 BUS 10 RES	00	1
	2 BUS 10 RES	2 NEW	18

-

Cross Street ✓ Source Haines Criss-Cross Directory

NUE	VO RD 92370 PI	ERHIS
81	SPECK RANDY	657-4785+1
101	XXXX	00
250	MALLOY WM	657-5797 6
262	LOVINS ROBERT	657-1020 9
274	SLAYTON MARY C	657-5905 6
286	RYAN JOHN	657-6471+1
310	XXXX	00
355	SQUIER HOWARD RLTY	657-2345
356	ROMERO WILLIAM	657-6716 9
362	XXXX	00
368	BOLTON H L	657-5237
374	HUNT CLARENCE D	657-6545

-

Cross Street ✓ Source Haines Criss-Cross Directory

NUEVO	RD	92370 CONT
380	XXXX	00
386	MCLERRAN ELVIN C	657-1324 9
392	FALER EDGAR	657-9211 0
398	ALVARADO HENRY J	657-4667 5
400	ERICKSON D N	657-4408 5
410	ADAMS AL	657-8101+1
412	SAGER HAROLD B	657-4529
418	OSER CLARENCE	657-9366 0
420	RINI NICK	657-7090 6
430	CLINE R E	657-7195+1
435	BRISCOE ROBERT L	657-3334 +1
436	XXXX	00
442	LOVINS RUTH	657-1572 0
571	PRATT JIM	657-2279 6
645	PERRIS VLY GREENHSE	657-8191 9
683	ANTHON D C	657-9768 0
755	XXXX	00
757	GARAT JOHN L	657-2361 0
1175	PERRISIAN PDLE PRLR	657-5255 5
	SHULZE EARL E	657-5255 5
1175%	DEVOID JESSE	657-8874 9
	DEVOID SANDY	657-8874

-

Cross Street ✓ Source Haines Criss-Cross Directory

NUEV	0 RD 92370	PERRIS	
1014	PERRIS UN F	I ADULT	657-2149 4
310	MALLOY WM		657-5797
320	CARR BERNAR	D	657-2243
330	SLAYTON MAP	IY C	657-5905
350	SCHUSTER WM	1 J	657-4783
3554	SQUIER HOWA	RD RLTY	657-2345
356	XXXX		00
368	BOLTON H L		657-5237
	HUNT CLAREN	ICE D	657-6545
	FRAPPIER FR		657-5985
	ALVARADO HE		657-4667+5
and the second se	ERICKSON D		657-4408+5
	SAGER HAROL	Los it is a star	657-4529
418			657-3576 4
	LAYLANDER K		
	PERRISIAN P		657-5255+5
969.5	SHULZE EARL		657-5255+5

Ramona Expressway Ramona Expressway Perris, CA 92571

Inquiry Number: 5601374.3 March 26, 2019

# **Certified Sanborn® Map Report**



6 Armstrong Road, 4th floor Shelton, CT 06484 Toll Free: 800.352.0050 www.edrnet.com

#### 03/26/19 Certified Sanborn® Map Report Site Name: Client Name: Ramona Expressway Hillmann Environmental Co. 1745 W Orangewood Avenue Ramona Expressway Perris, CA 92571 Orange, CA 92868-0000 EDR Inquiry # 5601374.3 Contact: Davis Tang

The Sanborn Library has been searched by EDR and maps covering the target property location as provided by Hillmann Environmental Co. were identified for the years listed below. The Sanborn Library is the largest, most complete collection of fire insurance maps. The collection includes maps from Sanborn, Bromley, Perris & Browne, Hopkins, Barlow, and others. Only Environmental Data Resources Inc. (EDR) is authorized to grant rights for commercial reproduction of maps by the Sanborn Library LLC, the copyright holder for the collection. Results can be authenticated by visiting www.edrnet.com/sanborn.

The Sanborn Library is continually enhanced with newly identified map archives. This report accesses all maps in the collection as of the day this report was generated.

#### Certified Sanborn Results: Certification # 7677-42D5-993A PO# NA C3-7440 Project

### UNMAPPED PROPERTY

This report certifies that the complete holdings of the Sanborn Library, LLC collection have been searched based on client supplied target property information, and fire insurance maps covering the target property were not found.



Certification #: 7677-42D5-993A

The Sanborn Library includes more than 1.2 million fire insurance maps from Sanborn, Bromley, Perris & Browne, Hopkins, Barlow and others which track historical property usage in approximately 12,000 American cities and towns. Collections searched:

	Library of Congress	
--	---------------------	--

University Publications of America

EDR Private Collection

The Sanborn Library LLC Since 1866™

#### Limited Permission To Make Copies

Hillmann Environmental Co. (the client) is permitted to make up to FIVE photocopies of this Sanborn Map transmittal and each fire insurance map accompanying this report solely for the limited use of its customer. No one other than the client is authorized to make copies. Upon request made directly to an EDR Account Executive, the client may be permitted to make a limited number of additional photocopies. This permission is conditioned upon compliance by the client, its customer and their agents with EDR's copyright policy; a copy of which is available upon request.

#### **Disclaimer - Copyright and Trademark Notice**

This Report contains certain information obtained from a variety of public and other sources reasonably available to Environmental Data Resources, Inc. It cannot be concluded from this Report that coverage information for the target and surrounding properties does not exist from other sources. NO WARRANTY EXPRESSED OR IMPLIED, IS MADE WHATSOEVER IN CONNECTION WITH THIS REPORT. ENVIRONMENTAL DATA RESOURCES, INC. SPECIFICALLY DISCLAIMS THE MAKING OF ANY SUCH WARRANTIES, INCLUDING WITHOUT LIMITATION, MERCHANTABILITY OR FITNESS FOR A PARTICULAR USE OR PURPOSE. ALL RISK IS ASSUMED BY THE USER. IN NO EVENT SHALL ENVIRONMENTAL DATA RESOURCES, INC. BE LIABLE TO ANYONE, WHETHER ARISING OUT OF ERRORS OR OMISSIONS, NEGLIGENCE, ACCIDENT OR ANY OTHER CAUSE, FOR ANY LOSS OF DAMAGE, INCLUDING, WITHOUT LIMITATION, SPECIAL, INCIDENTAL, CONSEQUENTIAL, OR EXEMPLARY DAMAGES. ANY LIABILITY ON THE PART OF ENVIRONMENTAL DATA RESOURCES, INC. IS STRICTLY LIMITED TO A REFUND OF THE AMOUNT PAID FOR THIS REPORT. Purchaser accepts this Report "AS IS". Any analyses, estimates, ratings, environmental risk levels or risk codes provided in this Report are provided for illustrative purposes only, and are not intended to provide, nor should they be interpreted as providing any facts regarding, or prediction or forecast of, any environmental risk for any property. Only a Phase I Environmental Site Assessment performed by an environmental professional can provide information regarding the environmental risk for any property. Additionally, the information provided in this Report is not to be construed as legal advice.

Copyright 2019 by Environmental Data Resources, Inc. All rights reserved. Reproduction in any media or format, in whole or in part, of any report or map of Environmental Data Resources, Inc., or its affiliates, is prohibited without prior written permission.

EDR and its logos (including Sanborn and Sanborn Map) are trademarks of Environmental Data Resources, Inc. or its affiliates. All other trademarks used herein are the property of their respective owners.

Ramona Expressway Ramona Expressway Perris, CA 92571

Inquiry Number: 5601374.4 March 26, 2019

# EDR Historical Topo Map Report with QuadMatch™



6 Armstrong Road, 4th floor Shelton, CT 06484 Toll Free: 800.352.0050 www.edrnet.com

EDR Historical Topo Map Report		
Site Name:	Client Name:	

Ramona Expressway Ramona Expressway Perris, CA 92571 EDR Inquiry # 5601374.4 Hillmann Environmental Co. 1745 W Orangewood Avenue Orange, CA 92868-0000 Contact: Davis Tang



EDR Topographic Map Library has been searched by EDR and maps covering the target property location as provided by Hillmann Environmental Co. were identified for the years listed below. EDR's Historical Topo Map Report is designed to assist professionals in evaluating potential liability on a target property resulting from past activities. EDRs Historical Topo Map Report includes a search of a collection of public and private color historical topographic maps, dating back to the late 1800s.

Search Res	ults:	Coordinates:	
P.O.#	NA	Latitude:	33.821374 33° 49' 17" North
Project:	C3-7440	Longitude:	-117.163087 -117° 9' 47" West
-		UTM Zone:	Zone 11 North
		UTM X Meters:	484907.81
		UTM Y Meters:	3742362.52
		Elevation:	1440.45' above sea level
Maps Provid	ded:		
2012			
1979			
1973			
1967			
1953			
1943			
1942			
1901			

#### **Disclaimer - Copyright and Trademark Notice**

This Report contains certain information obtained from a variety of public and other sources reasonably available to Environmental Data Resources, Inc. It cannot be concluded from this Report that coverage information for the target and surrounding properties does not exist from other sources. NO WARRANTY EXPRESSED OR IMPLIED, IS MADE WHATSOEVER IN CONNECTION WITH THIS REPORT. ENVIRONMENTAL DATA RESOURCES, INC. SPECIFICALLY DISCLAIMS THE MAKING OF ANY SUCH WARRANTIES, INCLUDING WITHOUT LIMITATION, MERCHANTABILITY OR FITNESS FOR A PARTICULAR USE OR PURPOSE. ALL RISK IS ASSUMED BY THE USER. IN NO EVENT SHALL ENVIRONMENTAL DATA RESOURCES, INC. BE LIABLE TO ANYONE, WHETHER ARISING OUT OF ERRORS OR OMISSIONS, NEGLIGENCE, ACCIDENT OR ANY OTHER CAUSE, FOR ANY LOSS OF DAMAGE, INCLUDING, WITHOUT LIMITATION, SPECIAL, INCIDENTAL, CONSEQUENTIAL, OR EXEMPLARY DAMAGES. ANY LIABILITY ON THE PART OF ENVIRONMENTAL DATA RESOURCES, INC. IS STRICTLY LIMITED TO A REFUND OF THE AMOUNT PAID FOR THIS REPORT. Purchaser accepts this Report "AS IS". Any analyses, estimates, ratings, environmental risk levels or risk codes provided in this Report are provided for illustrative purposes only, and are not intended to provide, nor should they be interpreted as providing any facts regarding, or prediction or forecast of, any environmental risk for any property. Only a Phase I Environmental Site Assessment performed by an environmental professional can provide information regarding the environmental risk for any property. Additionally, the information provide in this Report is not to be construed as legal advice.

Copyright 2019 by Environmental Data Resources, Inc. All rights reserved. Reproduction in any media or format, in whole or in part, of any report or map of Environmental Data Resources, Inc., or its affiliates, is prohibited without prior written permission.

EDR and its logos (including Sanborn and Sanborn Map) are trademarks of Environmental Data Resources, Inc. or its affiliates. All other trademarks used herein are the property of their respective owners.

### **Topo Sheet Key**

This EDR Topo Map Report is based upon the following USGS topographic map sheets.

### **2012 Source Sheets**



Perris 2012 7.5-minute, 24000

### **1979 Source Sheets**



Perris 1979 7.5-minute, 24000 Aerial Photo Revised 1978

### **1973 Source Sheets**



Perris 1973 7.5-minute, 24000 Aerial Photo Revised 1973

### **1967 Source Sheets**



Perris 1967 7.5-minute, 24000 Aerial Photo Revised 1966

### **Topo Sheet Key**

This EDR Topo Map Report is based upon the following USGS topographic map sheets.

### **1953 Source Sheets**



Perris 1953 7.5-minute, 24000 Aerial Photo Revised 1951

#### **1943 Source Sheets**



PERRIS 1943 15-minute, 62500

#### **1942 Source Sheets**

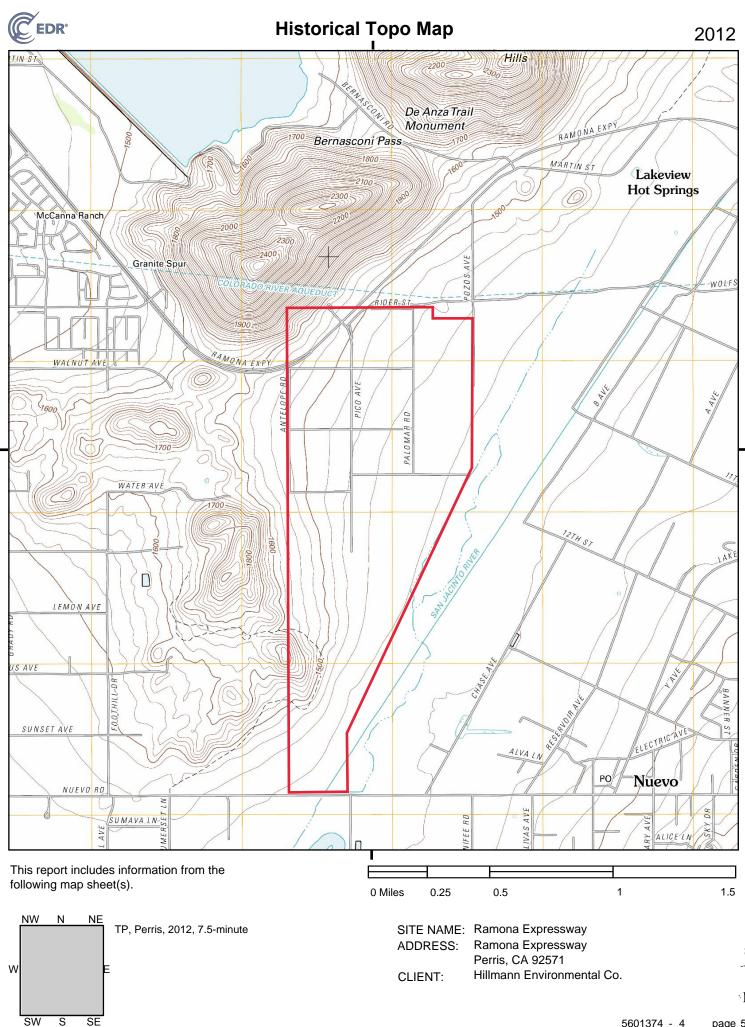


Perris 1942 15-minute, 62500 Aerial Photo Revised 1939

### **1901 Source Sheets**



Elsinore 1901 30-minute, 125000



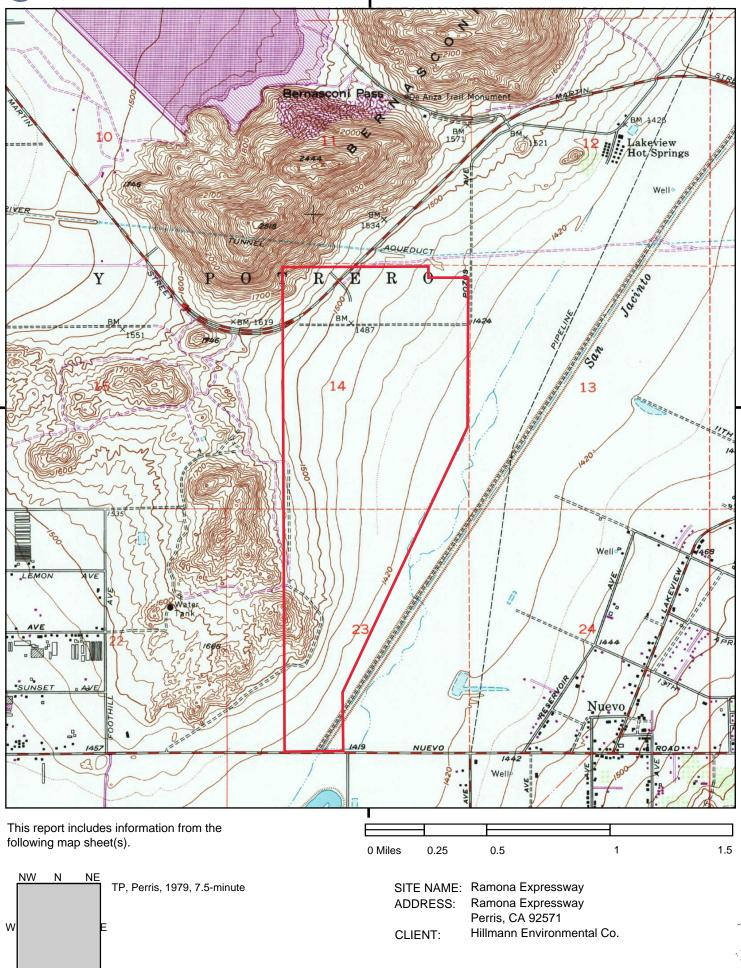
5601374 - 4 page 5

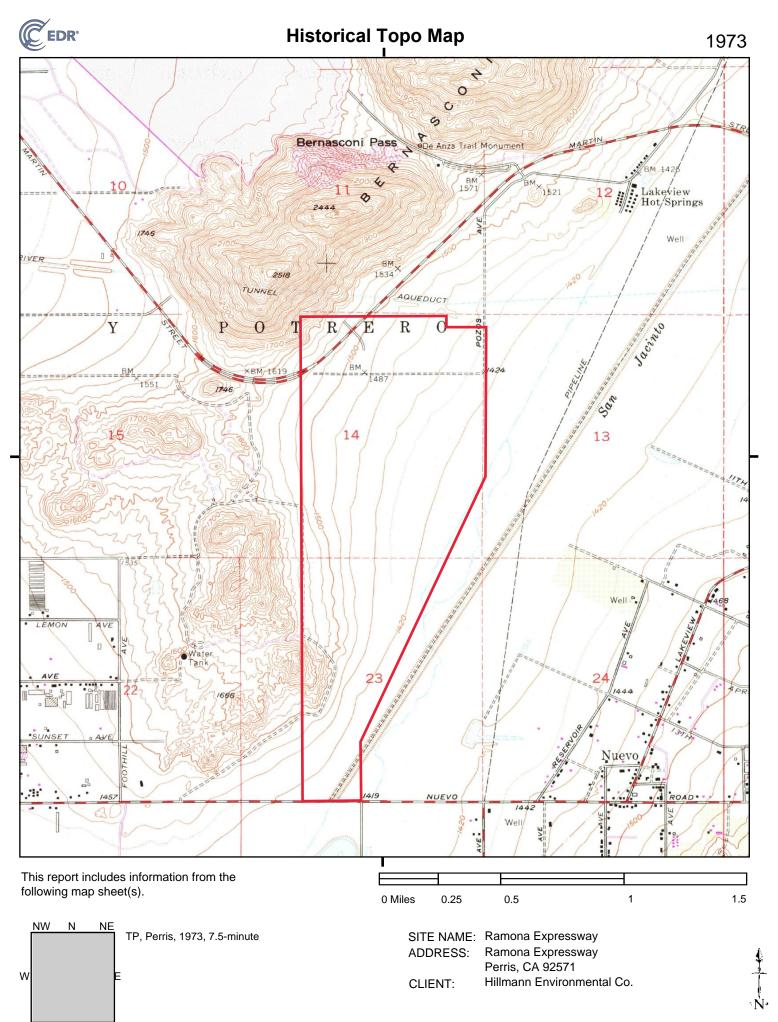


S

SE

**Historical Topo Map** 





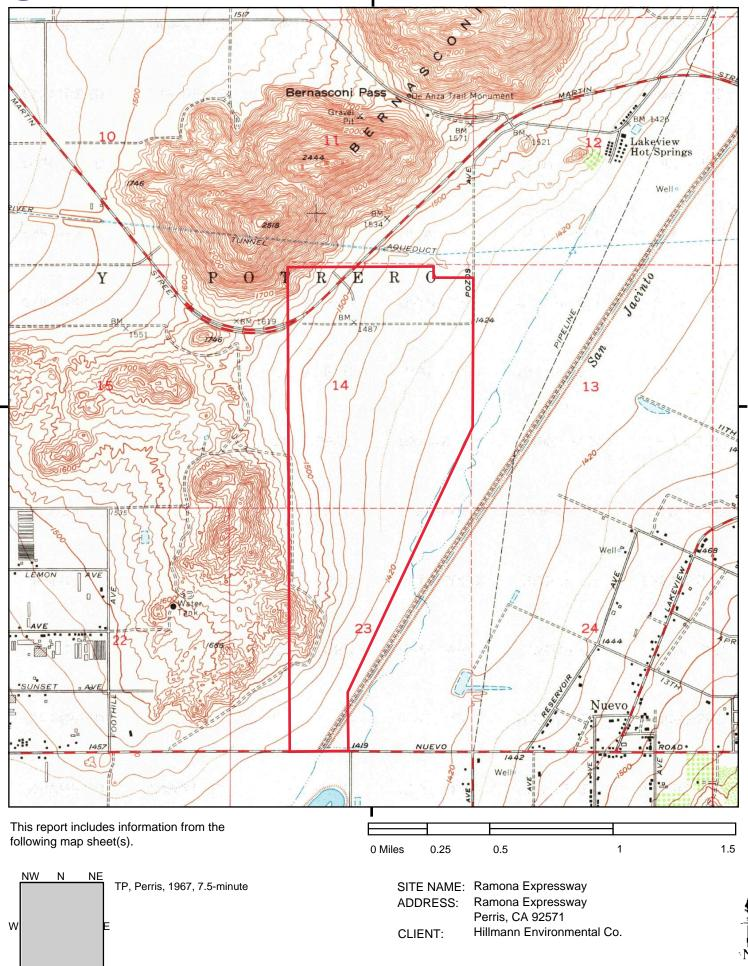
S

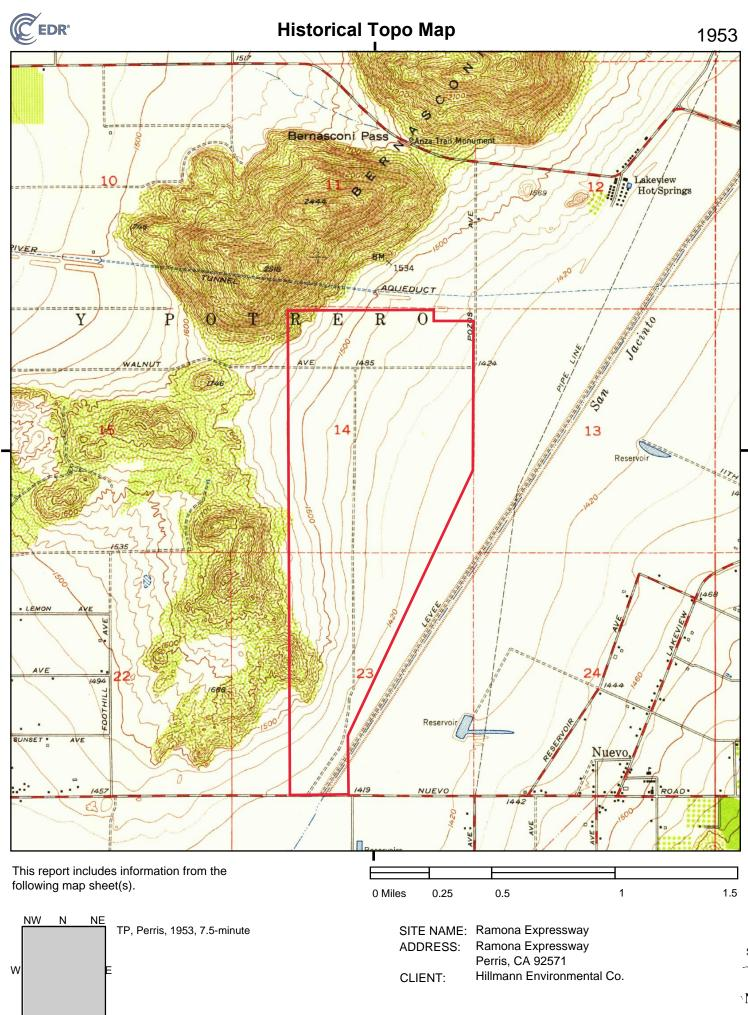
SE



S

SE





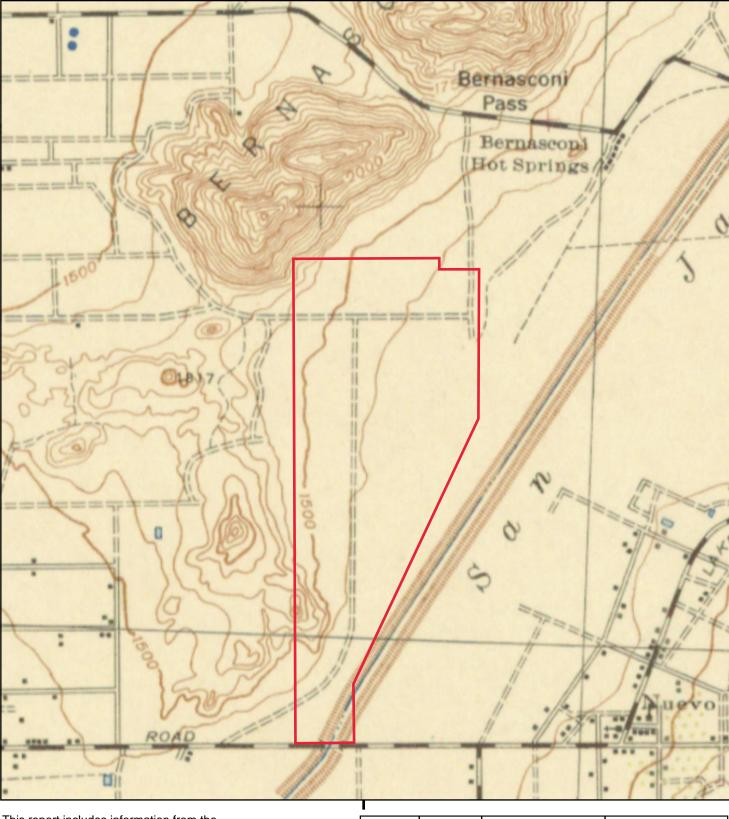
S

SE

5601374 - 4 page 9



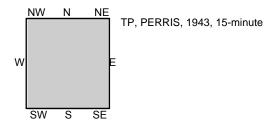
# Historical Topo Map



0 Miles

0.25

This report includes information from the following map sheet(s).



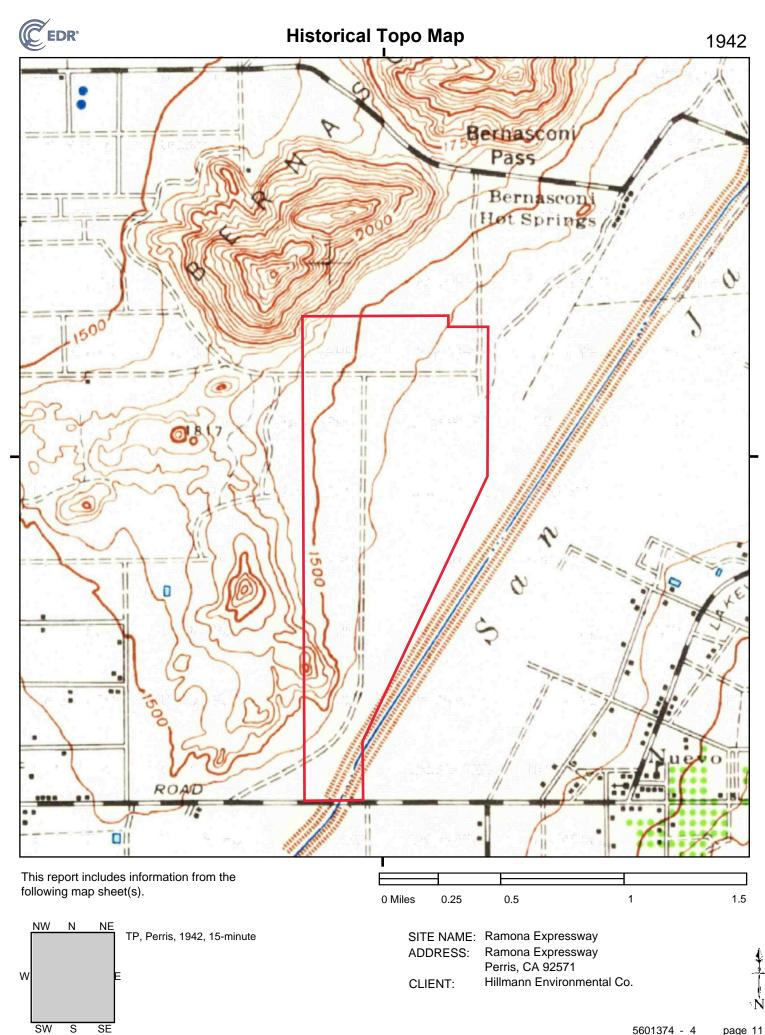
SITE NAME:	Ramona Expressway
ADDRESS:	Ramona Expressway
	Perris, CA 92571
CLIENT:	Hillmann Environmental Co.

0.5

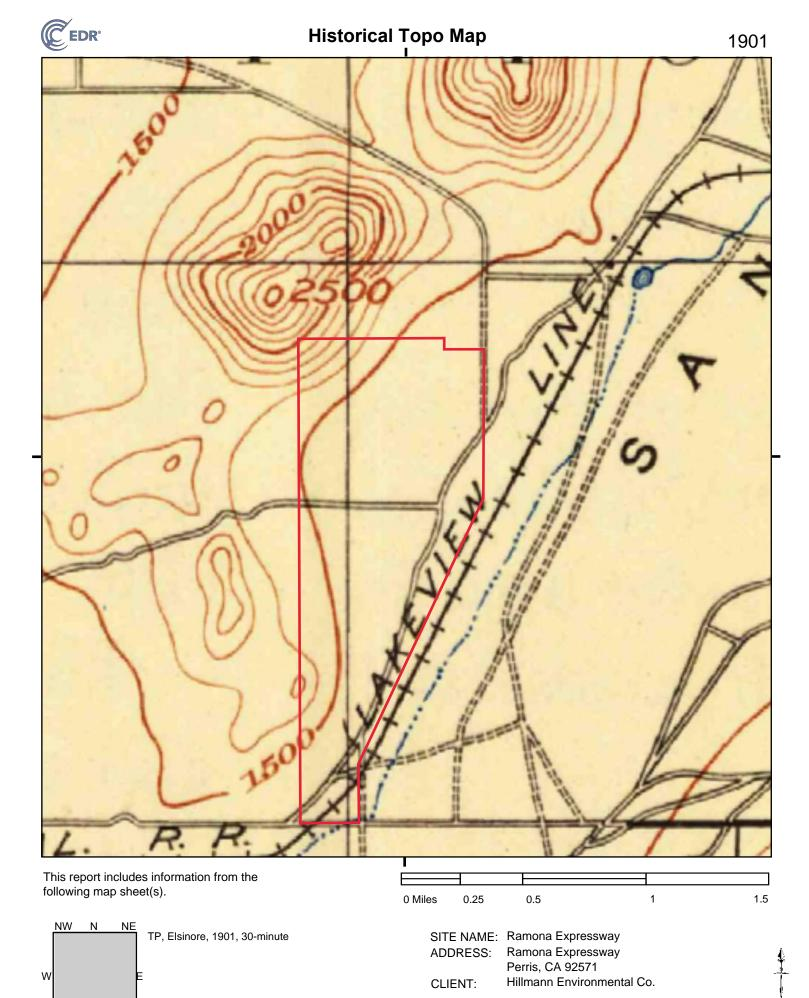
1943

1.5

1



5601374 - 4 page 11



S

SE

page 12

# APPENDIX E

# **REGULATORY RECORDS DOCUMENTATION**

# Ramona Expressway

Ramona Expressway Perris, CA 92571

Inquiry Number: 05601374.2r March 26, 2019

# The EDR Radius Map<sup>™</sup> Report with GeoCheck®



6 Armstrong Road, 4th floor Shelton, CT 06484 Toll Free: 800.352.0050 www.edrnet.com

FORM-LBC-DCA

# TABLE OF CONTENTS

# SECTION

# PAGE

Executive Summary	ES1
Overview Map	2
Detail Map	3
Map Findings Summary	4
Map Findings	8
Orphan Summary	33
Government Records Searched/Data Currency Tracking	GR-1

# **GEOCHECK ADDENDUM**

Physical Setting Source Addendum	A-1
Physical Setting Source Summary	A-2
Physical Setting SSURGO Soil Map	A-5
Physical Setting Source Map	A-8
Physical Setting Source Map Findings	A-10
Physical Setting Source Records Searched	PSGR-1

*Thank you for your business.* Please contact EDR at 1-800-352-0050 with any questions or comments.

#### **Disclaimer - Copyright and Trademark Notice**

This Report contains certain information obtained from a variety of public and other sources reasonably available to Environmental Data Resources, Inc. It cannot be concluded from this Report that coverage information for the target and surrounding properties does not exist from other sources. NO WARRANTY EXPRESSED OR IMPLIED, IS MADE WHATSOEVER IN CONNECTION WITH THIS REPORT. ENVIRONMENTAL DATA RESOURCES, INC. SPECIFICALLY DISCLAIMS THE MAKING OF ANY SUCH WARRANTIES, INCLUDING WITHOUT LIMITATION, MERCHANTABILITY OR FITNESS FOR A PARTICULAR USE OR PURPOSE. ALL RISK IS ASSUMED BY THE USER. IN NO EVENT SHALL ENVIRONMENTAL DATA RESOURCES, INC. BE LIABLE TO ANYONE, WHETHER ARISING OUT OF ERRORS OR OMISSIONS, NEGLIGENCE, ACCIDENT OR ANY OTHER CAUSE, FOR ANY LOSS OF DAMAGE, INCLUDING, WITHOUT LIMITATION, SPECIAL, INCIDENTAL, CONSEQUENTIAL, OR EXEMPLARY DAMAGES. ANY LIABILITY ON THE PART OF ENVIRONMENTAL DATA RESOURCES, INC. IS STRICTLY LIMITED TO A REFUND OF THE AMOUNT PAID FOR THIS REPORT. Purchaser accepts this Report "AS IS". Any analyses, estimates, ratings, environmental risk levels or risk codes provided in this Report are provided for illustrative purposes only, and are not intended to provide, nor should they be interpreted as providing any facts regarding, or prediction or forecast of, any environmental risk for any property. Only a Phase I Environmental St Assessment performed by an environmental professional can provide information regarding the environmental risk for any property. Additionally, the information provided in this Report is not to be construed as legal advice.

Copyright 2019 by Environmental Data Resources, Inc. All rights reserved. Reproduction in any media or format, in whole or in part, of any report or map of Environmental Data Resources, Inc., or its affiliates, is prohibited without prior written permission.

EDR and its logos (including Sanborn and Sanborn Map) are trademarks of Environmental Data Resources, Inc. or its affiliates. All other trademarks used herein are the property of their respective owners.

A search of available environmental records was conducted by Environmental Data Resources, Inc (EDR). The report was designed to assist parties seeking to meet the search requirements of EPA's Standards and Practices for All Appropriate Inquiries (40 CFR Part 312), the ASTM Standard Practice for Environmental Site Assessments (E 1527-13), the ASTM Standard Practice for Environmental Site Assessments for Forestland or Rural Property (E 2247-16), the ASTM Standard Practice for Limited Environmental Due Diligence: Transaction Screen Process (E 1528-14) or custom requirements developed for the evaluation of environmental risk associated with a parcel of real estate.

# TARGET PROPERTY INFORMATION

### ADDRESS

RAMONA EXPRESSWAY PERRIS, CA 92571

### COORDINATES

Latitude (North):	33.8213740 - 33° 49' 16.94''
Longitude (West):	117.1630870 - 117° 9' 47.11"
Universal Tranverse Mercator:	Zone 11
UTM X (Meters):	484907.5
UTM Y (Meters):	3742168.8
Elevation:	1441 ft. above sea level

### USGS TOPOGRAPHIC MAP ASSOCIATED WITH TARGET PROPERTY

Target Property Map: Version Date: 5641330 PERRIS, CA 2012

East Map: Version Date: 5640936 LAKEVIEW, CA 2012

### **AERIAL PHOTOGRAPHY IN THIS REPORT**

Portions of Photo from:	20140603, 20140530
Source:	USDA

# Target Property Address: RAMONA EXPRESSWAY PERRIS, CA 92571

Click on Map ID to see full detail.

MAP ID	SITE NAME	ADDRESS	DATABASE ACRONYMS	RELATIVE ELEVATION	DIST (ft. & mi.) DIRECTION
1		ROMANO EXP AND PICO	CHMIRS	Higher	1 ft.
2	RIVERPARK MITIGATION		CIWQS	Lower	1466, 0.278, SE
3	BRACKISH WATER WELL	29651 12TH STREET	NPDES, CIWQS	Lower	2184, 0.414, ESE
A4	AVALON ELEMENTARY SC	RAMONA EXPRESSWAY/RI	ENVIROSTOR, SCH	Higher	3395, 0.643, WNW
A5	PREISSMAN RANCH ELEM	2100 RIDER STREET	ENVIROSTOR, SCH	Higher	3538, 0.670, WNW
<b>B</b> 6	TAVA DEVELOPMENT	12TH ST	LUST	Lower	4205, 0.796, ESE
B7	TAVA DEVELOPMENT PRO	00 12TH & RESERVIOR	LUST	Higher	4438, 0.841, ESE
<b>B</b> 8	TAVA DEVELOPMENT	12TH ST	LUST, HIST CORTESE	Higher	4440, 0.841, ESE
9	MCCANNA RANCH SCHOOL	MAIN ST. / RIDER ST.	ENVIROSTOR, SCH	Higher	5308, 1.005, WNW
10	NEW FOOTHILL K-8 SCH	FOOTHILL AVE AND SUN	ENVIROSTOR, SCH	Higher	5509, 1.043, SW
11	PALOMA VALLEY SITE	31375 BRADLEY ROAD	ENVIROSTOR, SCH	Higher	6651, 1.260, WNW
12	PROPOSED HIGH SCHOOL	29600 LAKEVIEW AVENU	ENVIROSTOR, SCH	Higher	7574, 1.434, East

### TARGET PROPERTY SEARCH RESULTS

The target property was not listed in any of the databases searched by EDR.

### DATABASES WITH NO MAPPED SITES

No mapped sites were found in EDR's search of available ("reasonably ascertainable ") government records either on the target property or within the search radius around the target property for the following databases:

### STANDARD ENVIRONMENTAL RECORDS

#### Federal NPL site list

NPL	_ National Priority List
Proposed NPL	Proposed National Priority List Sites
NPL LIENS	- Federal Superfund Liens

### Federal Delisted NPL site list

Delisted NPL\_\_\_\_\_ National Priority List Deletions

#### Federal CERCLIS list

FEDERAL FACILITY\_\_\_\_\_\_ Federal Facility Site Information listing SEMS\_\_\_\_\_\_ Superfund Enterprise Management System

### Federal CERCLIS NFRAP site list

SEMS-ARCHIVE...... Superfund Enterprise Management System Archive

# Federal RCRA CORRACTS facilities list

CORRACTS..... Corrective Action Report

### Federal RCRA non-CORRACTS TSD facilities list

RCRA-TSDF..... RCRA - Treatment, Storage and Disposal

#### Federal RCRA generators list

RCRA-LQG	RCRA - Large Quantity Generators
RCRA-SQG	RCRA - Small Quantity Generators
RCRA-CESQG	RCRA - Conditionally Exempt Small Quantity Generator

### Federal institutional controls / engineering controls registries

LUCIS	Land Use Control Information System
US ENG CONTROLS	Engineering Controls Sites List

US INST CONTROL..... Sites with Institutional Controls

### Federal ERNS list

ERNS\_\_\_\_\_ Emergency Response Notification System

### State- and tribal - equivalent NPL

RESPONSE...... State Response Sites

# State and tribal landfill and/or solid waste disposal site lists

SWF/LF\_\_\_\_\_ Solid Waste Information System

### State and tribal leaking storage tank lists

INDIAN LUST...... Leaking Underground Storage Tanks on Indian Land CPS-SLIC...... Statewide SLIC Cases

# State and tribal registered storage tank lists

FEMA UST	Underground Storage Tank Listing
UST	
AST	Aboveground Petroleum Storage Tank Facilities
	. Underground Storage Tanks on Indian Land

#### State and tribal voluntary cleanup sites

VCP	Voluntary Cleanup Program Properties	
	Voluntary Cleanup Priority Listing	

### State and tribal Brownfields sites

BROWNFIELDS..... Considered Brownfieds Sites Listing

#### ADDITIONAL ENVIRONMENTAL RECORDS

### Local Brownfield lists

US BROWNFIELDS..... A Listing of Brownfields Sites

### Local Lists of Landfill / Solid Waste Disposal Sites

WMUDS/SWAT	Waste Management Unit Database
SWRCY	Recycler Database
HAULERS	Registered Waste Tire Haulers Listing
INDIAN ODI	Report on the Status of Open Dumps on Indian Lands
ODI	Open Dump Inventory
	. Torres Martinez Reservation Illegal Dump Site Locations
IHS OPEN DUMPS	Open Dumps on Indian Land

# Local Lists of Hazardous waste / Contaminated Sites

US HIST CDL...... Delisted National Clandestine Laboratory Register

HIST Cal-Sites CDL	
CERS HAZ WASTE	
Toxic Pits	. Toxic Pits Cleanup Act Sites
US CDL	National Clandestine Laboratory Register

# Local Lists of Registered Storage Tanks

SWEEPS UST	. SWEEPS UST Listing
HIST UST	- Hazardous Substance Storage Container Database
CA FID UST	_ Facility Inventory Database
CERS TANKS	California Environmental Reporting System (CERS) Tanks

# Local Land Records

LIENS	Environmental Liens Listing
LIENS 2	CERCLA Lien Information
DEED	Deed Restriction Listing

# Records of Emergency Release Reports

HMIRS	Hazardous Materials Information Reporting System
LDS	Land Disposal Sites Listing
MCS	Military Cleanup Sites Listing
SPILLS 90	SPILLS 90 data from FirstSearch

# Other Ascertainable Records

FUDS DOD	RCRA - Non Generators / No Longer Regulated - Formerly Used Defense Sites - Department of Defense Sites - State Coalition for Remediation of Drycleaners Listing
	Financial Assurance Information
EPA WATCH LIST	
	2020 Corrective Action Program List
	Toxic Substances Control Act
TRIS	Toxic Chemical Release Inventory System
	Section 7 Tracking Systems
ROD	
RMP	Risk Management Plans
	RCRA Administrative Action Tracking System
	Potentially Responsible Parties
PADS	PCB Activity Database System
	Integrated Compliance Information System
	FIFRA/ TSCA Tracking System - FIFRA (Federal Insecticide, Fungicide, & Rodenticide
	Act)/TSCA (Toxic Substances Control Act) Material Licensing Tracking System
MLTS	_ Material Licensing Tracking System
	Steam-Electric Plant Operation Data
	Coal Combustion Residues Surface Impoundments List
	. PCB Transformer Registration Database
	Radiation Information Database
	- FIFRA/TSCA Tracking System Administrative Case Listing
DOT OPS	
	Superfund (CERCLA) Consent Decrees
INDIAN RESERV	Indian Reservations

UMTRA. LEAD SMELTERS. US AIRS. US MINES. ABANDONED MINES. FINDS. UXO. DOCKET HWC. ECHO. FUELS PROGRAM. CA BOND EXP. PLAN. Cortese. CUPA Listings. DRYCLEANERS. EMI. ENF. Financial Assurance. HAZNET. HWP. HWT. MINES. MWMP. PEST LIC. PROC. Notify 65. UIC. UIC GEO. WASTEWATER PITS. WDS. MILITARY PRIV SITES. PROJECT. WDR. CERS. WIP. NON-CASE INFO. OTHER OIL GAS. PROD WATER PONDS. SAMPLING POINT.	<ul> <li>Lead Smelter Sites</li> <li>Aerometric Information Retrieval System Facility Subsystem</li> <li>Mines Master Index File</li> <li>Abandoned Mines</li> <li>Facility Index System/Facility Registry System</li> <li>Unexploded Ordnance Sites</li> <li>Hazardous Waste Compliance Docket Listing</li> <li>Enforcement &amp; Compliance History Information</li> <li>EPA Fuels Program Registered Listing</li> <li>Bond Expenditure Plan</li> <li>"Cortese" Hazardous Waste &amp; Substances Sites List</li> <li>CUPA Resources List</li> <li>Cleaner Facilities</li> <li>Emissions Inventory Data</li> <li>Enforcement Action Listing</li> <li>Financial Assurance Information Listing</li> <li>Facility and Manifest Data</li> <li>EnviroStor Permitted Facilities Listing</li> <li>Medical Waste Management Program Listing</li> <li>Pesticide Regulation Licenses Listing</li> <li>Certified Processors Database</li> <li>Proposition 65 Records</li> <li>UIC Listing</li> <li>UIC GEO (GEOTRACKER)</li> <li>Oil Wastewater Pits Listing</li> <li>Waste Discharge System</li> <li>MILITARY PRIV SITES (GEOTRACKER)</li> <li>PROJECT (GEOTRACKER)</li> <li>Waste Discharge Requirements Listing</li> <li>CERS</li> <li>Well Investigation Program Case List</li> <li>NON-CASE INFO (GEOTRACKER)</li> <li>OTHER OIL &amp; GAS (GEOTRACKER)</li> <li>PROJECT REQUIRE REQUIRE CASE LISTING</li> <li>WASTE DISCHARGE REQUIRE CASE LISTING</li> <li>Waste Discharge Requirements Listing</li> <li>CERS</li> <li>Well Investigation Program Case List</li> <li>NON-CASE INFO (GEOTRACKER)</li> <li>PROD WATER PONDS (GEOTRACKER)</li> <li>PROD WATER PONDS (GEOTRACKER)</li> <li>SAMPLING POINT (GEOTRACKER)</li> </ul>
	. Well Stimulation Project (GEOTRACKER)

# EDR HIGH RISK HISTORICAL RECORDS

# EDR Exclusive Records

EDR MGP	EDR Proprietary Manufactured Gas Plants
	EDR Exclusive Historical Auto Stations
EDR Hist Cleaner	EDR Exclusive Historical Cleaners

### EDR RECOVERED GOVERNMENT ARCHIVES

# **Exclusive Recovered Govt. Archives**

RGA LF..... Recovered Government Archive Solid Waste Facilities List

RGA LUST...... Recovered Government Archive Leaking Underground Storage Tank

### SURROUNDING SITES: SEARCH RESULTS

Surrounding sites were identified in the following databases.

Elevations have been determined from the USGS Digital Elevation Model and should be evaluated on a relative (not an absolute) basis. Relative elevation information between sites of close proximity should be field verified. Sites with an elevation equal to or higher than the target property have been differentiated below from sites with an elevation lower than the target property.

Page numbers and map identification numbers refer to the EDR Radius Map report where detailed data on individual sites can be reviewed.

Sites listed in **bold italics** are in multiple databases.

Unmappable (orphan) sites are not considered in the foregoing analysis.

### STANDARD ENVIRONMENTAL RECORDS

### State- and tribal - equivalent CERCLIS

ENVIROSTOR: The Department of Toxic Substances Control's (DTSC's) Site Mitigation and Brownfields Reuse Program's (SMBRP's) EnviroStor database identifes sites that have known contamination or sites for which there may be reasons to investigate further. The database includes the following site types: Federal Superfund sites (National Priorities List (NPL)); State Response, including Military Facilities and State Superfund; Voluntary Cleanup; and School sites. EnviroStor provides similar information to the information that was available in CalSites, and provides additional site information, including, but not limited to, identification of formerly-contaminated properties that have been released for reuse, properties where environmental deed restrictions have been recorded to prevent inappropriate land uses, and risk characterization information that is used to assess potential impacts to public health and the environment at contaminated sites.

A review of the ENVIROSTOR list, as provided by EDR, and dated 01/28/2019 has revealed that there are 6 ENVIROSTOR sites within approximately 1.5 miles of the target property.

Equal/Higher Elevation	Address	Direction / Distance	Map ID	Page
AVALON ELEMENTARY SC Facility Id: 33010095 Status: No Further Action	RAMONA EXPRESSWAY/RI	WNW 1/2 - 1 (0.643 mi.)	A4	14
<b>PREISSMAN RANCH ELEM</b> Facility Id: 33010031 Status: No Further Action	2100 RIDER STREET	WNW 1/2 - 1 (0.670 mi.)	A5	16
MCCANNA RANCH SCHOOL Facility Id: 60000048 Status: Inactive - Withdrawn	MAIN ST. / RIDER ST.	WNW 1 - 2 (1.005 mi.)	9	23
<b>NEW FOOTHILL K-8 SCH</b> Facility Id: 60000174 Status: No Further Action	FOOTHILL AVE AND SUN	SW 1 - 2 (1.043 mi.)	10	25
PALOMA VALLEY SITE Facility Id: 33880004 Status: No Action Required	31375 BRADLEY ROAD	WNW 1 - 2 (1.260 mi.)	11	27
PROPOSED HIGH SCHOOL	29600 LAKEVIEW AVENU	E 1 - 2 (1.434 mi.)	12	30

Facility Id: 60001396 Status: No Further Action

# State and tribal leaking storage tank lists

LUST: Leaking Underground Storage Tank (LUST) Sites included in GeoTracker. GeoTracker is the Water Boards data management system for sites that impact, or have the potential to impact, water quality in California, with emphasis on groundwater.

A review of the LUST list, as provided by EDR, has revealed that there are 3 LUST sites within approximately 1 mile of the target property.

Equal/Higher Elevation	Address	Direction / Distance	Map ID	Page
TAVA DEVELOPMENT PRO Database: RIVERSIDE CO. LUST Facility Id: 93063 Facility Status: 9	00 12TH & RESERVIOR , Date of Government Version: 01/29/	ESE 1/2 - 1 (0.841 mi.) 2019	B7	21
TAVA DEVELOPMENT Database: LUST REG 8, Date of G Facility Status: Case Closed Global ID: T0606500310	<b>12TH ST</b> Government Version: 02/14/2005	ESE 1/2 - 1 (0.841 mi.)	B8	22
Lower Elevation	Address	Direction / Distance	Map ID	Page
TAVA DEVELOPMENT Database: LUST, Date of Governn Status: Completed - Case Closed Global Id: T0606500310	12TH ST nent Version: 12/10/2018	ESE 1/2 - 1 (0.796 mi.)	B6	20

# ADDITIONAL ENVIRONMENTAL RECORDS

#### Local Lists of Hazardous waste / Contaminated Sites

SCH: This category contains proposed and existing school sites that are being evaluated by DTSC for possible hazardous materials contamination. In some cases, these properties may be listed in the CalSites category. depending on the level of threat to public health and safety or the. environment they pose.

A review of the SCH list, as provided by EDR, and dated 01/28/2019 has revealed that there are 2 SCH sites within approximately 0.75 miles of the target property.

Equal/Higher Elevation	Address	Direction / Distance	Map ID	Page
AVALON ELEMENTARY SC Facility Id: 33010095 Status: No Further Action	RAMONA EXPRESSWAY/RI	WNW 1/2 - 1 (0.643 mi.)	A4	14
<b>PREISSMAN RANCH ELEM</b> Facility Id: 33010031 Status: No Further Action	2100 RIDER STREET	WNW 1/2 - 1 (0.670 mi.)	A5	16

### **Records of Emergency Release Reports**

CHMIRS: The California Hazardous Material Incident Report System contains information on reported hazardous material incidents, i.e., accidental releases or spills. The source is the California Office of Emergency Services.

A review of the CHMIRS list, as provided by EDR, and dated 10/24/2018 has revealed that there is 1 CHMIRS site within approximately 0.5 miles of the target property.

Equal/Higher Elevation	Address	Direction / Distance	Map ID	Page
Not reported OES Incident Number: 116261 Date Completed: 03-APR-91	ROMANO EXP AND PICO	0 - 1/8 (0.000 mi.)	1	8

### Other Ascertainable Records

HIST CORTESE: The sites for the list are designated by the State Water Resource Control Board [LUST], the Integrated Waste Board [SWF/LS], and the Department of Toxic Substances Control [CALSITES]. This listing is no longer updated by the state agency.

A review of the HIST CORTESE list, as provided by EDR, and dated 04/01/2001 has revealed that there is 1 HIST CORTESE site within approximately 1 mile of the target property.

Equal/Higher Elevation	Address	Direction / Distance	Map ID	Page
TAVA DEVELOPMENT	12TH ST	ESE 1/2 - 1 (0.841 mi.)	B8	22
Reg Id: 083302215T				

NPDES: A listing of NPDES permits, including stormwater.

A review of the NPDES list, as provided by EDR, and dated 02/11/2019 has revealed that there is 1 NPDES site within approximately 0.5 miles of the target property.

Lower Elevation	Address	Direction / Distance	Map ID	Page
BRACKISH WATER WELL	29651 12TH STREET	ESE 1/4 - 1/2 (0.414 mi.)	3	9
Facility Status: Active				

CIWQS: The California Integrated Water Quality System (CIWQS) is a computer system used by the State and Regional Water Quality Control Boards to track information about places of environmental interest, manage permits and other orders, track inspections, and manage violations and enforcement activities.

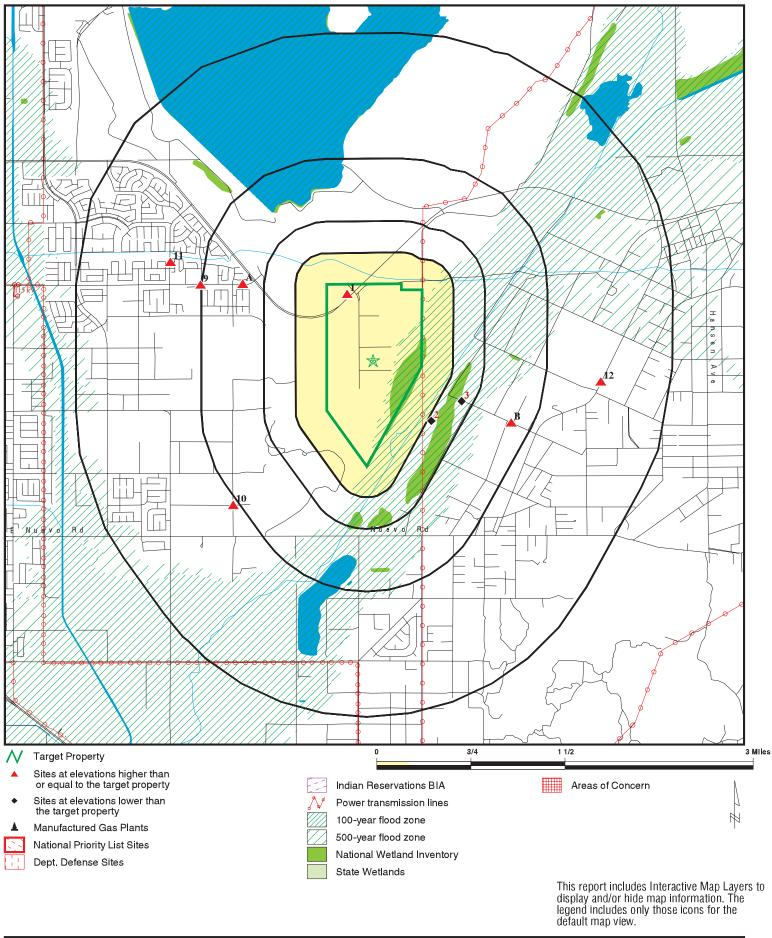
A review of the CIWQS list, as provided by EDR, and dated 12/03/2018 has revealed that there are 2 CIWQS sites within approximately 0.5 miles of the target property.

Lower Elevation	Address	Direction / Distance	Map ID	Page
RIVERPARK MITIGATION	29651 12TH STREET	SE 1/4 - 1/2 (0.278 mi.)	2	9
BRACKISH WATER WELL		<b>ESE 1/4 - 1/2 (0.414 mi.)</b>	<b>3</b>	<b>9</b>

Due to poor or inadequate address information, the following sites were not mapped. Count: 9 records.

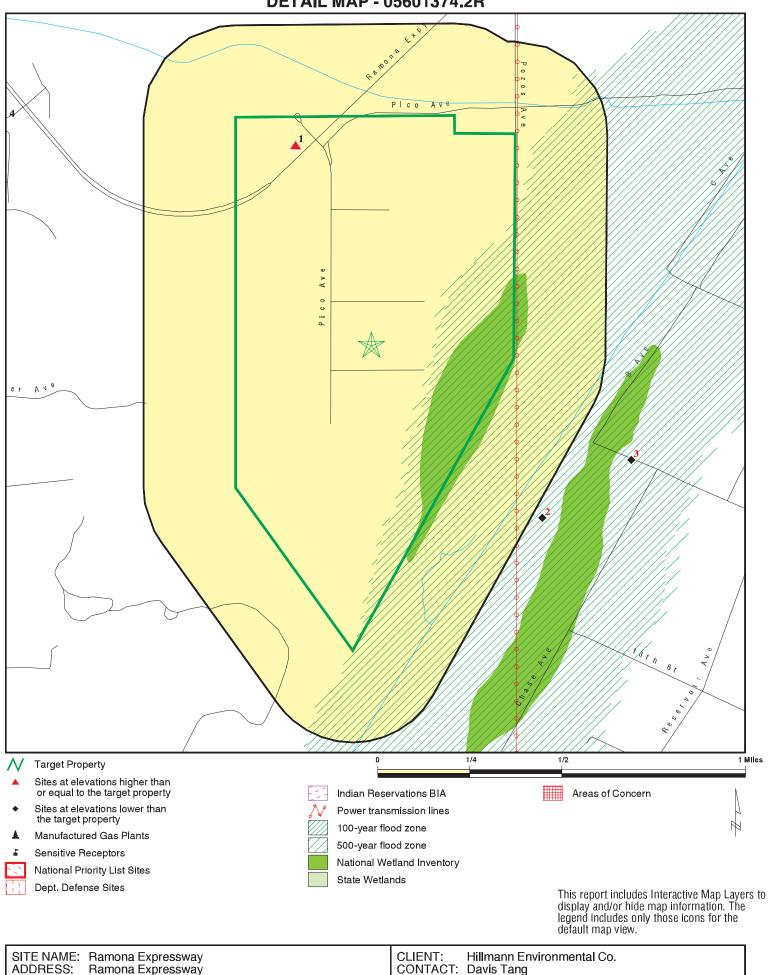
Site Name	Database(s)
PERRIS RAMONA CENTER	CIWQS
RAMONA PROMENADE CARL'S JR. RAMONA EXPRESSWAY	CIWQS NPDES
	CDL
PERRIS VALLEY CLEANERS, PATEL ETAL	CDL DRYCLEANERS
EXPRESSWAY AUTOMOTIVE	HAZNET
EXPRESSWAY DAIRY VERIZON CALIFORNIA: RAMONA RSM	FINDS FINDS

# **OVERVIEW MAP - 05601374.2R**



ADDRESS: Ramona Expressway Perris CA 92571	CLIENT: Hillmann Environmental Co. CONTACT: Davis Tang INQUIRY #: 05601374.2r DATE: March 26, 2019 5:34 pm
---	---

DETAIL MAP - 05601374.2R



DDRESS:	Ramona Expressway Perris CA 92571	CONTACT: INQUIRY #:	05601374.2r
AT/LONG:	33.821374 / 117.163087	DATE:	March 26, 2019 5:38 pm

L

Database	Search Distance (Miles)	Target Property	< 1/8	1/8 - 1/4	1/4 - 1/2	1/2 - 1	> 1	Total Plotted
STANDARD ENVIRONMEN	TAL RECORDS							
Federal NPL site list								
NPL Proposed NPL NPL LIENS	1.500 1.500 1.500		0 0 0	0 0 0	0 0 0	0 0 0	0 0 0	0 0 0
Federal Delisted NPL si	te list							
Delisted NPL	1.500		0	0	0	0	0	0
Federal CERCLIS list								
FEDERAL FACILITY SEMS	1.000 1.000		0 0	0 0	0 0	0 0	NR NR	0 0
Federal CERCLIS NFRA	P site list							
SEMS-ARCHIVE	1.000		0	0	0	0	NR	0
Federal RCRA CORRAC	TS facilities li	st						
CORRACTS	1.500		0	0	0	0	0	0
Federal RCRA non-COR	RACTS TSD fa	acilities list						
RCRA-TSDF	1.000		0	0	0	0	NR	0
Federal RCRA generato	rs list							
RCRA-LQG RCRA-SQG RCRA-CESQG	0.750 0.750 0.750		0 0 0	0 0 0	0 0 0	0 0 0	NR NR NR	0 0 0
Federal institutional con engineering controls re								
LUCIS	1.000		0	0	0	0	NR	0
US ENG CONTROLS US INST CONTROL	1.000 1.000		0 0	0 0	0 0	0 0	NR NR	0 0
Federal ERNS list								
ERNS	0.500		0	0	0	NR	NR	0
State- and tribal - equiva	alent NPL							
RESPONSE	1.500		0	0	0	0	0	0
State- and tribal - equiva	alent CERCLIS	5						
ENVIROSTOR	1.500		0	0	0	2	4	6
State and tribal landfill a solid waste disposal sit								
SWF/LF	1.000		0	0	0	0	NR	0
State and tribal leaking	storage tank l	ists						
LUST	1.000		0	0	0	3	NR	3

Database	Search Distance (Miles)	Target Property	< 1/8	1/8 - 1/4	1/4 - 1/2	1/2 - 1	> 1	Total Plotted
INDIAN LUST CPS-SLIC	1.000 1.000		0 0	0 0	0 0	0 0	NR NR	0 0
State and tribal register	ed storage tai	nk lists						
FEMA UST UST AST INDIAN UST	0.750 0.750 0.750 0.750		0 0 0 0	0 0 0 0	0 0 0 0	0 0 0 0	NR NR NR NR	0 0 0 0
State and tribal voluntal	ry cleanup site	es						
VCP INDIAN VCP	1.000 1.000		0 0	0 0	0 0	0 0	NR NR	0 0
State and tribal Brownfi	elds sites							
BROWNFIELDS	1.000		0	0	0	0	NR	0
ADDITIONAL ENVIRONME		S						
		-						
Local Brownfield lists								
US BROWNFIELDS	1.000		0	0	0	0	NR	0
Local Lists of Landfill / Waste Disposal Sites	Solid							
WMUDS/SWAT SWRCY HAULERS INDIAN ODI ODI DEBRIS REGION 9 IHS OPEN DUMPS	1.000 1.000 0.500 1.000 1.000 1.000 1.000		0 0 0 0 0 0	0 0 0 0 0 0	0 0 0 0 0 0	0 0 NR 0 0 0 0	NR NR NR NR NR NR	0 0 0 0 0 0 0
Local Lists of Hazardou Contaminated Sites	s waste /							
US HIST CDL HIST Cal-Sites SCH CDL CERS HAZ WASTE Toxic Pits US CDL	0.500 1.500 0.750 0.500 0.750 1.500 0.500		0 0 0 0 0 0	0 0 0 0 0 0	0 0 0 0 0 0	NR 0 2 NR 0 0 NR	NR 0 NR NR 0 NR	0 0 2 0 0 0 0
Local Lists of Registere	Local Lists of Registered Storage Tanks							
SWEEPS UST HIST UST CA FID UST CERS TANKS	0.750 0.750 0.750 0.750		0 0 0 0	0 0 0 0	0 0 0 0	0 0 0 0	NR NR NR NR	0 0 0 0
Local Land Records								
LIENS LIENS 2	0.500 0.500		0 0	0 0	0 0	NR NR	NR NR	0 0

Database	Search Distance (Miles)	Target Property	< 1/8	1/8 - 1/4	1/4 - 1/2	1/2 - 1	> 1	Total Plotted
DEED	1.000		0	0	0	0	NR	0
Records of Emergency F	Release Repo	orts						
HMIRS CHMIRS LDS MCS SPILLS 90	0.500 0.500 0.500 0.500 0.500		0 1 0 0	0 0 0 0	0 0 0 0	NR NR NR NR NR	NR NR NR NR NR	0 1 0 0 0
Other Ascertainable Rec	ords							
RCRA NonGen / NLR FUDS DOD SCRD DRYCLEANERS US FIN ASSUR EPA WATCH LIST 2020 COR ACTION TSCA TRIS SSTS ROD RMP RAATS PRP PADS ICIS FTTS MLTS COAL ASH DOE COAL ASH DOE COAL ASH DOE COAL ASH EPA PCB TRANSFORMER RADINFO HIST FTTS DOT OPS CONSENT INDIAN RESERV FUSRAP UMTRA LEAD SMELTERS US AIRS US MINES ABANDONED MINES FINDS UXO DOCKET HWC	0.750 1.500 1.500 1.000 0.500 0.500 0.500 0.500 0.500 0.500 0.500 0.500 0.500 0.500 0.500 0.500 0.500 0.500 0.500 0.500 0.500 0.500 1.000 0.500 0.500 1.500 0					0 0 0 0 R R 0 R R R R R R R R R R R R R	NR 0 0 R R R R R R 0 R R R R R R R R R R	
ECHO FUELS PROGRAM CA BOND EXP. PLAN Cortese CUPA Listings DRYCLEANERS	0.500 0.750 1.500 1.000 0.750 0.750		0 0 0 0 0	0 0 0 0 0	0 0 0 0 0	NR 0 0 0 0	NR NR NR NR NR	0 0 0 0 0

Database	Search Distance (Miles)	Target Property	< 1/8	1/8 - 1/4	1/4 - 1/2	1/2 - 1	> 1	Total Plotted
EMI	0.500		0	0	0	NR	NR	0
ENF	0.500		0	0	0	NR	NR	0
Financial Assurance	0.500		0	0	0	NR	NR	0
HAZNET	0.500		0	0	0	NR	NR	0
HIST CORTESE	1.000		0	0	0	1	NR	1
HWP	1.500		0	0	0	0	0	0
HWT	0.750		0	0	0	0	NR	0
MINES	0.750		0	0	0	0	NR	0
MWMP	0.750		0	0	0	0	NR	0
NPDES	0.500		0	0	1	NR	NR	1
PEST LIC	0.500		0	0	0	NR	NR	0
PROC	1.000		0	0	0	0	NR	0
Notify 65	1.500		0	0	0	0	0	0
UIC	0.500		0	0	0	NR	NR	0
	0.500		0	0	0	NR	NR	0
WASTEWATER PITS	1.000		0	0	0	0	NR	0
WDS	0.500		0	0	0	NR	NR	0
MILITARY PRIV SITES	0.500		0	0	0	NR	NR	0
PROJECT WDR	0.500		0 0	0 0	0	NR NR	NR NR	0
CIWQS	0.500 0.500		0	0	0	NR	NR	0
CERS	0.500		0	0	2 0	NR	NR	2 0
WIP	0.300		0	0	0	0	NR	0
NON-CASE INFO	0.500		0	0	0	NR	NR	0
OTHER OIL GAS	0.500		0	0	0	NR	NR	0
PROD WATER PONDS	0.500		0	0	0	NR	NR	0
SAMPLING POINT	0.500		0	0	0	NR	NR	0
WELL STIM PROJ	0.500		0	0	0	NR	NR	0
			Ũ	Ū	Ū			Ŭ
EDR HIGH RISK HISTORICA	L RECORDS							
EDR Exclusive Records								
EDR MGP	1.500		0	0	0	0	0	0
EDR Hist Auto	0.625		0	0	0	0	NR	0
EDR Hist Cleaner	0.625		0	0	0	0	NR	0
EDR RECOVERED GOVERN		/ES						
LUN NEGOVERED GOVERN								
Exclusive Recovered Go	vt. Archives							
RGA LF	0.500		0	0	0	NR	NR	0
RGA LUST	0.500		0	0	0	NR	NR	0
- Totals		0	1	0	3	8	4	16

# NOTES:

TP = Target Property

NR = Not Requested at this Search Distance

Sites may be listed in more than one database

Database(s) EPA ID N

EDR ID Number EPA ID Number

1			CHMIRS	S100277437
	ROMANO EXP AND PICO			N/A
< 1/8	NUEVO, CA 92367			
1 ft.				
	CHMIRS:			
Relative:	OES Incident Number:	116261		
Higher	OES notification:	Not reported		
Actual:	OES Date:	Not reported		
1542 ft.	OES Time: Date Completed:	Not reported 03-APR-91		
	Property Use:	962		
	Agency Id Number:	33090		
	Agency Incident Number:	13858		
	Time Notified:	725		
	Time Completed:	830		
	Surrounding Area:	931		
	Estimated Temperature:	70		
	Property Management:	K		
	More Than Two Substances Involved?:	N		
	Resp Agncy Personel # Of Decontaminated:	0		
	Responding Agency Personel # Of Injuries:	0		
	Responding Agency Personel # Of Fatalities:	0		
	Others Number Of Decontaminated: Others Number Of Injuries:	0		
	Others Number Of Fatalities:	0		
	Vehicle Make/year:	GMC 1990		
	Vehicle License Number:	3222887		
	Vehicle State:	CA		
	Vehicle Id Number:	Not reported		
	CA DOT PUC/ICC Number:	Not reported		
	Company Name:	CROWN FENCE		
	Reporting Officer Name/ID:	RON REYNOLDS F.C.		
	Report Date:	04-APR-91		
	Facility Telephone:	714 657-3183		
	Waterway Involved:	Not reported		
	Waterway: Spill Site:	Not reported		
	Cleanup By:	Not reported Not reported		
	Containment:	Not reported		
	What Happened:	Not reported		
	Туре:	Not reported		
	Measure:	Not reported		
	Other:	Not reported		
	Date/Time:	Not reported		
	Year:	88-92		
	Agency:	Not reported		
	Incident Date:	03-APR-91		
	Admin Agency:	Not reported		
	Amount: Contained:	Not reported Not reported		
	Site Type:	Not reported		
	E Date:	22-JUN-92		
	Substance:	Not reported		
	Unknown:	Not reported		
	Substance #2:	Not reported		
	Substance #3:	Not reported		
	Evacuations:	Not reported		
	Number of Injuries:	Not reported		

		I		
Map ID Direction		MAP FINDINGS		
Distance	0.			EDR ID Number
Elevation	Site		Database(s)	EPA ID Number
	(Continued)			S100277437
	Number of Fatalities:	Not reported		
	#1 Pipeline:	Not reported		
	#2 Pipeline: #3 Pipeline:	Not reported Not reported		
	#1 Vessel >= 300 Tons:	Not reported		
	#2 Vessel >= 300 Tons:	Not reported		
	#3 Vessel >= 300 Tons:	Not reported		
	Evacs:	Not reported		
	Injuries: Fatals:	Not reported Not reported		
	Comments:	N		
	Description:	Not reported		
2	RIVERPARK MITIGATION BANK PROJECT		CIWQS	S122351186
SE 1/4-1/2				N/A
0.278 mi. 1466 ft.	NUEVO, CA 92567			
Relative:	CIWQS:			
Lower	Agency:	Hillcrest Homes, Inc.		
Actual:	Agency Address:	355 West 2nd Street, Costa Mesa, CA 92780		
1415 ft.	Place/Project Type: SIC/NAICS:	Dredge/Fill Site Not reported		
	Region:	8		
	Program:	CERFILLEXC		
	Regulatory Measure Status:	Active		
	Regulatory Measure Type: Order Number:	401 Certification Not reported		
	WDID:	332016-15		
	NPDES Number:	Not reported		
	Adoption Date:	04/12/2018		
	Effective Date:	04/12/2018		
	Termination Date: Expiration/Review Date:	Not reported 03/18/2022		
	Design Flow:	Not reported		
	Major/Minor:	Not reported		
	Complexity:	Not reported		
	TTWQ: Enforcement Actions within 5 years:	Not reported 0		
	Violations within 5 years:	0		
	Latitude:	33.814511		
	Longitude:	-117.155		
3 ESE	BRACKISH WATER WELL 94 29651 12TH STREET		NPDES CIWQS	S121451382 N/A
ESE 1/4-1/2 0.414 mi. 2184 ft.	PERRIS, CA 92567		CIWQS	IV A
Relative:	NPDES:			

Relative:	NPDES:	
Lower	Facility Status:	Not reported
Actual:	NPDES Number:	Not reported
1421 ft.	Region:	Not reported
	Agency Number:	Not reported
	Regulatory Measure ID:	Not reported

Database(s)

EDR ID Number **EPA ID Number** 

#### **BRACKISH WATER WELL 94 (Continued)**

Place ID: Not reported Order Number: Not reported WDID: Regulatory Measure Type: Construction Program Type: Not reported Adoption Date Of Regulatory Measure: Not reported Effective Date Of Regulatory Measure: Not reported Termination Date Of Regulatory Measure: Not reported Expiration Date Of Regulatory Measure: Not reported **Discharge Address:** Not reported Discharge Name: Not reported Discharge City: Not reported **Discharge State:** Not reported Discharge Zip: Not reported Status: Active Status Date: 11/17/2017 **Operator Name: Operator Address: Operator City:** Hemet Operator State: California Operator Zip: 92544 NPDES as of 03/2018: NPDES Number: CAS00002 Status: Active Agency Number: 0 Region: 8 **Regulatory Measure ID:** 492845 Order Number: Regulatory Measure Type: Enrollee Place ID: Not reported WDID: Program Type: Construction Adoption Date Of Regulatory Measure: Not reported Effective Date Of Regulatory Measure: 11/17/2017 Expiration Date Of Regulatory Measure: Not reported Termination Date Of Regulatory Measure: Not reported **Discharge Name: Discharge Address: Discharge City:** Hemet Discharge State: California Discharge Zip: 92544 Received Date: Not reported Processed Date: Not reported Status: Not reported Status Date: Not reported Place Size: Not reported Place Size Unit: Not reported Contact: Not reported Contact Title: Not reported Contact Phone: Not reported Contact Phone Ext: Not reported Contact Email: Not reported Not reported **Operator Name: Operator Address:** Not reported **Operator City:** Not reported **Operator State:** Not reported Operator Zip:

8 33C381788 Genesis Construction P O Box 5399 2009-0009-DWQ 8 33C381788 Genesis Construction P O Box 5399 Not reported

Not reported

Not reported

Database(s)

EDR ID Number EPA ID Number

#### **BRACKISH WATER WELL 94 (Continued)**

**Operator Contact: Operator Contact Title: Operator Contact Phone: Operator Contact Phone Ext: Operator Contact Email:** Operator Type: Developer: **Developer Address:** Developer City: **Developer State:** Developer Zip: **Developer Contact: Developer Contact Title:** Constype Linear Utility Ind: **Emergency Phone: Emergency Phone Ext:** Constype Above Ground Ind: Constype Below Ground Ind: Constype Cable Line Ind: Constype Comm Line Ind: Constype Commertial Ind: Constype Electrical Line Ind: Constype Gas Line Ind: Constype Industrial Ind: Constype Other Description: Constype Other Ind: Constype Recons Ind: Constype Residential Ind: Constype Transport Ind: Constype Utility Description: Constype Utility Ind: Constype Water Sewer Ind: Dir Discharge Uswater Ind: **Receiving Water Name:** Certifier: Certifier Title: Certification Date: Primary Sic: Secondary Sic: **Tertiary Sic:** Facility Status:

NPDES Number: Region: 8 Agency Number: 0 Regulatory Measure ID: Place ID: Order Number: WDID: Regulatory Measure Type: Program Type: Adoption Date Of Regulatory Measure: Effective Date Of Regulatory Measure: Termination Date Of Regulatory Measure: Expiration Date Of Regulatory Measure: **Discharge Address:** 

Not reported Not reported

Active CAS000002 8 0 492845 Not reported 2009-0009-DWQ 8 33C381788 Enrollee Construction Not reported 11/17/2017 Not reported Not reported P O Box 5399

**Genesis Construction** 

Database(s)

EDR ID Number EPA ID Number

#### **BRACKISH WATER WELL 94 (Continued)**

**Discharge Name:** 

**Discharge City:** Hemet Discharge State: California Discharge Zip: 92544 Status: Not reported Not reported Status Date: Not reported **Operator Name:** Operator Address: Not reported Operator City: Not reported **Operator State:** Not reported Operator Zip: Not reported NPDES as of 03/2018: NPDES Number: CAS00002 Status: Active Agency Number: 0 Region: 8 Regulatory Measure ID: 492845 Order Number: 2009-0009-DWQ Regulatory Measure Type: Enrollee Place ID: Not reported WDID: 8 33C381788 Program Type: Construction Adoption Date Of Regulatory Measure: Not reported Effective Date Of Regulatory Measure: 11/17/2017 Expiration Date Of Regulatory Measure: Not reported Termination Date Of Regulatory Measure: Not reported Discharge Name: Genesis Construction **Discharge Address:** P O Box 5399 **Discharge City:** Hemet Discharge State: California Discharge Zip: 92544 **Received Date:** Not reported Processed Date: Not reported Not reported Status: Status Date: Not reported Not reported Place Size: Place Size Unit: Not reported Contact: Not reported Not reported Contact Title: Not reported Contact Phone: Not reported Contact Phone Ext: Contact Email: Not reported **Operator Name:** Not reported **Operator Address:** Not reported **Operator City:** Not reported Not reported **Operator State:** Operator Zip: Not reported Not reported **Operator Contact: Operator Contact Title:** Not reported **Operator Contact Phone:** Not reported Operator Contact Phone Ext: Not reported **Operator Contact Email:** Not reported Not reported Operator Type: Developer: Not reported **Developer Address:** Not reported **Developer City:** Not reported Developer State: Not reported

Not reported Not reported Database(s)

EDR ID Number EPA ID Number

#### **BRACKISH WATER WELL 94 (Continued)**

Developer Zip: **Developer Contact:** Developer Contact Title: Constype Linear Utility Ind: **Emergency Phone: Emergency Phone Ext:** Constype Above Ground Ind: Constype Below Ground Ind: Constype Cable Line Ind: Constype Comm Line Ind: Constype Commertial Ind: Constype Electrical Line Ind: Constype Gas Line Ind: Constype Industrial Ind: Constype Other Description: Constype Other Ind: Constype Recons Ind: Constype Residential Ind: Constype Transport Ind: Constype Utility Description: Constype Utility Ind: Constype Water Sewer Ind: Dir Discharge Uswater Ind: **Receiving Water Name:** Certifier: Certifier Title: Certification Date: Primary Sic: Secondary Sic: Tertiary Sic: CIWQS: Agency: Agency Address: Place/Project Type: SIC/NAICS: Region:

Program:

WDID:

Order Number:

NPDES Number:

Termination Date:

Expiration/Review Date:

Violations within 5 years:

Enforcement Actions within 5 years:

Adoption Date:

Effective Date:

Design Flow:

Major/Minor:

Complexity:

TTWQ:

Latitude:

Longitude:

**Regulatory Measure Status:** 

Regulatory Measure Type:

Not reported Not reported

**Genesis Construction** P O Box 5399, Hemet, CA 92544 Construction - Utility: Water Not reported 8 CONSTW Active Storm water construction 2009-0009-DWQ 8 33C381788 CAS000002 Not reported 11/17/2017 Not reported Not reported Not reported Not reported Not reported Not reported 0 Ο 33.81514 -117.14623

Database(s)

EDR ID Number EPA ID Number

A4 WNW 1/2-1 0.643 mi.	AVALON ELEMENTARY SCHOOL RAMONA EXPRESSWAY/RIDER STREET PERRIS, CA 92571		ENVIROSTOR SCH	S105628764 N/A
3395 ft.	3395 ft. Site 1 of 2 in cluster A			
3395 ft. Relative: Higher Actual: 1524 ft.	ENVIROSTOR: Facility ID: 5 Status: 7 Status Date: 7 Site Code: 7 Site Type: 5 Site Type Detailed: 5 Acres: 7 NPL: 7 Regulatory Agencies: 5 Lead Agency: 7 Program Manager: 7 Supervisor: 5 Division Branch: 5 Supervisor: 6 Supervisor: 6 Senate: 5 Special Program: 7 Restricted Use: 7 Site Mgmt Req: 7 Funding: 5 Latitude: 6 Site Mgmt Req: 7 Funding: 7 Latitude: 7 APN: 7 Past Use: 7 Potential COC: 7 Confirmed COC: 7 Status Date: 7 Sta	33010095 No Further Action 11/14/2002 404374 School Investigation School 12 NO SMBRP SMBRP Not reported Javier Hinojosa Southern California Schools & Brownfields Outreach 61 31 Not reported NO NONE SPECIFIED School District 33.83023 -117.1807 NONE SPECIFIED School District 33.83023 -117.1807 NONE SPECIFIED AGRICULTURAL - ROW CROPS DDD DDE DDT NONE SPECIFIED SOIL VAL VERDE USD-AVALON ELEMENTARY SCHOOL Alternate Name 404332 Project Code (Site Code) 404374 Project Code (Site Code) 33010057 Envirostor ID Number 33010095 Envirostor ID Number		
	Completed Info: Completed Area Name: Completed Sub Area Nam Completed Document Type Completed Date: Comments: Completed Area Name:	e: Environmental Oversight Agreement 05/03/2002 Not reported PROJECT WIDE		
	Completed Sub Area Nam Completed Document Type Completed Date: Comments:			
	Completed Area Name: Completed Sub Area Nam Completed Document Type			

EDR ID Number Database(s) EPA ID Number

# AVALON ELEMENTARY SCHOOL (Continued)

Completed Date: Comments:	11/14/2002 DTSC approved the Draft Preliminary Endangerment Assessment as the Final PEA. No further environmental investigation or cleanup was required at this site.					
Completed Area Name: Completed Sub Area Name: Completed Document Type: Completed Date: Comments:	PROJECT WIDE Not reported Preliminary Endangerment Assessment Workplan 08/21/2002 Not reported					
Future Area Name: Future Sub Area Name: Future Document Type: Future Due Date: Schedule Area Name: Schedule Sub Area Name: Schedule Document Type: Schedule Due Date: Schedule Revised Date:	Not reported Not reported Not reported Not reported Not reported Not reported Not reported Not reported					
SCH:						
Facility ID: Site Type: Site Type Detail: Site Mgmt. Req.: Acres: National Priorities List: Cleanup Oversight Agencies: Lead Agency: Lead Agency Description: Project Manager: Supervisor: Division Branch: Site Code: Assembly: Senate: Special Program Status: Status: Status Date: Restricted Use: Funding: Latitude: Longitude: APN: Past Use: Potential COC: Confirmed COC: Potential Description: Alias Name: Alias Type: Alias Name:	SMBRP DTSC - Site Cleanup Program Not reported Javier Hinojosa Southern California Schools & Brownfields Outreach 404374 61 31 Not reported No Further Action 11/14/2002 NO School District 33.83023 -117.1807 NONE SPECIFIED AGRICULTURAL - ROW CROPS DDD, DDD, DDE, DDT NONE SPECIFIED SOIL VAL VERDE USD-AVALON ELEMENTARY SCHOOL Alternate Name 404332 Project Code (Site Code)					
Alias Name: Alias Type: Alias Name:	404374 Project Code (Site Code) 33010057					

Database(s)

EDR ID Number EPA ID Number

AVALON ELEMENTARY SCHOOL (Continued)				
Alias Type:	Envirostor ID Number			
Alias Name:	33010095			
Alias Type:	Envirostor ID Number			
Completed Info:				
Completed Area Name:	PROJECT WIDE			
Completed Sub Area Name:	Not reported			
Completed Document Type:	Environmental Oversight Agreement			
Completed Date:	05/03/2002			
Comments:	Not reported			
Completed Area Name:	PROJECT WIDE			
Completed Sub Area Name:	Not reported			
Completed Document Type:	Cost Recovery Closeout Memo			
Completed Date:	11/19/2002			
Comments:	Not reported			
Completed Area Name:	PROJECT WIDE			
Completed Sub Area Name:	Not reported			
Completed Document Type:	Preliminary Endangerment Assessment Report			
Completed Date:	11/14/2002			
Comments:	DTSC approved the Draft Preliminary Endangerment Assessment as the			
	Final PEA. No further environmental investigation or cleanup was			
	required at this site.			
Completed Area Name:	PROJECT WIDE			
Completed Sub Area Name:	Not reported			
Completed Document Type:	Preliminary Endangerment Assessment Workplan			
Completed Date:	08/21/2002			
Comments:	Not reported			
Future Area Name:	Not reported			
Future Sub Area Name:	Not reported			
Future Document Type:	Not reported			
Future Due Date:	Not reported			
Schedule Area Name:	Not reported			
Schedule Sub Area Name:	Not reported			
Schedule Document Type:	Not reported			
Schedule Due Date:	Not reported			
Schedule Revised Date:	Not reported			

A5 WNW 1/2-1 0.670 mi. 3538 ft.	PREISSMAN RANCH ELEM/MID SCHOOL SITE 2100 RIDER STREET PERRIS, CA 92571 Site 2 of 2 in cluster A		
Relative:	ENVIROSTOR:		
Higher	Facility ID:	33010031	
Actual:	Status:	No Further Action	
1519 ft.	Status Date:	09/26/2001	
	Site Code:	404174	
	Site Type:	School Investigation	
	Site Type Detailed:	School	
	Acres:	38	
	NPL:	NO	
	Regulatory Agencies:	DTSC	
	Lead Agency:	DTSC	

ENVIROSTOR S105628739 SCH N/A

Database(s)

EDR ID Number EPA ID Number

## PREISSMAN RANCH ELEM/MID SCHOOL SITE (Continued)

S105628739

	Program Manager:	Not	reported
	Supervisor:	Javi	ier Hinojosa
	Division Branch:	Sou	thern California Schools & Brownfields Outreach
	Assembly:	61	
	Senate:	31	
	Special Program:		reported
	Restricted Use:	NO	
	Site Mgmt Req:	-	NE SPECIFIED
	Funding:		ool District
	Latitude:		33045 7.2415
	Longitude: APN:		NE SPECIFIED
	Past Use:		RICULTURAL - ROW CROPS
	Potential COC:		brdane DDD DDE DDT Endrin Lead TPH-diesel Polychlorinated
	r otoritidi 000.		nenyls (PCBs, see IRIS
	Confirmed COC:		NE SPECIFIED
	Potential Description:	SOI	L
	Alias Name:		PREISSMAN RANCH ELEM/MID SCHOOL (PROP)
	Alias Type:		Alternate Name
	Alias Name:		PREISSMAN RANCH ELEM/MIDDLE SCHOOL SITE
	Alias Type:		Alternate Name
	Alias Name:		VAL VERDE UNIFIED SCHOOL DISTRICT
	Alias Type:		Alternate Name
	Alias Name:		VAL VERDE USD-PREISSMAN RANCH MID SCHOOL
	Alias Type:		Alternate Name
	Alias Name:		404174 Designed Code (Cite Code)
	Alias Type: Alias Name:		Project Code (Site Code) 33010031
	Alias Type:		Envirostor ID Number
(	Completed Info:		
	Completed Area Name:		PROJECT WIDE
	Completed Sub Area Na		Not reported
	Completed Document Ty Completed Date:	/pe:	Cost Recovery Closeout Memo 02/15/2002
	Comments:		Not reported
	Commenta.		Notreponeu
	Completed Area Name:		PROJECT WIDE
	Completed Sub Area Na	me:	Not reported
	Completed Document Ty	/pe:	Site Inspections/Visit (Non LUR)
	Completed Date:		05/02/2001
	Comments:		Not reported
	Completed Area Name:		PROJECT WIDE
	Completed Sub Area Na		Not reported
	Completed Document Ty Completed Date:	pe.	Environmental Oversight Agreement 02/23/2001
	Comments:		Not reported
	Commenta.		Notreponeu
	Completed Area Name:		PROJECT WIDE
	Completed Sub Area Na	me:	Not reported
	Completed Document Ty	/pe:	Site Inspections/Visit (Non LUR)
	Completed Date:		03/21/2001
	Comments:		Not reported
	Completed Area No.		
	Completed Area Name: Completed Sub Area Na	me:	PROJECT WIDE Not reported
	Completed Sub Area Na Completed Document Ty		Preliminary Endangerment Assessment Report
	Completed Document Ty	ρο.	

Database(s) EPA

EDR ID Number EPA ID Number

	SCHOOL SITE (Continued)
Completed Date: Comments:	09/26/2001 Not reported
Completed Area Name:	PROJECT WIDE
Completed Sub Area Name:	Not reported
Completed Document Type:	Phase 1
Completed Date:	11/15/2000
Comments:	Not reported
Completed Area Name:	PROJECT WIDE
Completed Sub Area Name:	Not reported
Completed Document Type:	Preliminary Endangerment Assessment Workplan
Completed Date: Comments:	05/09/2001 PEA Workplan
Comments.	PEA Workplan
Future Area Name:	Not reported
Future Sub Area Name:	Not reported
Future Document Type:	Not reported
Future Due Date:	Not reported
Schedule Area Name: Schedule Sub Area Name:	Not reported Not reported
Schedule Document Type:	Not reported
Schedule Due Date:	Not reported
Schedule Revised Date:	Not reported
CH:	
Facility ID:	33010031
Site Type:	School Investigation
Site Type Detail:	School
Site Mgmt. Req.:	NONE SPECIFIED
Acres:	38
National Priorities List:	NO
Cleanup Oversight Agencies: Lead Agency:	DTSC
Lead Agency Description:	* DTSC
Project Manager:	Not reported
Supervisor:	Javier Hinojosa
Division Branch:	Southern California Schools & Brownfields Outreach
Site Code:	404174
Assembly:	61
Senate:	31
Special Program Status: Status:	Not reported No Further Action
Status Date:	09/26/2001
Restricted Use:	NO
Funding:	School District
Latitude:	33.83045
Longitude:	-117.2415
APN:	NONE SPECIFIED
Past Use:	AGRICULTURAL - ROW CROPS
Potential COC:	Chlordane, DDD, DDE, DDT, Endrin, Lead, TPH-diesel, Polychlorinated biphenyls (PCBs, see IRIS
Confirmed COC:	NONE SPECIFIED
Potential Description:	SOIL
Alias Name:	PREISSMAN RANCH ELEM/MID SCHOOL (PROP)
Alias Type:	Alternate Name

## S105628739

TC05601374.2r Page 18

EDR ID Number Database(s) EPA ID Number

S105628739

PREISSMAN RANCH ELEM/MID	SCHOOL SITE (Continued)
Alias Name: Alias Type: Alias Name: Alias Type: Alias Name: Alias Name: Alias Type: Alias Name: Alias Name: Alias Name: Alias Type:	PREISSMAN RANCH ELEM/MIDDLE SCHOOL SITE Alternate Name VAL VERDE UNIFIED SCHOOL DISTRICT Alternate Name VAL VERDE USD-PREISSMAN RANCH MID SCHOOL Alternate Name 404174 Project Code (Site Code) 33010031 Envirostor ID Number
Completed Info: Completed Area Name: Completed Sub Area Name: Completed Document Type: Completed Date: Comments:	PROJECT WIDE Not reported Cost Recovery Closeout Memo 02/15/2002 Not reported
Completed Area Name:	PROJECT WIDE
Completed Sub Area Name:	Not reported
Completed Document Type:	Site Inspections/Visit (Non LUR)
Completed Date:	05/02/2001
Comments:	Not reported
Completed Area Name:	PROJECT WIDE
Completed Sub Area Name:	Not reported
Completed Document Type:	Environmental Oversight Agreement
Completed Date:	02/23/2001
Comments:	Not reported
Completed Area Name:	PROJECT WIDE
Completed Sub Area Name:	Not reported
Completed Document Type:	Site Inspections/Visit (Non LUR)
Completed Date:	03/21/2001
Comments:	Not reported
Completed Area Name:	PROJECT WIDE
Completed Sub Area Name:	Not reported
Completed Document Type:	Preliminary Endangerment Assessment Report
Completed Date:	09/26/2001
Comments:	Not reported
Completed Area Name:	PROJECT WIDE
Completed Sub Area Name:	Not reported
Completed Document Type:	Phase 1
Completed Date:	11/15/2000
Comments:	Not reported
Completed Area Name:	PROJECT WIDE
Completed Sub Area Name:	Not reported
Completed Document Type:	Preliminary Endangerment Assessment Workplan
Completed Date:	05/09/2001
Comments:	PEA Workplan
Future Area Name:	Not reported
Future Sub Area Name:	Not reported
Future Document Type:	Not reported
Future Due Date:	Not reported

Map ID		MAP FINDINGS		
Direction Distance	Ч			EDR ID Number
Elevation	Site		Database(s)	EPA ID Number
	PREISSMAN RANCH ELEM/MID	SCHOOL SITE (Continued)		S105628739
	Schedule Area Name:	Not reported		
	Schedule Sub Area Name: Schedule Document Type: Schedule Due Date: Schedule Revised Date:	Not reported Not reported Not reported Not reported		
B6 ESE	TAVA DEVELOPMENT 12TH ST		LUST	S110654916 N/A
1/2-1	NUEVO, CA 92550			ivo.
0.796 mi. 4205 ft.	Site 1 of 3 in cluster B			
Relative:	LUST:			
Lower Actual:	Lead Agency: Case Type:	RIVERSIDE COUNTY LOP LUST Cleanup Site		
1440 ft.	Geo Track:	http://geotracker.waterboards.ca.gov/profile_re	eport.asp?global_id=	Г0606500310
	Global Id:	T0606500310		
	Latitude: Longitude:	33.8134658004564 -117.145392621814		
	Status:	Completed - Case Closed		
	Status Date:	07/27/1993		
	Case Worker: RB Case Number:	SCB 083302215T		
	Local Agency:	RIVERSIDE COUNTY LOP		
	File Location:	Local Agency Warehouse		
	Local Case Number: Potential Media Affect:	93063 Soil		
	Potential Contaminants of Co			
	Site History:	Not reported		
	LUST:			
	Global Id: Contact Type:	T0606500310 Regional Board Caseworker		
	Contact Name:	NANCY OLSON-MARTIN		
	Organization Name:	SANTA ANA RWQCB (REGION 8)		
	Address: City:	3737 MAIN STREET, SUITE 500 RIVERSIDE		
	Email:	nolson-martin@waterboards.ca.gov		
	Phone Number:	Not reported		
	Global Id:	T0606500310		
	Contact Type:	Local Agency Caseworker		
	Contact Name: Organization Name:	SHARON BOLTINGHOUSE RIVERSIDE COUNTY LOP		
	Address:	3880 LEMON ST SUITE 200		
	City:	RIVERSIDE		
	Email: Phone Number:	sbolting@rivco.org 9519558980		
	Filone Number.	3713270300		
	LUST:			
	Global Id:	T0606500310 ENFORCEMENT		
	Action Type: Date:	07/27/1993		
	Action:	Closure/No Further Action Letter		
	Global Id:	T0606500310		
	Action Type:	Other		
	Date:	02/16/1993		

Database(s)

EDR ID Number EPA ID Number

## TAVA DEVELOPMENT (Continued)

## S110654916

Action:	Leak Reported
Global Id:	T0606500310
Action Type:	ENFORCEMENT
Date:	07/27/1993
Action:	Closure/No Further Action Letter - #Site Closure
Global Id:	T0606500310
Action Type:	Other
Date:	02/16/1992
Action:	Leak Discovery
Global Id:	T0606500310
Action Type:	Other
Date:	04/26/1990
Action:	Leak Stopped
Global Id:	T0606500310
Action Type:	ENFORCEMENT
Date:	01/06/2009
Action:	File review - #RCDEH Upload Site File 10/21/2015
LUST: Global Id: Status: Status Date:	T0606500310 Completed - Case Closed 07/27/1993
Global Id:	T0606500310
Status:	Open - Case Begin Date
Status Date:	04/26/1990
Global Id:	T0606500310
Status:	Open - Site Assessment
Status Date:	02/16/1992

# B7 TAVA DEVELOPMENT PROPERTY

ESE 1/2-1 0.841 mi.	00 12TH & RESERVIOR AVE LAKEVIEW, CA	
4438 ft.	Site 2 of 3 in cluster B	
Relative:	RIVERSIDE CO. LUST:	
Higher	Region:	RIVERSIDE
Actual:	Facility ID:	93063
1447 ft.	Employee:	Brown
	Site Closed:	Yes
	Case Type:	Undefined
	Facility Status:	closed/action completed
	Casetype Decode:	Undefined
	Fstatus Decode:	Closed/Action completed

## LUST S106117714 N/A

Database(s)

EDR ID Number EPA ID Number

B8 ESE	TAVA DEVELOPMENT 12TH ST	LUST S101300509 HIST CORTESE N/A
1/2-1	NUEVO, CA 92550	
0.841 mi.		
4440 ft.	Site 3 of 3 in cluster B	
Relative: Higher	LUST REG 8:	8
Actual:	Region: County:	o Riverside
1447 ft.	Regional Board:	Santa Ana Region
	Facility Status:	Case Closed
	Case Number:	083302215T
	Local Case Num:	Not reported
	Case Type: Substance:	Soil only Gasoline
	Qty Leaked:	Not reported
	Abate Method:	Not reported
	Cross Street:	RESERVOIR
	Enf Type:	CLOS
	Funding:	Not reported
	How Discovered: How Stopped:	Subsurface Monitoring Not reported
	Leak Cause:	UNK
	Leak Source:	UNK
	Global ID:	T0606500310
	How Stopped Date:	4/26/1990
	Enter Date:	3/18/1993
	Date Confirmation of Leak Began:	2/16/1992
	Date Preliminary Assessment Began: Discover Date:	Not reported 2/16/1992
	Enforcement Date:	Not reported
	Close Date:	7/27/1993
	Date Prelim Assessment Workplan Submitted:	Not reported
	Date Pollution Characterization Began:	7/27/1993
	Date Remediation Plan Submitted:	Not reported
	Date Remedial Action Underway: Date Post Remedial Action Monitoring:	Not reported Not reported
	Enter Date:	3/18/1993
	GW Qualifies:	Not reported
	Soil Qualifies:	Not reported
	Operator:	Not reported
	Facility Contact:	Not reported
	Interim: Oversite Program:	Not reported LUST
	Latitude:	33.808178
	Longitude:	-117.2348227
	MTBE Date:	Not reported
	Max MTBE GW:	Not reported
	MTBE Concentration: Max MTBE Soil:	0 Not reported
	MTBE Fuel:	Not reported
	MTBE Tested:	site NOT Tested for MTBE.Includes Unknown and Not Analyzed.
	MTBE Class:	*
	Staff:	NOM
	Staff Initials:	UNK
	Lead Agency:	Local Agency 33000L
	Local Agency: Hydr Basin #:	SAN JACINTO (8-5)
	Beneficial:	Not reported
		and the second

EDR ID Number Database(s) EPA ID Number

	TAVA DEVELOPMENT (Cor	ntinued)	S101300509
	Priority: Cleanup Fund Id: Work Suspended: Summary: RIVEI	Not reported Not reported Not reported RSIDE CO. AWAITING SUBMITTAL OF REMEDIATION WORK PLAN	
	HIST CORTESE: Region: Facility County Code: Reg By: Reg Id:	CORTESE 33 LTNKA 083302215T	
9 WNW > 1 1.005 mi. 5308 ft.	MCCANNA RANCH SCHOOI MAIN ST. / RIDER ST. PERRIS, CA 92570	L ENVIROSTOR SCH	S107736703 N/A
Relative: Higher Actual: 1485 ft.	ENVIROSTOR: Facility ID: Status: Status Date: Site Code: Site Type: Site Type Detailed: Acres: NPL: Regulatory Agencies: Lead Agency: Program Manager: Supervisor: Division Branch: Assembly: Senate: Special Program: Restricted Use: Site Mgmt Req: Funding: Latitude: Longitude: APN: Past Use: Potential COC: Confirmed COC: Potential Description: Alias Name: Alias Type: Alias Name: Alias Type: Alias Name: Alias Type: Completed Info: Completed Info: Completed Area Name: Completed Document Ty Completed Date: Comments:		

Database(s)

EDR ID Number **EPA ID Number** 

#### MCCANNA RANCH SCHOOL (Continued)

Future Area Name:	Not reported
Future Sub Area Name:	Not reported
Future Document Type:	Not reported
Future Due Date:	Not reported
Schedule Area Name:	Not reported
Schedule Sub Area Name:	Not reported
Schedule Document Type:	Not reported
Schedule Due Date:	Not reported
Schedule Revised Date:	Not reported

#### SCH:

Acres:

APN:

Facility ID: 60000048 Site Type: School Investigation Site Type Detail: School Site Mgmt. Req.: NONE SPECIFIED 25 National Priorities List: NO Cleanup Oversight Agencies: SMBRP SMBRP Lead Agency: Lead Agency Description: DTSC - Site Cleanup Program Shahir Haddad Project Manager: Supervisor: Thomas Cota Division Branch: Southern California Schools & Brownfields Outreach Site Code: 404160 Assembly: 61 31 Senate: Special Program Status: Not reported Status: Inactive - Withdrawn Status Date: 10/24/2000 Restricted Use: NO Funding: School District Latitude: 33.83032 Longitude: -117.187 NONE SPECIFIED Past Use: \* UNKNOWN Potential COC: NONE SPECIFIED, No Contaminants found Confirmed COC: 31000-NO SOIL Potential Description: Alias Name: VAL VERDE USD-MCCANNA RANCH Alias Type: Alternate Name Alias Name: 404160 Alias Type: Project Code (Site Code) Alias Name: 60000048 Alias Type: Envirostor ID Number Completed Info: PROJECT WIDE Completed Area Name: Completed Sub Area Name: Not reported Completed Document Type: Phase 1 Completed Date: 10/24/2000 Comments: Not reported Future Area Name: Not reported Future Sub Area Name: Not reported Future Document Type: Not reported Future Due Date: Not reported

Map ID		MAP FINDINGS		
Direction Distance Elevation	Site		Database(s)	EDR ID Number EPA ID Number
	MCCANNA RANCH SCHOOL			S107736703
	Schedule Area Name: Schedule Sub Area Nam	Not reported ne: Not reported		
	Schedule Document Typ	•		
	Schedule Due Date: Schedule Revised Date:	Not reported Not reported		
	Schedule Revised Date.	Notreported		
10	NEW FOOTHILL K-8 SCHOO		NVIROSTOR	S107736876
SW > 1	FOOTHILL AVE AND SUNSE NUEVO, CA 92567	T STREET	SCH	N/A
> 1 1.043 mi.	NUEVO, CA 92507			
5509 ft.				
Relative:	ENVIROSTOR:	00000171		
Higher Actual:	Facility ID: Status:	60000174 No Further Action		
1486 ft.	Status Date:	09/13/2006		
	Site Code:	404684 School Investigation		
	Site Type: Site Type Detailed:	School Investigation School		
	Acres:	15.0		
	NPL: Regulatory Agencies:	NO SMBRP		
	Lead Agency:	SMBRP		
	Program Manager:	Not reported		
	Supervisor: Division Branch:	Shahir Haddad Southern California Schools & Brownfields Outreach		
	Assembly:	61		
	Senate: Special Program:	31 Not reported		
	Restricted Use:	NO		
	Site Mgmt Req:	NONE SPECIFIED		
	Funding: Latitude:	School District 33.8048		
	Longitude:	-117.1825		
	APN: Past Use:	307-250-050 AGRICULTURAL - ORCHARD, AGRICULTURAL - ROW CROP	2S	
	Potential COC:	Arsenic DDD DDE DDT	0	
	Confirmed COC:	30001-NO 30006-NO 30007-NO 30008-NO		
	Potential Description: Alias Name:	SOIL McCanna Hills School Site		
	Alias Type:	Alternate Name		
	Alias Name: Alias Type:	307-250-050 APN		
	Alias Name:	404684		
	Alias Type:	Project Code (Site Code) 60000174		
	Alias Name: Alias Type:	Envirostor ID Number		
	Completed Info:			
	Completed Area Name:	PROJECT WIDE		
	Completed Sub Area Na Completed Document Ty	•		
	Completed Document Ty	04/27/2006		
	Comments:	Workplan approved		
	Completed Area Name:	PROJECT WIDE		
	Completed Sub Area Na			
	Completed Document Ty	pe: Preliminary Endangerment Assessment Report		

EDR ID Number Database(s) EPA ID Number

S107736876

## NEW FOOTHILL K-8 SCHOOL (Continued)

	EW FOUTHILL K-8 SCHOOL (Continued)				
	Completed Date: Comments:	09/13/2006 DTSC issued a No Further determination based on a Preliminary Environmental Assessment Report			
	Completed Area Name: Completed Sub Area Name: Completed Document Type: Completed Date: Comments:	PROJECT WIDE Not reported Environmental Oversight Agreement 02/15/2006 Not reported			
	Completed Area Name: Completed Sub Area Name: Completed Document Type: Completed Date: Comments:	PROJECT WIDE Not reported Cost Recovery Closeout Memo 09/13/2006 Not reported			
	Future Area Name: Future Sub Area Name: Future Document Type: Future Due Date: Schedule Area Name: Schedule Sub Area Name: Schedule Document Type: Schedule Due Date: Schedule Revised Date:	Not reported Not reported Not reported Not reported Not reported Not reported Not reported Not reported			
SC	CH:				
	Facility ID: Site Type: Site Type Detail: Site Mgmt. Req.: Acres: National Priorities List: Cleanup Oversight Agencies: Lead Agency: Lead Agency: Lead Agency: Description: Project Manager: Supervisor: Division Branch: Site Code: Assembly: Senate: Special Program Status: Status Date: Restricted Use: Funding: Latitude: Longitude: APN: Past Use: Potential COC: Confirmed COC: Potential Description: Alias Name: Alias Type:	60000174 School Investigation School NONE SPECIFIED 15.0 NO SMBRP SMBRP DTSC - Site Cleanup Program Not reported Shahir Haddad Southern California Schools & Brownfields Outreach 404684 61 31 Not reported No Further Action 09/13/2006 NO School District 33.8048 -117.1825 307-250-050 AGRICULTURAL - ORCHARD, AGRICULTURAL - ROW CROPS Arsenic, DDD, DDE, DDT 30001-NO, 30006-NO, 30007-NO, 30008-NO SOIL McCanna Hills School Site Alternate Name			

11

> 1 1.260 mi. 6651 ft.

WNW

Relative: Higher Actual: 1464 ft.

Site Type:

Acres:

NPL:

Site Type Detailed:

## MAP FINDINGS

Database(s)

EDR ID Number EPA ID Number

## S107736876

NEW FOOTHILL K-8 SCHOOL (Continued)		
Alias Name:	307-250-050	
Alias Type:	APN	
Alias Name:	404684	
Alias Type:	Project Code (Site Code)	
Alias Name:	60000174	
Alias Type:	Envirostor ID Number	
Completed Info:		
Completed Area Name:	PROJECT WIDE	
Completed Sub Area Name:	Not reported Preliminary Endangerment Assessment Workplan	
Completed Document Type: Completed Date:	04/27/2006	
Completed Date.	Workplan approved	
Comments.		
Completed Area Name:	PROJECT WIDE	
Completed Sub Area Name:	Not reported	
Completed Document Type:	Preliminary Endangerment Assessment Report	
Completed Date:	09/13/2006	
Comments:	DTSC issued a No Further determination based on a Preliminary	
	Environmental Assessment Report	
Completed Area Name:	PROJECT WIDE	
Completed Sub Area Name:	•	
Completed Document Type:	Environmental Oversight Agreement	
Completed Date:	02/15/2006	
Comments:	Not reported	
Completed Area Name:	PROJECT WIDE	
Completed Sub Area Name:		
Completed Document Type:	Cost Recovery Closeout Memo	
Completed Date:	09/13/2006	
Comments:	Not reported	
Future Area Name:	Not reported	
Future Sub Area Name:	Not reported	
Future Document Type:	Not reported	
Future Due Date:	Not reported	
Schedule Area Name:	Not reported	
Schedule Sub Area Name:	Not reported	
Schedule Document Type:	Not reported	
Schedule Due Date: Schedule Revised Date:	Not reported Not reported	
Schedule Revised Date.	Not reported	
PALOMA VALLEY SITE	ENVIROSTOR	S118756758
31375 BRADLEY ROAD	SCH	N/A
PERRIS, CA 92571		
ENVIROSTOR:		
	880004	
	Action Required	
	/23/2000	
Site Code: 40	4115	

School Investigation

School

5

NO

Database(s)

EDR ID Number **EPA ID Number** 

S118756758

#### PALOMA VALLEY SITE (Continued)

**Regulatory Agencies:** SMBRP SMBRP Lead Agency: Program Manager: Not reported Supervisor: Shahir Haddad **Division Branch:** Southern California Schools & Brownfields Outreach Assembly: 61 Senate: 31 Special Program: Not reported Restricted Use: NO Site Mgmt Req: NONE SPECIFIED Funding: School District 33.83294 Latitude: -117.1912 Longitude: APN: NONE SPECIFIED Past Use: **RESIDENTIAL AREA** NONE SPECIFIED No Contaminants found Potential COC: Confirmed COC: No Contaminants found Potential Description: NMA Alias Name: PERRIS UNION HSD-PALOMA VALLEY HI SD/CDE Alias Type: Alternate Name Alias Name: PERRIS UNION HSD-PALOMA VALLEY HS/VCA Alias Type: Alternate Name Alias Name: 404107 Alias Type: Project Code (Site Code) Alias Name: 404115 Alias Type: Project Code (Site Code) Alias Name: 33880004 Alias Type: Envirostor ID Number Completed Info: PROJECT WIDE Completed Area Name: Completed Sub Area Name: Not reported Completed Document Type: Phase 1 Completed Date: 06/23/2000 Comments: Not reported PROJECT WIDE Completed Area Name: Completed Sub Area Name: Not reported Completed Document Type: Site Inspections/Visit (Non LUR) 06/22/2000 Completed Date: Comments: Not reported Future Area Name: Not reported Future Sub Area Name: Not reported Future Document Type: Not reported Future Due Date: Not reported Schedule Area Name: Not reported Schedule Sub Area Name: Not reported Schedule Document Type: Not reported Not reported Schedule Due Date: Schedule Revised Date: Not reported SCH: Facility ID: 33880004 Site Type:

Database(s)

EDR ID Number EPA ID Number

## PALOMA VALLEY SITE (Continued)

S118756758

	Site Mgmt. Req.: Acres:	NONE SPECIFIED 5
	National Priorities List:	NO
	Cleanup Oversight Agencies:	SMBRP
	Lead Agency:	SMBRP
	Lead Agency Description:	DTSC - Site Cleanup Program
	Project Manager:	Not reported
	Supervisor: Division Branch:	Shahir Haddad Southern California Schools & Brownfields Outreach
	Site Code:	404115
	Assembly:	61
	Senate:	31
	Special Program Status:	Not reported
	Status:	No Action Required
	Status Date:	06/23/2000
	Restricted Use:	NO
	Funding:	School District
	Latitude:	33.83294
	Longitude: APN:	-117.1912 NONE SPECIFIED
	Past Use:	RESIDENTIAL AREA
	Potential COC:	NONE SPECIFIED, No Contaminants found
	Confirmed COC:	No Contaminants found
	Potential Description:	NMA
	Alias Name:	PERRIS UNION HSD-PALOMA VALLEY HI SD/CDE
	Alias Type:	Alternate Name
	Alias Name:	PERRIS UNION HSD-PALOMA VALLEY HS/VCA
	Alias Type:	Alternate Name
	Alias Name: Alias Type:	404107 Broject Code (Site Code)
	Alias Name:	Project Code (Site Code) 404115
	Alias Type:	Project Code (Site Code)
	Alias Name:	33880004
	Alias Type:	Envirostor ID Number
С	ompleted Info:	
Ŭ	Completed Area Name:	PROJECT WIDE
	Completed Sub Area Name:	Not reported
	Completed Document Type:	Phase 1
	Completed Date:	06/23/2000
	Comments:	Not reported
	Completed Area Name:	PROJECT WIDE
	Completed Sub Area Name:	Not reported
	Completed Document Type:	Site Inspections/Visit (Non LUR)
	Completed Date:	06/22/2000
	Comments:	Not reported
	Future Area Name:	Not reported
	Future Sub Area Name: Future Document Type:	Not reported Not reported
	Future Due Date:	Not reported
	Schedule Area Name:	Not reported
	Schedule Sub Area Name:	Not reported
	Schedule Document Type:	Not reported
	Schedule Due Date:	Not reported
	Schedule Revised Date:	Not reported

Database(s)

EDR ID Number EPA ID Number

12 East > 1 1.434 mi. 7574 ft.	PROPOSED HIGH SCHOOL N 29600 LAKEVIEW AVENUE LAKEVIEW, CA 92567	0.5	ENVIROSTOR SCH	S110711853 N/A
> 1 1.434 mi.	LAKEVIEW, CA 92567 ENVIROSTOR: Facility ID: Status: Status Date: Site Code: Site Type: Site Type Detailed: Acres: NPL: Regulatory Agencies: Lead Agency: Program Manager: Supervisor: Division Branch: Assembly: Senate: Special Program: Restricted Use: Site Mgmt Req: Funding: Latitude: Longitude: APN: Past Use: Potential COC: Confirmed COC: Potential Description: Alias Name: Alias Type: Alias Type: Alias Type: Completed Info: Completed Info: Completed Area Name: Completed Area Name: Completed Area Name: Completed Area Name: Completed Document Typ Completed Document Typ	e: Environmental Oversight Agreement 03/15/2011 EOA sent FedEx to District. PROJECT WIDE e: Not reported e: Cost Recovery Closeout Memo 08/13/2012 DTSC mailed the close-out memo.	ΩEndrin	N/A
	Completed Area Name: Completed Sub Area Nam Completed Document Typ Completed Date: Comments: Completed Area Name: Completed Sub Area Nam Completed Document Typ	e: Correspondence 03/16/2011 Not reported PROJECT WIDE e: Not reported		
		6. Frommary Endangement Assessment reof Mellio		

Database(s)

EDR ID Number EPA ID Number

## PROPOSED HIGH SCHOOL NO. 5 (Continued)

Completed Date: Comments:	03/28/2011 Not reported
Completed Area Name: Completed Sub Area Name: Completed Document Type:	PROJECT WIDE Not reported Preliminary Endangerment Assessment Report
Completed Date: Comments:	06/29/2011 DTSC approved the PEA with a No Further Action determination.
Future Area Name: Future Sub Area Name: Future Document Type:	Not reported Not reported Not reported
Future Due Date: Schedule Area Name: Schedule Sub Area Name:	Not reported Not reported Not reported
Schedule Document Type: Schedule Due Date: Schedule Revised Date:	Not reported Not reported Not reported
SCH:	
Facility ID: Site Type:	60001396 School Investigation
Site Type Detail: Site Mgmt. Req.:	School NONE SPECIFIED
Acres:	67.49
National Priorities List:	NO
Cleanup Oversight Agencies:	SMBRP
Lead Agency:	SMBRP
Lead Agency Description:	DTSC - Site Cleanup Program
Project Manager:	Johnson Abraham
Supervisor:	Shahir Haddad
Division Branch:	Southern California Schools & Brownfields Outreach
Site Code:	404853
Assembly:	67
Senate:	23
Special Program Status:	Not reported
Status:	No Further Action
Status Date:	06/29/2011
Restricted Use:	NO
Funding:	School District
Latitude:	33.82
Longitude:	-117.13
APN:	NONE SPECIFIED
Past Use:	AGRICULTURAL - ORCHARD
Potential COC:	Under Investigation, DDE, DDT, Dioxin (as 2,3,7,8-TCDD TEQ, Endrin
Confirmed COC:	30007-NO, 30008-NO, 30009-NO, 30010-NO, Under Investigation UE
Potential Description: Alias Name:	404853
Alias Type:	Project Code (Site Code)
Alias Name:	60001396
Alias Type:	Envirostor ID Number
Completed Info:	
Completed Area Name:	PROJECT WIDE
Completed Sub Area Name: Completed Document Type:	Not reported Environmental Oversight Agreement
Completed Document Type.	Livitoninental Oversigni Agreement

Database(s)

EDR ID Number EPA ID Number

S110711853

## PROPOSED HIGH SCHOOL NO. 5 (Continued)

Completed Date:	03/15/2011
Comments:	EOA sent FedEx to District.
Completed Area Name:	PROJECT WIDE
Completed Sub Area Name:	Not reported
Completed Document Type:	Cost Recovery Closeout Memo
Completed Date:	08/13/2012
Comments:	DTSC mailed the close-out memo.
Completed Area Name:	PROJECT WIDE
Completed Sub Area Name:	Not reported
Completed Document Type:	Correspondence
Completed Date:	03/16/2011
Comments:	Not reported
Completed Area Name:	PROJECT WIDE
Completed Sub Area Name:	Not reported
Completed Document Type:	Preliminary Endangerment Assessment Tech Memo
Completed Date:	03/28/2011
Comments:	Not reported
Completed Area Name:	PROJECT WIDE
Completed Sub Area Name:	Not reported
Completed Document Type:	Preliminary Endangerment Assessment Report
Completed Date:	06/29/2011
Comments:	DTSC approved the PEA with a No Further Action determination.
Future Area Name:	Not reported
Future Sub Area Name:	Not reported
Future Document Type:	Not reported
Future Due Date:	Not reported
Schedule Area Name:	Not reported
Schedule Sub Area Name:	Not reported
Schedule Document Type:	Not reported
Schedule Due Date:	Not reported
Schedule Revised Date:	Not reported

#### Count: 9 records.

#### ORPHAN SUMMARY

City	EDR ID	Site Name	Site Address	Zip	Database(s)
LAKEVIEW	1023283864	EXPRESSWAY DAIRY	35500 RAMONA EXPRESSWAY	92567	FINDS
PERRIS	S113061040	EXPRESSWAY AUTOMOTIVE	145 B #4 EAST RAMONA EXPRESSWA	92571	HAZNET
PERRIS	S121663557	PERRIS RAMONA CENTER	700 FT E RAMONA EXPWY & PERRIS	92571	CIWQS
PERRIS	S121666542	RAMONA PROMENADE	NEC RAMONA EXPRESSWAY & EVANS	92571	CIWQS
PERRIS	S121699069	PERRIS VALLEY CLEANERS, PATEL ETAL	75 W NUEVO RD STE F & G	92571	DRYCLEANERS
PERRIS	S121022439	CARL'S JR. RAMONA EXPRESSWAY	RAMONA EXPRESSWAY	92571	NPDES
PERRIS	1023306298	VERIZON CALIFORNIA: RAMONA RSM	RAMONA EXPWY & AMP; N. PERRIS B	92571	FINDS
RIVERSIDE COUNTY	S107538378		EAGLE VLY METRO WATER DIST. PR		CDL
RIVERSIDE COUNTY	S107537442		@ RAMONA EXPRESSWAY & RIDER ST		CDL

To maintain currency of the following federal and state databases, EDR contacts the appropriate governmental agency on a monthly or quarterly basis, as required.

**Number of Days to Update:** Provides confirmation that EDR is reporting records that have been updated within 90 days from the date the government agency made the information available to the public.

### STANDARD ENVIRONMENTAL RECORDS

#### Federal NPL site list

#### NPL: National Priority List

National Priorities List (Superfund). The NPL is a subset of CERCLIS and identifies over 1,200 sites for priority cleanup under the Superfund Program. NPL sites may encompass relatively large areas. As such, EDR provides polygon coverage for over 1,000 NPL site boundaries produced by EPA's Environmental Photographic Interpretation Center (EPIC) and regional EPA offices.

Date of Government Version: 02/06/2019 Date Data Arrived at EDR: 02/15/2019 Date Made Active in Reports: 03/15/2019 Number of Days to Update: 28 Source: EPA Telephone: N/A Last EDR Contact: 03/14/2019 Next Scheduled EDR Contact: 04/15/2019 Data Release Frequency: Quarterly

NPL Site Boundaries

Sources:

EPA's Environmental Photographic Interpretation Center (EPIC) Telephone: 202-564-7333

EPA Region 1 Telephone 617-918-1143

EPA Region 3 Telephone 215-814-5418

EPA Region 4 Telephone 404-562-8033

EPA Region 5 Telephone 312-886-6686

EPA Region 10 Telephone 206-553-8665 EPA Region 6 Telephone: 214-655-6659

EPA Region 7 Telephone: 913-551-7247

EPA Region 8 Telephone: 303-312-6774

EPA Region 9 Telephone: 415-947-4246

#### Proposed NPL: Proposed National Priority List Sites

A site that has been proposed for listing on the National Priorities List through the issuance of a proposed rule in the Federal Register. EPA then accepts public comments on the site, responds to the comments, and places on the NPL those sites that continue to meet the requirements for listing.

Date of Government Version: 02/06/2019 Date Data Arrived at EDR: 02/15/2019 Date Made Active in Reports: 03/15/2019 Number of Days to Update: 28 Source: EPA Telephone: N/A Last EDR Contact: 03/14/2019 Next Scheduled EDR Contact: 04/15/2019 Data Release Frequency: Quarterly

NPL LIENS: Federal Superfund Liens

Federal Superfund Liens. Under the authority granted the USEPA by CERCLA of 1980, the USEPA has the authority to file liens against real property in order to recover remedial action expenditures or when the property owner received notification of potential liability. USEPA compiles a listing of filed notices of Superfund Liens.

Date of Government Version: 10/15/1991 Date Data Arrived at EDR: 02/02/1994 Date Made Active in Reports: 03/30/1994 Number of Days to Update: 56 Source: EPA Telephone: 202-564-4267 Last EDR Contact: 08/15/2011 Next Scheduled EDR Contact: 11/28/2011 Data Release Frequency: No Update Planned

### Federal Delisted NPL site list

Delisted NPL: National Priority List Deletions

The National Oil and Hazardous Substances Pollution Contingency Plan (NCP) establishes the criteria that the EPA uses to delete sites from the NPL. In accordance with 40 CFR 300.425.(e), sites may be deleted from the NPL where no further response is appropriate.

Date of Government Version: 02/06/2019 Date Data Arrived at EDR: 02/15/2019 Date Made Active in Reports: 03/15/2019 Number of Days to Update: 28 Source: EPA Telephone: N/A Last EDR Contact: 03/14/2019 Next Scheduled EDR Contact: 04/15/2019 Data Release Frequency: Quarterly

## Federal CERCLIS list

FEDERAL FACILITY: Federal Facility Site Information listing

A listing of National Priority List (NPL) and Base Realignment and Closure (BRAC) sites found in the Comprehensive Environmental Response, Compensation and Liability Information System (CERCLIS) Database where EPA Federal Facilities Restoration and Reuse Office is involved in cleanup activities.

Date of Government Version: 11/07/2016 Date Data Arrived at EDR: 01/05/2017 Date Made Active in Reports: 04/07/2017 Number of Days to Update: 92 Source: Environmental Protection Agency Telephone: 703-603-8704 Last EDR Contact: 01/04/2019 Next Scheduled EDR Contact: 04/15/2019 Data Release Frequency: Varies

#### SEMS: Superfund Enterprise Management System

SEMS (Superfund Enterprise Management System) tracks hazardous waste sites, potentially hazardous waste sites, and remedial activities performed in support of EPA's Superfund Program across the United States. The list was formerly know as CERCLIS, renamed to SEMS by the EPA in 2015. The list contains data on potentially hazardous waste sites that have been reported to the USEPA by states, municipalities, private companies and private persons, pursuant to Section 103 of the Comprehensive Environmental Response, Compensation, and Liability Act (CERCLA). This dataset also contains sites which are either proposed to or on the National Priorities List (NPL) and the sites which are in the screening and assessment phase for possible inclusion on the NPL.

Date of Government Version: 02/06/2019 Date Data Arrived at EDR: 02/15/2019 Date Made Active in Reports: 03/15/2019 Number of Days to Update: 28 Source: EPA Telephone: 800-424-9346 Last EDR Contact: 03/14/2019 Next Scheduled EDR Contact: 04/29/2019 Data Release Frequency: Quarterly

#### Federal CERCLIS NFRAP site list

SEMS-ARCHIVE: Superfund Enterprise Management System Archive

SEMS-ARCHIVE (Superfund Enterprise Management System Archive) tracks sites that have no further interest under the Federal Superfund Program based on available information. The list was formerly known as the CERCLIS-NFRAP, renamed to SEMS ARCHIVE by the EPA in 2015. EPA may perform a minimal level of assessment work at a site while it is archived if site conditions change and/or new information becomes available. Archived sites have been removed and archived from the inventory of SEMS sites. Archived status indicates that, to the best of EPA's knowledge, assessment at a site has been completed and that EPA has determined no further steps will be taken to list the site on the National Priorities List (NPL), unless information indicates this decision was not appropriate or other considerations require a recommendation for listing at a later time. The decision does not necessarily mean that there is no hazard associated with a given site; it only means that. based upon available information, the location is not judged to be potential NPL site.

Date of Government Version: 02/06/2019 Date Data Arrived at EDR: 02/15/2019 Date Made Active in Reports: 03/15/2019 Number of Days to Update: 28 Source: EPA Telephone: 800-424-9346 Last EDR Contact: 03/14/2019 Next Scheduled EDR Contact: 04/29/2019 Data Release Frequency: Quarterly

### Federal RCRA CORRACTS facilities list

CORRACTS: Corrective Action Report

CORRACTS identifies hazardous waste handlers with RCRA corrective action activity.

Date of Government Version: 03/01/2018	Source: EPA
Date Data Arrived at EDR: 03/28/2018	Telephone: 800-424-9346
Date Made Active in Reports: 06/22/2018	Last EDR Contact: 12/03/2018
Number of Days to Update: 86	Next Scheduled EDR Contact: 04/08/2019
	Data Release Frequency: Quarterly

## Federal RCRA non-CORRACTS TSD facilities list

RCRA-TSDF: RCRA - Treatment, Storage and Disposal

RCRAInfo is EPA's comprehensive information system, providing access to data supporting the Resource Conservation and Recovery Act (RCRA) of 1976 and the Hazardous and Solid Waste Amendments (HSWA) of 1984. The database includes selective information on sites which generate, transport, store, treat and/or dispose of hazardous waste as defined by the Resource Conservation and Recovery Act (RCRA). Transporters are individuals or entities that move hazardous waste from the generator offsite to a facility that can recycle, treat, store, or dispose of the waste. TSDFs treat, store, or dispose of the waste.

Date of Government Version: 03/01/2018 Date Data Arrived at EDR: 03/28/2018 Date Made Active in Reports: 06/22/2018 Number of Days to Update: 86 Source: Environmental Protection Agency Telephone: (415) 495-8895 Last EDR Contact: 12/03/2018 Next Scheduled EDR Contact: 04/08/2019 Data Release Frequency: Quarterly

#### Federal RCRA generators list

## RCRA-LQG: RCRA - Large Quantity Generators

RCRAInfo is EPA's comprehensive information system, providing access to data supporting the Resource Conservation and Recovery Act (RCRA) of 1976 and the Hazardous and Solid Waste Amendments (HSWA) of 1984. The database includes selective information on sites which generate, transport, store, treat and/or dispose of hazardous waste as defined by the Resource Conservation and Recovery Act (RCRA). Large quantity generators (LQGs) generate over 1,000 kilograms (kg) of hazardous waste, or over 1 kg of acutely hazardous waste per month.

Date of Government Version: 03/01/2018 Date Data Arrived at EDR: 03/28/2018 Date Made Active in Reports: 06/22/2018 Number of Days to Update: 86 Source: Environmental Protection Agency Telephone: (415) 495-8895 Last EDR Contact: 12/03/2018 Next Scheduled EDR Contact: 04/08/2019 Data Release Frequency: Quarterly

#### RCRA-SQG: RCRA - Small Quantity Generators

RCRAInfo is EPA's comprehensive information system, providing access to data supporting the Resource Conservation and Recovery Act (RCRA) of 1976 and the Hazardous and Solid Waste Amendments (HSWA) of 1984. The database includes selective information on sites which generate, transport, store, treat and/or dispose of hazardous waste as defined by the Resource Conservation and Recovery Act (RCRA). Small quantity generators (SQGs) generate between 100 kg and 1,000 kg of hazardous waste per month.

Date of Government Version: 03/01/2018 Date Data Arrived at EDR: 03/28/2018 Date Made Active in Reports: 06/22/2018 Number of Days to Update: 86 Source: Environmental Protection Agency Telephone: (415) 495-8895 Last EDR Contact: 12/03/2018 Next Scheduled EDR Contact: 04/08/2019 Data Release Frequency: Quarterly

### RCRA-CESQG: RCRA - Conditionally Exempt Small Quantity Generators

RCRAInfo is EPA's comprehensive information system, providing access to data supporting the Resource Conservation and Recovery Act (RCRA) of 1976 and the Hazardous and Solid Waste Amendments (HSWA) of 1984. The database includes selective information on sites which generate, transport, store, treat and/or dispose of hazardous waste as defined by the Resource Conservation and Recovery Act (RCRA). Conditionally exempt small quantity generators (CESQGs) generate less than 100 kg of hazardous waste, or less than 1 kg of acutely hazardous waste per month.

Date of Government Version: 03/01/2018Source: Environmental Protection AgencyDate Data Arrived at EDR: 03/28/2018Telephone: (415) 495-8895Date Made Active in Reports: 06/22/2018Last EDR Contact: 12/03/2018Number of Days to Update: 86Next Scheduled EDR Contact: 04/08/2019Data Release Frequency: Quarterly

#### Federal institutional controls / engineering controls registries

#### LUCIS: Land Use Control Information System

LUCIS contains records of land use control information pertaining to the former Navy Base Realignment and Closure properties.

Date of Government Version: 10/17/2018Source: Department of the NavyDate Data Arrived at EDR: 10/25/2018Telephone: 843-820-7326Date Made Active in Reports: 12/07/2018Last EDR Contact: 02/07/2019Number of Days to Update: 43Next Scheduled EDR Contact: 05/27/2019Data Release Frequency: Varies

## US ENG CONTROLS: Engineering Controls Sites List

A listing of sites with engineering controls in place. Engineering controls include various forms of caps, building foundations, liners, and treatment methods to create pathway elimination for regulated substances to enter environmental media or effect human health.

Date of Government Version: 01/31/2019	Source: Environmental Protection Agency
Date Data Arrived at EDR: 02/04/2019	Telephone: 703-603-0695
Date Made Active in Reports: 03/08/2019	Last EDR Contact: 02/04/2019
Number of Days to Update: 32	Next Scheduled EDR Contact: 06/10/2019
	Data Release Frequency: Varies

## US INST CONTROL: Sites with Institutional Controls

A listing of sites with institutional controls in place. Institutional controls include administrative measures, such as groundwater use restrictions, construction restrictions, property use restrictions, and post remediation care requirements intended to prevent exposure to contaminants remaining on site. Deed restrictions are generally required as part of the institutional controls.

Date of Government Version: 01/31/2019 Date Data Arrived at EDR: 02/04/2019 Date Made Active in Reports: 03/08/2019 Number of Days to Update: 32 Source: Environmental Protection Agency Telephone: 703-603-0695 Last EDR Contact: 02/04/2019 Next Scheduled EDR Contact: 06/10/2019 Data Release Frequency: Varies

#### Federal ERNS list

ERNS: Emergency Response Notification System

Emergency Response Notification System. ERNS records and stores information on reported releases of oil and hazardous substances.

Date of Government Version: 02/04/2019 Date Data Arrived at EDR: 02/08/2019 Date Made Active in Reports: 03/08/2019 Number of Days to Update: 28 Source: National Response Center, United States Coast Guard Telephone: 202-267-2180 Last EDR Contact: 02/08/2019 Next Scheduled EDR Contact: 04/08/2019 Data Release Frequency: Quarterly

## State- and tribal - equivalent NPL

#### **RESPONSE:** State Response Sites

Identifies confirmed release sites where DTSC is involved in remediation, either in a lead or oversight capacity. These confirmed release sites are generally high-priority and high potential risk.

Date of Government Version: 01/28/2019	Source: Department of Toxic Substances Control
Date Data Arrived at EDR: 01/29/2019	Telephone: 916-323-3400
Date Made Active in Reports: 03/05/2019	Last EDR Contact: 01/29/2019
Number of Days to Update: 35	Next Scheduled EDR Contact: 05/11/2019
	Data Release Frequency: Quarterly

#### State- and tribal - equivalent CERCLIS

#### ENVIROSTOR: EnviroStor Database

The Department of Toxic Substances Control's (DTSC's) Site Mitigation and Brownfields Reuse Program's (SMBRP's) EnviroStor database identifes sites that have known contamination or sites for which there may be reasons to investigate further. The database includes the following site types: Federal Superfund sites (National Priorities List (NPL)); State Response, including Military Facilities and State Superfund; Voluntary Cleanup; and School sites. EnviroStor provides similar information to the information that was available in CalSites, and provides additional site information, including, but not limited to, identification of formerly-contaminated properties that have been released for reuse, properties where environmental deed restrictions have been recorded to prevent inappropriate land uses, and risk characterization information that is used to assess potential impacts to public health and the environment at contaminated sites.

Date of Government Version: 01/28/2019 Date Data Arrived at EDR: 01/29/2019 Date Made Active in Reports: 03/05/2019 Number of Days to Update: 35 Source: Department of Toxic Substances Control Telephone: 916-323-3400 Last EDR Contact: 01/29/2019 Next Scheduled EDR Contact: 05/11/2019 Data Release Frequency: Quarterly

### State and tribal landfill and/or solid waste disposal site lists

#### SWF/LF (SWIS): Solid Waste Information System

Active, Closed and Inactive Landfills. SWF/LF records typically contain an inventory of solid waste disposal facilities or landfills. These may be active or i nactive facilities or open dumps that failed to meet RCRA Section 4004 criteria for solid waste landfills or disposal sites.

Date of Government Version: 02/11/2019 Date Data Arrived at EDR: 02/12/2019 Date Made Active in Reports: 03/05/2019 Number of Days to Update: 21 Source: Department of Resources Recycling and Recovery Telephone: 916-341-6320 Last EDR Contact: 02/12/2019 Next Scheduled EDR Contact: 05/27/2019 Data Release Frequency: Quarterly

#### State and tribal leaking storage tank lists

LUST REG 3: Leaking Underground Storage Tank Leaking Underground Storage Tank locations	Database . Monterey, San Benito, San Luis Obispo, Santa Barbara, Santa Cruz counties.
Date of Government Version: 05/19/2003 Date Data Arrived at EDR: 05/19/2003 Date Made Active in Reports: 06/02/2003 Number of Days to Update: 14	Source: California Regional Water Quality Control Board Central Coast Region (3) Telephone: 805-542-4786 Last EDR Contact: 07/18/2011 Next Scheduled EDR Contact: 10/31/2011 Data Release Frequency: No Update Planned
LUST REG 8: Leaking Underground Storage Tank California Regional Water Quality Control Boa to the State Water Resources Control Board's	ard Santa Ana Region (8). For more current information, please refer
Date of Government Version: 02/14/2005 Date Data Arrived at EDR: 02/15/2005 Date Made Active in Reports: 03/28/2005 Number of Days to Update: 41	Source: California Regional Water Quality Control Board Santa Ana Region (8) Telephone: 909-782-4496 Last EDR Contact: 08/15/2011 Next Scheduled EDR Contact: 11/28/2011 Data Release Frequency: Varies
LUST REG 7: Leaking Underground Storage Tank Leaking Underground Storage Tank locations	Case Listing . Imperial, Riverside, San Diego, Santa Barbara counties.
Date of Government Version: 02/26/2004 Date Data Arrived at EDR: 02/26/2004 Date Made Active in Reports: 03/24/2004 Number of Days to Update: 27	Source: California Regional Water Quality Control Board Colorado River Basin Region (7) Telephone: 760-776-8943 Last EDR Contact: 08/01/2011 Next Scheduled EDR Contact: 11/14/2011 Data Release Frequency: No Update Planned
LUST REG 6V: Leaking Underground Storage Tan Leaking Underground Storage Tank locations	k Case Listing . Inyo, Kern, Los Angeles, Mono, San Bernardino counties.
Date of Government Version: 06/07/2005 Date Data Arrived at EDR: 06/07/2005 Date Made Active in Reports: 06/29/2005 Number of Days to Update: 22	Source: California Regional Water Quality Control Board Victorville Branch Office (6) Telephone: 760-241-7365 Last EDR Contact: 09/12/2011 Next Scheduled EDR Contact: 12/26/2011 Data Release Frequency: No Update Planned
LUST REG 6L: Leaking Underground Storage Tan For more current information, please refer to t	k Case Listing he State Water Resources Control Board's LUST database.
Date of Government Version: 09/09/2003 Date Data Arrived at EDR: 09/10/2003 Date Made Active in Reports: 10/07/2003 Number of Days to Update: 27	Source: California Regional Water Quality Control Board Lahontan Region (6) Telephone: 530-542-5572 Last EDR Contact: 09/12/2011 Next Scheduled EDR Contact: 12/26/2011 Data Release Frequency: No Update Planned
Dorado, Fresno, Glenn, Kern, Kings, Lake, La	Database . Alameda, Alpine, Amador, Butte, Colusa, Contra Costa, Calveras, El Issen, Madera, Mariposa, Merced, Modoc, Napa, Nevada, Placer, Plumas, tanislaus, Sutter, Tehama, Tulare, Tuolumne, Yolo, Yuba counties.
Date of Government Version: 07/01/2008 Date Data Arrived at EDR: 07/22/2008 Date Made Active in Reports: 07/31/2008 Number of Days to Update: 9	Source: California Regional Water Quality Control Board Central Valley Region (5) Telephone: 916-464-4834 Last EDR Contact: 07/01/2011 Next Scheduled EDR Contact: 10/17/2011 Data Release Frequency: No Update Planned
LUST REG 4. Underground Storage Tank Leak Lis	

LUST REG 4: Underground Storage Tank Leak List

Los Angeles, Ventura counties. For more current information, please refer to the State Water Resources Control Board's LUST database.

Date of Government Version: 09/07/2004 Date Data Arrived at EDR: 09/07/2004 Date Made Active in Reports: 10/12/2004 Number of Days to Update: 35	Source: California Regional Water Quality Control Board Los Angeles Region (4) Telephone: 213-576-6710 Last EDR Contact: 09/06/2011 Next Scheduled EDR Contact: 12/19/2011 Data Release Frequency: No Update Planned
LUST REG 9: Leaking Underground Storage Tank Orange, Riverside, San Diego counties. For n Control Board's LUST database.	Report nore current information, please refer to the State Water Resources
Date of Government Version: 03/01/2001 Date Data Arrived at EDR: 04/23/2001 Date Made Active in Reports: 05/21/2001 Number of Days to Update: 28	Source: California Regional Water Quality Control Board San Diego Region (9) Telephone: 858-637-5595 Last EDR Contact: 09/26/2011 Next Scheduled EDR Contact: 01/09/2012 Data Release Frequency: No Update Planned
LUST REG 2: Fuel Leak List Leaking Underground Storage Tank locations Clara, Solano, Sonoma counties.	. Alameda, Contra Costa, Marin, Napa, San Francisco, San Mateo, Santa
Date of Government Version: 09/30/2004 Date Data Arrived at EDR: 10/20/2004 Date Made Active in Reports: 11/19/2004 Number of Days to Update: 30	Source: California Regional Water Quality Control Board San Francisco Bay Region (2) Telephone: 510-622-2433 Last EDR Contact: 09/19/2011 Next Scheduled EDR Contact: 01/02/2012 Data Release Frequency: Quarterly
LUST REG 1: Active Toxic Site Investigation Del Norte, Humboldt, Lake, Mendocino, Modo please refer to the State Water Resources Co	oc, Siskiyou, Sonoma, Trinity counties. For more current information, ontrol Board's LUST database.
Date of Government Version: 02/01/2001 Date Data Arrived at EDR: 02/28/2001 Date Made Active in Reports: 03/29/2001 Number of Days to Update: 29	Source: California Regional Water Quality Control Board North Coast (1) Telephone: 707-570-3769 Last EDR Contact: 08/01/2011 Next Scheduled EDR Contact: 11/14/2011 Data Release Frequency: No Update Planned
	EOTRACKER) Sites included in GeoTracker. GeoTracker is the Water Boards data management ntial to impact, water quality in California, with emphasis on groundwater.
Date of Government Version: 12/10/2018 Date Data Arrived at EDR: 12/11/2018 Date Made Active in Reports: 01/15/2019 Number of Days to Update: 35	Source: State Water Resources Control Board Telephone: see region list Last EDR Contact: 12/11/2018 Next Scheduled EDR Contact: 03/25/2019 Data Release Frequency: Quarterly
INDIAN LUST R9: Leaking Underground Storage LUSTs on Indian land in Arizona, California, N	
Date of Government Version: 04/10/2018 Date Data Arrived at EDR: 05/18/2018 Date Made Active in Reports: 07/20/2018 Number of Days to Update: 63	Source: Environmental Protection Agency Telephone: 415-972-3372 Last EDR Contact: 03/07/2019 Next Scheduled EDR Contact: 05/06/2019 Data Release Frequency: Varies
INDIAN LUST R10: Leaking Underground Storage LUSTs on Indian land in Alaska, Idaho, Orego	
Date of Government Version: 04/12/2018 Date Data Arrived at EDR: 05/18/2018 Date Made Active in Reports: 07/20/2018 Number of Days to Update: 63	Source: EPA Region 10 Telephone: 206-553-2857 Last EDR Contact: 03/07/2019 Next Scheduled EDR Contact: 05/06/2019 Data Release Frequency: Varies

INDIAN LUST R1: Leaking Underground Storage Tanks on Indian Land A listing of leaking underground storage tank locations on Indian Land.		
Date of Government Version: 04/13/2018 Date Data Arrived at EDR: 05/18/2018 Date Made Active in Reports: 07/20/2018 Number of Days to Update: 63	Source: EPA Region 1 Telephone: 617-918-1313 Last EDR Contact: 03/07/2019 Next Scheduled EDR Contact: 05/06/2019 Data Release Frequency: Varies	
INDIAN LUST R8: Leaking Underground Storage T LUSTs on Indian land in Colorado, Montana, N	anks on Indian Land Iorth Dakota, South Dakota, Utah and Wyoming.	
Date of Government Version: 04/25/2018 Date Data Arrived at EDR: 05/18/2018 Date Made Active in Reports: 07/20/2018 Number of Days to Update: 63	Source: EPA Region 8 Telephone: 303-312-6271 Last EDR Contact: 03/07/2019 Next Scheduled EDR Contact: 05/06/2019 Data Release Frequency: Varies	
INDIAN LUST R5: Leaking Underground Storage Takes Leaking underground storage tanks located on	anks on Indian Land I Indian Land in Michigan, Minnesota and Wisconsin.	
Date of Government Version: 04/12/2018 Date Data Arrived at EDR: 05/18/2018 Date Made Active in Reports: 07/20/2018 Number of Days to Update: 63	Source: EPA, Region 5 Telephone: 312-886-7439 Last EDR Contact: 03/07/2019 Next Scheduled EDR Contact: 05/06/2019 Data Release Frequency: Varies	
INDIAN LUST R4: Leaking Underground Storage Table LUSTs on Indian land in Florida, Mississippi ar		
Date of Government Version: 05/08/2018 Date Data Arrived at EDR: 05/18/2018 Date Made Active in Reports: 07/20/2018 Number of Days to Update: 63	Source: EPA Region 4 Telephone: 404-562-8677 Last EDR Contact: 03/05/2019 Next Scheduled EDR Contact: 05/06/2019 Data Release Frequency: Varies	
INDIAN LUST R6: Leaking Underground Storage T LUSTs on Indian land in New Mexico and Okla		
Date of Government Version: 04/01/2018 Date Data Arrived at EDR: 05/18/2018 Date Made Active in Reports: 07/20/2018 Number of Days to Update: 63	Source: EPA Region 6 Telephone: 214-665-6597 Last EDR Contact: 03/07/2019 Next Scheduled EDR Contact: 05/06/2019 Data Release Frequency: Varies	
INDIAN LUST R7: Leaking Underground Storage T LUSTs on Indian land in Iowa, Kansas, and Ne		
Date of Government Version: 04/24/2018 Date Data Arrived at EDR: 05/18/2018 Date Made Active in Reports: 07/20/2018 Number of Days to Update: 63	Source: EPA Region 7 Telephone: 913-551-7003 Last EDR Contact: 03/07/2019 Next Scheduled EDR Contact: 05/06/2019 Data Release Frequency: Varies	
and Cleanups [SLIC] sites) included in GeoTra	) Site Cleanups [SC] and formerly known as Spills, Leaks, Investigations, acker. GeoTracker is the Water Boards data management system for ct, water quality in California, with emphasis on groundwater.	
Date of Government Version: 12/10/2018 Date Data Arrived at EDR: 12/11/2018 Date Made Active in Reports: 01/15/2019 Number of Days to Update: 35	Source: State Water Resources Control Board Telephone: 866-480-1028 Last EDR Contact: 12/12/2018 Next Scheduled EDR Contact: 03/25/2019 Data Release Frequency: Varies	

SLIC REG 1: Active Toxic Site Investigations The SLIC (Spills, Leaks, Investigations and Cleanup) program is designed to protect and restore water quality from spills, leaks, and similar discharges.		
Date of Government Version: 04/03/2003 Date Data Arrived at EDR: 04/07/2003 Date Made Active in Reports: 04/25/2003 Number of Days to Update: 18	Source: California Regional Water Quality Control Board, North Coast Region (1) Telephone: 707-576-2220 Last EDR Contact: 08/01/2011 Next Scheduled EDR Contact: 11/14/2011 Data Release Frequency: No Update Planned	
SLIC REG 2: Spills, Leaks, Investigation & Cleanup Cost Recovery Listing The SLIC (Spills, Leaks, Investigations and Cleanup) program is designed to protect and restore water quality from spills, leaks, and similar discharges.		
Date of Government Version: 09/30/2004 Date Data Arrived at EDR: 10/20/2004 Date Made Active in Reports: 11/19/2004 Number of Days to Update: 30	Source: Regional Water Quality Control Board San Francisco Bay Region (2) Telephone: 510-286-0457 Last EDR Contact: 09/19/2011 Next Scheduled EDR Contact: 01/02/2012 Data Release Frequency: Quarterly	
SLIC REG 3: Spills, Leaks, Investigation & Clean The SLIC (Spills, Leaks, Investigations and C from spills, leaks, and similar discharges.	up Cost Recovery Listing Cleanup) program is designed to protect and restore water quality	
Date of Government Version: 05/18/2006 Date Data Arrived at EDR: 05/18/2006 Date Made Active in Reports: 06/15/2006 Number of Days to Update: 28	Source: California Regional Water Quality Control Board Central Coast Region (3) Telephone: 805-549-3147 Last EDR Contact: 07/18/2011 Next Scheduled EDR Contact: 10/31/2011 Data Release Frequency: Semi-Annually	
SLIC REG 4: Spills, Leaks, Investigation & Cleanup Cost Recovery Listing The SLIC (Spills, Leaks, Investigations and Cleanup) program is designed to protect and restore water quality from spills, leaks, and similar discharges.		
Date of Government Version: 11/17/2004 Date Data Arrived at EDR: 11/18/2004 Date Made Active in Reports: 01/04/2005 Number of Days to Update: 47	Source: Region Water Quality Control Board Los Angeles Region (4) Telephone: 213-576-6600 Last EDR Contact: 07/01/2011 Next Scheduled EDR Contact: 10/17/2011 Data Release Frequency: Varies	
SLIC REG 5: Spills, Leaks, Investigation & Clean The SLIC (Spills, Leaks, Investigations and C from spills, leaks, and similar discharges.	up Cost Recovery Listing Cleanup) program is designed to protect and restore water quality	
Date of Government Version: 04/01/2005 Date Data Arrived at EDR: 04/05/2005 Date Made Active in Reports: 04/21/2005 Number of Days to Update: 16	Source: Regional Water Quality Control Board Central Valley Region (5) Telephone: 916-464-3291 Last EDR Contact: 09/12/2011 Next Scheduled EDR Contact: 12/26/2011 Data Release Frequency: Semi-Annually	
SLIC REG 6V: Spills, Leaks, Investigation & Clea The SLIC (Spills, Leaks, Investigations and C from spills, leaks, and similar discharges.	nup Cost Recovery Listing Cleanup) program is designed to protect and restore water quality	
Date of Government Version: 05/24/2005 Date Data Arrived at EDR: 05/25/2005 Date Made Active in Reports: 06/16/2005 Number of Days to Update: 22	Source: Regional Water Quality Control Board, Victorville Branch Telephone: 619-241-6583 Last EDR Contact: 08/15/2011 Next Scheduled EDR Contact: 11/28/2011 Data Release Frequency: Semi-Annually	

Data Release Frequency: Semi-Annually

SLI	LIC REG 6L: SLIC Sites The SLIC (Spills, Leaks, Investigations and Cleanup) program is designed to protect and restore water quality from spills, leaks, and similar discharges.		
	Date of Government Version: 09/07/2004 Date Data Arrived at EDR: 09/07/2004 Date Made Active in Reports: 10/12/2004 Number of Days to Update: 35	Source: California Regional Water Quality Control Board, Lahontan Region Telephone: 530-542-5574 Last EDR Contact: 08/15/2011 Next Scheduled EDR Contact: 11/28/2011 Data Release Frequency: No Update Planned	
SLI	SLIC REG 7: SLIC List The SLIC (Spills, Leaks, Investigations and Cleanup) program is designed to protect and restore water quality from spills, leaks, and similar discharges.		
	Date of Government Version: 11/24/2004 Date Data Arrived at EDR: 11/29/2004 Date Made Active in Reports: 01/04/2005 Number of Days to Update: 36	Source: California Regional Quality Control Board, Colorado River Basin Region Telephone: 760-346-7491 Last EDR Contact: 08/01/2011 Next Scheduled EDR Contact: 11/14/2011 Data Release Frequency: No Update Planned	
SLI	SLIC REG 8: Spills, Leaks, Investigation & Cleanup Cost Recovery Listing The SLIC (Spills, Leaks, Investigations and Cleanup) program is designed to protect and restore water quality from spills, leaks, and similar discharges.		
	Date of Government Version: 04/03/2008 Date Data Arrived at EDR: 04/03/2008 Date Made Active in Reports: 04/14/2008 Number of Days to Update: 11	Source: California Region Water Quality Control Board Santa Ana Region (8) Telephone: 951-782-3298 Last EDR Contact: 09/12/2011 Next Scheduled EDR Contact: 12/26/2011 Data Release Frequency: Semi-Annually	
SLI	C REG 9: Spills, Leaks, Investigation & Cleanup The SLIC (Spills, Leaks, Investigations and Cle from spills, leaks, and similar discharges.	Cost Recovery Listing eanup) program is designed to protect and restore water quality	
	Date of Government Version: 09/10/2007 Date Data Arrived at EDR: 09/11/2007 Date Made Active in Reports: 09/28/2007 Number of Days to Update: 17	Source: California Regional Water Quality Control Board San Diego Region (9) Telephone: 858-467-2980 Last EDR Contact: 08/08/2011 Next Scheduled EDR Contact: 11/21/2011 Data Release Frequency: Annually	
Sta	te and tribal registered storage tank lists		
FEI	MA LIST: Underground Storage Tank Listing		

FEMA UST: Underground Storage Tank Listing A listing of all FEMA owned underground storage tanks.

Date of Government Version: 05/15/2017	Source: FEMA
Date Data Arrived at EDR: 05/30/2017	Telephone: 202-646-5797
Date Made Active in Reports: 10/13/2017	Last EDR Contact: 03/25/2019
Number of Days to Update: 136	Next Scheduled EDR Contact: 04/22/2019
	Data Release Frequency: Varies

## UST CLOSURE: Proposed Closure of Underground Storage Tank (UST) Cases

UST cases that are being considered for closure by either the State Water Resources Control Board or the Executive Director have been posted for a 60-day public comment period. UST Case Closures being proposed for consideration by the State Water Resources Control Board. These are primarily UST cases that meet closure criteria under the decisional framework in State Water Board Resolution No. 92-49 and other Board orders. UST Case Closures proposed for consideration by the Executive Director pursuant to State Water Board Resolution No. 2012-0061. These are cases that meet the criteria of the Low-Threat UST Case Closure Policy. UST Case Closure Review Denials and Approved Orders.

Date of Government Version: 12/10/2018 Date Data Arrived at EDR: 12/12/2018 Date Made Active in Reports: 01/16/2019 Number of Days to Update: 35	Source: State Water Resources Control Board Telephone: 916-327-7844 Last EDR Contact: 03/13/2019 Next Scheduled EDR Contact: 06/24/2019 Data Release Frequency: Varies	
UST: Active UST Facilities Active UST facilities gathered from the local r	egulatory agencies	
Date of Government Version: 12/10/2018 Date Data Arrived at EDR: 12/11/2018 Date Made Active in Reports: 01/15/2019 Number of Days to Update: 35	Source: SWRCB Telephone: 916-341-5851 Last EDR Contact: 12/11/2018 Next Scheduled EDR Contact: 03/25/2019 Data Release Frequency: Semi-Annually	
MILITARY UST SITES: Military UST Sites (GEOTRACKER) Military ust sites		
Date of Government Version: 12/10/2018 Date Data Arrived at EDR: 12/11/2018 Date Made Active in Reports: 01/15/2019 Number of Days to Update: 35	Source: State Water Resources Control Board Telephone: 866-480-1028 Last EDR Contact: 12/12/2018 Next Scheduled EDR Contact: 03/25/2019 Data Release Frequency: Varies	
AST: Aboveground Petroleum Storage Tank Facilities A listing of aboveground storage tank petroleum storage tank locations.		
Date of Government Version: 07/06/2016 Date Data Arrived at EDR: 07/12/2016 Date Made Active in Reports: 09/19/2016 Number of Days to Update: 69	Source: California Environmental Protection Agency Telephone: 916-327-5092 Last EDR Contact: 03/18/2019 Next Scheduled EDR Contact: 07/01/2019 Data Release Frequency: Quarterly	
INDIAN UST R1: Underground Storage Tanks on Indian Land The Indian Underground Storage Tank (UST) database provides information about underground storage tanks on Indian land in EPA Region 1 (Connecticut, Maine, Massachusetts, New Hampshire, Rhode Island, Vermont and ten Tribal Nations).		
Date of Government Version: 04/13/2018 Date Data Arrived at EDR: 05/18/2018 Date Made Active in Reports: 07/20/2018 Number of Days to Update: 63	Source: EPA, Region 1 Telephone: 617-918-1313 Last EDR Contact: 03/07/2019 Next Scheduled EDR Contact: 05/06/2019 Data Release Frequency: Varies	
INDIAN UST R4: Underground Storage Tanks on Indian Land The Indian Underground Storage Tank (UST) database provides information about underground storage tanks on Indiar land in EPA Region 4 (Alabama, Florida, Georgia, Kentucky, Mississippi, North Carolina, South Carolina, Tennessee and Tribal Nations)		

Date of Government Version: 05/08/2018 Date Data Arrived at EDR: 05/18/2018 Date Made Active in Reports: 07/20/2018 Number of Days to Update: 63 Source: EPA Region 4 Telephone: 404-562-9424 Last EDR Contact: 03/05/2019 Next Scheduled EDR Contact: 05/06/2019 Data Release Frequency: Varies

INDIAN UST R5: Underground Storage Tanks on Indian Land

The Indian Underground Storage Tank (UST) database provides information about underground storage tanks on Indian land in EPA Region 5 (Michigan, Minnesota and Wisconsin and Tribal Nations).

Date of Government Version: 04/12/2018		
Date Data Arrived at EDR: 05/18/2018		
Date Made Active in Reports: 07/20/2018		
Number of Days to Update: 63		

Source: EPA Region 5 Telephone: 312-886-6136 Last EDR Contact: 03/07/2019 Next Scheduled EDR Contact: 05/06/2019 Data Release Frequency: Varies

INDIAN UST R6: Underground Storage Tanks on Indian Land

The Indian Underground Storage Tank (UST) database provides information about underground storage tanks on Indian land in EPA Region 6 (Louisiana, Arkansas, Oklahoma, New Mexico, Texas and 65 Tribes).

Date of Government Version: 04/01/2018	Source:
Date Data Arrived at EDR: 05/18/2018	Telepho
Date Made Active in Reports: 07/20/2018	Last ED
Number of Days to Update: 63	Next Sc

Source: EPA Region 6 Telephone: 214-665-7591 Last EDR Contact: 03/07/2019 Next Scheduled EDR Contact: 05/06/2019 Data Release Frequency: Varies

INDIAN UST R7: Underground Storage Tanks on Indian Land

The Indian Underground Storage Tank (UST) database provides information about underground storage tanks on Indian land in EPA Region 7 (Iowa, Kansas, Missouri, Nebraska, and 9 Tribal Nations).

Date of Government Version: 04/24/2018	Source: EPA Region 7
Date Data Arrived at EDR: 05/18/2018	Telephone: 913-551-7003
Date Made Active in Reports: 07/20/2018	Last EDR Contact: 03/07/2019
Number of Days to Update: 63	Next Scheduled EDR Contact: 05/06/2019
	Data Release Frequency: Varies

## INDIAN UST R8: Underground Storage Tanks on Indian Land

The Indian Underground Storage Tank (UST) database provides information about underground storage tanks on Indian land in EPA Region 8 (Colorado, Montana, North Dakota, South Dakota, Utah, Wyoming and 27 Tribal Nations).

Date of Government Version: 04/25/2018 Date Data Arrived at EDR: 05/18/2018 Date Made Active in Reports: 07/20/2018 Number of Days to Update: 63 Source: EPA Region 8 Telephone: 303-312-6137 Last EDR Contact: 03/07/2019 Next Scheduled EDR Contact: 05/06/2019 Data Release Frequency: Varies

INDIAN UST R9: Underground Storage Tanks on Indian Land

The Indian Underground Storage Tank (UST) database provides information about underground storage tanks on Indian land in EPA Region 9 (Arizona, California, Hawaii, Nevada, the Pacific Islands, and Tribal Nations).

Date of Government Version: 04/10/2018	Source: EPA Region 9
Date Data Arrived at EDR: 05/18/2018	Telephone: 415-972-3368
Date Made Active in Reports: 07/20/2018	Last EDR Contact: 03/07/2019
Number of Days to Update: 63	Next Scheduled EDR Contact: 05/06/2019
	Data Release Frequency: Varies

## INDIAN UST R10: Underground Storage Tanks on Indian Land

The Indian Underground Storage Tank (UST) database provides information about underground storage tanks on Indian land in EPA Region 10 (Alaska, Idaho, Oregon, Washington, and Tribal Nations).

Date of Government Version: 04/12/2018		
Date Data Arrived at EDR: 05/18/2018		
Date Made Active in Reports: 07/20/2018		
Number of Days to Update: 63		

Source: EPA Region 10 Telephone: 206-553-2857 Last EDR Contact: 03/07/2019 Next Scheduled EDR Contact: 05/06/2019 Data Release Frequency: Varies

## State and tribal voluntary cleanup sites

INDIAN VCP R1: Voluntary Cleanup Priority Listing A listing of voluntary cleanup priority sites located on Indian Land located in Region 1.

Date of Government Version: 07/27/2015 Date Data Arrived at EDR: 09/29/2015 Date Made Active in Reports: 02/18/2016 Number of Days to Update: 142 Source: EPA, Region 1 Telephone: 617-918-1102 Last EDR Contact: 03/25/2019 Next Scheduled EDR Contact: 07/08/2019 Data Release Frequency: Varies

VCP: Voluntary Cleanup Program Properties

Contains low threat level properties with either confirmed or unconfirmed releases and the project proponents have request that DTSC oversee investigation and/or cleanup activities and have agreed to provide coverage for DTSC's costs.

Date of Government Version: 01/28/2019 Date Data Arrived at EDR: 01/29/2019 Date Made Active in Reports: 03/05/2019 Number of Days to Update: 35 Source: Department of Toxic Substances Control Telephone: 916-323-3400 Last EDR Contact: 01/29/2019 Next Scheduled EDR Contact: 05/11/2019 Data Release Frequency: Quarterly

INDIAN VCP R7: Voluntary Cleanup Priority Lisitng

A listing of voluntary cleanup priority sites located on Indian Land located in Region 7.

Date of Government Version: 03/20/2008	Source: EPA, Region 7
Date Data Arrived at EDR: 04/22/2008	Telephone: 913-551-7365
Date Made Active in Reports: 05/19/2008	Last EDR Contact: 04/20/2009
Number of Days to Update: 27	Next Scheduled EDR Contact: 07/20/2009
	Data Release Frequency: Varies

#### State and tribal Brownfields sites

BROWNFIELDS: Considered Brownfieds Sites Listing

A listing of sites the SWRCB considers to be Brownfields since these are sites have come to them through the MOA Process.

Date of Government Version: 12/20/2018 Date Data Arrived at EDR: 12/21/2018 Date Made Active in Reports: 02/28/2019 Number of Days to Update: 69 Source: State Water Resources Control Board Telephone: 916-323-7905 Last EDR Contact: 12/21/2018 Next Scheduled EDR Contact: 04/08/2019 Data Release Frequency: Quarterly

### ADDITIONAL ENVIRONMENTAL RECORDS

#### Local Brownfield lists

US BROWNFIELDS: A Listing of Brownfields Sites

Brownfields are real property, the expansion, redevelopment, or reuse of which may be complicated by the presence or potential presence of a hazardous substance, pollutant, or contaminant. Cleaning up and reinvesting in these properties takes development pressures off of undeveloped, open land, and both improves and protects the environment. Assessment, Cleanup and Redevelopment Exchange System (ACRES) stores information reported by EPA Brownfields grant recipients on brownfields properties assessed or cleaned up with grant funding as well as information on Targeted Brownfields Assessments performed by EPA Regions. A listing of ACRES Brownfield sites is obtained from Cleanups in My Community provides information on Brownfields properties for which information is reported back to EPA, as well as areas served by Brownfields grant programs.

Date of Government Version: 12/17/2018 Date Data Arrived at EDR: 12/18/2018 Date Made Active in Reports: 01/11/2019 Number of Days to Update: 24 Source: Environmental Protection Agency Telephone: 202-566-2777 Last EDR Contact: 03/19/2019 Next Scheduled EDR Contact: 07/01/2019 Data Release Frequency: Semi-Annually

Local Lists of Landfill / Solid Waste Disposal Sites

#### WMUDS/SWAT: Waste Management Unit Database

Number of Days to Update: 137

Waste Management Unit Database System. WMUDS is used by the State Water Resources Control Board staff and the Regional Water Quality Control Boards for program tracking and inventory of waste management units. WMUDS is composed of the following databases: Facility Information, Scheduled Inspections Information, Waste Management Unit Information, SWAT Program Information, SWAT Report Summary Information, SWAT Report Summary Data, Chapter 15 (formerly Subchapter 15) Information, Chapter 15 Monitoring Parameters, TPCA Program Information, RCRA Program Information, Closure Information, and Interested Parties Information.

Next Scheduled EDR Contact: 05/06/2019 Data Release Frequency: No Update Planned

		•
	Date of Government Version: 04/01/2000 Date Data Arrived at EDR: 04/10/2000 Date Made Active in Reports: 05/10/2000 Number of Days to Update: 30	Source: State Water Resources Control Board Telephone: 916-227-4448 Last EDR Contact: 01/28/2019 Next Scheduled EDR Contact: 05/11/2019 Data Release Frequency: No Update Planned
SWF	RCY: Recycler Database A listing of recycling facilities in California.	
	Date of Government Version: 12/10/2018 Date Data Arrived at EDR: 12/12/2018 Date Made Active in Reports: 01/15/2019 Number of Days to Update: 34	Source: Department of Conservation Telephone: 916-323-3836 Last EDR Contact: 03/13/2019 Next Scheduled EDR Contact: 06/24/2019 Data Release Frequency: Quarterly
HAU	LERS: Registered Waste Tire Haulers Listing A listing of registered waste tire haulers.	
	Date of Government Version: 09/26/2018 Date Data Arrived at EDR: 09/28/2018 Date Made Active in Reports: 11/01/2018 Number of Days to Update: 34	Source: Integrated Waste Management Board Telephone: 916-341-6422 Last EDR Contact: 02/12/2019 Next Scheduled EDR Contact: 05/27/2019 Data Release Frequency: Varies
INDIAN ODI: Report on the Status of Open Dumps on Indian Lands Location of open dumps on Indian land.		
	Date of Government Version: 12/31/1998 Date Data Arrived at EDR: 12/03/2007 Date Made Active in Reports: 01/24/2008 Number of Days to Update: 52	Source: Environmental Protection Agency Telephone: 703-308-8245 Last EDR Contact: 01/29/2019 Next Scheduled EDR Contact: 05/13/2019 Data Release Frequency: Varies
ODI: Open Dump Inventory An open dump is defined as a disposal facility that does not comply with one or more of the Part 257 or Par Subtitle D Criteria.		that does not comply with one or more of the Part 257 or Part 258
	Date of Government Version: 06/30/1985 Date Data Arrived at EDR: 08/09/2004 Date Made Active in Reports: 09/17/2004 Number of Days to Update: 39	Source: Environmental Protection Agency Telephone: 800-424-9346 Last EDR Contact: 06/09/2004 Next Scheduled EDR Contact: N/A Data Release Frequency: No Update Planned
DEBRIS REGION 9: Torres Martinez Reservation Illegal Dump Site Locations A listing of illegal dump sites location on the Torres Martinez Indian Reservation located in eastern Riverside County and northern Imperial County, California.		orres Martinez Indian Reservation located in eastern Riverside
	Date of Government Version: 01/12/2009 Date Data Arrived at EDR: 05/07/2009 Date Made Active in Reports: 09/21/2009	Source: EPA, Region 9 Telephone: 415-947-4219 Last EDR Contact: 01/17/2019

### IHS OPEN DUMPS: Open Dumps on Indian Land

A listing of all open dumps located on Indian Land in the United States.

Date of Government Version: 04/01/2014	Source: Department of Health & Human Serivces, Indian Health Service
Date Data Arrived at EDR: 08/06/2014	Telephone: 301-443-1452
Date Made Active in Reports: 01/29/2015	Last EDR Contact: 02/01/2019
Number of Days to Update: 176	Next Scheduled EDR Contact: 05/13/2019
	Data Release Frequency: Varies

## Local Lists of Hazardous waste / Contaminated Sites

US HIST CDL: National Clandestine Laboratory Register

A listing of clandestine drug lab locations that have been removed from the DEAs National Clandestine Laboratory Register.

Date of Government Version: 09/21/2018 Date Data Arrived at EDR: 09/21/2018 Date Made Active in Reports: 11/09/2018 Number of Days to Update: 49 Source: Drug Enforcement Administration Telephone: 202-307-1000 Last EDR Contact: 02/21/2019 Next Scheduled EDR Contact: 06/10/2019 Data Release Frequency: No Update Planned

### HIST CAL-SITES: Calsites Database

The Calsites database contains potential or confirmed hazardous substance release properties. In 1996, California EPA reevaluated and significantly reduced the number of sites in the Calsites database. No longer updated by the state agency. It has been replaced by ENVIROSTOR.

Date of Government Version: 08/08/2005 Date Data Arrived at EDR: 08/03/2006 Date Made Active in Reports: 08/24/2006 Number of Days to Update: 21 Source: Department of Toxic Substance Control Telephone: 916-323-3400 Last EDR Contact: 02/23/2009 Next Scheduled EDR Contact: 05/25/2009 Data Release Frequency: No Update Planned

### SCH: School Property Evaluation Program

This category contains proposed and existing school sites that are being evaluated by DTSC for possible hazardous materials contamination. In some cases, these properties may be listed in the CalSites category depending on the level of threat to public health and safety or the environment they pose.

Date of Government Version: 01/28/2019 Date Data Arrived at EDR: 01/29/2019 Date Made Active in Reports: 03/05/2019 Number of Days to Update: 35 Source: Department of Toxic Substances Control Telephone: 916-323-3400 Last EDR Contact: 01/29/2019 Next Scheduled EDR Contact: 05/11/2019 Data Release Frequency: Quarterly

## CDL: Clandestine Drug Labs

A listing of drug lab locations. Listing of a location in this database does not indicate that any illegal drug lab materials were or were not present there, and does not constitute a determination that the location either requires or does not require additional cleanup work.

Date of Government Version: 12/31/2017 Date Data Arrived at EDR: 06/12/2018 Date Made Active in Reports: 08/06/2018 Number of Days to Update: 55 Source: Department of Toxic Substances Control Telephone: 916-255-6504 Last EDR Contact: 01/25/2019 Next Scheduled EDR Contact: 04/22/2019 Data Release Frequency: Varies

#### CERS HAZ WASTE: CERS HAZ WASTE

List of sites in the California Environmental Protection Agency (CalEPA) Regulated Site Portal which fall under the Hazardous Chemical Management, Hazardous Waste Onsite Treatment, Household Hazardous Waste Collection, Hazardous Waste Generator, and RCRA LQ HW Generator programs.

Date of Government Version: 10/22/2018 Date Data Arrived at EDR: 10/23/2018 Date Made Active in Reports: 11/30/2018 Number of Days to Update: 38

Source: CalEPA Telephone: 916-323-2514 Last EDR Contact: 01/24/2019 Next Scheduled EDR Contact: 05/06/2019 Data Release Frequency: Quarterly

TOXIC PITS: Toxic Pits Cleanup Act Sites

Toxic PITS Cleanup Act Sites. TOXIC PITS identifies sites suspected of containing hazardous substances where cleanup has not yet been completed.

Date of Government Version: 07/01/1995 Date Data Arrived at EDR: 08/30/1995 Date Made Active in Reports: 09/26/1995 Number of Days to Update: 27

Source: State Water Resources Control Board Telephone: 916-227-4364 Last EDR Contact: 01/26/2009 Next Scheduled EDR Contact: 04/27/2009 Data Release Frequency: No Update Planned

US CDL: Clandestine Drug Labs

A listing of clandestine drug lab locations. The U.S. Department of Justice ("the Department") provides this web site as a public service. It contains addresses of some locations where law enforcement agencies reported they found chemicals or other items that indicated the presence of either clandestine drug laboratories or dumpsites. In most cases, the source of the entries is not the Department, and the Department has not verified the entry and does not guarantee its accuracy. Members of the public must verify the accuracy of all entries by, for example, contacting local law enforcement and local health departments.

Date of Government Version: 09/21/2018 Date Data Arrived at EDR: 09/21/2018 Date Made Active in Reports: 11/09/2018 Number of Days to Update: 49

Source: Drug Enforcement Administration Telephone: 202-307-1000 Last EDR Contact: 02/21/2019 Next Scheduled EDR Contact: 06/10/2019 Data Release Frequency: Quarterly

### Local Lists of Registered Storage Tanks

SWEEPS UST: SWEEPS UST Listing

Statewide Environmental Evaluation and Planning System. This underground storage tank listing was updated and maintained by a company contacted by the SWRCB in the early 1990's. The listing is no longer updated or maintained. The local agency is the contact for more information on a site on the SWEEPS list.

Date of Government Version: 06/01/1994 Date Data Arrived at EDR: 07/07/2005 Date Made Active in Reports: 08/11/2005 Number of Days to Update: 35

Source: State Water Resources Control Board Telephone: N/A Last EDR Contact: 06/03/2005 Next Scheduled EDR Contact: N/A Data Release Frequency: No Update Planned

UST MENDOCINO: Mendocino County UST Database

A listing of underground storage tank locations in Mendocino County.

Date of Government Version: 12/04/2018	Source: Department of Public Health
Date Data Arrived at EDR: 12/06/2018	Telephone: 707-463-4466
Date Made Active in Reports: 12/14/2018	Last EDR Contact: 02/21/2019
Number of Days to Update: 8	Next Scheduled EDR Contact: 06/10/2019
	Data Release Frequency: Annually

HIST UST: Hazardous Substance Storage Container Database

The Hazardous Substance Storage Container Database is a historical listing of UST sites. Refer to local/county source for current data.

Date of Government Version: 10/15/1990	Source: State Water Resources Control Board
Date Data Arrived at EDR: 01/25/1991	Telephone: 916-341-5851
Date Made Active in Reports: 02/12/1991	Last EDR Contact: 07/26/2001
Number of Days to Update: 18	Next Scheduled EDR Contact: N/A
	Data Release Frequency: No Update Planned

### SAN FRANCISCO AST: Aboveground Storage Tank Site Listing Aboveground storage tank sites

Date of Government Version: 09/11/2018	Source: San Francisco County Department of Public Health
Date Data Arrived at EDR: 09/12/2018	Telephone: 415-252-3896
Date Made Active in Reports: 10/11/2018	Last EDR Contact: 01/31/2019
Number of Days to Update: 29	Next Scheduled EDR Contact: 05/20/2019
	Data Release Frequency: Varies

CERS TANKS: California Environmental Reporting System (CERS) Tanks

List of sites in the California Environmental Protection Agency (CalEPA) Regulated Site Portal which fall under the Aboveground Petroleum Storage and Underground Storage Tank regulatory programs.

Date of Government Version: 10/22/2018 Date Data Arrived at EDR: 10/23/2018 Date Made Active in Reports: 11/30/2018 Number of Days to Update: 38 Source: California Environmental Protection Agency Telephone: 916-323-2514 Last EDR Contact: 01/24/2019 Next Scheduled EDR Contact: 05/06/2019 Data Release Frequency: Quarterly

## CA FID UST: Facility Inventory Database

The Facility Inventory Database (FID) contains a historical listing of active and inactive underground storage tank locations from the State Water Resource Control Board. Refer to local/county source for current data.

Date of Government Version: 10/31/1994	Source: California Environmental Protection Agency
Date Data Arrived at EDR: 09/05/1995	Telephone: 916-341-5851
Date Made Active in Reports: 09/29/1995	Last EDR Contact: 12/28/1998
Number of Days to Update: 24	Next Scheduled EDR Contact: N/A
	Data Release Frequency: No Update Planned

## Local Land Records

LIENS: Environmental Liens Listing

A listing of property locations with environmental liens for California where DTSC is a lien holder.

Date of Government Version: 11/29/2018	Source: Department of Toxic Substances Control
Date Data Arrived at EDR: 12/04/2018	Telephone: 916-323-3400
Date Made Active in Reports: 01/11/2019	Last EDR Contact: 02/27/2019
Number of Days to Update: 38	Next Scheduled EDR Contact: 06/17/2019
	Data Release Frequency: Varies

## LIENS 2: CERCLA Lien Information

A Federal CERCLA ('Superfund') lien can exist by operation of law at any site or property at which EPA has spent Superfund monies. These monies are spent to investigate and address releases and threatened releases of contamination. CERCLIS provides information as to the identity of these sites and properties.

Date of Government Version: 03/11/2019 Date Data Arrived at EDR: 03/14/2019 Date Made Active in Reports: 03/21/2019 Number of Days to Update: 7 Source: Environmental Protection Agency Telephone: 202-564-6023 Last EDR Contact: 03/14/2019 Next Scheduled EDR Contact: 05/06/2019 Data Release Frequency: Semi-Annually

DEED: Deed Restriction Listing

Site Mitigation and Brownfields Reuse Program Facility Sites with Deed Restrictions & Hazardous Waste Management Program Facility Sites with Deed / Land Use Restriction. The DTSC Site Mitigation and Brownfields Reuse Program (SMBRP) list includes sites cleaned up under the program's oversight and generally does not include current or former hazardous waste facilities that required a hazardous waste facility permit. The list represents deed restrictions that are active. Some sites have multiple deed restrictions. The DTSC Hazardous Waste Management Program (HWMP) has developed a list of current or former hazardous waste facilities that have a recorded land use restriction at the local county recorder's office. The land use restrictions on this list were required by the DTSC HWMP as a result of the presence of hazardous substances that remain on site after the facility (or part of the facility) has been closed or cleaned up. The types of land use restriction include deed notice, deed restriction, or a land use restriction that binds current and future owners.

Date of Government Version: 12/03/2018 Date Data Arrived at EDR: 12/05/2018 Date Made Active in Reports: 01/11/2019 Number of Days to Update: 37 Source: DTSC and SWRCB Telephone: 916-323-3400 Last EDR Contact: 03/05/2019 Next Scheduled EDR Contact: 06/17/2019 Data Release Frequency: Semi-Annually

## **Records of Emergency Release Reports**

HMIRS: Hazardous Materials Information Reporting System Hazardous Materials Incident Report System. HMIRS contains hazardous material spill incidents reported to DOT.

Date of Government Version: 02/08/2019	Source: U.S. Department of Transportation
Date Data Arrived at EDR: 02/08/2019	Telephone: 202-366-4555
Date Made Active in Reports: 03/21/2019	Last EDR Contact: 02/08/2019
Number of Days to Update: 41	Next Scheduled EDR Contact: 04/08/2019
	Data Release Frequency: Quarterly

### CHMIRS: California Hazardous Material Incident Report System

California Hazardous Material Incident Reporting System. CHMIRS contains information on reported hazardous material incidents (accidental releases or spills).

Date of Government Version: 10/24/2018	Source: Office of Emergency Services
Date Data Arrived at EDR: 01/24/2019	Telephone: 916-845-8400
Date Made Active in Reports: 03/05/2019	Last EDR Contact: 01/24/2019
Number of Days to Update: 40	Next Scheduled EDR Contact: 05/06/2019
	Data Release Frequency: Semi-Annually

## LDS: Land Disposal Sites Listing (GEOTRACKER)

Land Disposal sites (Landfills) included in GeoTracker. GeoTracker is the Water Boards data management system for sites that impact, or have the potential to impact, water quality in California, with emphasis on groundwater.

Date of Government Version: 12/10/2018 Date Data Arrived at EDR: 12/11/2018 Date Made Active in Reports: 01/15/2019 Number of Days to Update: 35

Source: State Water Quality Control Board Telephone: 866-480-1028 Last EDR Contact: 12/12/2018 Next Scheduled EDR Contact: 03/25/2019 Data Release Frequency: Quarterly

#### MCS: Military Cleanup Sites Listing (GEOTRACKER)

Military sites (consisting of: Military UST sites; Military Privatized sites; and Military Cleanup sites [formerly known as DoD non UST]) included in GeoTracker. GeoTracker is the Water Boards data management system for sites that impact, or have the potential to impact, water quality in California, with emphasis on groundwater.

Date of Government Version: 12/10/2018 Date Data Arrived at EDR: 12/11/2018 Date Made Active in Reports: 01/15/2019 Number of Days to Update: 35 Source: State Water Resources Control Board Telephone: 866-480-1028 Last EDR Contact: 12/12/2018 Next Scheduled EDR Contact: 03/25/2019 Data Release Frequency: Quarterly

#### SPILLS 90: SPILLS90 data from FirstSearch

Spills 90 includes those spill and release records available exclusively from FirstSearch databases. Typically, they may include chemical, oil and/or hazardous substance spills recorded after 1990. Duplicate records that are already included in EDR incident and release records are not included in Spills 90.

Date of Government Version: 06/06/2012Source: FirstSearchDate Data Arrived at EDR: 01/03/2013Telephone: N/ADate Made Active in Reports: 02/22/2013Last EDR Contact: 01/03/2013Number of Days to Update: 50Next Scheduled EDR Contact: N/AData Release Frequency: No Update Planned

#### Other Ascertainable Records

#### RCRA NonGen / NLR: RCRA - Non Generators / No Longer Regulated

RCRAInfo is EPA's comprehensive information system, providing access to data supporting the Resource Conservation and Recovery Act (RCRA) of 1976 and the Hazardous and Solid Waste Amendments (HSWA) of 1984. The database includes selective information on sites which generate, transport, store, treat and/or dispose of hazardous waste as defined by the Resource Conservation and Recovery Act (RCRA). Non-Generators do not presently generate hazardous waste.

Date of Government Version: 03/01/2018 Date Data Arrived at EDR: 03/28/2018 Date Made Active in Reports: 06/22/2018 Number of Days to Update: 86 Source: Environmental Protection Agency Telephone: (415) 495-8895 Last EDR Contact: 12/03/2018 Next Scheduled EDR Contact: 04/08/2019 Data Release Frequency: Quarterly

### FUDS: Formerly Used Defense Sites

The listing includes locations of Formerly Used Defense Sites properties where the US Army Corps of Engineers is actively working or will take necessary cleanup actions.

Date of Government Version: 01/31/2015 Date Data Arrived at EDR: 07/08/2015 Date Made Active in Reports: 10/13/2015 Number of Days to Update: 97 Source: U.S. Army Corps of Engineers Telephone: 202-528-4285 Last EDR Contact: 03/20/2019 Next Scheduled EDR Contact: 06/03/2019 Data Release Frequency: Varies

## DOD: Department of Defense Sites

This data set consists of federally owned or administered lands, administered by the Department of Defense, that have any area equal to or greater than 640 acres of the United States, Puerto Rico, and the U.S. Virgin Islands.

Date of Government Version: 12/31/2005	
Date Data Arrived at EDR: 11/10/2006	
Date Made Active in Reports: 01/11/2007	
Number of Days to Update: 62	

Source: USGS Telephone: 888-275-8747 Last EDR Contact: 01/11/2019 Next Scheduled EDR Contact: 04/22/2019 Data Release Frequency: Semi-Annually

## FEDLAND: Federal and Indian Lands

Federally and Indian administrated lands of the United States. Lands included are administrated by: Army Corps of Engineers, Bureau of Reclamation, National Wild and Scenic River, National Wildlife Refuge, Public Domain Land, Wilderness, Wilderness Study Area, Wildlife Management Area, Bureau of Indian Affairs, Bureau of Land Management, Department of Justice, Forest Service, Fish and Wildlife Service, National Park Service.

Date of Government Version: 12/31/2005	
Date Data Arrived at EDR: 02/06/2006	
Date Made Active in Reports: 01/11/2007	
Number of Days to Update: 339	

Source: U.S. Geological Survey Telephone: 888-275-8747 Last EDR Contact: 01/11/2019 Next Scheduled EDR Contact: 04/22/2019 Data Release Frequency: N/A

### SCRD DRYCLEANERS: State Coalition for Remediation of Drycleaners Listing

The State Coalition for Remediation of Drycleaners was established in 1998, with support from the U.S. EPA Office of Superfund Remediation and Technology Innovation. It is comprised of representatives of states with established drycleaner remediation programs. Currently the member states are Alabama, Connecticut, Florida, Illinois, Kansas, Minnesota, Missouri, North Carolina, Oregon, South Carolina, Tennessee, Texas, and Wisconsin.

Date of Government Version: 01/01/2017 Date Data Arrived at EDR: 02/03/2017 Date Made Active in Reports: 04/07/2017 Number of Days to Update: 63 Source: Environmental Protection Agency Telephone: 615-532-8599 Last EDR Contact: 02/15/2019 Next Scheduled EDR Contact: 05/27/2019 Data Release Frequency: Varies

US FIN ASSUR: Financial Assurance Information

All owners and operators of facilities that treat, store, or dispose of hazardous waste are required to provide proof that they will have sufficient funds to pay for the clean up, closure, and post-closure care of their facilities.

Date of Government Version: 01/31/2019 Date Data Arrived at EDR: 02/04/2019 Date Made Active in Reports: 03/08/2019 Number of Days to Update: 32 Source: Environmental Protection Agency Telephone: 202-566-1917 Last EDR Contact: 02/04/2019 Next Scheduled EDR Contact: 04/08/2019 Data Release Frequency: Quarterly

### EPA WATCH LIST: EPA WATCH LIST

EPA maintains a "Watch List" to facilitate dialogue between EPA, state and local environmental agencies on enforcement matters relating to facilities with alleged violations identified as either significant or high priority. Being on the Watch List does not mean that the facility has actually violated the law only that an investigation by EPA or a state or local environmental agency has led those organizations to allege that an unproven violation has in fact occurred. Being on the Watch List does not represent a higher level of concern regarding the alleged violations that were detected, but instead indicates cases requiring additional dialogue between EPA, state and local agencies - primarily because of the length of time the alleged violation has gone unaddressed or unresolved.

Date of Government Version: 08/30/2013 Date Data Arrived at EDR: 03/21/2014 Date Made Active in Reports: 06/17/2014 Number of Days to Update: 88 Source: Environmental Protection Agency Telephone: 617-520-3000 Last EDR Contact: 02/08/2019 Next Scheduled EDR Contact: 05/20/2019 Data Release Frequency: Quarterly

### 2020 COR ACTION: 2020 Corrective Action Program List

The EPA has set ambitious goals for the RCRA Corrective Action program by creating the 2020 Corrective Action Universe. This RCRA cleanup baseline includes facilities expected to need corrective action. The 2020 universe contains a wide variety of sites. Some properties are heavily contaminated while others were contaminated but have since been cleaned up. Still others have not been fully investigated yet, and may require little or no remediation. Inclusion in the 2020 Universe does not necessarily imply failure on the part of a facility to meet its RCRA obligations.

Date of Government Version: 09/30/2017 Date Data Arrived at EDR: 05/08/2018 Date Made Active in Reports: 07/20/2018 Number of Days to Update: 73 Source: Environmental Protection Agency Telephone: 703-308-4044 Last EDR Contact: 02/08/2019 Next Scheduled EDR Contact: 05/20/2019 Data Release Frequency: Varies

### TSCA: Toxic Substances Control Act

Toxic Substances Control Act. TSCA identifies manufacturers and importers of chemical substances included on the TSCA Chemical Substance Inventory list. It includes data on the production volume of these substances by plant site.

Date of Government Version: 12/31/2016 Date Data Arrived at EDR: 06/21/2017 Date Made Active in Reports: 01/05/2018 Number of Days to Update: 198 Source: EPA Telephone: 202-260-5521 Last EDR Contact: 03/22/2019 Next Scheduled EDR Contact: 07/01/2019 Data Release Frequency: Every 4 Years

TRIS: Toxic Chemical Release Inventory System

Toxic Release Inventory System. TRIS identifies facilities which release toxic chemicals to the air, water and land in reportable quantities under SARA Title III Section 313.

Date of Government Version: 12/31/2016 Date Data Arrived at EDR: 01/10/2018 Date Made Active in Reports: 01/12/2018 Number of Days to Update: 2 Source: EPA Telephone: 202-566-0250 Last EDR Contact: 02/20/2019 Next Scheduled EDR Contact: 06/03/2019 Data Release Frequency: Annually

SSTS: Section 7 Tracking Systems

Section 7 of the Federal Insecticide, Fungicide and Rodenticide Act, as amended (92 Stat. 829) requires all registered pesticide-producing establishments to submit a report to the Environmental Protection Agency by March 1st each year. Each establishment must report the types and amounts of pesticides, active ingredients and devices being produced, and those having been produced and sold or distributed in the past year.

Date of Government Version: 12/31/2009 Date Data Arrived at EDR: 12/10/2010 Date Made Active in Reports: 02/25/2011 Number of Days to Update: 77

Source: EPA Telephone: 202-564-4203 Last EDR Contact: 03/25/2019 Next Scheduled EDR Contact: 05/06/2019 Data Release Frequency: Annually

#### ROD: Records Of Decision

Record of Decision. ROD documents mandate a permanent remedy at an NPL (Superfund) site containing technical and health information to aid in the cleanup.

Date of Government Version: 12/12/2018	Source: EPA
Date Data Arrived at EDR: 12/28/2018	Telephone: 703-416-022
Date Made Active in Reports: 01/11/2019	Last EDR Contact: 03/14
Number of Days to Update: 14	Next Scheduled EDR Co

Source: EPA Telephone: 703-416-0223 Last EDR Contact: 03/14/2019 Next Scheduled EDR Contact: 06/17/2019 Data Release Frequency: Annually

#### RMP: Risk Management Plans

When Congress passed the Clean Air Act Amendments of 1990, it required EPA to publish regulations and guidance for chemical accident prevention at facilities using extremely hazardous substances. The Risk Management Program Rule (RMP Rule) was written to implement Section 112(r) of these amendments. The rule, which built upon existing industry codes and standards, requires companies of all sizes that use certain flammable and toxic substances to develop a Risk Management Program, which includes a(n): Hazard assessment that details the potential effects of an accidental release, an accident history of the last five years, and an evaluation of worst-case and alternative accidental releases; Prevention program that includes safety precautions and maintenance, monitoring, and employee training measures; and Emergency response program that spells out emergency health care, employee training measures and procedures for informing the public and response agencies (e.g the fire department) should an accident occur.

Date of Government Version: 02/01/2019 Date Data Arrived at EDR: 02/14/2019 Date Made Active in Reports: 03/21/2019 Number of Days to Update: 35 Source: Environmental Protection Agency Telephone: 202-564-8600 Last EDR Contact: 01/22/2019 Next Scheduled EDR Contact: 05/06/2019 Data Release Frequency: Varies

#### RAATS: RCRA Administrative Action Tracking System

RCRA Administration Action Tracking System. RAATS contains records based on enforcement actions issued under RCRA pertaining to major violators and includes administrative and civil actions brought by the EPA. For administration actions after September 30, 1995, data entry in the RAATS database was discontinued. EPA will retain a copy of the database for historical records. It was necessary to terminate RAATS because a decrease in agency resources made it impossible to continue to update the information contained in the database.

Date of Government Version: 04/17/1995 Date Data Arrived at EDR: 07/03/1995 Date Made Active in Reports: 08/07/1995 Number of Days to Update: 35 Source: EPA Telephone: 202-564-4104 Last EDR Contact: 06/02/2008 Next Scheduled EDR Contact: 09/01/2008 Data Release Frequency: No Update Planned

PRP: Potentially Responsible Parties A listing of verified Potentially Responsible Pa	rties	
Date of Government Version: 08/13/2018 Date Data Arrived at EDR: 10/04/2018 Date Made Active in Reports: 11/09/2018 Number of Days to Update: 36	Source: EPA Telephone: 202-564-6023 Last EDR Contact: 03/14/2019 Next Scheduled EDR Contact: 05/20/2019 Data Release Frequency: Quarterly	
PADS: PCB Activity Database System PCB Activity Database. PADS Identifies gener of PCB's who are required to notify the EPA of	ators, transporters, commercial storers and/or brokers and disposers f such activities.	
Date of Government Version: 09/14/2018 Date Data Arrived at EDR: 10/11/2018 Date Made Active in Reports: 12/07/2018 Number of Days to Update: 57	Source: EPA Telephone: 202-566-0500 Last EDR Contact: 01/11/2019 Next Scheduled EDR Contact: 04/22/2019 Data Release Frequency: Annually	
	m (ICIS) supports the information needs of the national enforcement e needs of the National Pollutant Discharge Elimination System (NPDES)	
Date of Government Version: 11/18/2016 Date Data Arrived at EDR: 11/23/2016 Date Made Active in Reports: 02/10/2017 Number of Days to Update: 79	Source: Environmental Protection Agency Telephone: 202-564-2501 Last EDR Contact: 01/07/2019 Next Scheduled EDR Contact: 04/22/2019 Data Release Frequency: Quarterly	
FTTS tracks administrative cases and pesticid	deral Insecticide, Fungicide, & Rodenticide Act)/TSCA (Toxic Substances Control Act) e enforcement actions and compliance activities related to FIFRA, Community Right-to-Know Act). To maintain currency, EDR contacts the	
Date of Government Version: 04/09/2009 Date Data Arrived at EDR: 04/16/2009 Date Made Active in Reports: 05/11/2009 Number of Days to Update: 25	Source: EPA/Office of Prevention, Pesticides and Toxic Substances Telephone: 202-566-1667 Last EDR Contact: 08/18/2017 Next Scheduled EDR Contact: 12/04/2017 Data Release Frequency: Quarterly	
FTTS INSP: FIFRA/ TSCA Tracking System - FIFRA (Federal Insecticide, Fungicide, & Rodenticide Act)/TSCA (Toxic Substances Control Act) A listing of FIFRA/TSCA Tracking System (FTTS) inspections and enforcements.		
Date of Government Version: 04/09/2009 Date Data Arrived at EDR: 04/16/2009 Date Made Active in Reports: 05/11/2009 Number of Days to Update: 25	Source: EPA Telephone: 202-566-1667 Last EDR Contact: 08/18/2017 Next Scheduled EDR Contact: 12/04/2017 Data Release Frequency: Quarterly	
	y Commission and contains a list of approximately 8,100 sites which h are subject to NRC licensing requirements. To maintain currency,	
Date of Government Version: 08/30/2016 Date Data Arrived at EDR: 09/08/2016 Date Made Active in Reports: 10/21/2016 Number of Days to Update: 43	Source: Nuclear Regulatory Commission Telephone: 301-415-7169 Last EDR Contact: 01/22/2019 Next Scheduled EDR Contact: 05/06/2019 Data Release Frequency: Quarterly	

#### COAL ASH DOE: Steam-Electric Plant Operation Data A listing of power plants that store ash in surface ponds.

Date of Government Version: 12/31/2005	Source: Department of Energy
Date Data Arrived at EDR: 08/07/2009	Telephone: 202-586-8719
Date Made Active in Reports: 10/22/2009	Last EDR Contact: 03/07/2019
Number of Days to Update: 76	Next Scheduled EDR Contact: 06/17/2019 Data Release Frequency: Varies

COAL ASH EPA: Coal Combustion Residues Surface Impoundments List A listing of coal combustion residues surface impoundments with high hazard potential ratings.

Source: Environmental Protection Agency Telephone: N/A Last EDR Contact: 03/05/2019 Next Scheduled EDR Contact: 06/17/2019 Data Release Frequency: Varies
Data Release Frequency: Varies

#### PCB TRANSFORMER: PCB Transformer Registration Database

The database of PCB transformer registrations that includes all PCB registration submittals.

Date of Government Version: 05/24/2017	Source: Environmental Protection Agency
Date Data Arrived at EDR: 11/30/2017	Telephone: 202-566-0517
Date Made Active in Reports: 12/15/2017	Last EDR Contact: 01/25/2019
Number of Days to Update: 15	Next Scheduled EDR Contact: 05/06/2019
	Data Release Frequency: Varies

#### **RADINFO:** Radiation Information Database

The Radiation Information Database (RADINFO) contains information about facilities that are regulated by U.S. Environmental Protection Agency (EPA) regulations for radiation and radioactivity.

Date of Government Version: 01/02/2019 Date Data Arrived at EDR: 01/03/2019 Date Made Active in Reports: 03/15/2019 Number of Days to Update: 71

Source: Environmental Protection Agency Telephone: 202-343-9775 Last EDR Contact: 01/03/2019 Next Scheduled EDR Contact: 04/15/2019 Data Release Frequency: Quarterly

### HIST FTTS: FIFRA/TSCA Tracking System Administrative Case Listing

A complete administrative case listing from the FIFRA/TSCA Tracking System (FTTS) for all ten EPA regions. The information was obtained from the National Compliance Database (NCDB). NCDB supports the implementation of FIFRA (Federal Insecticide, Fungicide, and Rodenticide Act) and TSCA (Toxic Substances Control Act). Some EPA regions are now closing out records. Because of that, and the fact that some EPA regions are not providing EPA Headquarters with updated records, it was decided to create a HIST FTTS database. It included records that may not be included in the newer FTTS database updates. This database is no longer updated.

Date of Government Version: 10/19/2006	Source: Environmental Protection Agency
Date Data Arrived at EDR: 03/01/2007	Telephone: 202-564-2501
Date Made Active in Reports: 04/10/2007	Last EDR Contact: 12/17/2007
Number of Days to Update: 40	Next Scheduled EDR Contact: 03/17/2008
	Data Release Frequency: No Update Planned

#### HIST FTTS INSP: FIFRA/TSCA Tracking System Inspection & Enforcement Case Listing

A complete inspection and enforcement case listing from the FIFRA/TSCA Tracking System (FTTS) for all ten EPA regions. The information was obtained from the National Compliance Database (NCDB). NCDB supports the implementation of FIFRA (Federal Insecticide, Fungicide, and Rodenticide Act) and TSCA (Toxic Substances Control Act). Some EPA regions are now closing out records. Because of that, and the fact that some EPA regions are not providing EPA Headquarters with updated records, it was decided to create a HIST FTTS database. It included records that may not be included in the newer FTTS database updates. This database is no longer updated.

Date Data Arriv Date Made Act	ment Version: 10/19/2006 /ed at EDR: 03/01/2007 ive in Reports: 04/10/2007 /s to Update: 40	Source: Environmental Protection Agency Telephone: 202-564-2501 Last EDR Contact: 12/17/2008 Next Scheduled EDR Contact: 03/17/2008 Data Release Frequency: No Update Planned
DOT OPS: Incident Department of		e Safety Incident and Accident data.
Date Data Arriv Date Made Act	ment Version: 12/03/2018 ved at EDR: 01/29/2019 ive in Reports: 03/21/2019 rs to Update: 51	Source: Department of Transporation, Office of Pipeline Safety Telephone: 202-366-4595 Last EDR Contact: 01/29/2019 Next Scheduled EDR Contact: 05/11/2019 Data Release Frequency: Quarterly
Major legal set		s ibility and standards for cleanup at NPL (Superfund) sites. Released ter settlement by parties to litigation matters.
Date Data Arriv Date Made Act	ment Version: 12/31/2018 ved at EDR: 02/11/2019 ive in Reports: 03/21/2019 vs to Update: 38	Source: Department of Justice, Consent Decree Library Telephone: Varies Last EDR Contact: 01/07/2019 Next Scheduled EDR Contact: 04/22/2019 Data Release Frequency: Varies
BRS: Biennial Reporting System The Biennial Reporting System is a national system administered by the EPA that collects data on the generation and management of hazardous waste. BRS captures detailed data from two groups: Large Quantity Generators (LQG) and Treatment, Storage, and Disposal Facilities.		
Date Data Arriv Date Made Act	ment Version: 12/31/2015 ved at EDR: 02/22/2017 ive in Reports: 09/28/2017 rs to Update: 218	Source: EPA/NTIS Telephone: 800-424-9346 Last EDR Contact: 02/13/2019 Next Scheduled EDR Contact: 06/03/2019 Data Release Frequency: Biennially
INDIAN RESERV: In This map layer than 640 acres	portrays Indian administered la	nds of the United States that have any area equal to or greater
Date Data Arriv Date Made Act	ment Version: 12/31/2014 ved at EDR: 07/14/2015 ive in Reports: 01/10/2017 vs to Update: 546	Source: USGS Telephone: 202-208-3710 Last EDR Contact: 01/07/2019 Next Scheduled EDR Contact: 04/22/2019 Data Release Frequency: Semi-Annually
FUSRAP: Formerly Utilized Sites Remedial Action Program DOE established the Formerly Utilized Sites Remedial Action Program (FUSRAP) in 1974 to remediate sites where radioactive contamination remained from Manhattan Project and early U.S. Atomic Energy Commission (AEC) operations.		
Date Data Arriv	ment Version: 08/08/2017 ved at EDR: 09/11/2018 ive in Reports: 09/14/2018 rs to Update: 3	Source: Department of Energy Telephone: 202-586-3559 Last EDR Contact: 01/31/2019 Next Scheduled EDR Contact: 05/20/2019 Data Release Frequency: Varies
UMTRA: Uranium M	-	for federal government use in national defense programs. When the mills

Uranium ore was mined by private companies for federal government use in national defense programs. When the mills shut down, large piles of the sand-like material (mill tailings) remain after uranium has been extracted from the ore. Levels of human exposure to radioactive materials from the piles are low; however, in some cases tailings were used as construction materials before the potential health hazards of the tailings were recognized.

Date of Government Version: 06/23/2017 Date Data Arrived at EDR: 10/11/2017 Date Made Active in Reports: 11/03/2017 Number of Days to Update: 23	Source: Department of Energy Telephone: 505-845-0011 Last EDR Contact: 02/22/2019 Next Scheduled EDR Contact: 06/03/2019 Data Release Frequency: Varies
LEAD SMELTER 1: Lead Smelter Sites A listing of former lead smelter site locations.	
Date of Government Version: 03/11/2019 Date Data Arrived at EDR: 03/14/2019 Date Made Active in Reports: 03/21/2019 Number of Days to Update: 7	Source: Environmental Protection Agency Telephone: 703-603-8787 Last EDR Contact: 03/14/2019 Next Scheduled EDR Contact: 04/15/2019 Data Release Frequency: Varies
	re secondary lead smelting was done from 1931and 1964. These sites estion or inhalation of contaminated soil or dust
Date of Government Version: 04/05/2001 Date Data Arrived at EDR: 10/27/2010 Date Made Active in Reports: 12/02/2010 Number of Days to Update: 36	Source: American Journal of Public Health Telephone: 703-305-6451 Last EDR Contact: 12/02/2009 Next Scheduled EDR Contact: N/A Data Release Frequency: No Update Planned
on air pollution point sources regulated by the information comes from source reports by vari steel mills, factories, and universities, and pro-	Bystem Facility Subsystem (AFS) nformation Retrieval System (AIRS). AFS contains compliance data U.S. EPA and/or state and local air regulatory agencies. This ious stationary sources of air pollution, such as electric power plants, vides information about the air pollutants they produce. Action, al level plant data. It is used to track emissions and compliance
Date of Government Version: 10/12/2016 Date Data Arrived at EDR: 10/26/2016 Date Made Active in Reports: 02/03/2017 Number of Days to Update: 100	Source: EPA Telephone: 202-564-2496 Last EDR Contact: 09/26/2017 Next Scheduled EDR Contact: 01/08/2018 Data Release Frequency: Annually
US AIRS MINOR: Air Facility System Data A listing of minor source facilities.	
Date of Government Version: 10/12/2016 Date Data Arrived at EDR: 10/26/2016 Date Made Active in Reports: 02/03/2017 Number of Days to Update: 100	Source: EPA Telephone: 202-564-2496 Last EDR Contact: 09/26/2017 Next Scheduled EDR Contact: 01/08/2018 Data Release Frequency: Annually
US MINES: Mines Master Index File Contains all mine identification numbers issue violation information.	d for mines active or opened since 1971. The data also includes
Date of Government Version: 08/01/2018 Date Data Arrived at EDR: 08/29/2018 Date Made Active in Reports: 10/05/2018 Number of Days to Update: 37	Source: Department of Labor, Mine Safety and Health Administration Telephone: 303-231-5959 Last EDR Contact: 02/27/2019 Next Scheduled EDR Contact: 06/10/2019 Data Release Frequency: Semi-Annually
	Database Listing mines are facilities that extract ferrous metals, such as iron

ore or molybdenum) and nonferrous (Nonferrous metal mines are facilities that extract nonferrous metals, such as gold, silver, copper, zinc, and lead) metal mines in the United States.

Date of Government Version: 12/05/2005 Date Data Arrived at EDR: 02/29/2008 Date Made Active in Reports: 04/18/2008 Number of Days to Update: 49 Source: USGS Telephone: 703-648-7709 Last EDR Contact: 03/01/2019 Next Scheduled EDR Contact: 06/10/2019 Data Release Frequency: Varies

# US MINES 3: Active Mines & Mineral Plants Database Listing

Active Mines and Mineral Processing Plant operations for commodities monitored by the Minerals Information Team of the USGS.

Date of Government Version: 04/14/2011 Date Data Arrived at EDR: 06/08/2011 Date Made Active in Reports: 09/13/2011 Number of Days to Update: 97 Source: USGS Telephone: 703-648-7709 Last EDR Contact: 03/01/2019 Next Scheduled EDR Contact: 06/10/2019 Data Release Frequency: Varies

### ABANDONED MINES: Abandoned Mines

An inventory of land and water impacted by past mining (primarily coal mining) is maintained by OSMRE to provide information needed to implement the Surface Mining Control and Reclamation Act of 1977 (SMCRA). The inventory contains information on the location, type, and extent of AML impacts, as well as, information on the cost associated with the reclamation of those problems. The inventory is based upon field surveys by State, Tribal, and OSMRE program officials. It is dynamic to the extent that it is modified as new problems are identified and existing problems are reclaimed.

Date of Government Version: 09/10/2018 Date Data Arrived at EDR: 09/11/2018 Date Made Active in Reports: 09/14/2018 Number of Days to Update: 3 Source: Department of Interior Telephone: 202-208-2609 Last EDR Contact: 03/21/2019 Next Scheduled EDR Contact: 06/24/2019 Data Release Frequency: Quarterly

### FINDS: Facility Index System/Facility Registry System

Facility Index System. FINDS contains both facility information and 'pointers' to other sources that contain more detail. EDR includes the following FINDS databases in this report: PCS (Permit Compliance System), AIRS (Aerometric Information Retrieval System), DOCKET (Enforcement Docket used to manage and track information on civil judicial enforcement cases for all environmental statutes), FURS (Federal Underground Injection Control), C-DOCKET (Criminal Docket System used to track criminal enforcement actions for all environmental statutes), FFIS (Federal Facilities Information System), STATE (State Environmental Laws and Statutes), and PADS (PCB Activity Data System).

Date of Government Version: 02/15/2019	Source: EPA
Date Data Arrived at EDR: 03/05/2019	Telephone: (415) 947-8000
Date Made Active in Reports: 03/15/2019	Last EDR Contact: 03/05/2019
Number of Days to Update: 10	Next Scheduled EDR Contact: 06/17/2019
	Data Release Frequency: Quarterly

#### UXO: Unexploded Ordnance Sites

A listing of unexploded ordnance site locations

Date of Government Version: 09/30/2017	Source: Department of Defense
Date Data Arrived at EDR: 06/19/2018	Telephone: 703-704-1564
Date Made Active in Reports: 09/14/2018	Last EDR Contact: 01/14/2019
Number of Days to Update: 87	Next Scheduled EDR Contact: 04/29/2019
	Data Release Frequency: Varies

### DOCKET HWC: Hazardous Waste Compliance Docket Listing

A complete list of the Federal Agency Hazardous Waste Compliance Docket Facilities.

Date of Government Version: 05/31/2018Source: EnviroDate Data Arrived at EDR: 07/26/2018Telephone: 20Date Made Active in Reports: 10/05/2018Last EDR ContNumber of Days to Update: 71Next Scheduler

Source: Environmental Protection Agency Telephone: 202-564-0527 Last EDR Contact: 03/01/2019 Next Scheduled EDR Contact: 06/10/2019 Data Release Frequency: Varies

ECHO provides integrated compliance and e	nforcement information for about 800,000 regulated facilities nationwide
Date of Government Version: 09/02/2018 Date Data Arrived at EDR: 09/05/2018 Date Made Active in Reports: 09/14/2018 Number of Days to Update: 9	Source: Environmental Protection Agency Telephone: 202-564-2280 Last EDR Contact: 03/05/2019 Next Scheduled EDR Contact: 06/17/2019 Data Release Frequency: Quarterly
FUELS PROGRAM: EPA Fuels Program Register This listing includes facilities that are register Programs. All companies now are required to	ed under the Part 80 (Code of Federal Regulations) EPA Fuels
Date of Government Version: 08/22/2018 Date Data Arrived at EDR: 08/22/2018 Date Made Active in Reports: 10/05/2018 Number of Days to Update: 44	Source: EPA Telephone: 800-385-6164 Last EDR Contact: 02/21/2019 Next Scheduled EDR Contact: 06/03/2019 Data Release Frequency: Quarterly
CA BOND EXP. PLAN: Bond Expenditure Plan Department of Health Services developed a s Hazardous Substance Cleanup Bond Act fun	site-specific expenditure plan as the basis for an appropriation of ds. It is not updated.
Date of Government Version: 01/01/1989 Date Data Arrived at EDR: 07/27/1994 Date Made Active in Reports: 08/02/1994 Number of Days to Update: 6	Source: Department of Health Services Telephone: 916-255-2118 Last EDR Contact: 05/31/1994 Next Scheduled EDR Contact: N/A Data Release Frequency: No Update Planned
CORTESE: "Cortese" Hazardous Waste & Substa The sites for the list are designated by the St Board (SWF/LS), and the Department of Tox	ate Water Resource Control Board (LUST), the Integrated Waste
Date of Government Version: 12/20/2018 Date Data Arrived at EDR: 12/21/2018 Date Made Active in Reports: 02/28/2019 Number of Days to Update: 69	Source: CAL EPA/Office of Emergency Information Telephone: 916-323-3400 Last EDR Contact: 12/21/2018 Next Scheduled EDR Contact: 04/08/2019 Data Release Frequency: Quarterly
CUPA LIVERMORE-PLEASANTON: CUPA Facili list of facilities associated with the various CL	
Date of Government Version: 08/28/2018 Date Data Arrived at EDR: 08/30/2018 Date Made Active in Reports: 11/01/2018 Number of Days to Update: 63	Source: Livermore-Pleasanton Fire Department Telephone: 925-454-2361 Last EDR Contact: 02/26/2019 Next Scheduled EDR Contact: 05/27/2019 Data Release Frequency: Varies
CUPA SAN FRANCISCO CO: CUPA Facility Listin Cupa facilities	ng
Date of Government Version: 09/11/2018 Date Data Arrived at EDR: 09/12/2018 Date Made Active in Reports: 09/19/2018 Number of Days to Update: 7	Source: San Francisco County Department of Environmental Health Telephone: 415-252-3896 Last EDR Contact: 01/31/2019 Next Scheduled EDR Contact: 05/20/2019 Data Release Frequency: Varies

A listing of dry cleaners in the South Coast Air Quality Management District

Date of Government Version: 10/04/2018 Date Data Arrived at EDR: 10/05/2018 Date Made Active in Reports: 11/01/2018 Number of Days to Update: 27	Source: South Coast Air Quality Management District Telephone: 909-396-3211 Last EDR Contact: 03/22/2019 Next Scheduled EDR Contact: 06/10/2019 Data Release Frequency: Varies	
power laundries, family and commercial; garm	EPA ID numbers. These are facilities with certain SIC codes: nent pressing and cleaner's agents; linen supply; coin-operated laundries ; carpet and upholster cleaning; industrial launderers; laundry and	
Date of Government Version: 12/13/2018 Date Data Arrived at EDR: 01/17/2019 Date Made Active in Reports: 03/05/2019 Number of Days to Update: 47	Source: Department of Toxic Substance Control Telephone: 916-327-4498 Last EDR Contact: 02/27/2019 Next Scheduled EDR Contact: 06/17/2019 Data Release Frequency: Annually	
DRYCLEAN AVAQMD: Antelope Valley Air Quality A listing of dry cleaners in the Antelope Valley		
Date of Government Version: 11/13/2018 Date Data Arrived at EDR: 12/04/2018 Date Made Active in Reports: 01/15/2019 Number of Days to Update: 42	Source: Antelope Valley Air Quality Management District Telephone: 661-723-8070 Last EDR Contact: 02/27/2019 Next Scheduled EDR Contact: 06/17/2019 Data Release Frequency: Varies	
EMI: Emissions Inventory Data Toxics and criteria pollutant emissions data co	ollected by the ARB and local air pollution agencies.	
Date of Government Version: 12/31/2017 Date Data Arrived at EDR: 06/20/2018 Date Made Active in Reports: 08/06/2018 Number of Days to Update: 47	Source: California Air Resources Board Telephone: 916-322-2990 Last EDR Contact: 03/22/2019 Next Scheduled EDR Contact: 07/01/2019 Data Release Frequency: Varies	
ENF: Enforcement Action Listing A listing of Water Board Enforcement Actions. Formal is everything except Oral/Verbal Communication, Notice of Violation, Expedited Payment Letter, and Staff Enforcement Letter.		
Date of Government Version: 11/01/2018 Date Data Arrived at EDR: 11/02/2018 Date Made Active in Reports: 12/13/2018 Number of Days to Update: 41	Source: State Water Resoruces Control Board Telephone: 916-445-9379 Last EDR Contact: 03/18/2019 Next Scheduled EDR Contact: 05/06/2019 Data Release Frequency: Varies	
Financial Assurance 1: Financial Assurance Inform Financial Assurance information	nation Listing	
Date of Government Version: 01/10/2019 Date Data Arrived at EDR: 01/23/2019 Date Made Active in Reports: 03/05/2019 Number of Days to Update: 41	Source: Department of Toxic Substances Control Telephone: 916-255-3628 Last EDR Contact: 01/17/2019 Next Scheduled EDR Contact: 05/06/2019 Data Release Frequency: Varies	

Financial Assurance 2: Financial Assurance Information Listing

A listing of financial assurance information for solid waste facilities. Financial assurance is intended to ensure that resources are available to pay for the cost of closure, post-closure care, and corrective measures if the owner or operator of a regulated facility is unable or unwilling to pay.

Date of Government Version: 02/15/2019 Date Data Arrived at EDR: 02/19/2019 Date Made Active in Reports: 03/05/2019 Number of Days to Update: 14 Source: California Integrated Waste Management Board Telephone: 916-341-6066 Last EDR Contact: 02/11/2019 Next Scheduled EDR Contact: 05/27/2019 Data Release Frequency: Varies

HAZNET: Facility and Manifest Data

Facility and Manifest Data. The data is extracted from the copies of hazardous waste manifests received each year by the DTSC. The annual volume of manifests is typically 700,000 - 1,000,000 annually, representing approximately 350,000 - 500,000 shipments. Data are from the manifests submitted without correction, and therefore many contain some invalid values for data elements such as generator ID, TSD ID, waste category, and disposal method. This database begins with calendar year 1993.

Date of Government Version: 12/31/2017 Date Data Arrived at EDR: 10/10/2018 Date Made Active in Reports: 11/16/2018 Number of Days to Update: 37 Source: California Environmental Protection Agency Telephone: 916-255-1136 Last EDR Contact: 01/07/2019 Next Scheduled EDR Contact: 04/22/2019 Data Release Frequency: Annually

# HIST CORTESE: Hazardous Waste & Substance Site List

The sites for the list are designated by the State Water Resource Control Board [LUST], the Integrated Waste Board [SWF/LS], and the Department of Toxic Substances Control [CALSITES]. This listing is no longer updated by the state agency.

Date of Government Version: 04/01/2001 Date Data Arrived at EDR: 01/22/2009 Date Made Active in Reports: 04/08/2009 Number of Days to Update: 76 Source: Department of Toxic Substances Control Telephone: 916-323-3400 Last EDR Contact: 01/22/2009 Next Scheduled EDR Contact: N/A Data Release Frequency: No Update Planned

#### HWP: EnviroStor Permitted Facilities Listing

Detailed information on permitted hazardous waste facilities and corrective action ("cleanups") tracked in EnviroStor.

Date of Government Version: 02/19/2019	Source: Department of Toxic Substances Control
Date Data Arrived at EDR: 02/20/2019	Telephone: 916-323-3400
Date Made Active in Reports: 03/05/2019	Last EDR Contact: 02/20/2019
Number of Days to Update: 13	Next Scheduled EDR Contact: 06/03/2019
	Data Release Frequency: Quarterly

#### HWT: Registered Hazardous Waste Transporter Database

A listing of hazardous waste transporters. In California, unless specifically exempted, it is unlawful for any person to transport hazardous wastes unless the person holds a valid registration issued by DTSC. A hazardous waste transporter registration is valid for one year and is assigned a unique registration number.

Date of Government Version: 01/07/2019	Source: Department of Toxic Substances Control
Date Data Arrived at EDR: 01/08/2019	Telephone: 916-440-7145
Date Made Active in Reports: 03/05/2019	Last EDR Contact: 01/08/2019
Number of Days to Update: 56	Next Scheduled EDR Contact: 04/22/2019
	Data Release Frequency: Quarterly

#### MINES: Mines Site Location Listing

A listing of mine site locations from the Office of Mine Reclamation.

Date of Government Version: 12/10/2018	Source: Department of Conservation
Date Data Arrived at EDR: 12/12/2018	Telephone: 916-322-1080
Date Made Active in Reports: 01/15/2019	Last EDR Contact: 12/12/2018
Number of Days to Update: 34	Next Scheduled EDR Contact: 03/25/2019
	Data Release Frequency: Quarterly

#### MWMP: Medical Waste Management Program Listing

The Medical Waste Management Program (MWMP) ensures the proper handling and disposal of medical waste by permitting and inspecting medical waste Offsite Treatment Facilities (PDF) and Transfer Stations (PDF) throughout the state. MWMP also oversees all Medical Waste Transporters.

Date of Government Version: 11/09/2018	Source: Department of Public Health
Date Data Arrived at EDR: 12/05/2018	Telephone: 916-558-1784
Date Made Active in Reports: 01/11/2019	Last EDR Contact: 03/05/2019
Number of Days to Update: 37	Next Scheduled EDR Contact: 06/17/2019
	Data Release Frequency: Varies

#### NPDES: NPDES Permits Listing A listing of NPDES permits, including stormwater.

Date of Government Version: 02/11/2019Source: State Water Resources Control BoardDate Data Arrived at EDR: 02/12/2019Telephone: 916-445-9379Date Made Active in Reports: 03/07/2019Last EDR Contact: 02/12/2019Number of Days to Update: 23Next Scheduled EDR Contact: 05/27/2019Data Release Frequency: Quarterly

### PEST LIC: Pesticide Regulation Licenses Listing

A listing of licenses and certificates issued by the Department of Pesticide Regulation. The DPR issues licenses and/or certificates to: Persons and businesses that apply or sell pesticides; Pest control dealers and brokers; Persons who advise on agricultural pesticide applications.

Date of Government Version: 12/03/2018 Date Data Arrived at EDR: 12/05/2018 Date Made Active in Reports: 01/11/2019 Number of Days to Update: 37	Source: Department of Pesticide Regulation Telephone: 916-445-4038 Last EDR Contact: 03/05/2019 Next Scheduled EDR Contact: 06/17/2019 Data Release Frequency: Quarterly
PROC: Certified Processors Database A listing of certified processors.	
Date of Government Version: 12/10/2018 Date Data Arrived at EDR: 12/12/2018	Source: Department of Conservation Telephone: 916-323-3836

#### NOTIFY 65: Proposition 65 Records

Number of Days to Update: 34

Listings of all Proposition 65 incidents reported to counties by the State Water Resources Control Board and the Regional Water Quality Control Board. This database is no longer updated by the reporting agency.

Last EDR Contact: 03/13/2019

Data Release Frequency: Quarterly

Next Scheduled EDR Contact: 06/24/2019

Date of Government Version: 09/19/2018 Date Data Arrived at EDR: 09/20/2018 Date Made Active in Reports: 10/19/2018 Number of Days to Update: 29

Date Made Active in Reports: 01/15/2019

Source: State Water Resources Control Board Telephone: 916-445-3846 Last EDR Contact: 03/18/2019 Next Scheduled EDR Contact: 07/01/2019 Data Release Frequency: No Update Planned

### UIC: UIC Listing

A listing of wells identified as underground injection wells, in the California Oil and Gas Wells database.

Date of Government Version: 04/27/2018	Source: Deaprtment of Conservation
Date Data Arrived at EDR: 06/13/2018	Telephone: 916-445-2408
Date Made Active in Reports: 07/17/2018	Last EDR Contact: 03/13/2019
Number of Days to Update: 34	Next Scheduled EDR Contact: 06/24/2019 Data Release Frequency: Varies

UIC GEO: Underground Injection Control Sites (GEOTRACKER) Underground control injection sites

Date of Government Version: 12/10/2018 Date Data Arrived at EDR: 12/11/2018 Date Made Active in Reports: 01/15/2019 Number of Days to Update: 35 Source: State Water Resource Control Board Telephone: 866-480-1028 Last EDR Contact: 12/12/2018 Next Scheduled EDR Contact: 03/25/2019 Data Release Frequency: Varies

### WASTEWATER PITS: Oil Wastewater Pits Listing

Water officials discovered that oil producers have been dumping chemical-laden wastewater into hundreds of unlined pits that are operating without proper permits. Inspections completed by the Central Valley Regional Water Quality Control Board revealed the existence of previously unidentified waste sites. The water boards review found that more than one-third of the region's active disposal pits are operating without permission.

Date of Government Version: 05/08/2018Source: RWQCB, Central Valley RegionDate Data Arrived at EDR: 07/11/2018Telephone: 559-445-5577Date Made Active in Reports: 09/13/2018Last EDR Contact: 01/11/2019Number of Days to Update: 64Next Scheduled EDR Contact: 04/22/2019Data Release Frequency: Varies

#### WDS: Waste Discharge System

Sites which have been issued waste discharge requirements.

Date of Government Version: 06/19/2007	Source: State Water Resources Control Board
Date Data Arrived at EDR: 06/20/2007	Telephone: 916-341-5227
Date Made Active in Reports: 06/29/2007	Last EDR Contact: 02/13/2019
Number of Days to Update: 9	Next Scheduled EDR Contact: 06/03/2019
	Data Release Frequency: Quarterly

MILITARY PRIV SITES: Military Privatized Sites (GEOTRACKER) Military privatized sites

Date of Government Version: 12/10/2018 Date Data Arrived at EDR: 12/11/2018 Date Made Active in Reports: 01/15/2019 Number of Days to Update: 35 Source: State Water Resources Control Board Telephone: 866-480-1028 Last EDR Contact: 12/12/2018 Next Scheduled EDR Contact: 03/25/2019 Data Release Frequency: Varies

### PROJECT: Project Sites (GEOTRACKER) Projects sites

Date of Government Version: 12/10/2018 Date Data Arrived at EDR: 12/11/2018 Date Made Active in Reports: 01/15/2019 Number of Days to Update: 35 Source: State Water Resources Control Board Telephone: 866-480-1028 Last EDR Contact: 12/12/2018 Next Scheduled EDR Contact: 03/25/2019 Data Release Frequency: Varies

### WDR: Waste Discharge Requirements Listing

In general, the Waste Discharge Requirements (WDRs) Program (sometimes also referred to as the "Non Chapter 15 (Non 15) Program") regulates point discharges that are exempt pursuant to Subsection 20090 of Title 27 and not subject to the Federal Water Pollution Control Act. Exemptions from Title 27 may be granted for nine categories of discharges (e.g., sewage, wastewater, etc.) that meet, and continue to meet, the preconditions listed for each specific exemption. The scope of the WDRs Program also includes the discharge of wastes classified as inert, pursuant to section 20230 of Title 27.

Date of Government Version: 12/10/2018 Date Data Arrived at EDR: 12/12/2018 Date Made Active in Reports: 01/18/2019 Number of Days to Update: 37 Source: State Water Resources Control Board Telephone: 916-341-5810 Last EDR Contact: 03/13/2019 Next Scheduled EDR Contact: 06/24/2019 Data Release Frequency: Quarterly

#### CIWQS: California Integrated Water Quality System

The California Integrated Water Quality System (CIWQS) is a computer system used by the State and Regional Water Quality Control Boards to track information about places of environmental interest, manage permits and other orders, track inspections, and manage violations and enforcement activities.

Date of Government Version: 12/03/2018	Source: State Water Resources Control Board
Date Data Arrived at EDR: 12/04/2018	Telephone: 866-794-4977
Date Made Active in Reports: 01/11/2019	Last EDR Contact: 03/05/2019
Number of Days to Update: 38	Next Scheduled EDR Contact: 06/17/2019
	Data Release Frequency: Varies

#### CERS: CalEPA Regulated Site Portal Data

The CalEPA Regulated Site Portal database combines data about environmentally regulated sites and facilities in California into a single database. It combines data from a variety of state and federal databases, and provides an overview of regulated activities across the spectrum of environmental programs for any given location in California. These activities include hazardous materials and waste, state and federal cleanups, impacted ground and surface waters, and toxic materials

Date of Government Version: 10/22/2018 Date Data Arrived at EDR: 10/23/2018 Date Made Active in Reports: 11/30/2018 Number of Days to Update: 38

Source: California Environmental Protection Agency Telephone: 916-323-2514 Last EDR Contact: 01/24/2019 Next Scheduled EDR Contact: 05/06/2019 Data Release Frequency: Varies

WIP: Well Investigation Program Case List

Well Investigation Program case in the San Gabriel and San Fernando Valley area.

Date of Government Version: 07/03/2009	Source: Los Angeles Water Quality Control Board
Date Data Arrived at EDR: 07/21/2009	Telephone: 213-576-6726
Date Made Active in Reports: 08/03/2009	Last EDR Contact: 03/25/2019
Number of Days to Update: 13	Next Scheduled EDR Contact: 07/08/2019
	Data Release Frequency: Varies

NON-CASE INFO: Non-Case Information Sites (GEOTRACKER) Non-Case Information sites

Date of Government Version: 12/10/2018	Source: State Water Resources Control Board
Date Data Arrived at EDR: 12/11/2018	Telephone: 866-480-1028
Date Made Active in Reports: 01/15/2019	Last EDR Contact: 12/12/2018
Number of Days to Update: 35	Next Scheduled EDR Contact: 03/25/2019
	Data Release Frequency: Varies

OTHER OIL GAS: Other Oil & Gas Projects Sites (GEOTRACKER) Other Oil & Gas Projects sites

Date of Government Version: 12/10/2018 Date Data Arrived at EDR: 12/11/2018 Date Made Active in Reports: 01/15/2019 Number of Days to Update: 35 Source: State Water Resources Control Board Telephone: 866-480-1028 Last EDR Contact: 12/12/2018 Next Scheduled EDR Contact: 03/25/2019 Data Release Frequency: Varies

PROD WATER PONDS: Produced Water Ponds Sites (GEOTRACKER) Produced water ponds sites

Date of Government Version: 12/10/2018 Date Data Arrived at EDR: 12/11/2018 Date Made Active in Reports: 01/15/2019 Number of Days to Update: 35 Source: State Water Resources Control Board Telephone: 866-480-1028 Last EDR Contact: 12/12/2018 Next Scheduled EDR Contact: 03/25/2019 Data Release Frequency: Varies

SAMPLING POINT: Sampling Point ? Public Sites (GEOTRACKER) Sampling point - public sites

Date of Government Version: 12/10/2018 Date Data Arrived at EDR: 12/11/2018 Date Made Active in Reports: 01/15/2019 Number of Days to Update: 35 Source: State Water Resources Control Board Telephone: 866-480-1028 Last EDR Contact: 12/12/2018 Next Scheduled EDR Contact: 03/25/2019 Data Release Frequency: Varies

#### WELL STIM PROJ: Well Stimulation Project (GEOTRACKER)

Includes areas of groundwater monitoring plans, a depiction of the monitoring network, and the facilities, boundaries, and subsurface characteristics of the oilfield and the features (oil and gas wells, produced water ponds, UIC wells, water supply wells, etc?) being monitored

Date of Government Version: 12/10/2018 Date Data Arrived at EDR: 12/11/2018 Date Made Active in Reports: 01/15/2019 Number of Days to Update: 35 Source: State Water Resources Control Board Telephone: 866-480-1028 Last EDR Contact: 12/12/2018 Next Scheduled EDR Contact: 03/25/2019 Data Release Frequency: Varies

### EDR HIGH RISK HISTORICAL RECORDS

### EDR Exclusive Records

#### EDR MGP: EDR Proprietary Manufactured Gas Plants

The EDR Proprietary Manufactured Gas Plant Database includes records of coal gas plants (manufactured gas plants) compiled by EDR's researchers. Manufactured gas sites were used in the United States from the 1800's to 1950's to produce a gas that could be distributed and used as fuel. These plants used whale oil, rosin, coal, or a mixture of coal, oil, and water that also produced a significant amount of waste. Many of the byproducts of the gas production, such as coal tar (oily waste containing volatile and non-volatile chemicals), sludges, oils and other compounds are potentially hazardous to human health and the environment. The byproduct from this process was frequently disposed of directly at the plant site and can remain or spread slowly, serving as a continuous source of soil and groundwater contamination.

Date of Government Version: N/A Date Data Arrived at EDR: N/A Date Made Active in Reports: N/A Number of Days to Update: N/A Source: EDR, Inc. Telephone: N/A Last EDR Contact: N/A Next Scheduled EDR Contact: N/A Data Release Frequency: No Update Planned

#### EDR Hist Auto: EDR Exclusive Historical Auto Stations

EDR has searched selected national collections of business directories and has collected listings of potential gas station/filling station/service station sites that were available to EDR researchers. EDR's review was limited to those categories of sources that might, in EDR's opinion, include gas station/filling station/service station establishments. The categories reviewed included, but were not limited to gas, gas station, gasoline station, filling station, auto, automobile repair, auto service station, service station, etc. This database falls within a category of information EDR classifies as "High Risk Historical Records", or HRHR. EDR's HRHR effort presents unique and sometimes proprietary data about past sites and operations that typically create environmental concerns, but may not show up in current government records searches.

Date of Government Version: N/A Date Data Arrived at EDR: N/A Date Made Active in Reports: N/A Number of Days to Update: N/A Source: EDR, Inc. Telephone: N/A Last EDR Contact: N/A Next Scheduled EDR Contact: N/A Data Release Frequency: Varies

### EDR Hist Cleaner: EDR Exclusive Historical Cleaners

EDR has searched selected national collections of business directories and has collected listings of potential dry cleaner sites that were available to EDR researchers. EDR's review was limited to those categories of sources that might, in EDR's opinion, include dry cleaning establishments. The categories reviewed included, but were not limited to dry cleaners, cleaners, laundry, laundromat, cleaning/laundry, wash & dry etc. This database falls within a category of information EDR classifies as "High Risk Historical Records", or HRHR. EDR's HRHR effort presents unique and sometimes proprietary data about past sites and operations that typically create environmental concerns, but may not show up in current government records searches.

Date of Government Version: N/A Date Data Arrived at EDR: N/A Date Made Active in Reports: N/A Number of Days to Update: N/A Source: EDR, Inc. Telephone: N/A Last EDR Contact: N/A Next Scheduled EDR Contact: N/A Data Release Frequency: Varies

#### EDR RECOVERED GOVERNMENT ARCHIVES

# Exclusive Recovered Govt. Archives

RGA LF: Recovered Government Archive Solid Waste Facilities List

The EDR Recovered Government Archive Landfill database provides a list of landfills derived from historical databases and includes many records that no longer appear in current government lists. Compiled from Records formerly available from the Department of Resources Recycling and Recovery in California.

Date of Government Version: N/A Date Data Arrived at EDR: 07/01/2013 Date Made Active in Reports: 01/13/2014 Number of Days to Update: 196 Source: Department of Resources Recycling and Recovery Telephone: N/A Last EDR Contact: 06/01/2012 Next Scheduled EDR Contact: N/A Data Release Frequency: Varies

RGA LUST: Recovered Government Archive Leaking Underground Storage Tank

The EDR Recovered Government Archive Leaking Underground Storage Tank database provides a list of LUST incidents derived from historical databases and includes many records that no longer appear in current government lists. Compiled from Records formerly available from the State Water Resources Control Board in California.

Date of Government Version: N/A Date Data Arrived at EDR: 07/01/2013 Date Made Active in Reports: 12/30/2013 Number of Days to Update: 182 Source: State Water Resources Control Board Telephone: N/A Last EDR Contact: 06/01/2012 Next Scheduled EDR Contact: N/A Data Release Frequency: Varies

### COUNTY RECORDS

#### ALAMEDA COUNTY:

CS ALAMEDA: Contaminated Sites

A listing of contaminated sites overseen by the Toxic Release Program (oil and groundwater contamination from chemical releases and spills) and the Leaking Underground Storage Tank Program (soil and ground water contamination from leaking petroleum USTs).

Date of Government Version: 01/09/2019 Date Data Arrived at EDR: 01/11/2019 Date Made Active in Reports: 03/05/2019 Number of Days to Update: 53 Source: Alameda County Environmental Health Services Telephone: 510-567-6700 Last EDR Contact: 01/07/2019 Next Scheduled EDR Contact: 04/22/2019 Data Release Frequency: Semi-Annually

UST ALAMEDA: Underground Tanks

Underground storage tank sites located in Alameda county.

Date of Government Version: 01/07/2019	Source: Alameda County Environmental Health Services
Date Data Arrived at EDR: 01/08/2019	Telephone: 510-567-6700
Date Made Active in Reports: 03/08/2019	Last EDR Contact: 01/07/2019
Number of Days to Update: 59	Next Scheduled EDR Contact: 04/24/2047
	Data Release Frequency: Semi-Annually

AMADOR COUNTY:

CUPA AMADOR: CUPA Facility List Cupa Facility List

> Date of Government Version: 01/07/2019 Date Data Arrived at EDR: 01/08/2019 Date Made Active in Reports: 03/07/2019 Number of Days to Update: 58

BUTTE COUNTY:

CUPA BUTTE: CUPA Facility Listing Cupa facility list.

> Date of Government Version: 04/21/2017 Date Data Arrived at EDR: 04/25/2017 Date Made Active in Reports: 08/09/2017 Number of Days to Update: 106

Source: Amador County Environmental Health Telephone: 209-223-6439 Last EDR Contact: 02/27/2019 Next Scheduled EDR Contact: 06/17/2019 Data Release Frequency: Varies

Source: Public Health Department Telephone: 530-538-7149 Last EDR Contact: 01/07/2019 Next Scheduled EDR Contact: 04/22/2019 Data Release Frequency: No Update Planned

### CALVERAS COUNTY:

CUPA CALVERAS: CUPA Facility Listing Cupa Facility Listing

> Date of Government Version: 01/24/2019 Date Data Arrived at EDR: 01/25/2019 Date Made Active in Reports: 03/05/2019 Number of Days to Update: 39

Source: Calveras County Environmental Health Telephone: 209-754-6399 Last EDR Contact: 03/25/2019 Next Scheduled EDR Contact: 07/08/2019 Data Release Frequency: Quarterly

#### COLUSA COUNTY:

CUPA COLUSA: CUPA Facility List Cupa facility list.

> Date of Government Version: 05/23/2018 Date Data Arrived at EDR: 05/24/2018 Date Made Active in Reports: 07/13/2018 Number of Days to Update: 50

Source: Health & Human Services Telephone: 530-458-0396 Last EDR Contact: 02/27/2019 Next Scheduled EDR Contact: 05/20/2019 Data Release Frequency: Semi-Annually

#### CONTRA COSTA COUNTY:

SL CONTRA COSTA: Site List

List includes sites from the underground tank, hazardous waste generator and business plan/2185 programs.

Date of Government Version: 02/14/2019 Date Data Arrived at EDR: 02/19/2019 Date Made Active in Reports: 03/08/2019 Number of Days to Update: 17 Source: Contra Costa Health Services Department Telephone: 925-646-2286 Last EDR Contact: 01/28/2019 Next Scheduled EDR Contact: 05/11/2019 Data Release Frequency: Semi-Annually

DEL NORTE COUNTY:

### CUPA DEL NORTE: CUPA Facility List Cupa Facility list

Date of Government Version: 01/16/2019 Date Data Arrived at EDR: 02/05/2019 Date Made Active in Reports: 03/05/2019 Number of Days to Update: 28

Source: Del Norte County Environmental Health Division Telephone: 707-465-0426 Last EDR Contact: 01/28/2019 Next Scheduled EDR Contact: 05/11/2019 Data Release Frequency: Varies

#### EL DORADO COUNTY:

CUPA EL DORADO: CUPA Facility List CUPA facility list.

> Date of Government Version: 12/13/2018 Date Data Arrived at EDR: 12/18/2018 Date Made Active in Reports: 01/15/2019 Number of Days to Update: 28

Source: El Dorado County Environmental Management Department Telephone: 530-621-6623 Last EDR Contact: 01/28/2019 Next Scheduled EDR Contact: 05/11/2019 Data Release Frequency: Varies

### FRESNO COUNTY:

#### CUPA FRESNO: CUPA Resources List

Certified Unified Program Agency. CUPA's are responsible for implementing a unified hazardous materials and hazardous waste management regulatory program. The agency provides oversight of businesses that deal with hazardous materials, operate underground storage tanks or aboveground storage tanks.

Date of Government Version: 10/16/2018 Date Data Arrived at EDR: 10/18/2018 Date Made Active in Reports: 11/14/2018 Number of Days to Update: 27 Source: Dept. of Community Health Telephone: 559-445-3271 Last EDR Contact: 12/26/2018 Next Scheduled EDR Contact: 04/15/2019 Data Release Frequency: Semi-Annually

# GLENN COUNTY:

CUPA GLENN: CUPA Facility List Cupa facility list

> Date of Government Version: 01/22/2018 Date Data Arrived at EDR: 01/24/2018 Date Made Active in Reports: 03/14/2018 Number of Days to Update: 49

Source: Glenn County Air Pollution Control District Telephone: 830-934-6500 Last EDR Contact: 01/17/2019 Next Scheduled EDR Contact: 05/06/2019 Data Release Frequency: Varies

#### HUMBOLDT COUNTY:

CUPA HUMBOLDT: CUPA Facility List CUPA facility list.

> Date of Government Version: 12/11/2018 Date Data Arrived at EDR: 12/13/2018 Date Made Active in Reports: 01/15/2019 Number of Days to Update: 33

Source: Humboldt County Environmental Health Telephone: N/A Last EDR Contact: 11/19/2018 Next Scheduled EDR Contact: 03/04/2019 Data Release Frequency: Semi-Annually

#### IMPERIAL COUNTY:

CUPA IMPERIAL: CUPA Facility List Cupa facility list.

> Date of Government Version: 01/18/2019 Date Data Arrived at EDR: 01/23/2019 Date Made Active in Reports: 03/05/2019 Number of Days to Update: 41

Source: San Diego Border Field Office Telephone: 760-339-2777 Last EDR Contact: 01/17/2019 Next Scheduled EDR Contact: 05/06/2019 Data Release Frequency: Varies

#### INYO COUNTY:

CUPA INYO: CUPA Facility List Cupa facility list.

> Date of Government Version: 04/02/2018 Date Data Arrived at EDR: 04/03/2018 Date Made Active in Reports: 06/14/2018 Number of Days to Update: 72

Source: Inyo County Environmental Health Services Telephone: 760-878-0238 Last EDR Contact: 02/13/2019 Next Scheduled EDR Contact: 06/03/2019 Data Release Frequency: Varies

### KERN COUNTY:

UST KERN: Underground Storage Tank Sites & Tank Listing Kern County Sites and Tanks Listing.

Date of Government Version: 01/28/2019 Date Data Arrived at EDR: 02/07/2019 Date Made Active in Reports: 03/08/2019 Number of Days to Update: 29 Source: Kern County Environment Health Services Department Telephone: 661-862-8700 Last EDR Contact: 01/31/2019 Next Scheduled EDR Contact: 05/20/2019 Data Release Frequency: Quarterly

#### KINGS COUNTY:

CUPA KINGS: CUPA Facility List

A listing of sites included in the county's Certified Unified Program Agency database. California's Secretary for Environmental Protection established the unified hazardous materials and hazardous waste regulatory program as required by chapter 6.11 of the California Health and Safety Code. The Unified Program consolidates the administration, permits, inspections, and enforcement activities.

Date of Government Version: 02/14/2019 Date Data Arrived at EDR: 02/19/2019 Date Made Active in Reports: 03/05/2019 Number of Days to Update: 14 Source: Kings County Department of Public Health Telephone: 559-584-1411 Last EDR Contact: 02/13/2019 Next Scheduled EDR Contact: 06/03/2019 Data Release Frequency: Varies

#### LAKE COUNTY:

CUPA LAKE: CUPA Facility List Cupa facility list

> Date of Government Version: 02/08/2019 Date Data Arrived at EDR: 02/12/2019 Date Made Active in Reports: 03/12/2019 Number of Days to Update: 28

Source: Lake County Environmental Health Telephone: 707-263-1164 Last EDR Contact: 01/14/2019 Next Scheduled EDR Contact: 04/29/2019 Data Release Frequency: Varies

#### LASSEN COUNTY:

CUPA LASSEN: CUPA Facility List Cupa facility list	
Date of Government Version: 01/17/2019 Date Data Arrived at EDR: 01/18/2019 Date Made Active in Reports: 03/05/2019 Number of Days to Update: 46	Source: Lassen County Environmental Health Telephone: 530-251-8528 Last EDR Contact: 01/17/2019 Next Scheduled EDR Contact: 05/06/2019 Data Release Frequency: Varies
LOS ANGELES COUNTY:	
	nation is at or above the MCL as designated by region 9 EPA office. Date area is a cleanup plan of lead-impacted soil surrounding the former
Date of Government Version: 03/30/2009 Date Data Arrived at EDR: 03/31/2009 Date Made Active in Reports: 10/23/2009 Number of Days to Update: 206	Source: N/A Telephone: N/A Last EDR Contact: 03/18/2019 Next Scheduled EDR Contact: 07/01/2019 Data Release Frequency: No Update Planned
HMS LOS ANGELES: HMS: Street Number List Industrial Waste and Underground Storage Ta	ink Sites.
Date of Government Version: 12/19/2018 Date Data Arrived at EDR: 01/10/2019 Date Made Active in Reports: 03/07/2019 Number of Days to Update: 56	Source: Department of Public Works Telephone: 626-458-3517 Last EDR Contact: 01/07/2019 Next Scheduled EDR Contact: 04/22/2019 Data Release Frequency: Semi-Annually
LF LOS ANGELES: List of Solid Waste Facilities Solid Waste Facilities in Los Angeles County.	
Date of Government Version: 01/14/2019 Date Data Arrived at EDR: 01/15/2019 Date Made Active in Reports: 03/07/2019 Number of Days to Update: 51	Source: La County Department of Public Works Telephone: 818-458-5185 Last EDR Contact: 01/15/2019 Next Scheduled EDR Contact: 04/29/2019 Data Release Frequency: Varies
LF LOS ANGELES CITY: City of Los Angeles Land Landfills owned and maintained by the City of	
Date of Government Version: 01/01/2019 Date Data Arrived at EDR: 01/15/2019 Date Made Active in Reports: 03/07/2019 Number of Days to Update: 51	Source: Engineering & Construction Division Telephone: 213-473-7869 Last EDR Contact: 01/15/2019 Next Scheduled EDR Contact: 04/29/2019 Data Release Frequency: Varies
SITE MIT LOS ANGELES: Site Mitigation List Industrial sites that have had some sort of spill	l or complaint.
Date of Government Version: 01/30/2019 Date Data Arrived at EDR: 02/01/2019	Source: Community Health Services Telephone: 323-890-7806

Date of Government Version: 01/30/2019Source: Community Health ServicesDate Data Arrived at EDR: 02/01/2019Telephone: 323-890-7806Date Made Active in Reports: 03/07/2019Last EDR Contact: 02/01/2019Number of Days to Update: 34Next Scheduled EDR Contact: 04/29/2019Data Release Frequency: Annually

UST EL SEGUNDO: City of El Segundo Underground Storage Tank Underground storage tank sites located in El Segundo city.

Date of Government Version: 01/21/2017 Date Data Arrived at EDR: 04/19/2017 Date Made Active in Reports: 05/10/2017 Number of Days to Update: 21 Source: City of El Segundo Fire Department Telephone: 310-524-2236 Last EDR Contact: 01/14/2019 Next Scheduled EDR Contact: 04/29/2019 Data Release Frequency: Semi-Annually

UST LONG BEACH: City of Long Beach Underground Storage Tank Underground storage tank sites located in the city of Long Beach.

Date of Government Version: 03/09/2017	Source: City of Long Beach Fire Department
Date Data Arrived at EDR: 03/10/2017	Telephone: 562-570-2563
Date Made Active in Reports: 05/03/2017	Last EDR Contact: 01/17/2019
Number of Days to Update: 54	Next Scheduled EDR Contact: 05/06/2019
	Data Release Frequency: Annually

UST TORRANCE: City of Torrance Underground Storage Tank Underground storage tank sites located in the city of Torrance.

Date of Government Version: 10/02/2018	Source: City of Torrance Fire Department
Date Data Arrived at EDR: 10/05/2018	Telephone: 310-618-2973
Date Made Active in Reports: 11/02/2018	Last EDR Contact: 01/17/2019
Number of Days to Update: 28	Next Scheduled EDR Contact: 05/06/2019
	Data Release Frequency: Semi-Annually

#### MADERA COUNTY:

### CUPA MADERA: CUPA Facility List

A listing of sites included in the county's Certified Unified Program Agency database. California's Secretary for Environmental Protection established the unified hazardous materials and hazardous waste regulatory program as required by chapter 6.11 of the California Health and Safety Code. The Unified Program consolidates the administration, permits, inspections, and enforcement activities.

Date of Government Version: 02/20/2019 Date Data Arrived at EDR: 02/22/2019 Date Made Active in Reports: 03/07/2019 Number of Days to Update: 13 Source: Madera County Environmental Health Telephone: 559-675-7823 Last EDR Contact: 02/15/2019 Next Scheduled EDR Contact: 06/03/2019 Data Release Frequency: Varies

### MARIN COUNTY:

UST MARIN: Underground Storage Tank Sites Currently permitted USTs in Marin County.

> Date of Government Version: 09/26/2018 Date Data Arrived at EDR: 10/04/2018 Date Made Active in Reports: 11/02/2018 Number of Days to Update: 29

Source: Public Works Department Waste Management Telephone: 415-473-6647 Last EDR Contact: 01/14/2019 Next Scheduled EDR Contact: 04/15/2019 Data Release Frequency: Semi-Annually

MERCED COUNTY:

CUPA MERCED: CUPA Facility List CUPA facility list.

Date of Government Version: 08/29/2018 Date Data Arrived at EDR: 08/31/2018 Date Made Active in Reports: 09/19/2018 Number of Days to Update: 19 Source: Merced County Environmental Health Telephone: 209-381-1094 Last EDR Contact: 03/18/2019 Next Scheduled EDR Contact: 06/03/2019 Data Release Frequency: Varies

# MONO COUNTY:

CUPA MONO: CUPA Facility List CUPA Facility List

> Date of Government Version: 12/07/2018 Date Data Arrived at EDR: 12/11/2018 Date Made Active in Reports: 01/24/2019 Number of Days to Update: 44

Source: Mono County Health Department Telephone: 760-932-5580 Last EDR Contact: 02/21/2019 Next Scheduled EDR Contact: 06/10/2019 Data Release Frequency: Varies

### MONTEREY COUNTY:

CUPA MONTEREY: CUPA Facility Listing CUPA Program listing from the Environmental Health Division.

Date of Government Version: 02/05/2019	Source: Monterey County Health Department
Date Data Arrived at EDR: 02/07/2019	Telephone: 831-796-1297
Date Made Active in Reports: 03/05/2019	Last EDR Contact: 12/27/2018
Number of Days to Update: 26	Next Scheduled EDR Contact: 04/15/2019
	Data Release Frequency: Varies

### NAPA COUNTY:

LUST NAPA: Sites With Reported Contamination A listing of leaking underground storage tank sites located in Napa county.

Date of Government Version: 01/09/2017 Date Data Arrived at EDR: 01/11/2017 Date Made Active in Reports: 03/02/2017 Number of Days to Update: 50 Source: Napa County Department of Environmental Management Telephone: 707-253-4269 Last EDR Contact: 02/21/2019 Next Scheduled EDR Contact: 06/10/2019 Data Release Frequency: No Update Planned

UST NAPA: Closed and Operating Underground Storage Tank Sites Underground storage tank sites located in Napa county.

Date of Government Version: 02/21/2019 Date Data Arrived at EDR: 02/22/2019 Date Made Active in Reports: 03/08/2019 Number of Days to Update: 14 Source: Napa County Department of Environmental Management Telephone: 707-253-4269 Last EDR Contact: 02/21/2019 Next Scheduled EDR Contact: 06/10/2019 Data Release Frequency: No Update Planned

#### NEVADA COUNTY:

CUPA NEVADA: CUPA Facility List CUPA facility list.

> Date of Government Version: 01/25/2019 Date Data Arrived at EDR: 01/29/2019 Date Made Active in Reports: 03/05/2019 Number of Days to Update: 35

Source: Community Development Agency Telephone: 530-265-1467 Last EDR Contact: 01/28/2019 Next Scheduled EDR Contact: 05/11/2019 Data Release Frequency: Varies

#### ORANGE COUNTY:

IND\_SITE ORANGE: List of Industrial Site Cleanups Petroleum and non-petroleum spills.

Date of Government Version: 01/02/2019 Date Data Arrived at EDR: 02/07/2019 Date Made Active in Reports: 03/05/2019 Number of Days to Update: 26 Source: Health Care Agency Telephone: 714-834-3446 Last EDR Contact: 02/04/2019 Next Scheduled EDR Contact: 05/20/2019 Data Release Frequency: Annually

LUST ORANGE: List of Underground Storage Tank Cleanups Orange County Underground Storage Tank Cleanups (LUST).

Date of Government Version: 01/02/2019	Source: Health Care Agency
Date Data Arrived at EDR: 02/08/2019	Telephone: 714-834-3446
Date Made Active in Reports: 03/06/2019	Last EDR Contact: 02/04/2019
Number of Days to Update: 26	Next Scheduled EDR Contact: 05/20/2019 Data Release Frequency: Quarterly

UST ORANGE: List of Underground Storage Tank Facilities

Orange County Underground Storage Tank Facilities (UST).

Date of Government Version: 01/02/2019	Source: Health Care Agency
Date Data Arrived at EDR: 02/05/2019	Telephone: 714-834-3446
Date Made Active in Reports: 03/08/2019	Last EDR Contact: 02/05/2019
Number of Days to Update: 31	Next Scheduled EDR Contact: 05/20/2019
	Data Release Frequency: Quarterly

### PLACER COUNTY:

MS PLACER: Master List of Facilities

List includes aboveground tanks, underground tanks and cleanup sites.

Date of Government Version: 11/29/2018 Date Data Arrived at EDR: 12/04/2018 Date Made Active in Reports: 01/11/2019 Number of Days to Update: 38 Source: Placer County Health and Human Services Telephone: 530-745-2363 Last EDR Contact: 02/27/2019 Next Scheduled EDR Contact: 06/17/2019 Data Release Frequency: Semi-Annually

### PLUMAS COUNTY:

CUPA PLUMAS: CUPA Facility List Plumas County CUPA Program facilities.

> Date of Government Version: 01/14/2019 Date Data Arrived at EDR: 01/18/2019 Date Made Active in Reports: 03/05/2019 Number of Days to Update: 46

Source: Plumas County Environmental Health Telephone: 530-283-6355 Last EDR Contact: 01/17/2019 Next Scheduled EDR Contact: 05/06/2019 Data Release Frequency: Varies

# RIVERSIDE COUNTY:

LUST RIVERSIDE: Listing of Underground Tank Cleanup Sites Riverside County Underground Storage Tank Cleanup Sites (LUST).

Date of Government Version: 01/29/2019 Date Data Arrived at EDR: 01/31/2019 Date Made Active in Reports: 03/06/2019 Number of Days to Update: 34 Source: Department of Environmental Health Telephone: 951-358-5055 Last EDR Contact: 03/18/2019 Next Scheduled EDR Contact: 07/01/2019 Data Release Frequency: Quarterly

UST RIVERSIDE: Underground Storage Tank Tank List Underground storage tank sites located in Riverside county. Date of Government Version: 01/29/2019 Source: Department of Environmental Health Date Data Arrived at EDR: 01/31/2019 Telephone: 951-358-5055 Date Made Active in Reports: 03/08/2019 Last EDR Contact: 03/18/2019 Next Scheduled EDR Contact: 07/01/2019 Number of Days to Update: 36 Data Release Frequency: Quarterly SACRAMENTO COUNTY: CS SACRAMENTO: Toxic Site Clean-Up List List of sites where unauthorized releases of potentially hazardous materials have occurred. Date of Government Version: 11/07/2018 Source: Sacramento County Environmental Management Date Data Arrived at EDR: 01/04/2019 Telephone: 916-875-8406 Last EDR Contact: 01/04/2019 Date Made Active in Reports: 03/05/2019 Number of Days to Update: 60 Next Scheduled EDR Contact: 04/15/2019 Data Release Frequency: Quarterly ML SACRAMENTO: Master Hazardous Materials Facility List Any business that has hazardous materials on site - hazardous material storage sites, underground storage tanks, waste generators. Date of Government Version: 11/07/2018 Source: Sacramento County Environmental Management Date Data Arrived at EDR: 12/28/2018 Telephone: 916-875-8406 Last EDR Contact: 12/28/2018 Date Made Active in Reports: 03/05/2019 Number of Days to Update: 67 Next Scheduled EDR Contact: 04/15/2019 Data Release Frequency: Quarterly SAN BENITO COUNTY: CUPA SAN BENITO: CUPA Facility List Cupa facility list Date of Government Version: 11/15/2018 Source: San Benito County Environmental Health Date Data Arrived at EDR: 11/16/2018 Telephone: N/A Date Made Active in Reports: 12/13/2018 Last EDR Contact: 02/27/2019 Number of Days to Update: 27 Next Scheduled EDR Contact: 05/20/2019 Data Release Frequency: Varies SAN BERNARDINO COUNTY: PERMITS SAN BERNARDINO: Hazardous Material Permits This listing includes underground storage tanks, medical waste handlers/generators, hazardous materials handlers, hazardous waste generators, and waste oil generators/handlers.

Date of Government Version: 11/28/2018 Date Data Arrived at EDR: 11/30/2018	Source: San Bernardino County Fire Department Hazardous Materials Division Telephone: 909-387-3041
Date Made Active in Reports: 01/11/2019	Last EDR Contact: 02/19/2019
Number of Days to Update: 42	Next Scheduled EDR Contact: 05/20/2019
	Data Release Frequency: Quarterly

SAN DIEGO COUNTY:

HMMD SAN DIEGO: Hazardous Materials Management Division Database

The database includes: HE58 - This report contains the business name, site address, business phone number, establishment 'H' permit number, type of permit, and the business status. HE17 - In addition to providing the same information provided in the HE58 listing, HE17 provides inspection dates, violations received by the establishment, hazardous waste generated, the quantity, method of storage, treatment/disposal of waste and the hauler, and information on underground storage tanks. Unauthorized Release List - Includes a summary of environmental contamination cases in San Diego County (underground tank cases, non-tank cases, groundwater contamination, and soil contamination are included.)

Date of Government Version: 12/03/2018 Date Data Arrived at EDR: 12/05/2018 Date Made Active in Reports: 01/11/2019 Number of Days to Update: 37	Source: Hazardous Materials Management Division Telephone: 619-338-2268 Last EDR Contact: 03/05/2019 Next Scheduled EDR Contact: 06/17/2019 Data Release Frequency: Quarterly
LF SAN DIEGO: Solid Waste Facilities San Diego County Solid Waste Facilities.	
Date of Government Version: 04/18/2018 Date Data Arrived at EDR: 04/24/2018 Date Made Active in Reports: 06/19/2018	Source: Department of Health Services Telephone: 619-338-2209 Last EDR Contact: 01/17/2019

#### SAN DIEGO CO LOP: Local Oversight Program Listing

Number of Days to Update: 56

A listing of all LOP release sites that are or were under the County of San Diego's jurisdiction. Included are closed or transferred cases, open cases, and cases that did not have a case type indicated. The cases without a case type are mostly complaints; however, some of them could be LOP cases.

Date of Government Version: 10/22/2018 Date Data Arrived at EDR: 10/23/2018 Date Made Active in Reports: 11/30/2018 Number of Days to Update: 38 Source: Department of Environmental Health Telephone: 858-505-6874 Last EDR Contact: 03/06/2019 Next Scheduled EDR Contact: 05/06/2019 Data Release Frequency: Varies

Next Scheduled EDR Contact: 05/06/2019 Data Release Frequency: Varies

#### SAN DIEGO CO. SAM: Environmental Case Listing

The listing contains all underground tank release cases and projects pertaining to properties contaminated with hazardous substances that are actively under review by the Site Assessment and Mitigation Program.

Date of Government Version: 03/23/2010 Date Data Arrived at EDR: 06/15/2010 Date Made Active in Reports: 07/09/2010 Number of Days to Update: 24 Source: San Diego County Department of Environmental Health Telephone: 619-338-2371 Last EDR Contact: 02/27/2019 Next Scheduled EDR Contact: 06/17/2019 Data Release Frequency: No Update Planned

#### SAN FRANCISCO COUNTY:

LUST SAN FRANCISCO: Local Oversite Facilities

A listing of leaking underground storage tank sites located in San Francisco county.

Date of Government Version: 09/19/2008	
Date Data Arrived at EDR: 09/19/2008	
Date Made Active in Reports: 09/29/2008	
Number of Days to Update: 10	

Source: Department Of Public Health San Francisco County Telephone: 415-252-3920 Last EDR Contact: 01/31/2019 Next Scheduled EDR Contact: 05/20/2019 Data Release Frequency: Quarterly

UST SAN FRANCISCO: Underground Storage Tank Information Underground storage tank sites located in San Francisco county.

Date of Government Version: 11/05/2018 Date Data Arrived at EDR: 11/06/2018 Date Made Active in Reports: 12/14/2018 Number of Days to Update: 38 Source: Department of Public Health Telephone: 415-252-3920 Last EDR Contact: 01/31/2019 Next Scheduled EDR Contact: 05/20/2019 Data Release Frequency: Quarterly

# SAN JOAQUIN COUNTY:

UST SAN JOAQUIN: San Joaquin Co. UST

A listing of underground storage tank locations in San Joaquin county.

Date of Government Version: 06/22/2018	Source: Environmental Health Department
Date Data Arrived at EDR: 06/26/2018	Telephone: N/A
Date Made Active in Reports: 07/11/2018	Last EDR Contact: 03/18/2019
Number of Days to Update: 15	Next Scheduled EDR Contact: 07/01/2019 Data Release Frequency: Semi-Annually

### SAN LUIS OBISPO COUNTY:

CUPA SAN LUIS OBISPO: CUPA Facility List Cupa Facility List.

> Date of Government Version: 02/13/2019 Date Data Arrived at EDR: 02/15/2019 Date Made Active in Reports: 03/14/2019 Number of Days to Update: 27

Source: San Luis Obispo County Public Health Department Telephone: 805-781-5596 Last EDR Contact: 02/13/2019 Next Scheduled EDR Contact: 06/03/2019 Data Release Frequency: Varies

### SAN MATEO COUNTY:

BI SAN MATEO: Business Inventory

List includes Hazardous Materials Business Plan, hazardous waste generators, and underground storage tanks.

Date of Government Version: 12/03/2018 Date Data Arrived at EDR: 12/12/2018 Date Made Active in Reports: 01/15/2019 Number of Days to Update: 34 Source: San Mateo County Environmental Health Services Division Telephone: 650-363-1921 Last EDR Contact: 03/13/2019 Next Scheduled EDR Contact: 06/24/2019 Data Release Frequency: Annually

### LUST SAN MATEO: Fuel Leak List

A listing of leaking underground storage tank sites located in San Mateo county.

Date of Government Version: 12/13/2018Source: San Mateo County Environmental Health Services DivisionDate Data Arrived at EDR: 12/18/2018Telephone: 650-363-1921Date Made Active in Reports: 01/23/2019Last EDR Contact: 03/25/2019Number of Days to Update: 36Next Scheduled EDR Contact: 06/24/2019Data Release Frequency: Semi-Annually

### SANTA BARBARA COUNTY:

CUPA SANTA BARBARA: CUPA Facility Listing

CUPA Program Listing from the Environmental Health Services division.

Date of Government Version: 09/08/2011	Source: Santa Barbara County Public Health Department
Date Data Arrived at EDR: 09/09/2011	Telephone: 805-686-8167
Date Made Active in Reports: 10/07/2011	Last EDR Contact: 02/13/2019
Number of Days to Update: 28	Next Scheduled EDR Contact: 06/03/2019
	Data Release Frequency: Varies

SANTA CLARA COUNTY:

CUPA SANTA CLARA: Cupa Facility List Cupa facility list	
Date of Government Version: 02/13/2019 Date Data Arrived at EDR: 02/19/2019 Date Made Active in Reports: 03/06/2019 Number of Days to Update: 15	Source: Department of Environmental Health Telephone: 408-918-1973 Last EDR Contact: 02/13/2019 Next Scheduled EDR Contact: 06/03/2019 Data Release Frequency: Varies
	ak Site Activity Report Ind storage tanks. This listing is no longer updated by the county. andled by the Department of Environmental Health.
Date of Government Version: 03/29/2005 Date Data Arrived at EDR: 03/30/2005 Date Made Active in Reports: 04/21/2005 Number of Days to Update: 22	Source: Santa Clara Valley Water District Telephone: 408-265-2600 Last EDR Contact: 03/23/2009 Next Scheduled EDR Contact: 06/22/2009 Data Release Frequency: No Update Planned
LUST SANTA CLARA: LOP Listing A listing of leaking underground storage tanks	located in Santa Clara county.
Date of Government Version: 03/03/2014 Date Data Arrived at EDR: 03/05/2014 Date Made Active in Reports: 03/18/2014 Number of Days to Update: 13	Source: Department of Environmental Health Telephone: 408-918-3417 Last EDR Contact: 02/21/2019 Next Scheduled EDR Contact: 06/10/2019 Data Release Frequency: Annually
SAN JOSE HAZMAT: Hazardous Material Facilities Hazardous material facilities, including underg	
Date of Government Version: 01/30/2019 Date Data Arrived at EDR: 02/01/2019 Date Made Active in Reports: 03/07/2019 Number of Days to Update: 34	Source: City of San Jose Fire Department Telephone: 408-535-7694 Last EDR Contact: 01/31/2019 Next Scheduled EDR Contact: 05/20/2019 Data Release Frequency: Annually
SANTA CRUZ COUNTY:	
CUPA SANTA CRUZ: CUPA Facility List CUPA facility listing.	
Date of Government Version: 01/21/2017 Date Data Arrived at EDR: 02/22/2017 Date Made Active in Reports: 05/23/2017 Number of Days to Update: 90	Source: Santa Cruz County Environmental Health Telephone: 831-464-2761 Last EDR Contact: 02/13/2019 Next Scheduled EDR Contact: 06/03/2019 Data Release Frequency: Varies
SHASTA COUNTY:	
CUPA SHASTA: CUPA Facility List Cupa Facility List.	
Date of Government Version: 06/15/2017 Date Data Arrived at EDR: 06/19/2017 Date Made Active in Reports: 08/09/2017 Number of Days to Update: 51	Source: Shasta County Department of Resource Management Telephone: 530-225-5789 Last EDR Contact: 02/13/2019 Next Scheduled EDR Contact: 06/03/2019 Data Release Frequency: Varies

Data Release Frequency: Varies

SOLANO COUNTY:

LUST SOLANO: Leaking Underground Storage Ta A listing of leaking underground storage tank		
Date of Government Version: 11/29/2018 Date Data Arrived at EDR: 12/04/2018 Date Made Active in Reports: 01/11/2019 Number of Days to Update: 38	Source: Solano County Department of Environmental Management Telephone: 707-784-6770 Last EDR Contact: 02/27/2019 Next Scheduled EDR Contact: 06/17/2019 Data Release Frequency: Quarterly	
UST SOLANO: Underground Storage Tanks Underground storage tank sites located in Sc	lano county.	
Date of Government Version: 11/29/2018 Date Data Arrived at EDR: 12/04/2018 Date Made Active in Reports: 12/14/2018 Number of Days to Update: 10	Source: Solano County Department of Environmental Management Telephone: 707-784-6770 Last EDR Contact: 02/27/2019 Next Scheduled EDR Contact: 06/17/2019 Data Release Frequency: Quarterly	
SONOMA COUNTY:		
CUPA SONOMA: Cupa Facility List Cupa Facility list		
Date of Government Version: 12/21/2018 Date Data Arrived at EDR: 12/27/2018 Date Made Active in Reports: 01/15/2019 Number of Days to Update: 19	Source: County of Sonoma Fire & Emergency Services Department Telephone: 707-565-1174 Last EDR Contact: 03/25/2019 Next Scheduled EDR Contact: 07/08/2019 Data Release Frequency: Varies	
LUST SONOMA: Leaking Underground Storage Tank Sites A listing of leaking underground storage tank sites located in Sonoma county.		
Date of Government Version: 01/08/2019 Date Data Arrived at EDR: 01/10/2019 Date Made Active in Reports: 03/06/2019 Number of Days to Update: 55	Source: Department of Health Services Telephone: 707-565-6565 Last EDR Contact: 03/25/2019 Next Scheduled EDR Contact: 07/08/2019 Data Release Frequency: Quarterly	
STANISLAUS COUNTY:		
CUPA STANISLAUS: CUPA Facility List Cupa facility list		
Date of Government Version: 12/11/2018 Date Data Arrived at EDR: 12/13/2018 Date Made Active in Reports: 01/15/2019 Number of Days to Update: 33	Source: Stanislaus County Department of Ennvironmental Protection Telephone: 209-525-6751 Last EDR Contact: 12/13/2018 Next Scheduled EDR Contact: 04/29/2019 Data Release Frequency: Varies	
SUTTER COUNTY:		
UST SUTTER: Underground Storage Tanks Underground storage tank sites located in Su	tter county.	
Date of Government Version: 01/07/2019 Date Data Arrived at EDR: 01/08/2019 Date Made Active in Reports: 03/08/2019 Number of Days to Update: 59	Source: Sutter County Environmental Health Services Telephone: 530-822-7500 Last EDR Contact: 02/27/2019 Next Scheduled EDR Contact: 06/17/2019 Data Release Frequency: Semi-Annually	

Data Release Frequency: Semi-Annually

TEHAMA COUNTY:

### CUPA TEHAMA: CUPA Facility List Cupa facilities

Date of Government Version: 12/13/2018 Date Data Arrived at EDR: 12/18/2018 Date Made Active in Reports: 01/15/2019 Number of Days to Update: 28 Source: Tehama County Department of Environmental Health Telephone: 530-527-8020 Last EDR Contact: 01/31/2019 Next Scheduled EDR Contact: 05/20/2019 Data Release Frequency: Varies

#### TRINITY COUNTY:

CUPA TRINITY: CUPA Facility List Cupa facility list

> Date of Government Version: 01/18/2019 Date Data Arrived at EDR: 01/23/2019 Date Made Active in Reports: 03/06/2019 Number of Days to Update: 42

Source: Department of Toxic Substances Control Telephone: 760-352-0381 Last EDR Contact: 01/17/2019 Next Scheduled EDR Contact: 05/06/2019 Data Release Frequency: Varies

### TULARE COUNTY:

CUPA TULARE: CUPA Facility List Cupa program facilities

> Date of Government Version: 12/26/2018 Date Data Arrived at EDR: 12/27/2018 Date Made Active in Reports: 01/15/2019 Number of Days to Update: 19

Source: Tulare County Environmental Health Services Division Telephone: 559-624-7400 Last EDR Contact: 01/31/2019 Next Scheduled EDR Contact: 05/20/2019 Data Release Frequency: Varies

#### TUOLUMNE COUNTY:

CUPA TUOLUMNE: CUPA Facility List Cupa facility list

> Date of Government Version: 04/23/2018 Date Data Arrived at EDR: 04/25/2018 Date Made Active in Reports: 06/25/2018 Number of Days to Update: 61

Source: Divison of Environmental Health Telephone: 209-533-5633 Last EDR Contact: 03/18/2019 Next Scheduled EDR Contact: 05/06/2019 Data Release Frequency: Varies

#### VENTURA COUNTY:

BWT VENTURA: Business Plan, Hazardous Waste Producers, and Operating Underground Tanks The BWT list indicates by site address whether the Environmental Health Division has Business Plan (B), Waste Producer (W), and/or Underground Tank (T) information.

Date of Government Version: 12/26/2018 Date Data Arrived at EDR: 01/24/2019 Date Made Active in Reports: 02/28/2019 Number of Days to Update: 35 Source: Ventura County Environmental Health Division Telephone: 805-654-2813 Last EDR Contact: 01/22/2019 Next Scheduled EDR Contact: 05/06/2019 Data Release Frequency: Quarterly

LF VENTURA: Inventory of Illegal Abandoned and Inactive Sites Ventura County Inventory of Closed, Illegal Abandoned, and Inactive Sites.

Date of Government Version: 12/01/2011 Date Data Arrived at EDR: 12/01/2011 Date Made Active in Reports: 01/19/2012 Number of Days to Update: 49 Source: Environmental Health Division Telephone: 805-654-2813 Last EDR Contact: 12/26/2018 Next Scheduled EDR Contact: 04/15/2019 Data Release Frequency: Annually

LUST VENTURA: Listing of Underground Tank Cleanup Sites Ventura County Underground Storage Tank Cleanup Sites (LUST).

Date of Government Version: 05/29/2008	Source: Environmental Health Division
Date Data Arrived at EDR: 06/24/2008	Telephone: 805-654-2813
Date Made Active in Reports: 07/31/2008	Last EDR Contact: 02/07/2019
Number of Days to Update: 37	Next Scheduled EDR Contact: 05/27/2019
Number of Days to Update: 37	Data Release Frequency: Quarterly

#### MED WASTE VENTURA: Medical Waste Program List

To protect public health and safety and the environment from potential exposure to disease causing agents, the Environmental Health Division Medical Waste Program regulates the generation, handling, storage, treatment and disposal of medical waste throughout the County.

Date of Government Version: 12/26/2018	Source: Ventura County Resource Management Agency
Date Data Arrived at EDR: 01/24/2019	Telephone: 805-654-2813
Date Made Active in Reports: 03/07/2019	Last EDR Contact: 01/22/2019
Number of Days to Update: 42	Next Scheduled EDR Contact: 05/06/2019
	Data Release Frequency: Quarterly

# UST VENTURA: Underground Tank Closed Sites List

Ventura County Operating Underground Storage Tank Sites (UST)/Underground Tank Closed Sites List.

Date of Government Version: 11/26/2018 Date Data Arrived at EDR: 12/12/2018 Date Made Active in Reports: 01/16/2019 Number of Days to Update: 35 Source: Environmental Health Division Telephone: 805-654-2813 Last EDR Contact: 03/13/2019 Next Scheduled EDR Contact: 06/24/2019 Data Release Frequency: Quarterly

# YOLO COUNTY:

UST YOLO: Underground Storage Tank Comprehensive Facility Report Underground storage tank sites located in Yolo county.

Date of Government Version: 12/26/2018 Date Data Arrived at EDR: 01/03/2019 Date Made Active in Reports: 01/16/2019 Number of Days to Update: 13 Source: Yolo County Department of Health Telephone: 530-666-8646 Last EDR Contact: 12/26/2018 Next Scheduled EDR Contact: 04/15/2019 Data Release Frequency: Annually

#### YUBA COUNTY:

CUPA YUBA: CUPA Facility List CUPA facility listing for Yuba County.

> Date of Government Version: 02/08/2019 Date Data Arrived at EDR: 02/12/2019 Date Made Active in Reports: 03/06/2019 Number of Days to Update: 22

Source: Yuba County Environmental Health Department Telephone: 530-749-7523 Last EDR Contact: 01/28/2019 Next Scheduled EDR Contact: 05/11/2019 Data Release Frequency: Varies

# OTHER DATABASE(S)

Depending on the geographic area covered by this report, the data provided in these specialty databases may or may not be complete. For example, the existence of wetlands information data in a specific report does not mean that all wetlands in the area covered by the report are included. Moreover, the absence of any reported wetlands information does not necessarily mean that wetlands do not exist in the area covered by the report.

CT MANIFEST: Hazardous Waste Manifest Data Facility and manifest data. Manifest is a docum transporters to a tsd facility.	nent that lists and tracks hazardous waste from the generator through
Date of Government Version: 02/11/2019 Date Data Arrived at EDR: 02/12/2019 Date Made Active in Reports: 03/04/2019 Number of Days to Update: 20	Source: Department of Energy & Environmental Protection Telephone: 860-424-3375 Last EDR Contact: 02/12/2019 Next Scheduled EDR Contact: 05/27/2019 Data Release Frequency: No Update Planned
NJ MANIFEST: Manifest Information Hazardous waste manifest information.	
Date of Government Version: 12/31/2017 Date Data Arrived at EDR: 07/13/2018 Date Made Active in Reports: 08/01/2018 Number of Days to Update: 19	Source: Department of Environmental Protection Telephone: N/A Last EDR Contact: 01/07/2019 Next Scheduled EDR Contact: 04/22/2019 Data Release Frequency: Annually
NY MANIFEST: Facility and Manifest Data Manifest is a document that lists and tracks ha facility.	azardous waste from the generator through transporters to a TSD
Date of Government Version: 01/01/2019 Date Data Arrived at EDR: 01/30/2019 Date Made Active in Reports: 02/14/2019 Number of Days to Update: 15	Source: Department of Environmental Conservation Telephone: 518-402-8651 Last EDR Contact: 01/30/2019 Next Scheduled EDR Contact: 05/11/2019 Data Release Frequency: Quarterly
PA MANIFEST: Manifest Information Hazardous waste manifest information.	
Date of Government Version: 12/31/2017 Date Data Arrived at EDR: 10/23/2018 Date Made Active in Reports: 11/27/2018 Number of Days to Update: 35	Source: Department of Environmental Protection Telephone: 717-783-8990 Last EDR Contact: 01/11/2019 Next Scheduled EDR Contact: 04/29/2019 Data Release Frequency: Annually
RI MANIFEST: Manifest information Hazardous waste manifest information	
Date of Government Version: 12/31/2017 Date Data Arrived at EDR: 02/23/2018 Date Made Active in Reports: 04/09/2018 Number of Days to Update: 45	Source: Department of Environmental Management Telephone: 401-222-2797 Last EDR Contact: 02/19/2019 Next Scheduled EDR Contact: 06/03/2019 Data Release Frequency: Annually
WI MANIFEST: Manifest Information Hazardous waste manifest information.	
Date of Government Version: 12/31/2017 Date Data Arrived at EDR: 06/15/2018 Date Made Active in Reports: 07/09/2018 Number of Days to Update: 24	Source: Department of Natural Resources Telephone: N/A Last EDR Contact: 03/11/2019 Next Scheduled EDR Contact: 06/24/2019 Data Release Frequency: Annually

#### **Oil/Gas Pipelines**

Source: PennWell Corporation

Petroleum Bundle (Crude Oil, Refined Products, Petrochemicals, Gas Liquids (LPG/NGL), and Specialty Gases (Miscellaneous)) N = Natural Gas Bundle (Natural Gas, Gas Liquids (LPG/NGL), and Specialty Gases (Miscellaneous)). This map includes information copyrighted by PennWell Corporation. This information is provided on a best effort basis and PennWell Corporation does not guarantee its accuracy nor warrant its fitness for any particular purpose. Such information has been reprinted with the permission of PennWell.

Electric Power Transmission Line Data

Source: PennWell Corporation

This map includes information copyrighted by PennWell Corporation. This information is provided on a best effort basis and PennWell Corporation does not guarantee its accuracy nor warrant its fitness for any particular purpose. Such information has been reprinted with the permission of PennWell.

Sensitive Receptors: There are individuals deemed sensitive receptors due to their fragile immune systems and special sensitivity to environmental discharges. These sensitive receptors typically include the elderly, the sick, and children. While the location of all sensitive receptors cannot be determined, EDR indicates those buildings and facilities - schools, daycares, hospitals, medical centers, and nursing homes - where individuals who are sensitive receptors are likely to be located.

AHA Hospitals:

Source: American Hospital Association, Inc.

Telephone: 312-280-5991

The database includes a listing of hospitals based on the American Hospital Association's annual survey of hospitals. Medical Centers: Provider of Services Listing

Source: Centers for Medicare & Medicaid Services

Telephone: 410-786-3000

A listing of hospitals with Medicare provider number, produced by Centers of Medicare & Medicaid Services,

a federal agency within the U.S. Department of Health and Human Services.

Nursing Homes

Source: National Institutes of Health

Telephone: 301-594-6248

Information on Medicare and Medicaid certified nursing homes in the United States.

**Public Schools** 

Source: National Center for Education Statistics

Telephone: 202-502-7300

The National Center for Education Statistics' primary database on elementary

and secondary public education in the United States. It is a comprehensive, annual, national statistical

database of all public elementary and secondary schools and school districts, which contains data that are comparable across all states.

Private Schools

Source: National Center for Education Statistics

Telephone: 202-502-7300

The National Center for Education Statistics' primary database on private school locations in the United States.

Daycare Centers: Licensed Facilities

Source: Department of Social Services

Telephone: 916-657-4041

Flood Zone Data: This data was obtained from the Federal Emergency Management Agency (FEMA). It depicts 100-year and 500-year flood zones as defined by FEMA. It includes the National Flood Hazard Layer (NFHL) which incorporates Flood Insurance Rate Map (FIRM) data and Q3 data from FEMA in areas not covered by NFHL.

Source: FEMA Telephone: 877-336-2627 Date of Government Version: 2003, 2015

NWI: National Wetlands Inventory. This data, available in select counties across the country, was obtained by EDR in 2002, 2005 and 2010 from the U.S. Fish and Wildlife Service.

State Wetlands Data: Wetland Inventory Source: Department of Fish and Wildlife Telephone: 916-445-0411

Current USGS 7.5 Minute Topographic Map Source: U.S. Geological Survey

# STREET AND ADDRESS INFORMATION

© 2015 TomTom North America, Inc. All rights reserved. This material is proprietary and the subject of copyright protection and other intellectual property rights owned by or licensed to Tele Atlas North America, Inc. The use of this material is subject to the terms of a license agreement. You will be held liable for any unauthorized copying or disclosure of this material.

# **GEOCHECK ®- PHYSICAL SETTING SOURCE ADDENDUM**

### TARGET PROPERTY ADDRESS

RAMONA EXPRESSWAY RAMONA EXPRESSWAY PERRIS, CA 92571

# TARGET PROPERTY COORDINATES

Latitude (North):	33.821374 - 33° 49' 16.95''
Longitude (West):	117.163087 - 117° 9' 47.11"
Universal Tranverse Mercator:	Zone 11
UTM X (Meters):	484907.5
UTM Y (Meters):	3742168.8
Elevation:	1441 ft. above sea level

#### USGS TOPOGRAPHIC MAP

Target Property Map:	5641330 PERRIS, CA
Version Date:	2012
East Map:	5640936 LAKEVIEW, CA
Version Date:	2012

EDR's GeoCheck Physical Setting Source Addendum is provided to assist the environmental professional in forming an opinion about the impact of potential contaminant migration.

Assessment of the impact of contaminant migration generally has two principle investigative components:

- 1. Groundwater flow direction, and
- 2. Groundwater flow velocity.

Groundwater flow direction may be impacted by surface topography, hydrology, hydrogeology, characteristics of the soil, and nearby wells. Groundwater flow velocity is generally impacted by the nature of the geologic strata.

# **GEOCHECK<sup>®</sup> - PHYSICAL SETTING SOURCE SUMMARY**

# **GROUNDWATER FLOW DIRECTION INFORMATION**

Groundwater flow direction for a particular site is best determined by a qualified environmental professional using site-specific well data. If such data is not reasonably ascertainable, it may be necessary to rely on other sources of information, such as surface topographic information, hydrologic information, hydrogeologic data collected on nearby properties, and regional groundwater flow information (from deep aquifers).

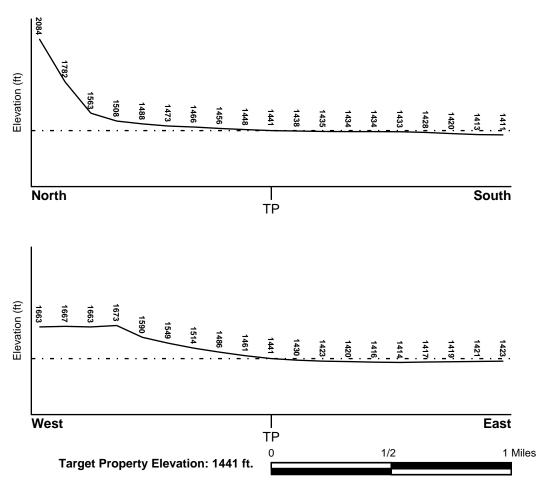
### **TOPOGRAPHIC INFORMATION**

Surface topography may be indicative of the direction of surficial groundwater flow. This information can be used to assist the environmental professional in forming an opinion about the impact of nearby contaminated properties or, should contamination exist on the target property, what downgradient sites might be impacted.

### TARGET PROPERTY TOPOGRAPHY

General Topographic Gradient: General ESE

### SURROUNDING TOPOGRAPHY: ELEVATION PROFILES



Source: Topography has been determined from the USGS 7.5' Digital Elevation Model and should be evaluated on a relative (not an absolute) basis. Relative elevation information between sites of close proximity should be field verified.

# **GEOCHECK<sup>®</sup> - PHYSICAL SETTING SOURCE SUMMARY**

# HYDROLOGIC INFORMATION

Surface water can act as a hydrologic barrier to groundwater flow. Such hydrologic information can be used to assist the environmental professional in forming an opinion about the impact of nearby contaminated properties or, should contamination exist on the target property, what downgradient sites might be impacted.

Refer to the Physical Setting Source Map following this summary for hydrologic information (major waterways and bodies of water).

#### FEMA FLOOD ZONE

Flood Plain Panel at Target Property	FEMA Source Type
06065C1435H	FEMA FIRM Flood data
Additional Panels in search area:	FEMA Source Type
06065C1445H	FEMA FIRM Flood data
NATIONAL WETLAND INVENTORY	
NWI Quad at Target Property NOT AVAILABLE	NWI Electronic <u>Data Coverage</u> YES - refer to the Overview Map and Detail Map

### HYDROGEOLOGIC INFORMATION

Hydrogeologic information obtained by installation of wells on a specific site can often be an indicator of groundwater flow direction in the immediate area. Such hydrogeologic information can be used to assist the environmental professional in forming an opinion about the impact of nearby contaminated properties or, should contamination exist on the target property, what downgradient sites might be impacted.

Site-Specific Hydrogeological Data*:		
Search Radius:	1.25 miles	
Status:	Not found	

# **AQUIFLOW**®

Search Radius: 1.000 Mile.

EDR has developed the AQUIFLOW Information System to provide data on the general direction of groundwater flow at specific points. EDR has reviewed reports submitted by environmental professionals to regulatory authorities at select sites and has extracted the date of the report, groundwater flow direction as determined hydrogeologically, and the depth to water table.

MAP ID Not Reported LOCATION FROM TP GENERAL DIRECTION GROUNDWATER FLOW

# **GEOCHECK<sup>®</sup> - PHYSICAL SETTING SOURCE SUMMARY**

# **GROUNDWATER FLOW VELOCITY INFORMATION**

Groundwater flow velocity information for a particular site is best determined by a qualified environmental professional using site specific geologic and soil strata data. If such data are not reasonably ascertainable, it may be necessary to rely on other sources of information, including geologic age identification, rock stratigraphic unit and soil characteristics data collected on nearby properties and regional soil information. In general, contaminant plumes move more quickly through sandy-gravelly types of soils than silty-clayey types of soils.

### **GEOLOGIC INFORMATION IN GENERAL AREA OF TARGET PROPERTY**

Geologic information can be used by the environmental professional in forming an opinion about the relative speed at which contaminant migration may be occurring.

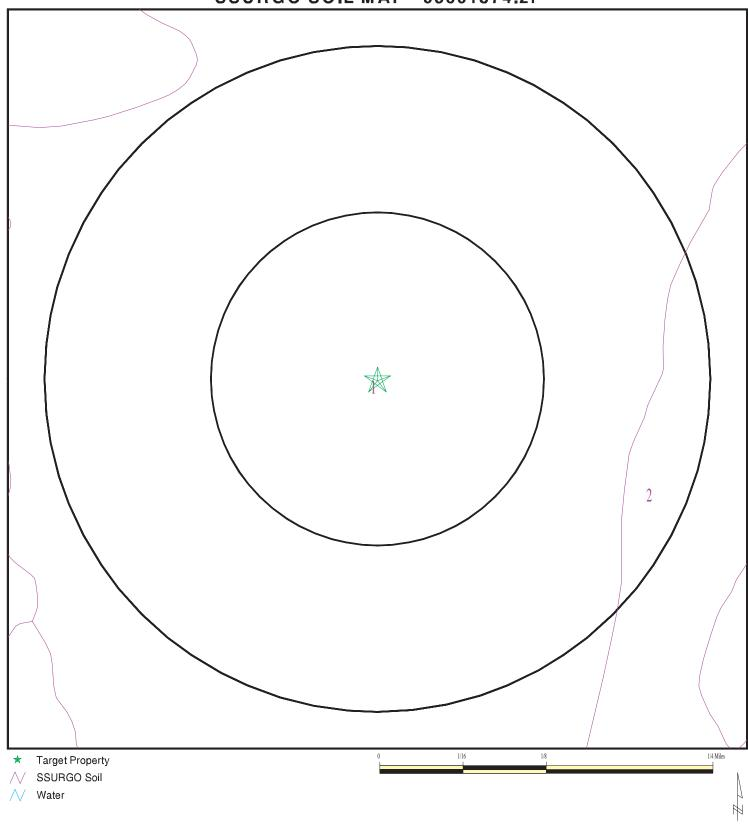
### **ROCK STRATIGRAPHIC UNIT**

### **GEOLOGIC AGE IDENTIFICATION**

Plutonic and Intrusive Rocks

Era:	Mesozoic	Category:
System:	Cretaceous	
Series:	Cretaceous granitic rocks	
Code:	Kg (decoded above as Era, System a	& Series)

Geologic Age and Rock Stratigraphic Unit Source: P.G. Schruben, R.E. Arndt and W.J. Bawiec, Geology of the Conterminous U.S. at 1:2,500,000 Scale - a digital representation of the 1974 P.B. King and H.M. Beikman Map, USGS Digital Data Series DDS - 11 (1994).



SITE NAME: Ramona Expressway	CLIENT: Hillmann Environmental Co.
ADDRESS: Ramona Expressway	CONTACT: Davis Tang
Perris CA 92571	INQUIRY #: 05601374.2r
LAT/LONG: 33.821374 / 117.163087	DATE: March 26, 2019 5:39 pm
	Convright © 2019 EDB, Inc. © 2015 TomTom Bel. 2015

# **GEOCHECK<sup>®</sup> - PHYSICAL SETTING SOURCE SUMMARY**

### DOMINANT SOIL COMPOSITION IN GENERAL AREA OF TARGET PROPERTY

The U.S. Department of Agriculture's (USDA) Soil Conservation Service (SCS) leads the National Cooperative Soil Survey (NCSS) and is responsible for collecting, storing, maintaining and distributing soil survey information for privately owned lands in the United States. A soil map in a soil survey is a representation of soil patterns in a landscape. The following information is based on Soil Conservation Service SSURGO data.

Soil Map ID: 1	
Soil Component Name:	GREENFIELD
Soil Surface Texture:	sandy loam
Hydrologic Group:	Class B - Moderate infiltration rates. Deep and moderately deep, moderately well and well drained soils with moderately coarse textures.
Soil Drainage Class:	Well drained
Hydric Status: Not hydric	
Corrosion Potential - Uncoated Steel:	Low
Depth to Bedrock Min:	> 0 inches
Depth to Watertable Min:	> 0 inches

Boundary				Classification		Saturated hydraulic	
Layer	Upper	Lower	Soil Texture Class	AASHTO Group	Unified Soil	conductivity micro m/sec	
1	0 inches	25 inches	sandy loam	Granular materials (35 pct. or less passing No. 200), Silty, or Clayey Gravel and Sand.	COARSE-GRAINED SOILS, Sands, Sands with fines, Silty Sand.	Max: 42 Min: 14	Max: 8.4 Min: 6.6
2	25 inches	42 inches	fine sandy loam	Granular materials (35 pct. or less passing No. 200), Silty, or Clayey Gravel and Sand.	COARSE-GRAINED SOILS, Sands, Sands with fines, Silty Sand.	Max: 42 Min: 14	Max: 8.4 Min: 6.6
3	42 inches	59 inches	loam	Granular materials (35 pct. or less passing No. 200), Silty, or Clayey Gravel and Sand.	COARSE-GRAINED SOILS, Sands, Sands with fines, Silty Sand.	Max: 42 Min: 14	Max: 8.4 Min: 6.6

# **GEOCHECK<sup>®</sup> - PHYSICAL SETTING SOURCE SUMMARY**

	Soil Layer Information						
	Bou	Indary		Classification		Saturated hydraulic	
Layer	Upper	Lower	Soil Texture Class	AASHTO Group	Unified Soil	conductivity micro m/sec	
4	59 inches	72 inches	stratified loamy sand to sandy loam	Granular materials (35 pct. or less passing No. 200), Silty, or Clayey Gravel and Sand.	COARSE-GRAINED SOILS, Sands, Sands with fines, Silty Sand.	Max: 42 Min: 14	Max: 8.4 Min: 6.6

Soil Map ID: 2	
Soil Component Name:	WILLOWS
Soil Surface Texture:	silty clay
Hydrologic Group:	Class D - Very slow infiltration rates. Soils are clayey, have a high water table, or are shallow to an impervious layer.
Soil Drainage Class:	Poorly drained
Hydric Status: Not hydric	
Corrosion Potential - Uncoated Steel:	High
Depth to Bedrock Min:	> 0 inches
Depth to Watertable Min:	> 0 inches

Soil Layer Information							
	Boundary			Classification		Saturated hydraulic	
Layer	Upper	Lower	Soil Texture Class	AASHTO Group	Unified Soil	conductivity micro m/sec	Soil Reaction (pH)
1	0 inches	9 inches	silty clay	Silt-Clay Materials (more than 35 pct. passing No. 200), Clayey Soils.	FINE-GRAINED SOILS, Silts and Clays (liquid limit 50% or more), Fat Clay.	Max: 0.42 Min: 0.01	Max: 9 Min: 8.5
2	9 inches	42 inches	clay	Silt-Clay Materials (more than 35 pct. passing No. 200), Clayey Soils.	FINE-GRAINED SOILS, Silts and Clays (liquid limit 50% or more), Fat Clay.	Max: 0.42 Min: 0.01	Max: 9 Min: 8.5

# **GEOCHECK<sup>®</sup> - PHYSICAL SETTING SOURCE SUMMARY**

### LOCAL / REGIONAL WATER AGENCY RECORDS

EDR Local/Regional Water Agency records provide water well information to assist the environmental professional in assessing sources that may impact ground water flow direction, and in forming an opinion about the impact of contaminant migration on nearby drinking water wells.

#### WELL SEARCH DISTANCE INFORMATION

DATABASE	SEARCH DISTANCE (miles)
Federal USGS	1.000
Federal FRDS PWS	Nearest PWS within 1 mile
State Database	1.000

### FEDERAL USGS WELL INFORMATION

		LOCATION
MAP ID	WELL ID	FROM TP
No Wells Found		

#### FEDERAL FRDS PUBLIC WATER SUPPLY SYSTEM INFORMATION

		LOCATION
MAP ID	WELL ID	FROM TP
No DWC Sustam Found		

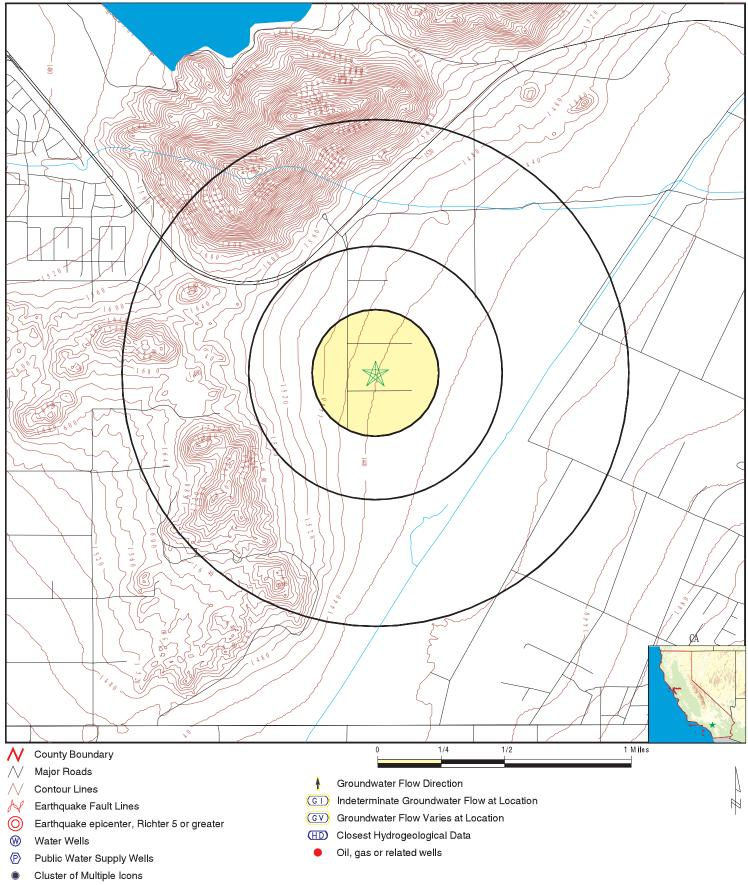
No PWS System Found

Note: PWS System location is not always the same as well location.

#### STATE DATABASE WELL INFORMATION

		LOCATION
MAP ID	WELL ID	FROM TP
No Wells Found		

## PHYSICAL SETTING SOURCE MAP - 05601374.2r



ADDRESS:	Ramona Expressway Ramona Expressway Perris CA 92571 33.821374 / 117.163087		Hillmann Environmental Co. Davis Tang 05601374.2r March 26, 2019 5:39 pm
		Converte	nht @ 2010 EDB Inc @ 2015 TomTom Bel 2015

## GEOCHECK® - PHYSICAL SETTING SOURCE MAP FINDINGS RADON

## AREA RADON INFORMATION

State Database: CA Radon

Radon Test Results

Zipcode	Num Tests	> 4 pCi/L
92571	1	0

#### Federal EPA Radon Zone for RIVERSIDE County: 2

```
Note: Zone 1 indoor average level > 4 pCi/L.
: Zone 2 indoor average level >= 2 pCi/L and <= 4 pCi/L.
: Zone 3 indoor average level < 2 pCi/L.
```

Federal Area Radon Information for RIVERSIDE COUNTY, CA

Number of sites tested: 12

Area	Average Activity	% <4 pCi/L	% 4-20 pCi/L	% >20 pCi/L
Living Area - 1st Floor	0.117 pCi/L	100%	0%	0%
Living Area - 2nd Floor	0.450 pCi/L	100%	0%	0%
Basement	1.700 pCi/L	100%	0%	0%

#### **TOPOGRAPHIC INFORMATION**

USGS 7.5' Digital Elevation Model (DEM)

Source: United States Geologic Survey

EDR acquired the USGS 7.5' Digital Elevation Model in 2002 and updated it in 2006. The 7.5 minute DEM corresponds to the USGS 1:24,000- and 1:25,000-scale topographic quadrangle maps. The DEM provides elevation data with consistent elevation units and projection.

Current USGS 7.5 Minute Topographic Map Source: U.S. Geological Survey

#### HYDROLOGIC INFORMATION

Flood Zone Data: This data was obtained from the Federal Emergency Management Agency (FEMA). It depicts 100-year and 500-year flood zones as defined by FEMA. It includes the National Flood Hazard Layer (NFHL) which incorporates Flood Insurance Rate Map (FIRM) data and Q3 data from FEMA in areas not covered by NFHL.

Source: FEMA Telephone: 877-336-2627 Date of Government Version: 2003, 2015

NWI: National Wetlands Inventory. This data, available in select counties across the country, was obtained by EDR in 2002, 2005 and 2010 from the U.S. Fish and Wildlife Service.

State Wetlands Data: Wetland Inventory

Source: Department of Fish and Wildlife Telephone: 916-445-0411

#### HYDROGEOLOGIC INFORMATION

AQUIFLOW<sup>R</sup> Information System

Source: EDR proprietary database of groundwater flow information

EDR has developed the AQUIFLOW Information System (AIS) to provide data on the general direction of groundwater flow at specific points. EDR has reviewed reports submitted to regulatory authorities at select sites and has extracted the date of the report, hydrogeologically determined groundwater flow direction and depth to water table information.

#### **GEOLOGIC INFORMATION**

#### Geologic Age and Rock Stratigraphic Unit

Source: P.G. Schruben, R.E. Arndt and W.J. Bawiec, Geology of the Conterminous U.S. at 1:2,500,000 Scale - A digital representation of the 1974 P.B. King and H.M. Beikman Map, USGS Digital Data Series DDS - 11 (1994).

#### STATSGO: State Soil Geographic Database

Source: Department of Agriculture, Natural Resources Conservation Service (NRCS) The U.S. Department of Agriculture's (USDA) Natural Resources Conservation Service (NRCS) leads the national Conservation Soil Survey (NCSS) and is responsible for collecting, storing, maintaining and distributing soil survey information for privately owned lands in the United States. A soil map in a soil survey is a representation of soil patterns in a landscape. Soil maps for STATSGO are compiled by generalizing more detailed (SSURGO) soil survey maps.

SSURGO: Soil Survey Geographic Database

Source: Department of Agriculture, Natural Resources Conservation Service (NRCS) Telephone: 800-672-5559

SSURGO is the most detailed level of mapping done by the Natural Resources Conservation Service, mapping scales generally range from 1:12,000 to 1:63,360. Field mapping methods using national standards are used to construct the soil maps in the Soil Survey Geographic (SSURGO) database. SSURGO digitizing duplicates the original soil survey maps. This level of mapping is designed for use by landowners, townships and county natural resource planning and management.

## PHYSICAL SETTING SOURCE RECORDS SEARCHED

#### LOCAL / REGIONAL WATER AGENCY RECORDS

FEDERAL WATER WELLS

PWS: Public Water Systems

Source: EPA/Office of Drinking Water

Telephone: 202-564-3750

Public Water System data from the Federal Reporting Data System. A PWS is any water system which provides water to at least 25 people for at least 60 days annually. PWSs provide water from wells, rivers and other sources.

PWS ENF: Public Water Systems Violation and Enforcement Data

Source: EPA/Office of Drinking Water

Telephone: 202-564-3750

Violation and Enforcement data for Public Water Systems from the Safe Drinking Water Information System (SDWIS) after August 1995. Prior to August 1995, the data came from the Federal Reporting Data System (FRDS).

USGS Water Wells: USGS National Water Inventory System (NWIS) This database contains descriptive information on sites where the USGS collects or has collected data on surface water and/or groundwater. The groundwater data includes information on wells, springs, and other sources of groundwater.

STATE RECORDS

Water Well Database Source: Department of Water Resources Telephone: 916-651-9648

California Drinking Water Quality Database

Source: Department of Public Health

Telephone: 916-324-2319

The database includes all drinking water compliance and special studies monitoring for the state of California since 1984. It consists of over 3,200,000 individual analyses along with well and water system information.

#### **OTHER STATE DATABASE INFORMATION**

California Oil and Gas Well Locations Source: Department of Conservation Telephone: 916-323-1779 Oil and Gas well locations in the state.

California Earthquake Fault Lines

Source: California Division of Mines and Geology

The fault lines displayed on EDR's Topographic map are digitized quaternary fault lines prepared in 1975 by the United State Geological Survey. Additional information (also from 1975) regarding activity at specific fault lines comes from California's Preliminary Fault Activity Map prepared by the California Division of Mines and Geology.

#### RADON

State Database: CA Radon Source: Department of Public Health Telephone: 916-210-8558 Radon Database for California

Area Radon Information

Source: USGS Telephone: 703-356-4020

The National Radon Database has been developed by the U.S. Environmental Protection Agency

(USEPA) and is a compilation of the EPA/State Residential Radon Survey and the National Residential Radon Survey. The study covers the years 1986 - 1992. Where necessary data has been supplemented by information collected at private sources such as universities and research institutions.

## PHYSICAL SETTING SOURCE RECORDS SEARCHED

EPA Radon Zones Source: EPA Telephone: 703-356-4020 Sections 307 & 309 of IRAA directed EPA to list and identify areas of U.S. with the potential for elevated indoor radon levels.

#### OTHER

Airport Landing Facilities: Private and public use landing facilities Source: Federal Aviation Administration, 800-457-6656

Epicenters: World earthquake epicenters, Richter 5 or greater Source: Department of Commerce, National Oceanic and Atmospheric Administration

California Earthquake Fault Lines: The fault lines displayed on EDR's Topographic map are digitized quaternary fault lines, prepared in 1975 by the United State Geological Survey. Additional information (also from 1975) regarding activity at specific fault lines comes from California's Preliminary Fault Activity Map prepared by the California Division of Mines and Geology.

### STREET AND ADDRESS INFORMATION

© 2015 TomTom North America, Inc. All rights reserved. This material is proprietary and the subject of copyright protection and other intellectual property rights owned by or licensed to Tele Atlas North America, Inc. The use of this material is subject to the terms of a license agreement. You will be held liable for any unauthorized copying or disclosure of this material.

# **APPENDIX F**

**OTHER DOCUMENTS** (where applicable)



John Snyder AGRICULTURAL COMMISSIONER/ SEALER OF WEIGHTS & MEASURES

Riverside County

Agricultural Commissioner's Office 4080 Lemon Street, Room 19, PO Box 1089, Riverside, CA 92502-1089 Phone: (951) 955-3045 FAX (951) 955-3047 <u>http://www.rivcoag.org</u>

## **REQUEST FOR PUBLIC RECORDS**

A. REQUESTOR:			DATE:				
Davis Tang	3/22/18						
COMPANY:		MBER (DAYTIME):					
Hillmann Consulting	/14-63	34-9500					
MAILING ADDRESS:	CITY/STATE:		ZIP CODE:				
1745 W. Orangewood Ave. Suite 110	Orange		92868				
E-MAIL ADDRESS: dtang@hillmanngroup.com							
B. I request the following records from the Riverside County Agricultural Commissioner's Office pertaining to: ✓ WEIGHTS & MEASURES Other Program - Please Specify:							
Please describe desired records in detail:							
We would like to request any information your office has regarding restricted material permits within the RCAC							
database. If any records are located, we would like to obtain copies or schedule a file review. If no records are available or this property is not within your jurisdiction, please contact me to confirm. Thank you for your assistance.							
Site: APNs:							
307-070-003, 307-070-004, 307-070-005m 307-080-005, 307-080-006, 307-080-007, 307-080-008, 307-090-001, <u>307-090-002, 307-090-004, 307-090-005, 307-090-006, 307-100-001, 307-100-003, 307-100-004, 307-100-005,</u>							
307-100-003, 307-100-004, 307-100-003, 307-000-008, 307-100-001, 307-100-003, 307-100-004, 307-100-003, 307-100-004, 307-100-003, 307-100-004, 307-100-003, 307-100-004, 307-100-003, 307-100-004, 307-100-003, 307-100-004, 307-100-003, 307-100-004, 307-100-005, 307-100-004, 307-100-004, 307-100-005, 307-100-004, 307-100-005, 307-100-004, 307-100-005, 307-100-004, 307-100-005, 307-100-004, 307-100-005, 307-100-004, 307-100-005, 307-100-004, 307-100-005, 307-100-004, 307-100-005, 307-100-005, 307-100-005, 307-100-005, 307-100-005, 307-100-005, 307-200-001, 307-200-002, 307-230-019, 307-230-020 in							
Perris, CA							
(Attach Additional Sheet If Required)							
C. I request these records in the following format:							
Review records in person No Fee							
Fax records (existing format) No Fee							
E-Mail records (existing format) No Fee							
Copies \$.50 per page for first copy; \$.50 per copy for subsequent copies of same page (8 <sup>1</sup> / <sub>2</sub> " x 11" size paper)							
Data compilation, extraction, programming, reformatting \$per hour							
Signature of Requestor: Davis Tang	Digitally signed by Davis Tang DN: cn=Davis Tang, o, ou, email=di Date: 2017.12.12 10:20:08 -08'00'	ang@hillmanngroup.com, c	:=US				
Please complete all boxes A - C Thank-you							

# APPENDIX G

# PROJECT PERSONNEL QUALIFICATIONS



# Christopher Baker, LEED AP

Vice President of Operations

## **EDUCATION:**

B.A. Economics, University of Maryland

### **CERTIFICATIONS:**

LEED Accredited Professional

NIOSH 582 Certified

EPA AHERA Asbestos Inspector/Management Planner Certified

EPA AHERA Project Designer/Supervisor Certified

State of VA Licensed Asbestos Inspector/Management Planner

State of VA Licensed Asbestos Project Monitor

AIHA Asbestos Analyst Registry Board Approved ID# 4593

EPA Trained in IAQ Evaluation and Remediation

**Radiation Safety Trained** 

Scitec XRF Operator's License

Trained/certified in accordance with 29 CFR 1910.146 permit-required confined spaces.

## YEARS OF EXPERIENCE:

With Hillmann: 27 years

Total: 27 years

## **PROFESSIONAL EXPERIENCE:**

Mr. Baker is the Vice President of Operations at Hillmann, responsible for business operations, fiscal management and field staff management throughout the company. Mr. Baker is responsible for the performance and management of industrial hygiene services, IAQ Investigations, Mold & Moisture Investigations, Asbestos and Lead Paint Investigations on 20,000,000+ square feet in commercial, office, retail, government, school and multi-family residential settings. He responds and coordinates restoration response following disasters, fires, pipe breaks, etc. Mr. Baker is an ASTM Qualified Environmental Professional for the performance of Phase I and Phase II Environmental Site Assessments. He writes remedial specifications and Operation & Maintenance (O&M) Programs for commercial and residential buildings and co-wrote Standard Operating Procedure for heavy construction contractors working in naturally occurring asbestos.

He also acts as a primary point of contact for multiple high-profile, nationwide clients and is frequently requested to help solve difficult situations and regulatory issues.

As a LEED AP, Mr. Baker provides green building services toward LEED accreditation in the Sustainable Sites, Water Efficiency, Energy & Atmosphere, Materials & Resources, Indoor Environmental Quality and Innovation & Design categories. He prepares sustainable strategies to enhance indoor environments including moisture management, hazardous materials compliance, indoor air quality management, pollutant source control and ventilation effectiveness. Mr. Baker also implements systems maintenance practices, water conservation programs and energy efficient building operation plans to reduce environmental impacts.

Representative experience includes:

## **Tishman Speyer Properties, Various locations nationwide:** Hillmann has been providing the complete environmental program for Tishman Speyer's properties since 1987. Our services include phase I environmental site assessments, subsurface investigations, site remediation oversight, asbestos surveys, air monitoring, bid administration, O&M programs, employee training, industrial hygiene and indoor air quality programs. The estimated contract value is \$1,000,000 annually. Mr. Baker functions as a Project Principal, Project Manager and Environmental Assessor. This project is ongoing.

**Citigroup – Complete Environmental Program, Various locations nationwide:** Mr. Baker is the Project Principal, Project Manager and Environmental Assessor for this contract on which Hillmann has been providing complete environmental program including Phase I environmental site assessments, Phase II environmental site assessments, asbestos and lead surveys, air monitoring, bid administration and O&M programs, industrial hygiene and indoor air quality programs, geology services, radon testing and hazardous materials assessments. Estimated cost to date: \$8,250,000. This project is ongoing.



J.C. Penney Company, Inc., Various locations nationwide: Since 1994, Hillmann has been providing complete environmental consulting for J.C. Penney including: Phase I & II ESA's, IAQ, Mold, Asbestos, Lead, Water testing, from identification through testing through remediation. Mr. Baker's role included Project Manager and Environmental Assessor responsibilities. Estimated cost to date: \$4,000,000. This project is ongoing.

**Verizon Environmental Services, Various locations nationwide:** Since 1996, Hillmann has been providing Verizon with asbestos and lead investigations, abatement design, air monitoring and mold and water sampling and emergency response services including IAQ, noise, confined space, characterization, and ventilation evaluation. Mr. Baker functions as Project Manager on this contract. Estimated cost to date: \$12,600,000. This project is ongoing.

**Mill Creek Realty Trust, Various nationwide locations:** Mr. Baker is the Project Principal and Project Manager for this Client since 2002 as Hillmann provides expertise and guidance on moisture intrusion and microbial issues encountered during construction projects and within their occupied multi-family residential buildings. Assisted in the development of MCRT's moisture protection program, conduct pro-active inspections, conduct incident response investigations and oversee restoration. Additionally conduct hazardous material inspections for demolition purposes. Cost \$500,000 to date. These projects are ongoing.

**General Growth Properties, Various nationwide facilities:** National service agreement for phase I site assessments and hazardous materials surveys, including asbestos surveys and investigations, project monitoring, mold work, bulk sampling and analysis. Mr. Baker is the Project Principal and Project Manager on the contract. This project is ongoing. Cost: \$750,000.

**Wexford Development, LLC, Various locations nationwide:** Hillmann provides complete environmental consulting for this client including Phase I & II ESA's, UST removal, IAQ, mold, asbestos, lead, and water testing. Mr. Baker functions as a Project Principal, Project Manager and Environmental Assessor in its execution. Cost: \$254,000. This project is ongoing.

**Clark Construction, Various locations Metro Washington DC:** Mr. Baker is the Project Principal and Project Manager for this Client as Hillmann provides expertise and guidance on moisture intrusion and microbial issues encountered during construction projects. Assisted in the development of Clark's moisture protection program, conduct pro-active inspections, conduct employee training, conduct incident response investigations and oversee restoration. Cost \$150,000 to date. These projects are ongoing.

**Tyson's Corner Center, McLean, VA:** Hillmann is providing asbestos and lead surveys and remediation oversight, UST services, IAQ and mold services, and Phase I environmental site assessments for this ongoing contract. Mr. Baker functions as the Project Principal, Project Manager and Field Technician. Cost: \$600,000. This project is



## ongoing.

**Diocese of Arlington, Fairfax & Arlington Counties, VA:** Mr. Baker is the Project Principal and Project Manager overseeing asbestos, IAQ, lead and mold consulting services. Over 250 projects have been completed in 53 different buildings. The Diocese is a continuous client since 1989. Cost: \$500,000

**Fairfax County Public Schools, Fairfax County, VA:** As Project Principal and Project Manager for this contract, Mr. Baker provided oversight and management for this asbestos, lead and mold consulting as well as various Indoor Air Quality projects. A total of 236 projects were completed in over 50 different school/center/office buildings without incident. Cost: \$125,000 annually.

**St. Anselm's Abbey and School, Washington, DC:** Mr. Baker is responsible for Project Management and Field Technician Services on this ongoing asbestos and lead investigation contract, and 3 year AHERA re-inspections. Cost: \$15,000.

**Tishman Speyer Properties: Subsurface Investigation and Soil** Segregation on a City Block, Washington, DC: Hillmann was retained to perform subsurface investigations and soil segregation on a city block slated for construction. Several Phase II subsurface investigations were conducted on the site to determine environmental impacts to soil and groundwater. Subsurface investigations were conducted with both direct push and hollow stem auger technology. Analytical results indicated soil and groundwater contamination from metals and PAH compounds. Hillmann performed the process of advancing borings within the footprint of the planned excavation to pre-classify soils for regulatory disposal. Our team was then responsible for complete oversight of the segregation and disposal of impacted soil. Based on semi-volatile compounds identified in the soil from past use, Hillmann designed an injection program whereby a reagent was introduced into the excavation footprint. The injection program was 100% successful in removing all compounds above regulatory criteria. Metals were successfully removed and all residual PAH compounds remediated with a no further action letter received from the regulating agency. Mr. Baker serves as Project Principal, Project Manager and Environmental Assessor for this project, which completed in 2009. Cost \$147,000.