Report Date: May 2021 (revised)

# Addendum Phase I Cultural Resources Assessment for the Stoneridge Project, Offsite Intersection Improvement Areas, Riverside County, California

**U.S. Geological Survey7.5-minute Quadrangles:** Perris (1967 photorevised 1979)

# **Owner Applicant:**

Richland Planned Communities, Inc. 3161 Michelson Drive, Suite 425, Irvine, CA 92612 (949) 261-7010

# **Prepared For:**

County of Riverside Planning Department 4080 Lemon Street, 12<sup>th</sup> Floor, Riverside, CA 92501 (951) 955-2873

# **Prepared By:**

Principal Investigator: Lisa Westwood, RPA ECORP Consulting, Inc., 215 N. Fifth Street, Redlands, CA 92374 (909) 307-0046

**Keywords:** Perris, Riverside County, Serrano, Gabrielino, intersection improvements

**Results:** No previously recorded resources are present within the proposed intersection improvement locations.

**Report Preparers:** Lisa Westwood, RPA and Shannon Joy (909) 307-0046

**Field Personnel:** No fieldwork was conducted for this addendum.

Riverside County Project Numbers: GPA190008, SP00239A01

**Riverside County APN**: Not applicable, Public ROW

#### MANAGEMENT SUMMARY

This report serves as an addendum to the Phase I Cultural Resources Assessment for the Stoneridge Project near Perris in Riverside County, California that was previously submitted to the County in July 2019. Since that time, additional off-site improvement areas were identified that were not known at the time. The offsite areas are inclusive of four existing intersection locations with six roadway improvement areas. These locations are all currently obscured by impervious materials. Therefore, in 2021, on behalf of Richland Planned Communities, Inc., ECORP Consulting, Inc. conducted a supplemental cultural resources records search of the offsite intersection road improvement areas associated with the development of the Stoneridge Specific Plan Project. A field survey would not be informative, given that there is no exposed ground surface to examine.

The addendum included a records search, literature review, and historic image review. On March 8, 2021, a cultural resources records search was requested from the Eastern Information Center (EIC) at the University of California, Riverside. The records search results received in May 2021 indicated that seven cultural resources investigations have been previously conducted within a 0.5-mile search radius of the Project Area between 1989 and 2019. The records search results indicated that 114 cultural resources were previously identified within a 0.5-mile radius of the study area. None of these resources are located within the six improvement areas.

On March 8, 2021, a search of the Sacred Lands File was requested from the Native American Heritage Commission (NAHC). The results of the Sacred Lands File search by the NAHC did not indicate the presence of any Native American cultural resources within one mile of the Project Area.

Because the ground surface is not accessible for field survey until project construction, ECORP recommends that a professional archaeological monitor be present during ground disturbance at these locations.

i

#### **TABLE OF CONTENTS**

l.	INTR	RODUCTION AND SETTING	1				
	a.	Project Description	1				
	b.	Project Location	1				
	C.	USGS Quad Location	1				
	d.	Personnel Qualifications	1				
	e.	Topographic Description and Elevation	2				
	f.	Disturbance and Present Land Use	2				
	g.	Vegetation	2				
	h.	Geology	2				
II.	PRE-	PRE-CONTACT CONTEXT					
	a.	a. Regional Prehistory					
	b.	Summary of Known Archaeology in the Project Area	7				
	C.	Ethnohistory	7				
III.	HISTORIC CONTEXT						
	a.	Historic Periods	9				
	b.	Historic-Period Native American Settlement	12				
IV.	MET	METHODS					
	a.	Records Search Methods	12				
V.	RESULTS						
	a.	Records Search Results	13				
	b.	NAHC Sacred Lands File Search Results	15				
VI.	RECO	OMMENDED MITIGATION	15				
VII.	CERT	TIFICATION	16				
VIII.	REFE	RENCES CITED	17				
LIST (	OF TAB	<u>BLES</u>					
Table	1. Off-	site Area Soil Types	3				

# **APPENDICES**

Appendix A - Maps

Appendix B - Personnel Qualifications

Appendix C - Records Search Results (CONFIDENTIAL)

Appendix D - Native American Correspondence (CONFIDENTIAL)

Appendix E - Level of Significance Checklist

#### **LIST OF ACRONYMS AND ABBREVIATIONS**

AB 52 Assembly Bill 52

APE Area of potential effects
APN Assessor's Parcel Number
AT&SF Atchison, Topeka, & Santa Fe

BP Before Present

CCR California Code of Regulations
CEQA California Environmental Quality Act
CRHR California Register of Historical Resources
DPR Department of Parks and Recreation

EIC Eastern Information Center

I-215 Interstate 215

MLD Native American Most Likely Descendant
NAHC Native American Heritage Commission
NETROnline Nationwide Environmental Title Research

NHPA National Historic Preservation Act

NPS National Park Service

NRHP National Register of Historic Places

PRC Public Resources Code

RPA Registered Professional Archaeologist

SB 18 Senate Bill 18

UCSB University of Santa Barbara
USDA U.S. Department of Agriculture's

USGS U.S. Geological Survey

#### I. INTRODUCTION AND SETTING

# a. Project Description

The purpose of the proposed offsite work is to improve the roadway intersections along the truck route so construction equipment and commercial trucks can safely maneuver in support of the larger Stoneridge Project proposed by Richland Planned Communities, Inc. This study serves as an addendum to the Phase I Cultural Resources Assessment for the Stoneridge Project, Riverside County, California, report that was previously submitted to the County in July 2019 (Blumel and Cunningham 2019). This addendum records search review covers only the offsite intersection improvement areas associated with the larger Stoneridge Project. The total Project Area for the offsite intersection improvement areas consists of six roadway improvement areas located at four different intersections.

# b. Project Location

The offsite areas consist of four intersections with lane improvements located at the southeastern corner of Nuevo Road and Dunlap Drive, two lane improvements at the southeastern corner of San Jacinto Avenue and Redlands Avenue, the southwestern corner of San Jacinto Avenue and Dunlap Drive, and two roadway improvement areas located on Redlands Avenue (Appendix A). The intersections are located east and northeast of the City of Perris and near the Community of Nuevo.

#### c. USGS Quad Location

As shown on the U.S. Geological Survey (USGS) 7.5-minute Perris, California topographic quadrangle map (1967, photorevised 1979), the Project Area is located in Sections 27, 28, and 32, of Township 4 South, Range 3 West of the San Bernardino Base and Meridian (Appendix A).

#### d. Personnel Qualifications

All phases of the cultural resources investigation were supervised by Registered Professional Archaeologist (RPA) Lisa Westwood, who meets the Secretary of the Interior's Professional Qualifications Standards for prehistoric and historical archaeologist.

Lisa Westwood is an RPA with more than 26 years of cultural resource management experience. She exceeds the Secretary of the Interior's Professional Qualifications Standards for prehistoric and historic archaeologist, holding a B.A. degree in Anthropology and an M.A. degree in Anthropology (Archaeology). Currently, she serves as Director of Cultural Resources for ECORP, as principal investigator and task manager for cultural resources services required for compliance with Section 106 of the NHPA and CEQA. A resume is provided in Appendix B.

Shannon Joy is a Project Assistant and has more than two years of experience in cultural resources management in California. She is currently completing her B.A. in Anthropology (Archaeology) and has participated in all aspects of archaeological fieldwork, including survey, test excavation, data recovery, and months of archaeological laboratory and curation experience.

## e. Topographic Description and Elevation

The offsite improvement areas are located in Riverside County, in the City of Perris and near the unincorporated community of Nuevo, southeast of the City of Moreno Valley, and northwest of the City of Hemet. The Project Area is situated at an elevation 1,453 feet above mean sea level in the San Jacinto Valley, located east of the Santa Ana Mountains and west of the San Jacinto Mountains. The San Bernardino Mountains are to the north.

Topography within the majority of the offsite Project area is relatively flat, however the surrounding landscape contains a mix of flat agricultural land and steep hills with rocky outcrops. The climate of the Project Area is somewhat comparable to the high deserts of southern California, though with a more moderate coastal temperature range than the inland deserts.

#### f. Disturbance and Present Land Use

The offsite improvement areas consist of paved roads and graded road shoulders. Roadways within the area of potential effects (APE) have been in existence since at least the latter half of the twentieth century. Historic aerial photographs show that the majority of the Project Area vicinity was historically used for agriculture from 1938 to the present (Nationwide Environmental Title Research [NETROnline] 2021; University of California, Santa Barbara [UCSB] Library 2019). However, modern residential development has reduced the number of agricultural properties along the roadway alignments.

The surrounding region is utilized for residential, agricultural, water supply infrastructure, and recreational purposes, with notable increases in residential use since the late 1970s. Some land still sits vacant. Investment in community-oriented projects are evident in the presence of extensive housing developments.

# g. Vegetation

Little if any vegetation is present within the proposed intersection improvement areas, as they currently are existing intersections with impervious surfaces. Vegetation surrounding each intersection location slightly varies. Nuevo Road and Dunlap Drive is surrounded by mostly residential development to the northwest, southwest and southeast, with a mostly undeveloped parcel to the northeast. The intersection of Dunlap Drive and San Jacinto Avenue is surrounded by undeveloped agricultural land containing annual grassland. The intersection of East San Jacinto and Redlands Avenue is surrounded by mostly developed land with the Riverside County Department of Public Social Services office and the Bob Long Park located north of East San Jacinto and east of Redlands Avenue. Sparse patches of undeveloped land containing ornamental trees border the intersection adjacent to the buildings' parking lot.

# h. Geology

Local geology contains a mix of very old plutonic rocks of peninsular ranges (qdh) forming the hills to the northeast of the offsite areas, and a series of alluvial fans. The alluvial fans that border the plutonic hills consist of late Pleistocene alluvium (Qoa) with more recent alluvial sediments (Qa) dating to the Holocene located within the rest of the offsite areas (Dibblee 2003).

According to the U.S. Department of Agriculture's (USDA's) Web Soil Survey website (USDA 2021), four soil types are located within the intersection improvement areas (table 1); however, the APEs are paved roadways.

Table 1. Off-site Area Soil Types								
Soil Type	Slope	Drainage Class	Frequency of Flooding	Parent Material				
Exeter sandy loam (EnA)	0 to 2 percent slopes	Well-drained	Rare	Alluvium derived from granite				
Domino fine sandy loam, saline alkali (Dt)	0 to 2 percent slopes	Moderately well-drained	Rare	Alluvium derived from granite				
Domino silt loam, saline alkali (Dv)	0 to 2 percent slopes	Moderately well-drained	Rare	Alluvium derived from granite				
Willows silty clay, deep, strongly saline alkali (Wn)	0 to 2 percent slopes	Poorly drained	Rare	Alluvium derived from mixed sources				

#### II. PRE-CONTACT CONTEXT

# a. Regional Prehistory

#### a.1 Paleo-Indian Period/Terminal Pleistocene (12,000 to 10,000 Before Present [BP])

The first inhabitants of southern California were big game hunters and gatherers exploiting extinct species of Pleistocene megafauna (e.g., mammoth and other Rancholabrean fauna). Local "fluted point" assemblages composed of large spear points or knives are stylistically and technologically similar to the Clovis Paleo-Indian cultural tradition dated to this period elsewhere in North America (Moratto 1984). Archaeological evidence for this period in southern California is limited to a few small temporary camps with fluted points found around late Pleistocene lake margins in the Mojave Desert and around Tulare Lake in the southern San Joaquin Valley. Single points are reported from Ocotillo Wells and Cuyamaca Pass in eastern San Diego County and from the Yuha Desert in Imperial County (Rondeau et al. 2007).

# a.2 Early Archaic Period/Early Holocene (10,000 to 8,500 BP)

Approximately 10,000 years ago, at the beginning of the Holocene, warming temperatures and the extinction of the megafauna resulted in changing subsistence strategies with an emphasis on hunting smaller game and increasing reliance on plant gathering. Previously, Holocene sites were represented by only a few sites and isolates from the Lake Mojave and San Dieguito Complexes found along former lakebeds and grasslands of the Mojave Desert and in inland San Diego County. More recently, southern California Early Holocene sites have been found along the Santa Barbara Channel (Erlandson 1994), in western Riverside County (Grenda 1997; Goldberg 2001), and along the San Diego County coast (Gallegos 1991; Koerper et al. 1991; Warren 1967).

The San Dieguito Complex was defined based on material found at the Harris site (CA-SDI-149) on the San Dieguito River near Lake Hodges in San Diego County. San Dieguito artifacts include large leaf-shaped points; leaf-shaped knives; large ovoid, domed, and rectangular end and side scrapers; engraving tools; and crescentics (Koerper et al. 1991). The San Dieguito Complex at the Harris site dates to 9,000 to 7,500 Before Present (BP) (Gallegos 1991). However, sites from this time period in coastal San Diego County have yielded artifacts and subsistence remains characteristic of the succeeding Encinitas Tradition, including manos, metates, core-cobble tools, and marine shell (Gallegos 1991; Koerper et al. 1991).

## a.3 Encinitas Tradition or Milling Stone Period/Middle Holocene (8,500 to 3,500 BP)

The Encinitas Tradition (Warren 1968) and the Milling Stone Period (Wallace 1955) refer to a long period of time during which small mobile bands of people who spoke an early Hokan language (possibly proto-Yuman) foraged for a wide variety of resources including hard seeds, berries, and roots/tubers (yucca in inland areas), rabbits and other small animals, and shellfish and fish in coastal areas. Sites from the Encinitas Tradition consist of residential bases and resource acquisition locations. Residential bases have hearths and fire-affected rock indicating overnight stays and food preparation. Residential bases along the coast have large amounts of shell and are often termed shell middens. The resource acquisition locations have no evidence for overnight stays.

The Encinitas Tradition as originally defined (Warren 1968) applied to all of the non-desert areas of southern California. Recently, four patterns within the Encinitas Tradition have been proposed that apply to different regions of southern California (Sutton and Gardner 2010). The Greven Knoll Pattern pertains to southwestern San Bernardino County and western Riverside County (Sutton and Gardner 2010). Each of the patterns is divided into temporal phases.

The Encinitas Tradition in southwestern San Bernardino County and western Riverside County is the Greven Knoll Pattern (Sutton and Gardner 2010). Greven Knoll I (9,400 to 4,000 BP) has abundant manos and metates. Projectile points are few and are mostly Pinto points. Greven Knoll II (4,000-3,000 BP) has abundant manos and metates and core tools. Projectile points are mostly Elko points. The Elsinore site on the east shore of Lake Elsinore was occupied during Greven Knoll I and Greven Knoll II. During Greven Knoll I faunal processing (butchering) took place at the lakeshore and floral processing (seed grinding), cooking, and eating took place farther from the shore. The primary foods were rabbit meat and seeds from grasses, sage, and ragweed. A few deer, waterfowl, and reptiles were consumed. The recovered archaeological material suggests that a highly mobile population visited the site at a specific time each year. It is possible that their seasonal round included the ocean coast at other times of the year. These people had an unspecialized technology as exemplified by the numerous crescents, a multi-purpose tool. The few projectile points suggest that most of the small game was trapped using nets and snares (Grenda 1997). During Greven Knoll II, which included a warmer drier climatic episode known as the Altithermal, it is thought that populations in interior southern California concentrated at oases and that Lake Elsinore was one of these. The Elsinore site (CA-RIV-2798) is one of five known Middle Holocene residential sites around Lake Elsinore. Tools were mostly manos, metates, and hammerstones. Scraper planes were absent. Flaked- stone tools consisted mostly of utilized flakes used as scrapers. The Elsinore site during the

Middle Holocene was a "recurrent extended encampment", which could have been occupied during much of the year.

The Encinitas Tradition lasted longer in inland areas because Takic speakers did not move east into these areas until circa 1,000 BP. Greven Knoll III (3,000 to 1,000 BP) is present at the Liberty Grove site in Cucamonga (Salls 1983) and at sites in Cajon Pass that were defined as part of the Sayles Complex (Kowta 1969). Greven Knoll III sites have a large proportion of manos and metates and core tools as well as scraper planes. Kowta (1969) suggested the scraper planes may have been used to process yucca and agave. The faunal assemblage consists of large quantities of lagomorphs (rabbits and hares) and lesser quantities of deer, rodents, birds, carnivores, and reptiles.

#### a.4 Late Holocene (3,500 to 150 BP)

The native people of southern California (north of a line from Agua Hedionda to Lake Henshaw in San Diego County) spoke Takic languages that form a branch or subfamily of the Uto-Aztecan language family. The Takic languages are divided into the Gabrielino-Fernandeño language, the Serrano-Kitanemuk group (the Serrano, which includes the Vanyume dialect] and Kitanemuk languages), the Tataviam language, and the Cupan group (the Luiseño-Juaneño language, the Cahuilla Language, and the Cupeño language) (Golla 2011). According to Sutton (2009), Takic speakers occupied the southern San Joaquin Valley before 3,500 BP. Perhaps as a result of the arrival of Yokutsan speakers (a language in the Penutian language family) from the north, Takic speakers moved southeast. The ancestors of the Kitanemuk moved into the Tehachapi Mountains and the ancestors of the Tataviam moved into the upper Santa Clara River drainage.

With the arrival of the Takic speakers, settlement and subsistence systems changed. Mobility was greatly decreased compared to the Encinitas Tradition and small groups of related people lived in semipermanent residential bases near a water source. Subsistence changed from a mobile foraging pattern to a collector pattern (Binford 1980). People collected resources and brought them back to the residential base. People stayed overnight in temporary camps when away from the residential base.

Six phases have been defined on the mainland (Angeles I – Angeles VI). Angeles I, II, and III (3,500 to 1,250 BP) correspond with the Intermediate Horizon first defined by Wallace (1955). Mortars and pestles were first used during this period, which probably indicates the beginning of acorn exploitation. Acorns required greater processing time but were storable and contributed to a greater degree of sedentism. Lithic technology was more focused on making flake tools rather than core tools, as in the previous Encinitas Tradition. Large projectile points, including Elko points, indicate that hunting was probably still accomplished with the *atlatl* or spear thrower.

Angeles IV, V, and VI (1,250 to 150 BP) correspond with the Late Prehistoric Horizon as originally defined by Wallace (1955).

The complex hunter-gatherer cultures encountered by the Spaniards in southern California developed during the Late Prehistoric Period. People lived in villages of up to 250 people located near permanent water and a variety of food sources. Each village was typically located at the center of a defended territory from which resources for the group were gathered. Small groups left the village for short periods

of time to hunt, fish, and gather plant foods. While away from the village, they established temporary camps and created locations where food and other materials were processed. Archaeologically, such locations are evidenced by manos and metates for seed grinding, bedrock mortars for acorn pulverizing, and lithic scatters indicating manufacturing or maintenance of stone tools (usually made of chert) used in hunting or butchering. Overnight stays in field camps are evidenced by fire-affected rock used in hearths.

The beginning of Angeles IV is marked by the introduction of the bow and arrow, which made deer hunting more efficient. The bow and arrow were also used in wars for territorial defense. One of the most important food resources for inland groups was acorns gathered from oak groves in canyons, drainages, and foothills. Acorn processing was labor intensive, requiring grinding in a mortar and leaching with water to remove tannic acid (Basgall 1987). Many of the mortars are bedrock mortars. Seeds from sage and grasses, goosefoot, and California buckwheat were collected and ground into meal with manos and metates. Seeds were used as the storable staple in areas which lacked acorn-producing oak groves. Protein was supplied through the meat of deer, rabbits, and other animals, hunted with bow and arrow or trapped using snares, nets, and deadfalls. On the coast, fish were obtained using shell fishhooks and nets.

Trade among local groups and inland and coastal groups was important as a means of obtaining resources from outside the local group's territory. Items traded over long distances included obsidian from the Obsidian Butte source in Imperial County and from the Coso source in Inyo County, steatite bowls and ornaments from Catalina Island, shell beads and ornaments from the Santa Barbara Channel area, rabbit skins and deer hides from the interior, and dried fish and shellfish from the coast. Acorns, seeds, and other food resources were probably exchanged locally.

#### a.5 Palomar Tradition (1,250 to 150 BP)

Takic people moved south into southern Orange County after 1,250 BP and became the ancestors of the Juaneño. Takic people moved inland from southern Orange County about 1,000 BP, becoming the ancestors of the Luiseño, Cupeño, and Cahuilla. At the same time, Takic people from the Kitanemuk area moved east along the northern slopes of the San Gabriel Mountains and spread into the San Bernardino Mountains and along the Mojave River, becoming the ancestors of the Serrano and the Vanyume. Although Sutton (2011) believes that Yuman speakers living in these inland areas adopted Takic languages and that Takic speakers did not physically replace the Yuman speakers, this is considered unlikely because settlement and subsistence systems in inland areas were the same as those characteristic of the Takic peoples of the coast.

The material culture of the inland areas where Takic languages were spoken at the time of Spanish contact is part of the Palomar Tradition (Sutton 2011). San Luis Rey I Phase (1,000 BP to 500 BP) and San Luis Rey II Phase (500 BP to 150 BP) pertain to the area occupied by the Luiseño at the time of Spanish contact. The Peninsular I (1,000 BP to 750 BP), II (750 BP to 300 BP), and III (300 BP to 150 BP) Phases are used in the areas occupied by the Cahuilla and Serrano (Sutton 2011).

San Luis Rey I is characterized by Cottonwood Triangular arrow points, use of bedrock mortars, stone pendants, shell beads, quartz crystals, and bone tools. San Luis Rey II sees the addition of ceramics, including ceramic cremation urns, red pictographs on boulders in village sites, and steatite arrow

straighteners. San Luis Rey II represents the archaeological manifestation of the antecedents of the historically known Luiseño (Goldberg 2001). There were a series of small permanent residential bases at water sources during San Luis Rey I, each occupied by a kin group (probably a lineage). During San Luis Rey II, people from several related residential bases moved into a large village located at the most reliable water source (Waugh 1986). Each village had a territory that included acorn harvesting camps at higher elevations. Villages have numerous bedrock mortars, large dense midden areas with a full range of flaked-and ground-stone tools, rock art, and a cemetery.

# b. Summary of Known Archaeology in the Project Area

The records search failed to indicate the presence of previously recorded cultural resources located within a 0.5-mile of each intersection improvement location. Other sites, shown in Appendix C, are located within 0.5 mile of the intersections and consist of a mix of prehistoric (pre-contact) and historic-period sites; however, the majority consist of precontact milling sites located within the Bernasconi hills to the northeast of the Project Area. Pre-contact occupation sites are also present within the Project vicinity, as are sites containing rock art and a rock shelter site. One occupation site (P-33-003389), located near the Lakeview Mountains along the south facing slopes of the granitic hills on the northern side of Nuevo Road contained a rock shelter with associated bedrock milling features, chipped stone debris, charcoal and burned bone and clay (Hathaway and Mckenna 1989). In summary, although there are recorded sites within 0.5 mile, there are no previously recorded sites located within the intersection improvement areas, and because these areas are obscured by impervious surfaces, a field survey was not performed. This assessment had to draw from other lines of evidence, such as records search information and map review.

# c. Ethnohistory

The Project Area is located within the territory known to have been occupied by the Luiseño group of Native Americans, and near territory occupied the Cahuilla group of Native Americans, at the time of contact with Europeans, around AD 1769.

**Luiseño**: The Luiseño are a Takic-speaking people who occupied what is now western Riverside County and northern San Diego County (the San Luis Rey River drainage) in prehistoric and historic times. The term Luiseño was given by the Spanish to the native groups who were living in this area and who were forcibly removed to Mission San Luis Rey. The Luiseño believe the world was created in the area now known as Temecula and that they have been here since the beginning of time.

The Luiseño lived in sedentary and autonomous village groups, each with specific subsistence territories encompassing hunting, collecting, and fishing areas. Villages were typically located in valley bottoms, along streams, or along coastal strands near mountain ranges where water was available and village defense was possible. Inland populations had access to fishing and gathering sites on the coast, which they used during the winter months (Bean and Shipek 1978).

Luiseño subsistence was centered around the gathering of acorns, seeds, greens, bulbs, roots, berries, and other vegetal foods. This was supplemented with hunting mammals such as deer, antelope, rabbit, woodrat, ground squirrels, and mice, as well as quail, doves, ducks, and other birds. Bands along the coast

also exploited marine resources, such as sea mammals, fish, crustaceans, and mollusks. Inland, trout and other fish were taken from mountain streams (Bean and Shipek 1978).

Hunting was carried out both individually and by organized groups. Tool technology for food acquisition, storage, and preparation reflects the size and quantity of items procured. Small game was hunted with the use of curved throwing sticks, nets, slings, or traps. Bows and arrows were used for hunting larger game. Dugout canoes, basketry fish traps, and shell hooks were used for near-shore ocean fishing. Coiled and twined baskets were made for food gathering, preparation, storing, and serving. Other items used for food processing included large shallow trays for winnowing chaff from grain, ceramic and basketry storage containers, manos and metates for grinding seeds, and ceramic jars for cooking (Bean and Shipek 1978).

Villages had hereditary chiefs who controlled religious, economic, and territorial activities (Bean and Shipek 1978, Boscana 1933). An advisory council of ritual specialists and shamans was consulted for environmental and other knowledge. large villages located along the coast or in inland valleys may have had more complex social and political structures than settlements controlling smaller territories (Bean and Shipek 1978, Strong 1929).

Most Luiseño villages contained a ceremonial structure, enclosed by circular fencing and located near the center of the village. Houses were semisubterranean and thatched with locally available brush, bark, or reeds. Earth-covered semisubterranean sweathouses were also common and were used for purification and curing rituals (Bean and Shipek 1978).

The Luiseño first came into contact with Europeans in 1769 when the expedition led by Gaspar de Portolá arrived in their territory. That same year, the San Diego Mission was established just to the south, followed by the San Juan Capistrano Mission in 1776 and the San Luis Rey Mission in 1798. Poor living conditions at the missions and introduced European diseases led to a rapid decline of the Luiseño population. Following the Mission Period (1769-1834), Luiseño Indians scattered throughout southern California. Some became serfs on the Mexican ranchos, others moved to newly founded pueblos established for them, some sought refuge among inland groups, and a few managed to acquire land grants. Later, many moved to or were forced onto reservations. Although many of their cultural traditions had been suppressed during the Mission Period, the Luiseño were successful at retaining their language and certain rituals and ceremonies. Starting in the 1970s, there was a revival of interest in the Luiseño language and classes were organized. Since then, traditional games, songs, and dances have been performed, traditional foods have been gathered and prepared, and traditional medicines and curing procedures have been practiced (Bean and Shipek 1978).

**Cahuilla.** Ethnographic accounts of Native Americans indicate that the Project Area lies predominantly within the original territory of the Cahuilla. The Cahuilla spoke a Takic language. The Takic group of languages is part of the Uto-Aztecan language family. The Cahuilla occupied a territory ranging from the San Bernardino Mountains in the north to the Chocolate Mountains and Borrego Springs in the south, and from the Colorado Desert in the east to Palomar Mountain in the west. They engaged in trade, marriage, shared rituals, and war with other groups of Native Americans whose territories they overlapped, primarily the Serrano and Gabrielino (Bean 1978, 1972, Kroeber 1925).

Cahuilla subsistence consisted of hunting, gathering, and fishing. Villages were often located near water sources, most commonly in canyons or near drainages on alluvial fans. Major villages were fully occupied during the winter, but during other seasons task groups made periodic forays to collect various plant foods, with larger groupings from several villages organizing for the annual acorn harvest (Bean and Saubel 1972). Bean and Saubel (1972) have recorded the use of several hundred species of plants used for food, building/artifact materials, and medicines. The major plant foods included acorns, pinyon nuts, and various seed-producing legumes. These were complemented by agave, wild fruits and berries, tubers, cactus bulbs, roots and greens, and seeds.

Hunting focused on both small to medium-sized mammals, such as rodents and rabbits, and large mammals, such as pronghorn sheep, mountain sheep, and mule deer. Hunting was done using the throwing stick or the bow and arrow, though nets and traps were also used for small animals (Bean 1972).

Cahuilla buildings consisted of dome-shaped or rectangular houses, constructed of poles covered with brush and above-ground granaries (Bean 1978, Strong 1929). Other material culture included baskets, pottery, and grinding implements; stone tools, arrow shaft straighteners and bows; clothing (loincloths, blankets, rope, sandals, skirts, and diapers); and various ceremonial objects made from mineral, plant, and animal substances (Bean 1972).

As many as 10,000 Cahuilla may have existed at the time of European contact in the eighteenth century (Bean 1978). Circa 1900, Cahuilla lived in the settlements of La Mesa, Toro, and Martinez on the Augustin and Toro Indian Reservations east and southeast of the Project Area (USGS Indio Quad 1904). As of 1974, approximately 900 people claimed Cahuilla ancestry (Bean 1978).

There was no substantial Euro-American settlement in the Coachella Valley until the Southern Pacific Railroad completed its line from Los Angeles to Indio (then known as Indian Wells) in 1876. The railroad was completed to Yuma in 1877, linking southern California with Arizona and points east. Wells to supply water for the steam locomotives were dug at Indio, Coachella (originally named Woodspur), Thermal (originally named Kokell), and Mecca (originally named Walters). Settlement began around these wells and railroad stations, forming the nucleus of today's Coachella Valley towns.

#### III. HISTORIC CONTEXT

#### a. Historic Periods

#### a.1 Early Southern California History

Colonization of California began with the Spanish Portolá land expedition. The expedition, led by Captain Gaspar de Portolá of the Spanish army and Father Junipero Serra, a Franciscan missionary, explored the California coast from San Diego to the Monterey Bay Area in 1769. As a result of this expedition, Spanish missions to convert the native population, presidios (forts), and towns were established. The Franciscan missionary friars established 21 missions in Alta California (the area north of Baja California) beginning with Mission San Diego in 1769 and ending with the mission in Sonoma established in 1823. The purpose of the missions and presidios was to establish Spanish economic, military, political, and religious control over the Alta California territory. Mission San Diego was established to convert the Native Americans that

lived in the area, known as the Kumeyaay or Diegueño. Mission San Gabriel Archangel was founded in 1771, east of what is now Los Angeles, to convert the Tongva or Gabrielino. Mission San Fernando, also in Tongva/Gabrielino territory, was established in 1797. Mission San Juan Capistrano was established in 1776 on San Juan Creek (in what is now southern Orange County) to convert the Agjachemem or Juaneño. Mission San Luis Rey was established in 1798 on the San Luis Rey River (in what is now northern San Diego County) to convert the Luiseño. Missions San Buenaventura and Santa Barbara were founded in Chumash territory in 1782 and 1786, respectively (Castillo 1978).

Some missions later established outposts in inland areas. An *asistencia* (mission outpost) of Mission San Luis Rey, known as San Antonio de Pala, was built in Luiseño territory along the upper San Luis Rey River near Mount Palomar in 1810 (Pourade 1961). A chapel administered by Mission San Gabriel Arcángel was established in the San Bernardino area in 1819 (Bean and Smith 1978a). The present *asistencia* within the western outskirts of present-day Redlands was built circa 1830 (Haenszel and Reynolds 1975). The missions sustained themselves through cattle ranching and traded hides and tallow for supplies brought by ship. Large cattle ranches were established by Mission San Luis Rey at Temecula and San Jacinto (Gunther 1984). The Spanish also constructed presidios, or forts, at San Diego and Santa Barbara, and a pueblo, or town, was established at Los Angeles. The Spanish period in California began in 1769 with the Portolá expedition and ended in 1821 with Mexican independence.

After Mexico became independent from Spain in 1821, what is now California became the Mexican province of Alta California. The Mexican government closed the missions in the 1830s and former mission lands were granted to retired soldiers and other Mexican citizens for use as cattle ranches. Much of the land along the coast and in the interior valleys became part of Mexican land grants or ranchos (Robinson 1948). During the Mexican period, there were small towns at San Diego (near the presidio), San Juan Capistrano (around the mission), and Los Angeles. The rancho owners lived in one of the towns or in an adobe house on the rancho. The Mexican Period includes the years 1821 to 1848.

The American Period began when the Treaty of Guadalupe Hidalgo was signed between Mexico and the United States in 1848. As a result of the treaty, Alta California became part of the United States as the territory of California. Rapid population increase occasioned by the Gold Rush of 1849 allowed California to become a state in 1850. Most Mexican land grants were confirmed to the grantees by U.S. courts, but usually with more restricted boundaries, which were surveyed by the U.S. Surveyor General's office. Land that was not part of a land grant was owned by the U.S. government until it was acquired by individuals through purchase or homesteading. Floods and drought in the 1860s greatly reduced the cattle herds on the ranchos, making it difficult to pay the new American taxes on the thousands of acres they owned. Many Mexican American cattle ranchers borrowed money at usurious rates from newly arrived Anglo-Americans. The resulting foreclosures and land sales transferred most of the land grants into the hands of Anglo-Americans (Cleland 1941).

#### a.2 Perris History

The City of Perris is located on a portion of the land known during the Spanish Period and the Mexican Period as both Rancho San Jacinto and Rancho San Jacinto Nuevo y Potrero. The name Rancho San Jacinto was retained for the property granted to José Antonio Estudillo in 1842. Three years later,

Estudillo's son-in-law, Miguel de Pedrorena, petitioned for the western half of Rancho San Jacinto. Estudillo had no objection to splitting the rancho, because the land Pedrorena was asking for was considered surplus. In 1846, Governor Pio Pico approved the grant under the name Rancho San Jacinto Nuevo y Potrero. The patent for Rancho San Jacinto Nuevo y Potrero issued in 1883 to Thomas W. Sutherland, legal guardian of Pedrorena's widow and children (Gunther 1984), excluded the land later occupied by Perris. Alternate sections of the public land outside the land grant boundaries were granted to the Southern Pacific Company to subsidize construction of the Southern Pacific Railroad. Settlers bought land from the Southern Pacific Company and homesteaders obtained public land.

In 1882 and 1883, the California Southern Railroad, a subsidiary of the Atchison, Topeka, & Santa Fe (AT&SF) Railroad, was established and built from National City, south of San Diego, to San Bernardino. A small settlement called Pinacate was established in 1885, along the San Jacinto River as settlers came into the area to start homesteads. Disputes over land title soon led to a large number of Pinacate residents relocating about two miles north, where a well was dug to start a new settlement. Lots were offered to the California Southern Railroad, along with a promise to build a new train station if the railway would agree to move their stop from Pinacate to the new settlement. Railroad officials agreed, and land for the town site was purchased from the Southern Pacific Company. The townsite was surveyed and mapped by E. Dexter, and the plat was submitted in 1886. The new community was named Perris, in honor of Frederick Thomas Perris, the chief engineer and supervisor of the California Southern Railroad. The railway switch and siding were soon moved from Pinacate to Perris, and Perris was officially designated a station on the California Southern Railroad route. Many buildings were moved from Pinacate to Perris, and a two-story hotel was built and operated by Isabella Smith. Mrs. Smith was appointed the first postmaster of Perris on February 26, 1886. At that time, Perris was in San Diego County. When the northern portion of the county was split off to form Riverside County in 1893, Perris became one of the new county's original towns. The City of Perris was incorporated on May 16, 1911 (Ellis 1912; Gunther 1984).

By 1887, six passenger trains and two freight trains stopped at Perris daily, and numerous houses and businesses had been built during the real estate boom. Growth of the town slowed when heavy storms repeatedly washed out the railroad tracks in the Temecula Gorge in the early 1890s, causing the AT&SF Railroad to abandon service to San Diego by way of the California Southern Railroad line through Perris after 1892 (Ellis 1912; City of Perris 2003).

Once it became clear that Perris would need more than the railroad to support it, residents turned to agriculture for the future development of the town. Because of limited groundwater, dry grain farming and wool from sheep were the main agricultural enterprises before water was brought to the valley from Bear Valley Reservoir (Big Bear Lake) by the Perris Irrigation District, organized in 1890 (Dumke 1944:128). Alfalfa, potatoes, citrus, olives, prunes, peaches, pears, grapes, and later, sugar beets became the mainstays of farming in the region (Ellis 1912; Riverside Reflex 1893). Soon, however, the Bear Valley Water Company became unable to supply the Perris Irrigation District with the water it had promised. Drought had lowered the water level of Bear Valley Reservoir, and other communities, such as Redlands and San Bernardino, had prior claims to whatever water was available. By 1895, the supply was completely cut off, and Perris farmers began to replace their lost supply of imported water by digging wells. By 1905,

wells and pumping plants were located throughout the valley, and agriculture began to flourish (Ellis 1912).

Communities in this area of southern California suffered economic setbacks during the Great Depression of the 1930s. After 1935, rail service only extended from Riverside to Perris to San Jacinto, a more limited network that fit the difficult economic circumstances of the time. But, as happened in many areas throughout the country, the local economy was re-energized by the activities at military facilities during World War II, such as March Army Airfield, located north of Perris. An improved, more reliable water supply was brought to the San Jacinto Valley by the Eastern Municipal Water District in the early 1950s. With the construction of Lake Perris in the late 1960s and early 1970s, Perris has become, in addition to an agricultural center, a popular recreational area (City of Perris 2003).

#### b. Historic-Period Native American Settlement

Bean and Smith (1978a, b) mapped the location of Serrano and Gabrielino villages. Serrano villages were spread across a variety of environmental zones, but typically located in the foothill Upper Sonoran lifezone, with a few on the desert floor near permanent water sources. Gabrielino villages were likewise spread across a variety of environmental zones. Gabrielino settlements in the areas flanking interior mountains and foothills consisted of primary and secondary subsistence villages near watercourses or springs. The immediate Project Area does not retain documentation of any protohistoric villages; however, the presence of many bedrock milling features in the area is testament to the history of food processing and habitation activity in the area. The intensive ownership of land by Euro-Americans from the Spanish Period through the Mexican Period to the American Period reduced the footprint of many Serrano and Gabrielino villages in historic times.

#### IV. METHODS

#### a. Records Search Methods

A cultural resources records search for the main Stoneridge Project was conducted by ECORP staff archaeologist Robert Cunningham and ECORP Senior Archaeologist Wendy Blumel on April 17 and 18, 2019, using the California Historical Resources Information System at the Eastern Information Center (EIC), University of California, Riverside. A second records search covering just the portions of the offsite areas and their 0.5-mile records search radius that were not included in the original records search was conducted by Ms. Blumel on January 6, 2020. A third records search for the offsite intersection improvement areas was requested by Shannon Joy under the direct supervision of Lisa Westwood, RPA, on March 8, 2021. The EIC is the official repository of cultural resources reports and site records for Riverside County. The purpose of the records searches was to determine the extent and location of previous surveys, previously identified pre-contact or historic archaeological site locations, architectural resources, historic properties, cultural landscapes, or ethnic resources within a 0.5-mile radius of the Project Area. Materials reviewed included survey and evaluation reports, archaeological site records, historic maps, and listings of resources on the NRHP, CRHR, California Points of Historical Interest, California Historical Landmarks, and National Historic Landmarks. Historic-period aerial photographs and Bureau of Land Management Government Land Office records were also reviewed as a part of this study.

In addition to the record search, ECORP Consulting, Inc. contacted the California Native American Heritage Commission (NAHC) on March 8, 2021, to request a search of the Sacred Lands File for the APE. (Attachment B).

#### V. RESULTS

#### a. Records Search Results

Seven cultural resource investigations have been conducted within the 0.5-mile records search radius of the offsite intersection improvement areas between 1989 and 2019. The results also indicated that 114 previously recorded cultural resources have been identified within the 0.5-mile radius; however, no cultural resources are located within the intersection improvement areas.

Details of the seven investigations are presented in Table 2. The records search indicated that at least 95 percent of the Project Area had been previously surveyed for cultural resources.

Author	Report Title and Number	Year	Location Relative to Intersections	Survey Coverage	
Hatheway & McKenna	An Archaeological Assessment of Approximately 520 Acres of Land, Proposed by Park West Associates Located East of the City of Perris, Riverside County, California (RI-02447)	1989	Within Sections 28 and 33 of Township 4 South Range 3 West on 1967 photorevised 1979 Perris, CA USGS 7.5- minute topographic quadrangle map		
McKenna, Jeanette A.	Historical and Archaeological Investigations of the Proposed Lakeview/Nuevo Project Area, Perris, Riverside County, California. Phase I (RI-02988)	1990	Within Sections 26 and 27 of Township 4 South Range 3 West on 1967 photorevised 1979 Perris, CA USGS 7.5- minute topographic quadrangle map	336 acres	
Tang, Bai., Michael Hogan, Deirdre Encarnacion, and Josh Smallwood	Historical / Archaeological Resources Survey Report, The Venue at Perris, City of Perris, Riverside County, California (RI-06578)	2006	northern half of Section 32 of Township 4 South Range 3 West on 1967 photorevised 1979 Perris, CA USGS 7.5- minute topographic quadrangle map	71 acres	
Glenn, Brian K.	Archaeological Survey Report for the State Route 74/Interstate 215 Interchange Project, City of Perris, Riverside County, County (RI-06997)	2006	Section 32 of Township 4 South Range 3 West on 1967 photorevised 1979 Perris, CA USGS 7.5-minute topographic quadrangle map	0.3 linear miles	
C. Duran and H. Haas	Dunlap Drive Pipeline Replacement Project Cultural Resources Assessment, Riverside County, California (RI-10168)	2017	Along western side of Dunlap Drive from Lemon Avenue to approximately 2,600 feet south of Nuevo Road	6,600 linea feet	

Table 2. Previous Investigations within a 0.5 Mile of the Intersection Locations								
Author Report Title and Number		Year	Location Relative to Intersections	Survey Coverage				
William T. Eckhardt, Matthew M. DeCarlo, Doug Mengers, Sherri Andrews, Don Laylander, and Tony Quach	DeCarlo, ers, Sherri s, Don and Tony  Archaeological investigations and Monitoring for the Construction of the Devers-Palo Verde No. 2 Transmission Line Project, Riverside County, California (RI-10461)		Portion Within 0.5 mile of Project Area	11,188 acres; final ROW approximately 7,130 acres				
Lindsay Porras, Breana Campbell, and Christopher A. Duran	Confidential-Cultural Resources Monitoring for the EMWD Dunlap Drive Project, Riverside County, California (RI-10704)	2019	Within 0.5 mile of the Project Area	Unknown				

No resources have been recorded within the locations of the intersection improvement areas. A total of 114 previously recorded cultural resources are located within 0.5 mile of the offsite Project Area. A list of the resources is in Appendix C.

The Historic Property Data File for Riverside County was searched and revealed that there are no resources listed on the NRHP, CRHR, and there are no California Points of Historical Interest, California Historical Landmarks, or National Historic Landmarks within the intersection improvement areas or within the 0.5-mile record search radius.

Historic-period maps and aerial images of the offsite Project Area were examined. No buildings appear within the Project Area on any known topographical maps or aerial photographs dating back as far as 1953 (NETROnline 2021).

A review of historic Perris, California USGS 7.5-minute quadrangle maps of the intersections from 1953 depict East San Jacinto and Nuevo roads as multi-lane roads as they are presently aligned. Redlands Avenue is not depicted on the map in 1953 and Dunlap Drive is depicted as a light-duty road. A review of the 1967 Perris, California USGS map depicts all intersections as paved heavy-duty roads. A review of historic aerial photographs from 1966 depicts the roads alignments surrounded by undeveloped agricultural land. By 1997 the City of Perris had begun to undergo commercial and residential development. Aerial photographs from 2009 show residential development to the west of the Dunlap Drive and Nuevo Road intersection. These conditions are unchanged in aerial photographs from 2009 to present (NETROnline 2021).

Pre-contact resources within one mile of the Project Area tend to be situated in close proximity to granite outcrops in the landscape. These land features are located to the north and northeast of the APE and outside of the intersection improvement areas; therefore, the likelihood of encountering milling features or other pre-contact cultural resources within this portion of the Project Area is considered low. The majority of the Project Area has been paved roadways since at least 1966.

#### b. NAHC Sacred Lands File Search Results

The results of the search of the Sacred Lands File conducted by the NAHC were received by ECORP on March 17, 2021. The NAHC Sacred Lands File search failed to indicate the presence of Native American sacred lands in the vicinity of the intersections. However, the NAHC provided a list of 21 Native American tribal entities that may be culturally affiliated with the Project Area. A copy of correspondence with the NAHC is provided as Appendix D.

It should be noted that the Sacred Lands File search does not constitute consultation in compliance with Senate Bill 18 (SB 18) or Assembly Bill 52 (AB 52). Tribal Cultural Resources are defined in Section 21074 of the California Public Resources Code (PRC) as sites, features, places, cultural landscapes (geographically defined in terms of the size and scope), sacred places, and objects with cultural value to a California Native American tribe that are either included in or determined to be eligible for inclusion in the CRHR, or are included in a local register of historical resources as defined in subdivision (k) of Section 5020.1, or are a resource determined by the lead agency, in its discretion and supported by substantial evidence, to be significant pursuant to criteria set forth in subdivision (c) of Section 5024.1. Section 1(b)(4) of AB-52 established that only California Native American tribes, as defined in Section 21073 of the California PRC, are experts in the identification of Tribal Cultural Resources and impacts thereto. Because ECORP does not meet the definition of a California Native American tribe, this report only addresses information for which ECORP is qualified to identify and evaluate, and that which is needed to inform the cultural resources section of CEQA documents. This report, therefore, does not identify or evaluate Tribal Cultural Resources or address SB 18 consultation. Should California Native American tribes ascribe additional importance to, or interpretation of, archaeological resources described herein, or provide information about nonarcheological Tribal Cultural Resources, that information is documented separately in the AB 52 or SB 18 tribal consultation record between the tribe(s) and lead agency and summarized in the Tribal Cultural Resources section of the CEQA document, if applicable.

#### b.1 Potential for Unidentified Subsurface Resources

Geologic maps show that the vicinity contains late Pleistocene alluvium and Holocene alluvium. Pleistocene sediments are generally considered to have a low potential for buried archaeological resources, as they only have the potential to bury resources associated with the earliest human occupation of the region. Thus, the presence of Pleistocene sediments does not necessarily negate the potential for subsurface deposits and these sediments are considered to have a moderate to high potential for subsurface resources. The Holocene sediments were deposited concurrently with human occupation of the region and are generally considered to have a moderate to high potential for buried resources. Given the high number of pre-contact resources within the vicinity, sediments within the offsite areas are considered to have a high potential to contain subsurface resources.

#### VI. RECOMMENDED MITIGATION

The potential for the Project Area to contain unidentified subsurface resources is considered moderate, however the inaccessibility of the ground surface for inspection means that a qualified archaeologist

cannot confirm this by field survey. ECORP recommends that the County incorporate the standard conditions of approval.

#### VII. CERTIFICATION

CERTIFICATION: I hereby certify that the statements furnished above and in the attached exhibits present the data and information required for this archaeological report, and that the facts, statements, and information presented are true and correct to the best of my knowledge and belief.

DATE: May 26, 2021

SIGNED: Visa Westwood

PRINTED NAME: Lisa Westwood, RPA

#### VIII. REFERENCES CITED

- Basgall, Mark E. 1987. Resource Intensification Among Hunter-Gatherers: Acorn Economies in Prehistoric California. *Research in Economic Anthropology* 9:21-52.
- Bean, L. J. 1978. Cahuilla. Handbook of North American Indians. 8.
- \_\_\_\_\_. 1972. Mukat's People: The Cahuilla Indians of Southern California. University of California Press, Berkeley and Los Angeles.
- Bean, L. J., Saubel K. S. 1972. Temalpakh (from the Earth): Cahuilla Indian Knowledge and Usage of Plants. Malki Museum Press., Banning.
- Bean, L. J., Shipek F. C. 1978. Luiseño. In: *Handbook of North American Indians*. 8: California. Heizer R. F., editor. p. 550-563. Published by Smithsonian Institution, Washington, DC.
- Binford, Lewis R. 1980. Willow Smoke and Dog's Tails: Hunter–Gatherer Settlement Systems and Archaeological Site Formation. *American Antiquity* 45:4–20.
- Blumel, Wendy and Robert Cunningham. 2019. Phase I Cultural Resources Assessment for the Stoneridge Project, Riverside County, California. Prepared for Richland Planned Communities, Inc. Irvine, California.
- Boscana, G. 1933. Chinigchinich: A Revised and Annotated Version of Alfred Robinson's Translation of Father Geronimo Boscana's Historical Account of the Belief, Usages, Customs and Extravagancies of the Indians of San Juan Capistrano Called the Acagchemem Tribe. Santa Ana: Fine Arts Press.
- Castillo, Edward D. 1978. The Impact of Euro-American Exploration and Settlement. In *Handbook of North American Indians, Volume 8, California*, edited by R.F. Heizer, William C. Sturtevant, general editor. Smithsonian Institution, Washington D.C.
- City of Perris. 2003. Official Website. http://www.perris-ca.org.
- Cleland, Robert G. 1941. *The Cattle on a Thousand Hills: Southern California, 1850-1870.* Huntington Library, San Marino, California.
- Cultural Systems Research. 2005. Inland Feeder Project: Final Report, Native American Ethnography and Ethnohistory. Prepared for Metropolitan Water District of Southern California, Los Angeles. Report #RI-5088 on file at the Eastern Information Center, University of California, Riverside. Menlo Park, California.
- Dibblee, T.W., and Minch, J.A., 2003, Geologic map of the Perris quadrangle, Riverside County, California: Dibblee Geological Foundation, Dibblee Foundation Map DF-112, scale 1:24,000
- Dumke, Glenn S. 1944. The Boom of the Eighties in Southern California. Huntington Library, San Marino.
- Earle, D. D. 2004. Native Population and Settlement in the Western Mojave Desert in the Eighteenth and Nineteenth Centuries. Proceedings of the Millennium Conference: the Human Journey and

- Ancient Life in California's Deserts. May 9-12, 2001, Maturango Museum Press, Ridgecrest, California.
- Ellis, W. H. 1912. The Perris Valley. In *History of Riverside County, California*, edited by Elmer Wallace Holmes. Historic Record Company, Los Angeles.
- Erlandson, Jon M. 1994. Early Hunter-Gatherers of the California Coast. Plenum Press, New York.
- Fulton, P. 2014. Discovery and Monitoring Plan for the Mid County Parkway. Prepared by LSA Associates, Irvine, California. Prepared for Caltrans District 8, San Bernardino, California.
- Gallegos, Dennis. 1991. Antiquity and Adaptation at Agua Hedionda, Carlsbad, California. In *Hunter-Gatherers of Early Holocene Coastal California*, edited by J. M. Erlandson and R. H. Colten, pp. 19-41. Perspectives in California Archaeology, Volume 1. Institute of Archaeology, University of California, Los Angeles.
- Goldberg, Susan, (editor). 2001. Eastside Reservoir Project: Final Report of Archaeological Investigations (five volumes). Applied Earthworks, Inc., Hemet.
- Golla, Victor. 2011. California Indian Languages. University of California Press, Berkeley.
- Grenda Donn R. 1997. Continuity and Change: 8,500 Years of Lacustrine Adaptation on the Shores of Lake Elsinore: Archaeological Investigations at a Stratified Site in Southern California. Statistical Research Technical Series No. 59. Statistical Research, Inc., Tucson.
- Gunther, Jane D. 1984. *Riverside County, California, Place Names, Their Origins and Their Stories*. Rubidoux Printing Company, Riverside, California.
- Haenszel, Arda M., and Jennifer Reynolds. 1975. The Historic San Bernardino Mission District. San Bernardino County Museum Association, Redlands, California.
- Koerper, Henry C., Paul Langenwalter II, and Adella Schroth. 1991. Early Holocene Adaptations and the Transition Problem: Evidence from the Allan O. Kelly Site, Agua Hedionda Lagoon. In Hunter-Gatherers of Early Holocene Coastal California, edited by J. M. Erlandson and R. H. Colten, pp. 81-88. Perspectives in California Archaeology, Volume 1. Institute of Archaeology, University of California, Los Angeles.
- Kowta, Makoto. 1969. The Sayles Complex: A Late Milling Stone Assemblage from Cajon Pass and the Ecological Implications of Its Scraper Planes. University of California Publications in Anthropology, Volume 6.
- Kroeber, Alfred L. 1925. *Handbook of the Indians of California*. Bureau of American Ethnology Bulletin 78. Washington, D.C.
- McCawley, William. 1996. The First Angelinos: the Gabrielino Indians of Los Angeles. Malki Museum Press, Morongo Indian Reservation, Banning, California.
- Miller, Bruce W. 1991. The Gabrielino. Sand River Press, Los Osos, California.

- Moratto, Michael. 1984. California Archaeology. Academic Press, Orlando.
- NPS. 1983. Archaeology and Historic Preservation: Secretary of the Interior's Standards and Guidelines. 48 FR (Federal Register) 44716-68.
- NETROnline. 2020. Historic Aerials. Electronic document. http://www.historicaerials.com/, accessed March, 2021.
- Pourade, Richard F. 1961. *The History of San Diego: Time of the Bells*. San Diego Historical Society. http://www.sandiegohistory.org/books/pourade/time/timechapter9.htm
- Riverside Reflex. 1893. Perris Page. Riverside Reflex Vol. 2, No. 19. March 18. p.10.
- Robinson, W. W. 1948. *Land in California: The Story of Mission Lands, Ranchos, Squatters, Mining Claims, Railroad Grants, Land Scrip, Homesteads.* University of California Press, Berkeley.
- Rondeau, Michael F., Jim Cassidy, and Terry L. Jones. 2007. Colonization Technologies: Fluted Projectile Points and the San Clemente Island Woodworking/Microblade Complex. In *California Prehistory: Colonization, Culture, and Complexity*, edited by T. L. Jones and K. A. Klar, pp. 299-315. Altamira Press, Lanham, Maryland.
- Salls, Roy A. 1983. The Liberty Grove Site: Archaeological Interpretation of a Late Milling Stone Horizon Site on the Cucamonga Plain. M.A. Thesis, Department of Anthropology, University of California, Los Angeles.
- Strong, W. D. 1929. Aboriginal Society in Southern California. University of California Press, Berkeley, CA. University of California Publications in American Archaeology and Ethnology.
- Sutton, Mark Q. 2011. The Palomar Tradition and Its Place in the Prehistory of Southern California. *Pacific Coast Archaeological Society Quarterly* 44(4):1-74.
- \_\_\_\_\_. 2010. The Del Rey Tradition and Its Place in the Prehistory of Southern California. *Pacific Coast Archaeological Society Quarterly* 44(2):1-54.
- \_\_\_\_\_. 2009. People and Language: Defining the Takic Expansion into Southern California. *Pacific Coast Archaeological Society Quarterly* 41(2 and 3):31-93.
- Sutton, Mark Q. and Jill K. Gardner. 2010. Reconceptualizing the Encinitas Tradition of Southern California. *Pacific Coast Archaeological Society Quarterly* 42(4):1-64.
- UCSB Library. 2019. Aerial Photographs, Special Research Collections. https://www.library.ucsb.edu/src/airphotos
- Unites States Department of Agriculture (USDA). 2020. Custom Soil Resource Report for Western Riverside Area. Electronic document. <a href="https://websoilsurvey.sc.egov.usda.gov/App/HomePage.htm">https://websoilsurvey.sc.egov.usda.gov/App/HomePage.htm</a>. Accessed March 2021.
- Wallace, William J. 1955. A Suggested Chronology for Southern California Coastal Archaeology. Southwestern Journal of Anthropology 11:214-230.

- Warren, Claude N. 1968. Cultural Tradition and Ecological Adaptation on the Southern California Coast. In *Archaic Prehistory in the Western United States*, edited by Cynthia Irwin-Williams, pp. 1-14. Eastern New Mexico University Contributions in Anthropology 1(3). Portales, New Mexico.
- \_\_\_\_\_.1967. The San Dieguito Complex: a Review and Hypothesis. *American Antiquity* 32:168-185.
- Waugh, Georgie. 1986. Intensification and Land-Use: Archaeological Indications of Transition and Transformation in a Late Prehistoric Complex in Southern California. Ph.D. dissertation, Department of Anthropology, University of California, Davis. UMI Dissertation Services, ProQuest, Ann Arbor.

# **LIST OF APPENDICES**


Appendix A - Maps

Appendix B - Personnel Qualifications

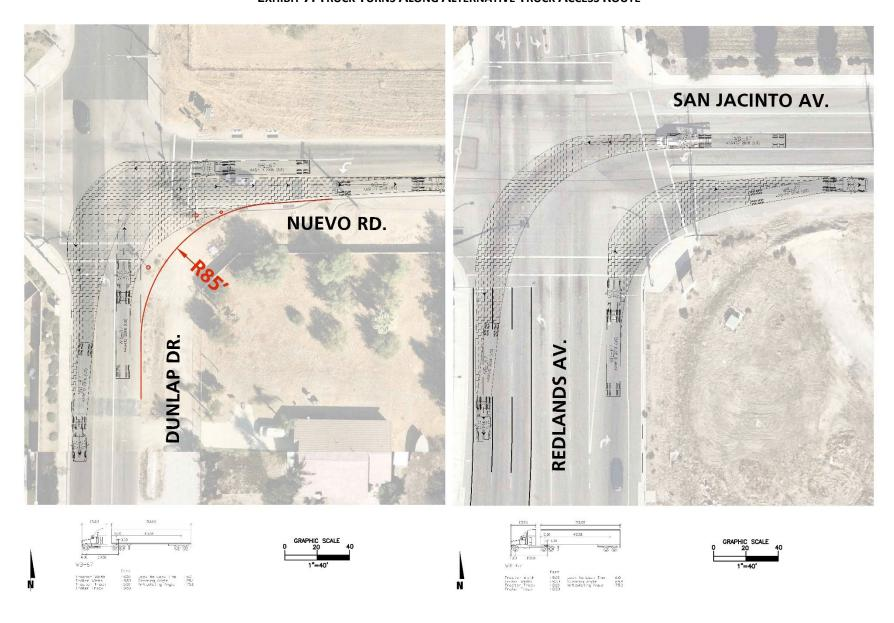
Appendix C - Records Search Results (CONFIDENTIAL)

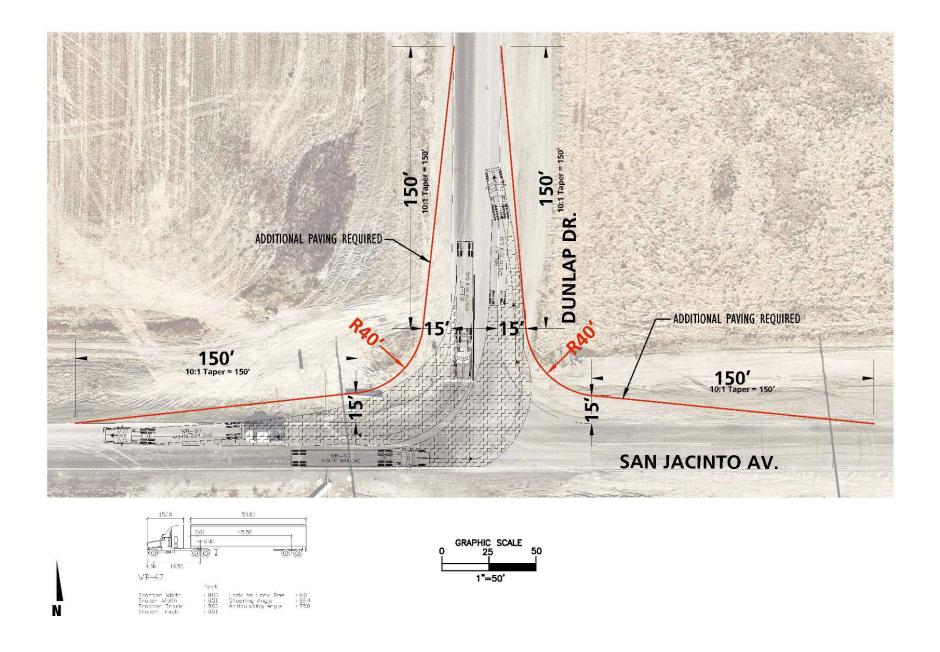
Appendix D - Native American Correspondence (CONFIDENTIAL)

Appendix E - Level of Significance Checklist



**EXHIBIT 7: TRUCK TURNS ALONG ALTERNATIVE TRUCK ACCESS ROUTE** 

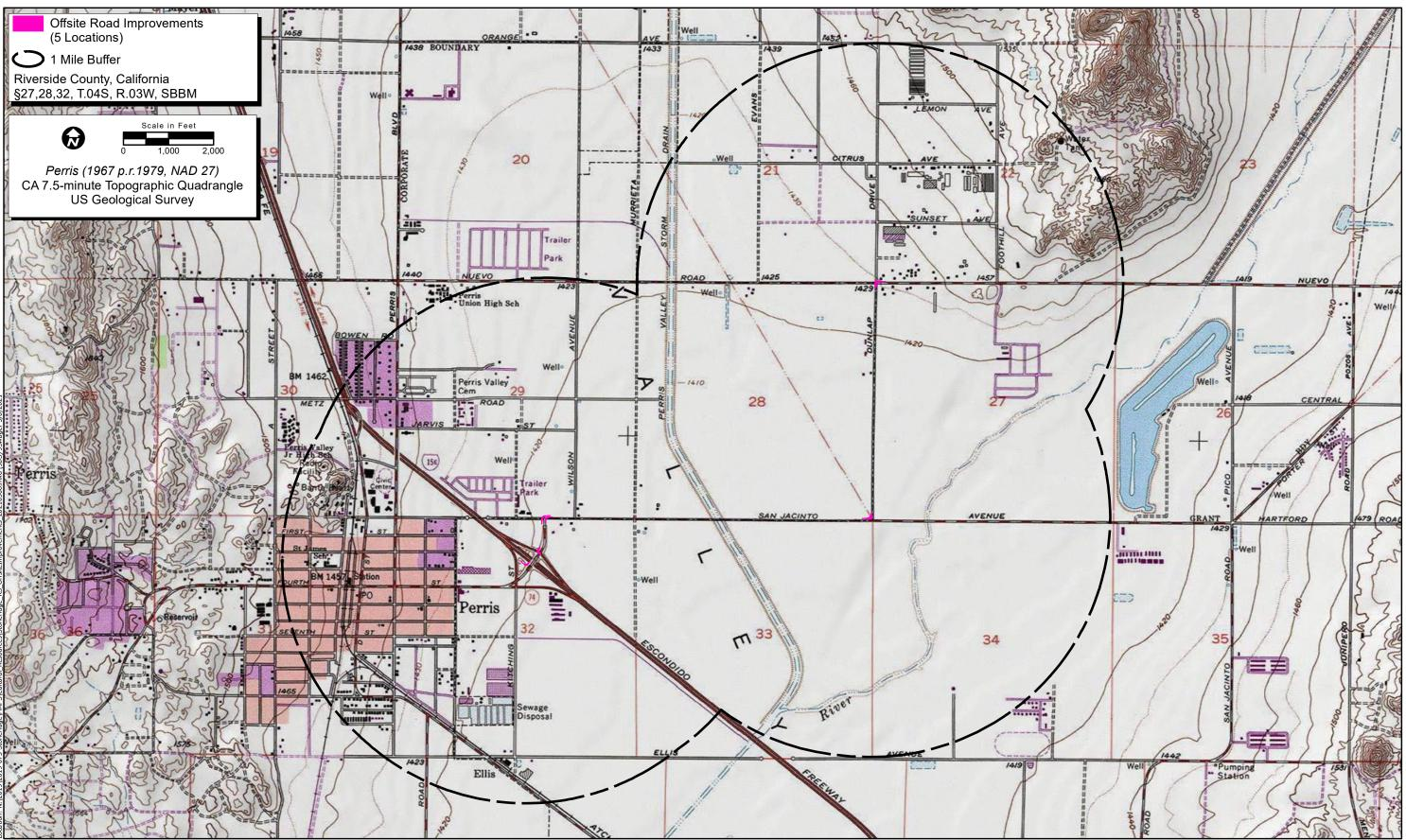













Map Date: 3/8/2021

Sources: ESRI, USGS, Urban Crossroads







# Lisa Westwood, RPA

# **Cultural Resources Principal Investigator**

Lisa Westwood is a Registered Professional Archaeologist with 26 years of cultural resource management experience. She exceeds the Secretary of the Interior's Professional Qualifications Standards for prehistoric and historical archaeologist, holding a B.A. degree in Anthropology and an M.A. degree in Anthropology (Archaeology). Currently, she serves as Director of Cultural Resources for ECORP, as principal investigator and task manager for cultural resources services required for compliance with Section 106 of the National Historic Preservation Act and CEQA. Her technical areas of expertise include advanced Section 106 compliance and consultation, preparation and negotiation of agency agreement documents (Programmatic Agreements and Memoranda of Agreement), human bone (osteological) identification and analysis, historical archaeology, and lithic debitage identification. She is well versed in impact assessment and development of mitigation measures for CEQA and Section 106 projects, including on-call and task-order based contracts. Her previous experience as a CEQA/NEPA project manager gives her a broader perspective of regulatory compliance issues, and she is recognized by the private and public sector for her ability to build consensus among stakeholders and solve complex problems quickly and effectively. Ms. Westwood provides expertise to agencies and private developers in managing their cultural resources compliance needs for highly complex projects.

# **Education**

M.A., Anthropology, Eastern New Mexico University, Portales

B.A., Anthropology and Pre-medicine, University of Iowa, Iowa

# Registrations, Certifications, Permits and Affiliations

- Registered Professional Archaeologist, No. 11692
- Bureau of Land Management, California Archaeological Investigations Permit-Principal Investigator
- Riverside County, Orange County, and San Diego County approved archaeologist

# Representative Professional Experience

Countryview 310 Project, Near the Community of Homeland, Riverside County – Richland Planned Communities, Inc. Project Manager for a 70-acre cultural resources survey in an unincorporated portion of Riverside County near Homeland. The study consisted of a records search, Sacred Lands File search, field survey of the project area, and preparation of a Phase 1 technical report describing the methods and results of the study and management recommendations. A Notice to County to Prepare Archaeological Report was submitted to the County before work was initiated and

the technical report was submitted to the County Archaeologist for review and approval. The project was completed in compliance with CEQA.


Assembly Bill 52 Compliance. Contributed to the negotiation of the bill language by providing technical input to the attorneys representing the California Building Industry Association and California Chamber of Commerce in their negotiation with the governor's office and Assemblyman Gatto's office regarding the amendment to CEQA for tribal cultural resources. Subsequently, developed an agency and planner training workshop that has been delivered and Presented over 65 times. The purpose of the training workshop is to provide an overview of the requirements, timelines, decision points, and potential liabilities to agencies and applicants.

**Standard Operating Procedures for Compliance with AB 52.** Developed SOPs for the County of San Bernardino, County of Contra Costa, City of Folsom, City of Belvedere, and County of Placer to assist them in developing a standardized and more legally defensible program of compliance with the new tribal consultation requirement under CEQA.

**Barstow Landfill Artifacts Analysis, San Bernardino County – San Bernardino County Department of Public Works.** Archaeologist responsible for conducting a lithic analysis of over 600 flakes and flaked stone tools, and authoring a report section on the methods and results. Artifact analyses and specialized laboratory studies were conducted on hundreds of prehistoric artifacts recorded from several archaeological sites located within the proposed expansion area of the Barstow Sanitary Landfill. During previous excavation of nine sites in the Phase I Barstow Landfill expansion area, nearly 2,000 artifacts representing prehistoric tool manufacture were collected. This project was conducted to implement the mitigation measure for cultural resources as specified in the EIR for the proposed Phase I landfill expansion and fence installation.

**City Creek Turnout and Pipeline Project, San Bernardino Valley Municipal Water District, City of Highland.** Authored the Tribal Cultural Resources section of the Initial Study, and was responsible for updating and revising the cultural resources section that was prepared by the original CEQA consultant to ensure compliance. This involved a new records search and compliance assessment, as well as substantially revising the cultural resources chapter to increase defensibility.

Walker Ridge Wind EIR/EIS Peer Review, San Bernardino County. Cultural Resources Task Manager responsible for conducting a peer review of the draft EIR/EIS section. As an extension of Bureau of Land Management (BLM) staff, ECORP provided technical review services of NEPA documents and technical documents associated with the NEPA process (cultural resource inventory reports, biological reports, etc.) addressing energy development (production of oil, natural gas, geothermal, wind and solar power as well as transmission lines) proposed on public lands managed by the BLM in California. The proposed project would construct and operate an electrical generating facility with a nominal capacity of 850 megawatts (MW), using concentrated solar thermal power.



# Report List

Report No.	Other IDs	Year	Author(s)	Title	Affiliation	Resources
RI-00146	NADB-R - 1080179; Submitter - 0111; Voided - MF-0130	1974	Joan R. Smith	Archaeological Impact Evalutation: Eastern Water District, Sewage Pipeline, Maripose Avenue to Existing Reclamation Facility, Sun City	Archaeological Research Unit, U.C. Riverside	33-000805
RI-00620	NADB-R - 1080671; Voided - MF-0549	1979	Renee Giansanti	Environmental Impact Evaluation: An Archaeological Assessment of Tentative Parcel 13513, South of Nuevo Road, Perris Area of Riverside County, California	Archaeological Research Unit, U.C. Riverisde	
RI-01665	NADB-R - 1081956; Voided - MF-1759	1983	Wirth Associates	Devers-Serrano-Villa Park Transmission System Supplement to the Cultural Resources Technical Report - Public Review Document and Confidential Appendices	Wirth Associates	33-002529, 33-002530, 33-002531, 33-002591, 33-002592, 33-013336, 33-013366, 33-013545
RI-01868	NADB-R - 1082243; Voided - MF-2027	1984	FOSTER, DAN	ARCHAEOLOGICAL SURVEY REPORT - PERRIS AUTO SHOP	AUTHOR(S)	
RI-01885	NADB-R - 1082256; Voided - MF-2041	1984	DROVER, CHRISTOPHER E.	AN ARCHAEOLOGICAL ASSESSMENT OF A PLANNED RESIDENTIAL DEVELOPMENT AT THE INTERSECTION OF BOWEN ROAD AND PERRIS BLVD., PERRIS, CALIFORNIA	AUTHOR(S)	
RI-02245	NADB-R - 1082678; Voided - MF-2436	1987	BOWEY, PAUL	LETTER REPORT: ARCHAEOLOGICAL RECONNAISSANCE - PERRIS, CALIFORNIA	FAR WESTERN ANTHROPOLOGICAL RESEARCH GROUP	
RI-02286	NADB-R - 1082724; Voided - MF-2480	1988	DROVER, C.E.	A CULTURAL RESOURCE INVENTORY - LYCON DEVELOPMENT GROUP VESTING TENTATIVE TRACT NEAR PERRIS, CALIFORNIA	AUTHOR(S)	
RI-02306	NADB-R - 1082763; Voided - MF-2507	1988	William H. Breece and Beth Padon	An Archaeological Survey of Three Proposed Locations for the Southwest County Justice Center, Riverside County	Cultural Resource Management Division, LSA Associates, Inc.	
RI-02443	NADB-R - 1082934; Voided - MF-2675	1988	WELLS, HELEN	PRELIMINARY CULTURAL RESOURCES INVESTIGATIONS FOR THE PERRIS STUDY AREA	none	

Page 1 of 8 EIC 4/29/2021 10:41:33 AM

# Report List

Report No.	Other IDs	Year	Author(s)	Title	Affiliation	Resources
RI-02444	NADB-R - 1082935; Submitter - Job No. 1- 89-3-061; Voided - MF-2675	1989	ROMANO, MELINDA C.	AN ARCHAEOLOGICAL ASSESSMENT OF APPROXIMATELY 950 ACRES OF LAND DESIGNATED AS A PORTION OF THE PREISSMAN PROPERTY SPECIFIC PLAN LOCATED NE OF THE CITY OF PERRIS, RIVERSIDE COUNTY, CALIFORNIA	HATHEWAY AND MCKENNA, Mission Viego, CA	33-001058, 33-001059, 33-003389, 33-003715, 33-003716, 33-003717, 33-003718, 33-003719, 33-003720, 33-003721, 33-003722, 33-003724, 33-003725, 33-003726, 33-003727, 33-003728, 33-003729, 33-003733, 33-003731, 33-003732, 33-003736, 33-003734, 33-003736, 33-003736, 33-003747, 33-003742, 33-003743, 33-003744, 33-003745, 33-003746, 33-003747, 33-003748, 33-003749, 33-003750, 33-003751, 33-003755, 33-003755, 33-003755, 33-003755, 33-003755, 33-011801, 33-011802
RI-02446	NADB-R - 1082937; Voided - MF-2677	1988	DROVER, CHRIS	A CULTURAL RESOURCE INVENTORY, SHADOW RIDGE PROJECT, PERRIS, CALIFORNIA	AUTHOR(S)	33-001059
RI-02447	NADB-R - 1082938; Voided - MF-2678	1989	HATHAWAY AND MCKENNA	AN ARCHAEOLOGICAL ASSESSMENT OF APPROXIMATELY 520 ACRES OF LAND PROPOSED BY PARK WEST ASSOCIATES, LOCATED EAST OF THE CITY OF PERRIS, RIVERSIDE COUNTY, CALIFORNIA	AUTHOR(S)	
RI-02671	NADB-R - 1083140; Voided - MF-2873	1989	WHITE, ROBERT S.	AN ARCHAEOLOGICAL ASSESSMENT OF THE EMBLY RANCH NUEVO, RIVERSIDE COUNTY.	ARCHAEOLOGICAL ASSOCIATES, LTD.	
RI-02677	NADB-R - 1083145; Voided - MF-2878	1989	WHITE, ROBERT S.	AN ARCHAEOLOGICAL ASSESSMENT OF A 38.59 ACRE PARCEL NEAR NUEVO, RIVERSIDE COUNTY.	ARCHAEOLOGICAL ASSOCIATES, LTD.	
RI-02988	NADB-R - 1083532; Voided - MF-3213	1990	MCKENNA, JEANETTE A.	HISTORICAL AND ARCHAEOLOGICAL INVESTIGATIONS OF THE PROPOSED LAKEVIEW/NUEVOPROJECT AREA, PERRIS, RIVERSIDE COUNTY, CALIFORNIA. PHASE I	AUTHOR(S)	33-003975, 33-003976, 33-003977, 33-003978, 33-003979
RI-03139	NADB-R - 1083691; Voided - MF-3358	1991	MCKENNA, JEANETTE A. ET AL.	HISTORICAL AND ARCHAEOLOGICAL INVESTIGATIONS OF THE PROPOSED MAY RANCH II PROJECT AREA, PERRIS, RIVERSIDE COUNTY, CALIFORNIA	AUTHOR(S)	
RI-03472	NADB-R - 1083246; Voided - MF-3731	1992	Carmen A. Weber	Cultural Resources Survey: Perris Marketplace, APN 310-110-001, -002, -004 thorugh -024, -027, -028, -030, and -031	Chambers Group, Inc.	

Page 2 of 8 EIC 4/29/2021 10:41:34 AM

Report No.	Other IDs	Year	Author(s)	Title	Affiliation	Resources
RI-03676	NADB-R - 1084451; Voided - MF-3988	1989	BECKER, KENNETH M.	CULTURAL RESOURCES RECONNAISSANCE OF THE LAKE NUEVO VILLAGE PROJECT, 62 ACRES NEAR PERRIS, RIVERSIDE COUNTY, CALIFORNIA	RMW PALEO ASSOCIATES, Mission Viejo, CA	33-001058, 33-003389, 33-004266, 33-004267, 33-004268, 33-004269
RI-03677	NADB-R - 1084453; Submitter - 92-1157; Voided - MF-3988	1992	BISSELL, RONALD M.	ARCHAEOLOGICAL TEST EXCAVATION OF FOUR SITES ON THE LAKE NUEVO VILLAGE PROPERTY, TENTATIVE TRACT 26976, WESTERN RIVERSIDE COUNTY, CALIFORNIA	RMW PALEO	33-004266, 33-004267, 33-004268, 33-004269
RI-03834	NADB-R - 1084700; Submitter - PPP901; Voided - MF-4179	1994	STURM, BRADLEY	HISTORIC PROPERTY SURVEY REPORT FOR THE EVANS AVENUE/ELLIS ROAD/I- 215 INTERCHANGE IN PERRIS, CA	LSA ASSOCIATES	33-000706
RI-04348	NADB-R - 1085646; Submitter - 556; Voided - MF-4844	2000	LOVE, BRUCE and MICHAEL HOGAN	HISTORICAL/ARCHAEOLOGICAL RESOURCES SURVEY REPORT: COMMUNITY DAY SCHOOL EXPANSION, APN 310-160-056, CITY OF PERRIS, RIVERSIDE COUNTY, CALIFORNIA.	CRM TECH	
RI-04404	NADB-R - 1085736; Voided - MF-4913	2000	JONES AND STOKES ASSOCIATES, INC.	FINAL CULTURAL RESOURCES INVENTORY REPORT FOR THE WILLIAMS COMMUNICATIONS, INC., FIBER OPTIC CABLE SYSTEM INSTALLATION PROJECT, RIVERSIDE TO SAN DIEGO, CALIFORNIA VOL I-IV.	JONES AND STOKES ASSOCIATES, INC.	33-000816, 33-000817, 33-000862, 33-001845, 33-002970, 33-003081, 33-003839, 33-004202, 33-004624, 33-004744, 33-004768, 33-007587, 33-007601, 33-008105, 33-008172, 33-009772, 33-009773, 33-009774, 33-009775, 33-009776
RI-04927	NADB-R - 1086289; Submitter - THR-04- 594	2004	HOOVER, ANNA M. and KRISTIE BLEVINS	A PHASE I ARCHAEOLOGICAL SURVEY REPORT ON TR 30850, APNS 306-240- 004, -005, AND 360-250-004 THRU -008, 158-ACRE PROPERTY, PERRIS, COUNTY OF RIVERSIDE, CALIFORNIA	L&L ENVIRONMENTAL, INC.	
RI-04974	NADB-R - 1086336; Submitter - EMWD- 05-644.ARS	2005	HOOVER, ANNA M and WILLIAM R. GILLEAN	A PHASE IA RCHAEOLOGICAL SURVEY REPORT FOR THE PHASE II PERRIS DESALTER TRANSMISSION PIPELINE PROJECT, NEAR PERRIS, RIVERSIDE COUNTY, CALIFORNIA.	L&L ENVIRONMENTAL, INC.	
RI-05023	NADB-R - 1086385; Submitter - 06-04-07- 936	2004	MCKENNA ET AL.	A PHASE I CULTURAL RESOURCES SURVEY OF THE PROPOSED CITY OF PERRIS SOUTHEAST HIGH SCHOOL SITE (68.57 ACRES) RIVERSIDE COUNTY, CALIFORNIA	MCKENNA ET AL.	

Page 3 of 8 EIC 4/29/2021 10:41:35 AM

Report No.	Other IDs	Year	Author(s)	Title	Affiliation	Resources
RI-05034	NADB-R - 1086396; Submitter - 07-05-07- 1116	2005	MCKENNA ET AL.	A PHASE I CULTURAL RESOURCES SURVEY OF THE PROPOSED CITY OF PERRIS SOUTHEAST HIGH SCHOOL SITE (70+/- ACRES), RIVERSIDE COUNTY, CALIFORNIA	MCKENNA ET AL.	
RI-05360	NADB-R - 1086723	2004	CRAFT, ANDREA	LETTER REPORT: FINAL CULTURAL RESOURCE SURVEY OF IMPROVEMENTS TO 23 WORK STATIONS ON THE SOUTHERN CALIFORNIA EDISON VALLY- ALESSANDRO-BUNKER 115KV CIRCUIT, RIVERSIDE COUNTY, CA	MOONEY/HAYES ASSOCIATES, LLC	33-014323, 33-014324
RI-05361	NADB-R - 1086724	2004	MASON, ROGER D.	CULTURAL RESOURCES SURVEY REPORT FOR THE PERRIS 50 PROJECT RIVERSIDE COUNTY, CALIFORNIA	ECORP CONSULTING, INC.	33-014773, 33-014774, 33-014775
RI-06136	NADB-R - 1087499	2005	AISLIN-KAY, MARNIE	LETTER REPORT: CULTURAL RESOURCE RECORDS SEARCH AND SITE VISIT RESULTS FOR CINGULAR TELELCOMMUNICATIONS FACILTY CANDIDATE RS-014-01 (NUEVO ANIMAL HOSPITAL), 830 EAST NUEVO ROAD, PERRIS, RIVERSIDE COUNTY, CA	MICHAEL BRADNMAN ASSOCIATES	
RI-06403	NADB-R - 1087766; Submitter - CONTRACT #1602	2005	TANG, BAI, MICHAEL HOGAN, MATTHEW WETHERBEE, and DANIEL BALLESTER	HISTORICAL/ARCHAEOLOGICAL RESOURCES SURVEY REPORT, BAILEY- TENTATIVE TRACT NO. 33302, NEAR THE CITY OF PERRIS, RIVERSIDE COUNTY, CA	CRM TECH	
RI-06450	NADB-R - 1087815; Submitter - CONTRACT #1627	2004	TANG, BAI, MICHAEL HOGAN, CASEY TIBBET, and DANIEL BALLESTER	HISTORICAL/ARCHAEOLOGICAL RESOURCES SURVEY REPORT: ASSESSOR'S PARCEL NUMBERS 307-260- 019, -020, -032, AND -034, NEAR THE CITY OF PERRIS, RIVERSIDE COUNTY, CALIFORNIA	CRM TECH	
RI-06578	NADB-R - 1087945; Submitter - CONTRACT #1749A	2006	TANG, BAI, MICHAEL HOGAN, DEIRDRE ENCARNACION, and JOSH SMALLWOOD	HISTORICAL/ARCHEOLOGICAL RESOURCES SURVEY REPORT, THE VENUE AT PERRIS, CITY OF PERRIS, RIVERSIDE COUNTY, CA	CRM TECH	
RI-06745	NADB-R - 1088112; Submitter - LSA PROJECT NO. FID0601	2006	AUSTERMAN, VIRGINIA	CULTURAL RESOURCES ASSESSMENT: CITRUS ESTATES, CITY OF PERRIS, RIVERSIDE COUNTY, CALIFORNIA	LSA ASSOCIATES, INC.	33-015115

Page 4 of 8 EIC 4/29/2021 10:41:36 AM

Report No.	Other IDs	Year	Author(s)	Title	Affiliation	Resources
RI-06957		2006	Sander, Jay K.	Cultural Resources Inventory of, 5.6 Acres: APNs 311-180-18, 25, 46, and 47, Perris, Riverside County, California.	Chambers Group, Inc.	33-015115
RI-06978		2007	Alexandrowicz, John Stephen	An Historical Resources Identification Investigation, of the Retail Building Project, 345 East Fourth Street, City of Perris, Riverside County, California.	Archaeological Consulting Serviced	
RI-06997		2006	Glenn, Brian K.	Archaeological Survey Report for the State, Route 74/Interstate 215 Interchange Project, City of Perris, Riverside County, California.	BonTerra Consulting	
RI-07131	Other - Contract No. 00056.07	2007	Jordan, Stacey C.	Archaeological Survey Report for Southern California Edison Company: Removal of Two Poles (#1667999E and #1668000E) on Idle Facility Project on the Deacon 12kV Circuit, Riverside County, California (WO#6077-6900, AI#P7988)	Jones & Stokes	
RI-07302		2006	Wayne Bonner and Sarah Williams	Cultural Resource Record Search and Site Visit Results for T-Mobile Telecommunications Facility Candidate IE24132C (Inland Boat and RV), 681 East San Jacinto Avenue, Perris, Riverside County, California	MBA	
RI-07361		2007	Sander, Jay K.	Cultural Resources Inventory of 1.17-acres, APN 311-210-032 Intersection of Redlands Avenue and San Jacinto Avenue Perris, Riverside County, California	Chambers Group, Inc.	
RI-07492	Other - 01025.07	2007	Tsunoda, Koji and Michael M. DeGiovine	Archaeological Survey Report for Southern California Edison Company O&M - Global Plastics Project on the Deacon 12 kV Circuit, Riverside County, California	Jones and Stokes	
RI-07687	Submitter - Project no. CES04.067	2005	Smith, Brian F. and Dylan S. Amerine	A Cultural Resources Survey for the Dunlap Drive Cell Site Project, 21900 Dunlap Drive, Perris, California	Brian F. Smith and Associates	
RI-07689		2005	Clifford, James and Brian F. Smith	A Cultural Resources Survey for the Galvez- El Sur Townhomes Project	Brian F. Smith and Associates	
RI-07985		2008	Sara Clowery-Moreno and Brian F. Smith	A Phase I Archaeological Assessment for the TPM 35868	Brian F. Smith and Associates	33-017284

Page 5 of 8 EIC 4/29/2021 10:41:37 AM

Report No.	Other IDs	Year	Author(s)	Title	Affiliation	Resources
RI-07993	Submitter - CRM TECH Contract No. 1749A/P	2008	Bai "Tom" Tang and Michael Hogan	Letter Report: Addendum to Historical/ Archaeological/ Paleontological Resources Studies The Venue at Perris, City of Perris, Riverside County, California	CRM TECH, Colotn, CA	33-017253
RI-08527	Other - WO 6077- 4800; 1-4806, 1- 4807, 1-4808, 1- 4809, 1-4810; Other - WO 6077- 4800; 1-4806, 1- 4807, 1-4808, 1- 4809, 1-4810	2010	James J. Schmidt	Letter Report: Lake Elsinore & Perris Vicinity Deteriorated Pole Replacement Project (WO 6077-4800; 1-4806, 1-4807, 1-4808, 1-4809, 1-4810) Riverside County, California	Compass Rose Archaeological, Inc.	
RI-08771		2010	Bai 'Tom' Tang	Preliminary Historical/Archaeological Resource Study Southern California Regional Rail Authority (SCRRA) Perris Valley Line Positive Train Control (PTC) Project In and near the Cities of Riverside, Perris, and Menifee Riverside County, California CRM TECH Contract No. 2444	CRM TECH	
RI-08900	Submitter - Job No. 12-12-01-1601	2013	Jeanette A. McKenna	A Phase I Cultural Resources Investigation for the Proposed Perris Middle School Site at the Metz Channel and Wilson Avenue, Perris, Riverside County, California	McKenna et al.	
RI-08916	Submitter - Contract No. 2664	2013	Bai "Tom" Tang and Michael Hogan	Historical//Archaeological Resources Survey Report, Perris Family Apartment Project, City of Perris, Riverside County, California	CRM Tech	
RI-08980	Other - PN 15700.02	2010	Scott C. Justus, Matthew M. DeCarlo, and William T. Eckhardt	Final: Cultural Resources Inventory Of The Proposed DPV2 Construction Yards Riverside County California	ASM Affiliates	33-008313, 33-015033, 33-015035, 33-015743, 33-018078, 33-018079, 33-018080, 33-018113, 33-018114, 33-018115, 33-018116, 33-018277
RI-09005	Submitter - LSA Project No. PIS1201	2013	Riordan Goodwin	Results of Archaeological Monitoring Program for the Mercado Park Project in the City of Perris (LSA Project No. PIS1201)	LSA	
RI-09415		2015	Brian F. Smith and David K. Gabski	A Phase I Cultural Resources Assessment for the St. James Church Project Public Use Permit No. 00924 Riverside County, California	Brian F. Smith and Associates, Inc.	
RI-09421		2014	Jennifer R. Kraft and Brian F. Smith	A Phase I and II Cultural Resource Study for the Perris Residential Project	Brian F. Smith and Associates Inc.	
RI-09529		2015	David K. Grabski and Brian F. Smith	A class III Cultural Resource Study for the Habitat for Humanity Project	Brian F. Smith and Associates, Inc.	

Page 6 of 8 EIC 4/29/2021 10:41:39 AM

Report No.	Other IDs	Year	Author(s)	Title	Affiliation	Resources
RI-09756	Project No. 14-00907	2015	Hannah Haas, Robert Ramirez, and Kevin Hunt	City of Perris Valley Storm Channel Trail Project Cultural Resource Study	Rincon Consultants	
RI-09757	Rincon Project No. 14-01158	2015	Hannah Hass, Robert Ramirez, and Kevin Hunt	City of Perris Murrieta Road Improvement Project Cultural Resources Study	Rincon Consultants	
RI-09838	Other - Conditional Use Permit No. 16- 05189	2016	Brian F. Smith	A Phase I Cultural Resources Survey for the UHS Clinic Project, Perris, California	Brian F. Smith & Associates	
RI-10065		2009	Robert J. Wlodarski and Diane Bonner	Cultural Resources Record Search and Archaeological Survey Results for the Proposed Royal Street Communications, California, LLC, Site LA3165B (Nuevo Perris) located at 27304 Nuevo Road, Perris, Riverside County, California, 92571	H.E.A.R.T (Historical Environmental Research Team)	
RI-10168		2017	C. Duran and H. Hass	Dunlap Drive Pipeline Replacement Project Cultural Resources Assessment, Riverside County, California	Rincon Consultants	
RI-10382		2018	J.R.K. Stropes and Brian F. Smith	Cultural Resources Mitigation Monitoring Report for the St. James Church Project	Brian F. Smith and Associates, Inc.	33-026829
RI-10461	Other - 18142.00	2015	William T. Eckhardt, Matthew M. DeCarlo, Doug Mengers, Sherri Andrews, Don Laylander, and Tony Quach	Archaeological Investigations and Monitoring for the Construction of the Devers-Palo Verde No. 2 Transmission Line Project, Riverside County, California	ASM Affiliates	33-018128, 33-020289, 33-020290, 33-020294, 33-020317, 33-020318, 33-020319, 33-020320, 33-020321, 33-020322, 33-020323, 33-020324, 33-020325, 33-020336, 33-020409, 33-020410, 33-020975, 33-020976, 33-020977, 33-020978, 33-021001, 33-021014, 33-022103, 33-022105, 33-023799
RI-10652		2003	NA	San Jacinto Branch Line Riverside County, California Determination of Eligibility and Effects Report	Myra L. Frank & Associates, Inc	33-004495, 33-006963, 33-007645, 33-007666, 33-009498, 33-009678, 33-009687, 33-009689, 33-009776, 33-011517
RI-10658		2016	Kyle Garcia	Cultural Resources Addendum Report for the Proposed Rio Vista Project, Community of Nuevo, Riverside County, California; TTM 36665, PDA 4972	ESA PCR	
RI-10659	Other - PDA No.: 4916; Other - Tentative Tract Map No.: 36665	2015	Kyle Garcia	Phase I Cultural Resources Assessment for the Proposed Rio Vista Project, County of Riverside, California	PCR Services Corporation	33-003975, 33-003976, 33-003977, 33-003978, 33-003979, 33-023881, 33-023882, 33-023883, 33-023884, 33-023885

Page 7 of 8 EIC 4/29/2021 10:41:40 AM

Report No.	Other IDs	Year	Author(s)	Title	Affiliation	Resources
RI-10660	Other - PDA No.: 4972; Other - Tentative Tract Map No.: 36665	2016	Kyle Garcia	Phase II Archaeological Resource Assessment for the Proposed Rio Vista Project, County of Riverside, California	PCR Services Corporation	33-003975, 33-003976, 33-003977, 33-003978, 33-003979, 33-023885
RI-10704		2019	Lindsay Porras, Breana Campbell, and Christopher A. Duran	Confidential-Cultural Resources Monitoring for the EMWD Dunlap Drive Project, Riverside County, California	Rincon Consultants, Inc.	
RI-10765		2019	Andrew Garrison and Brian F. Smith	A PHASE I CULTURAL RESOURCES SURVEY FOR THE BEYOND FOOD MART PROJECT PERRIS, CALIFORNIA APN 310- 180-050	Brian F. Smith and Associates, Inc.	
RI-10814		2001	Daniel G. Foster, Mark V. Thornton, and Maria C. Sosa	Management Plan for CDF's Historic Buildings and Archaeological Sites	California Department of Forestry and Fire Protection	33-001889, 33-001890, 33-001891, 33-001892, 33-003090, 33-003091, 33-003092, 33-005776, 33-005777, 33-005778, 33-005779, 33-005780

Page 8 of 8 EIC 4/29/2021 10:41:40 AM

## Identifying information

Primary No.: P-33-000706 Trinomial: CA-RIV-000706

Name:

Other IDs: Type Name

Other LSA - E/E -1

Cross-refs:

**Attributes** 

Resource type:

Age: Historic

Information base:

Attribute codes: AH04 (Privies/dumps/trash scatters)

Disclosure: Not for publication

Collections: No Accession no(s): Facility:

**General notes** 

**Recording events** 

Date Recorder(s) Affiliation Notes

1/1/1993 D. McLean, S. LSA

Schneeberger, D. Taylor

**Associated reports** 

Report No. Year Title Affiliation

RI-00534 1979 Native Americans of Western Riverside Cultural Systems Research Inc., Menlo Park,

LSA ASSOCIATES

County, California and the Devers-Mira Loma C

500 KV Transmission Line Route (Lamb

Canyon-Mira Loma Section

RI-03834 1994 HISTORIC PROPERTY SURVEY REPORT

FOR THE EVANS AVENUE/ELLIS ROAD/I-215 INTERCHANGE IN PERRIS, CA

**Location information** 

County: Riverside

USGS quad(s): PERRIS
Address:

PLSS: UTMs:

Management status

Database record metadata

Date User
Entered: 3/28/2007 jay
Last modified: 4/29/2021 eicadmin

IC actions: Date User Action taken

3/28/2007 jay Added records from hard-copy list provided by EIC.

6/15/2009 Liz Entered record into database.

Record status:

Page 1 of 127 EIC 4/29/2021 10:30:51 AM

## Identifying information

Primary No.: P-33-001058 Trinomial: CA-RIV-001058

Name: Other IDs: Cross-refs:

#### **Attributes**

Resource type: Site

Age: Prehistoric

Information base:

Attribute codes: AP06 (Pictographs) Disclosure: Not for publication

Collections: No Accession no(s): Facility:

#### **General notes**

#### Recording events

Date Recorder(s) Affiliation Notes 1/1/1979 Eastvold n/a

ARU, UCR

1/1/1987 Daniel F. McCarthy

#### Associated reports

Report No. Year Title Affiliation RI-00534 1979 Native Americans of Western Riverside Cultural Systems Research Inc., Menlo Park,

County, California and the Devers-Mira Loma 500 KV Transmission Line Route (Lamb

Canyon-Mira Loma Section

RI-02444 AN ARCHAEOLOGICAL ASSESSMENT OF 1989 HATHEWAY AND MCKENNA, Mission Viego,

APPROXIMATELY 950 ACRES OF LAND DESIGNATED AS A PORTION OF THE PREISSMAN PROPERTY SPECIFIC PLAN LOCATED NE OF THE CITY OF PERRIS, RIVERSIDE COUNTY, CALIFORNIA

**CULTURAL RESOURCES** RMW PALEO ASSOCIATES, Mission Viejo, CA RI-03676 1989

> RECONNAISSANCE OF THE LAKE NUEVO VILLAGE PROJECT, 62 ACRES NEAR PERRIS, RIVERSIDE COUNTY, CALIFORNIA

RI-04417 1989 **ROCK ART STUDIES AT LAKE PERRIS** AUTHOR(S)

STATE RECREATION AREA, RIVERSIDE

COUNTY, CALIFORNIA

#### Location information

County: Riverside

USGS quad(s): PERRIS

Address: PLSS: UTMs:

## Management status

## Database record metadata

User Date Entered: 3/28/2007 jay Last modified: 9/18/2015 studenteic

IC actions: Date User Action taken

3/28/2007 Added records from hard-copy list provided by EIC iav

Page 2 of 127 EIC 4/29/2021 10:30:51 AM

5/20/2007 jay 6/18/2009 Liz

Entered records into database.

Record status:

Page 3 of 127 EIC 4/29/2021 10:30:51 AM

## Identifying information

Primary No.: P-33-003389 Trinomial: CA-RIV-003389

Name: Other IDs: Cross-refs:

#### **Attributes**

Resource type: Site

Age: Prehistoric Information base: Survey

Attribute codes: AP02 (Lithic scatter); AP03 (Ceramic scatter); AP04 (Bedrock milling feature); AP06 (Pictographs); AP14 (Rock

shelter/cave); AP15 (Habitation debris)

Disclosure: Not for publication

Collections: Unknown Accession no(s): n/a Facility: n/a

#### **General notes**

## Recording events

Date Recorder(s) Affiliation Notes 2/3/1989 Melinda C. Romano Hatheway & McKenna, Mission none

Vieio, CA.

12/30/1999 Volunteer-Lake Perris State James Workman none

Recreation Area, Los Lagos

District, Perris, CA.

## **Associated reports**

Report No. Title Affiliation Year

RI-02444 1989 AN ARCHAEOLOGICAL ASSESSMENT OF HATHEWAY AND MCKENNA, Mission Viego, CA

APPROXIMATELY 950 ACRES OF LAND DESIGNATED AS A PORTION OF THE PREISSMAN PROPERTY SPECIFIC PLAN LOCATED NE OF THE CITY OF PERRIS, RIVERSIDE COUNTY, CALIFORNIA

**CULTURAL RESOURCES** 

RI-03676 1989 RMW PALEO ASSOCIATES, Mission Viejo, CA RECONNAISSANCE OF THE LAKE NUEVO

VILLAGE PROJECT, 62 ACRES NEAR PERRIS, RIVERSIDE COUNTY, CALIFORNIA

#### Location information

County: Riverside USGS quad(s): PERRIS

> Address: Address City Assessor's parcel no. Zip code n/a n/a n/a

PLSS: T4S R3W SE1/4 of SE1/4 of Sec. 22 SBBM

UTMs: Zone 11 483840mE 3740120mN NAD27 (1989, datum not provided)

#### Management status

#### Database record metadata

Date User Entered: 3/28/2007 jay Last modified: 1/5/2021 eicadmin

IC actions: Date User Action taken

> 3/28/2007 jay Added records from hard-copy list provided by EIC.

8/20/2009 entered record into the database. Lydia

Page 4 of 127 EIC 4/29/2021 10:30:51 AM

Record status:

Page 5 of 127 EIC 4/29/2021 10:30:51 AM

## Identifying information

Primary No.: P-33-003736

Trinomial: CA-RIV-003736

Name:

Other IDs: Type Name

Other H&M #9-24

Cross-refs:

**Attributes** 

Resource type:

Age: Prehistoric

Information base:

Attribute codes: AP04 (Bedrock milling feature)

Disclosure: Not for publication

Collections: Unknown

Accession no(s): Facility:

**General notes** 

**Recording events** 

Date Recorder(s) Affiliation Notes

1/1/1989 Melinda C. Romano Hatheway & McKenna, Mission

Viejo, CA.

**Associated reports** 

Report No. Year Title Affiliation

RI-02444 1989 AN ARCHAEOLOGICAL ASSESSMENT OF HATHEWAY AND MCKENNA, Mission Viego,

APPROXIMATELY 950 ACRES OF LAND DESIGNATED AS A PORTION OF THE PREISSMAN PROPERTY SPECIFIC PLAN LOCATED NE OF THE CITY OF PERRIS, RIVERSIDE COUNTY, CALIFORNIA

**Location information** 

County: Riverside USGS quad(s): PERRIS

Address: PLSS: UTMs:

Management status

Database record metadata

Date User
Entered: 3/28/2007 jay
Last modified: 4/29/2021 eicadmin

IC actions: Date User Action taken

3/28/2007 jay Added records from hard-copy list provided by EIC.

8/27/2009 Lydia entered record into the database.

Record status:

Page 6 of 127 EIC 4/29/2021 10:30:51 AM

## Identifying information

Primary No.: P-33-003737 Trinomial: CA-RIV-003737

Name:

Other IDs: Type Name

Other H&M #9-25

Cross-refs:

**Attributes** 

Resource type:

Age: Prehistoric

Information base:

Attribute codes: AP04 (Bedrock milling feature)

Disclosure: Not for publication

Collections: Unknown

Accession no(s): Facility:

**General notes** 

**Recording events** 

Date Recorder(s) Affiliation Notes

1/1/1989 Melina C. Romano Hatheway & McKenna, Mission

Viejo, CA.

**Associated reports** 

Report No. Year Title Affiliation

RI-02444 1989 AN ARCHAEOLOGICAL ASSESSMENT OF HATHEWAY AND MCKENNA, Mission Viego,

APPROXIMATELY 950 ACRES OF LAND DESIGNATED AS A PORTION OF THE PREISSMAN PROPERTY SPECIFIC PLAN LOCATED NE OF THE CITY OF PERRIS, RIVERSIDE COUNTY, CALIFORNIA

Location information

County: Riverside USGS quad(s): PERRIS

Address: PLSS: UTMs:

Management status

Database record metadata

Date User
Entered: 3/28/2007 jay
Last modified: 4/29/2021 eicadmin

IC actions: Date User Action taken

3/28/2007 jay Added records from hard-copy list provided by EIC.

8/27/2009 Lydia entered record into the database.

Record status:

Page 7 of 127 EIC 4/29/2021 10:30:51 AM

## Identifying information

Primary No.: P-33-003738

Trinomial: CA-RIV-003738

Name:

Other IDs: Type Name

Other H&M # 9-26

Cross-refs:

**Attributes** 

Resource type:

Age: Prehistoric

Information base:

Attribute codes: AP04 (Bedrock milling feature)

Disclosure: Not for publication

Collections: Unknown

Accession no(s): Facility:

**General notes** 

**Recording events** 

Date Recorder(s) Affiliation Notes

1/1/1989 Melina C. Romano Hatheway & McKenna, Mission

Viejo, CA.

**Associated reports** 

Report No. Year Title Affiliation

RI-02444 1989 AN ARCHAEOLOGICAL ASSESSMENT OF HATHEWAY AND MCKENNA, Mission Viego,

APPROXIMATELY 950 ACRES OF LAND DESIGNATED AS A PORTION OF THE PREISSMAN PROPERTY SPECIFIC PLAN LOCATED NE OF THE CITY OF PERRIS, RIVERSIDE COUNTY, CALIFORNIA

**Location information** 

County: Riverside USGS quad(s): PERRIS

Address:
PLSS:
UTMs:

Management status

Database record metadata

Date User
Entered: 3/28/2007 jay
Last modified: 4/29/2021 eicadmin

IC actions: Date User Action taken

3/28/2007 jay Added records from hard-copy list provided by EIC.

8/27/2009 Lydia entered record into the database.

Record status:

Page 8 of 127 EIC 4/29/2021 10:30:51 AM

## Identifying information

Primary No.: P-33-003748 *Trinomial:* CA-RIV-003748

Name:

Other IDs: Type Name

Other H&M #9-37

Cross-refs:

**Attributes** 

Resource type: Site

Age: Prehistoric

Information base: Survey

Attribute codes: AP04 (Bedrock milling feature)

Disclosure: Not for publication

Collections: Unknown

Accession no(s): Facility:

**General notes** 

**Recording events** 

Date Recorder(s) Affiliation Notes

1/1/1989 Melinda C. Romano Hatheway & McKenna, Mission

Viejo, CA.

**Associated reports** 

Report No. Year Title Affiliation

RI-02444 1989 AN ARCHAEOLOGICAL ASSESSMENT OF HATHEWAY AND MCKENNA, Mission Viego,

APPROXIMATELY 950 ACRES OF LAND DESIGNATED AS A PORTION OF THE PREISSMAN PROPERTY SPECIFIC PLAN LOCATED NE OF THE CITY OF PERRIS, RIVERSIDE COUNTY, CALIFORNIA

**Location information** 

County: Riverside

USGS quad(s): PERRIS
Address:

aaress: PLSS: UTMs:

Management status

Database record metadata

Date User
Entered: 3/28/2007 jay
Last modified: 4/29/2021 eicadmin

IC actions: Date User Action taken

3/28/2007 jay Added records from hard-copy list provided by EIC.

8/31/2009 Lydia entered record into the database.

Record status:

Page 9 of 127 EIC 4/29/2021 10:30:51 AM

## Identifying information

*Primary No.:* P-33-003749 *Trinomial:* CA-RIV-003749

Name:

Other IDs: Type Name

Other H&M #9-38

Cross-refs:

**Attributes** 

Resource type: Site

Age: Prehistoric

Information base: Survey

Attribute codes: AP04 (Bedrock milling feature)

Disclosure: Not for publication

Collections: Unknown

Accession no(s): Facility:

General notes

**Recording events** 

Date Recorder(s) Affiliation Notes

1/1/1989 Melinda C. Romano Hatheway & McKenna, Mission

Viejo, CA.

**Associated reports** 

Report No. Year Title Affiliation

RI-02444 1989 AN ARCHAEOLOGICAL ASSESSMENT OF HATHEWAY AND MCKENNA, Mission Viego,

APPROXIMATELY 950 ACRES OF LAND DESIGNATED AS A PORTION OF THE PREISSMAN PROPERTY SPECIFIC PLAN LOCATED NE OF THE CITY OF PERRIS, RIVERSIDE COUNTY, CALIFORNIA

**Location information** 

County: Riverside USGS quad(s): PERRIS

Address: PLSS: UTMs:

Management status

Database record metadata

Date User
Entered: 3/28/2007 jay
Last modified: 4/29/2021 eicadmin

IC actions: Date User Action taken

3/28/2007 jay Added records from hard-copy list provided by EIC.

8/31/2009 Lydia entered record into the database.

Record status:

Page 10 of 127 EIC 4/29/2021 10:30:51 AM

## Identifying information

Primary No.: P-33-003755

Trinomial: CA-RIV-003755

Name:

Other IDs: Type Name

Other H&M #9-44

Cross-refs:

**Attributes** 

Resource type: Site

Age: Historic

Information base: Survey

Attribute codes: AH04 (Privies/dumps/trash scatters)

Disclosure: Not for publication

Collections: Unknown
Accession no(s): n/a
Facility: n/a

**General notes** 

**Recording events** 

DateRecorder(s)AffiliationNotes2/3/1989Melinda C. RomanoHatheway & McKenna, Missionnone

Viejo, CA.

**Associated reports** 

Report No. Year Title Affiliation

RI-02444 1989 AN ARCHAEOLOGICAL ASSESSMENT OF HATHEWAY AND MCKENNA, Mission Viego,

APPROXIMATELY 950 ACRES OF LAND DESIGNATED AS A PORTION OF THE PREISSMAN PROPERTY SPECIFIC PLAN LOCATED NE OF THE CITY OF PERRIS, RIVERSIDE COUNTY, CALIFORNIA

Location information

County: Riverside USGS quad(s): PERRIS

Address: Address City Assessor's parcel no. Zip code n/a n/a n/a n/a

PLSS: T4S R3W SW1/4 of NE1/4 of Sec. 22 SBBM

UTMs: Zone 11 483300mE 3740800mN NAD27 (datum not provided)

Management status

Database record metadata

Date User
Entered: 3/28/2007 jay
Last modified: 1/5/2021 eicadmin

IC actions: Date User Action taken

3/28/2007 jay Added records from hard-copy list provided by EIC.

8/31/2009 Lydia entered record into the database.

Record status:

Page 11 of 127 EIC 4/29/2021 10:30:51 AM

## Identifying information

Primary No.: P-33-003975 Trinomial: CA-RIV-003975

Name:

Other IDs: Type Name

Other McKenna-FMA-1

Cross-refs:

#### **Attributes**

Resource type: Site

Age: Prehistoric

Information base: Survey

Attribute codes: AP04 (Bedrock milling feature)

Disclosure: Not for publication

Collections: No Accession no(s): NA Facility: NA

#### **General notes**

# **Recording events**

Date Recorder(s) Affiliation Notes

1/1/1990 J. McKenna, C. Reeves, D. McKenna et al.

Reeves

# **Associated reports**

Report No. Year Title Affiliation

RI-02988 1990 HISTORICAL AND ARCHAEOLOGICAL AUTHOR(S)

INVESTIGATIONS OF THE PROPOSED LAKEVIEW/NUEVOPROJECT AREA, PERRIS, RIVERSIDE COUNTY,

CALIFORNIA. PHASE I

RI-10659 2015 Phase I Cultural Resources Assessment for the PCR Services Corporation

Proposed Rio Vista Project, County of

Riverside, California

RI-10660 2016 Phase II Archaeological Resource Assessment PCR Services Corporation

for the Proposed Rio Vista Project, County of

Riverside, California

#### Location information

County: Riverside USGS quad(s): PERRIS

Address: Address City Assessor's parcel no. Zip code
NA NA NA NA NA

PLSS: T4S R3W NW¼ of NE¼ of Sec. 27 SBBM UTMs: Zone 11 483450mE 3740420mN NAD83

# Management status

## Database record metadata

Date User
Entered: 3/28/2007 jay
Last modified: 5/29/2019 studenteic

IC actions: Date User Action taken

7/28/2010 karen Entered into database

3/28/2007 jay Added records from hard-copy list provided by EIC.

5/29/2019 studenteic update added - Crystal S.

Page 12 of 127 EIC 4/29/2021 10:30:51 AM

Record status:

Page 13 of 127 EIC 4/29/2021 10:30:51 AM

## Identifying information

Primary No.: P-33-003976 Trinomial: CA-RIV-003976

Name:

Other IDs: Type Name

Other McKenna-FMA-2

Cross-refs:

#### **Attributes**

Resource type: Site
Age: Prehistoric
Information base: Survey

Attribute codes: AP04 (Bedrock milling feature)

Disclosure: Not for publication

Collections: No Accession no(s): NA Facility: NA

#### **General notes**

# **Recording events**

Date Recorder(s) Affiliation Notes

1/1/1990 J. McKenna, C. Reeves, D. McKenna, et al.

Reeves

# **Associated reports**

Report No. Year Title Affiliation

RI-02988 1990 HISTORICAL AND ARCHAEOLOGICAL INVESTIGATIONS OF THE PROPOSED

Affiliation AUTHOR(S)

LAKEVIEW/NUEVOPROJECT AREA, PERRIS, RIVERSIDE COUNTY, CALIFORNIA. PHASE I

RI-10659 2015 Phase I Cultural Resources Assessment for the PCR Services Corporation

Proposed Rio Vista Project, County of

Riverside, California

RI-10660 2016 Phase II Archaeological Resource Assessment PCR Services Corporation

for the Proposed Rio Vista Project, County of

Riverside, California

#### Location information

County: Riverside USGS quad(s): PERRIS

Address: Address City Assessor's parcel no. Zip code
NA NA NA NA NA

PLSS: T4S R3W NW¼ of NE¼ of Sec. 27 SBBM UTMs: Zone 11 483380mE 3740390mN NAD83

# Management status

## Database record metadata

Date User
Entered: 3/28/2007 jay
Last modified: 5/29/2019 studenteic

IC actions: Date User Action taken

3/28/2007 jay Added records from hard-copy list provided by EIC.

7/28/2010 karen Entered into database 5/29/2019 studenteic Updated - Crystal S.

Page 14 of 127 EIC 4/29/2021 10:30:51 AM

Record status:

Page 15 of 127 EIC 4/29/2021 10:30:51 AM

## Identifying information

Primary No.: P-33-003977 Trinomial: CA-RIV-003977

Name:

Other IDs: Type Name

Other McKenna-FMA-3

Cross-refs:

#### **Attributes**

Resource type: Site

Age: Prehistoric

Information base: Survey

Attribute codes: AP04 (Bedrock milling feature)

Disclosure: Not for publication

Collections: No Accession no(s): NA Facility: NA

#### **General notes**

# Recording events

Date Recorder(s) Affiliation Notes

1/1/1990 J. McKenna, D. Reeves, C. McKenna et al.

Reeves

10/9/2006 K. Garcia, M. Vader, C. PCR Servoces Corporation

McMahon, M. Gonzalez

## **Associated reports**

Report No. Year Title Affiliation
RI-02988 1990 HISTORICAL AND ARCHAEOLOGICAL AUTHOR(S)

INVESTIGATIONS OF THE PROPOSED LAKEVIEW/NUEVOPROJECT AREA, PERRIS, RIVERSIDE COUNTY, CALIFORNIA. PHASE I

RI-10659 2015 Phase I Cultural Resources Assessment for the PCR Services Corporation

Proposed Rio Vista Project, County of

Riverside, California

RI-10660 2016 Phase II Archaeological Resource Assessment PCR Services Corporation

for the Proposed Rio Vista Project, County of

Riverside, California

#### Location information

County: Riverside USGS quad(s): PERRIS

Address: Address City Assessor's parcel no. Zip code
NA NA NA NA NA

PLSS: T4S R3W NW¼ of NE¼ of Sec. 27 SBBM UTMs: Zone 11 483240mE 3740400mN NAD83

## Management status

#### Database record metadata

Date User
Entered: 3/28/2007 jay
Last modified: 5/30/2019 studenteic

IC actions: Date User Action taken

7/28/2010 karen Entered into database

Page 16 of 127 EIC 4/29/2021 10:30:51 AM

3/28/2007 5/30/2019 jay studenteic Added records from hard-copy list provided by EIC. Updated- Crystal S.

Record status:

Page 17 of 127 EIC 4/29/2021 10:30:51 AM

## Identifying information

Primary No.: P-33-003978

Trinomial: CA-RIV-003978

Name:

Other IDs: Type Name

Other McKenna-FMA-4

Cross-refs:

**Attributes** 

Resource type: Site
Age: Prehistoric
Information base: Survey

Attribute codes: AP04 (Bedrock milling feature)

Disclosure: Not for publication

Collections: No Accession no(s): NA Facility: NA

**General notes** 

**Recording events** 

Date Recorder(s) Affiliation Notes

1/1/1990 J. McKenna, D. Reeves, C. McKenna et al.

Reeves

10/9/2006 K. Garcia, M. Vader, C. PCR Services Corporations

McMahon, M. Gonzalez

**Associated reports** 

Report No. Year Title Affiliation
RI-02988 1990 HISTORICAL AND ARCHAEOLOGICAL AUTHOR(S)

INVESTIGATIONS OF THE PROPOSED LAKEVIEW/NUEVOPROJECT AREA, PERRIS, RIVERSIDE COUNTY,

CALIFORNIA. PHASE I

RI-10659 2015 Phase I Cultural Resources Assessment for the PCR Services Corporation

Proposed Rio Vista Project, County of

Riverside, California

RI-10660 2016 Phase II Archaeological Resource Assessment PCR Services Corporation

for the Proposed Rio Vista Project, County of

Riverside, California

Location information

County: Riverside USGS quad(s): PERRIS

Address: Address City Assessor's parcel no. Zip code
NA NA NA NA NA

PLSS: T4S R3W NW¼ of NE¼ of Sec. 27 SBBM UTMs: Zone 11 483250mE 3740280mN NAD83

Management status

Database record metadata

Date User
Entered: 3/28/2007 jay
Last modified: 5/30/2019 studenteic

IC actions: Date User Action taken

3/28/2007 jay Added records from hard-copy list provided by EIC.

Page 18 of 127 EIC 4/29/2021 10:30:51 AM

7/28/2010 5/30/2019 karen studenteic Entered into system Updated - Crystal S.

Record status:

Page 19 of 127 EIC 4/29/2021 10:30:51 AM

## Identifying information

Primary No.: P-33-003979

Trinomial: CA-RIV-003979

Name:

Other IDs: Type Name

Other McKenna-FMA-5

Cross-refs:

**Attributes** 

Resource type: Site

Age: Prehistoric

Information base: Survey

Attribute codes: AP04 (Bedrock milling feature)

Disclosure: Not for publication

Collections: No Accession no(s): Facility:

#### **General notes**

# Recording events

Date Recorder(s) Affiliation Notes

1/1/1990 J. McKenna, D. Reeves, C. McKenna et al.

Reeves

# **Associated reports**

Report No.YearTitleAffiliationRI-029881990HISTORICAL AND ARCHAEOLOGICALAUTHOR(S)

INVESTIGATIONS OF THE PROPOSED LAKEVIEW/NUEVOPROJECT AREA, PERRIS, RIVERSIDE COUNTY, CALIFORNIA. PHASE I

RI-10659 2015 Phase I Cultural Resources Assessment for the PCR Services Corporation

Proposed Rio Vista Project, County of

Riverside, California

RI-10660 2016 Phase II Archaeological Resource Assessment PCR Services Corporation

for the Proposed Rio Vista Project, County of

Riverside, California

# **Location information**

County: Riverside USGS quad(s): PERRIS

Address: PLSS: UTMs:

# Management status

#### Database record metadata

Date User
Entered: 3/28/2007 jay
Last modified: 4/29/2021 eicadmin

IC actions: Date User Action taken

7/28/2010 karen Entered into database

3/28/2007 jay Added records from hard-copy list provided by EIC.

Record status:

Page 20 of 127 EIC 4/29/2021 10:30:51 AM

Identifying information

Primary No.: P-33-004266 Trinomial: CA-RIV-004266

Name:

Other IDs: Type Name

Other LNV-1

Cross-refs:

**Attributes** 

Resource type: Site Age: Prehistoric

Information base: Survey

Attribute codes: AP02 (Lithic scatter); AP04 (Bedrock milling feature)

Disclosure: Not for publication

Collections: No Accession no(s): Facility:

**General notes** 

**Recording events** 

Recorder(s) Affiliation Date Notes

1/1/1992 Ronald M. Bissell RMW Paleo Associates. Incorporated, 23352 Madero,

Suite J Mission Viejo, CA 92691

(714) 770-8042

RMW Paleo Associates, 1/1/1989 Kenneth M. Becker

Incorporated, 23352 Madero, Suite J Mission Viejo, CA 92691

**RMW PALEO ASSOCIATES** 

(714) 770-8042

**Associated reports** 

Report No. Year Affiliation Title

RMW PALEO ASSOCIATES, Mission Viejo, CA RECONNAISSANCE OF THE LAKE NUEVO

**CULTURAL RESOURCES** 

VILLAGE PROJECT, 62 ACRES NEAR PERRIS, RIVERSIDE COUNTY, CALIFORNIA

RI-03677 1992 ARCHAEOLOGICAL TEST EXCAVATION OF

FOUR SITES ON THE LAKE NUEVO VILLAGE PROPERTY, TENTATIVE TRACT 26976, WESTERN RIVERSIDE COUNTY,

**CALIFORNIA** 

**Location information** 

County: Riverside USGS quad(s): PERRIS

RI-03676

1989

Address: PLSS: UTMs:

Management status

Database record metadata

Date User Entered: 3/28/2007 jay Last modified: 4/29/2021 eicadmin

IC actions: Date User Action taken

> 8/19/2010 Venessa Record entered into database.

Page 21 of 127 EIC 4/29/2021 10:30:51 AM

3/28/2007

jay

Added records from hard-copy list provided by EIC.

Record status:

Page 22 of 127 EIC 4/29/2021 10:30:51 AM

## Identifying information

Primary No.: P-33-004267 Trinomial: CA-RIV-004267

Name:

Other IDs: Type Name

Other LNV-2

Cross-refs:

**Attributes** 

Resource type: Site

Age: Prehistoric

Information base: Survey

Attribute codes: AP04 (Bedrock milling feature)

Disclosure: Not for publication

Collections: No
Accession no(s):
Facility:

**General notes** 

**Recording events** 

Date Recorder(s) Affiliation Notes

1/1/1989 Kenneth M. Becker RMW Paleo Associates, Incorporated, 23352 Madero,

Suite J, Mission Viejo, CA 92691

(714) 770-8042

1/1/1992 Ronald M. Bissel RMW Paleo Associates,

Incorporated, 23352 Madero, Suite J, Mission Viejo, CA 92691

**RMW PALEO ASSOCIATES** 

(714) 770-8042

**Associated reports** 

Report No. Year Title Affiliation

RI-03676 1989 CULTURAL RESOURCES RMW PALEO ASSOCIATES, Mission Viejo, CA

RECONNAISSANCE OF THE LAKE NUEVO VILLAGE PROJECT, 62 ACRES NEAR PERRIS, RIVERSIDE COUNTY, CALIFORNIA

RI-03677 1992 ARCHAEOLOGICAL TEST EXCAVATION OF

FOUR SITES ON THE LAKE NUEVO
VILLAGE PROPERTY, TENTATIVE TRACT
26976, WESTERN RIVERSIDE COUNTY,

**CALIFORNIA** 

**Location information** 

County: Riverside

USGS quad(s): PERRIS

Address: PLSS: UTMs:

Management status

Database record metadata

Date User
Entered: 3/28/2007 jay
Last modified: 4/29/2021 eicadmin

IC actions: Date User Action taken

3/28/2007 jay Added records from hard-copy list provided by EIC.

Page 23 of 127 EIC 4/29/2021 10:30:51 AM

8/19/2010

Venessa

Record entered into database.

Record status:

Page 24 of 127 EIC 4/29/2021 10:30:51 AM

Identifying information

Primary No.: P-33-004268

Trinomial: CA-RIV-004268

Name:

Other IDs: Type Name

Other LNV-3

Cross-refs:

**Attributes** 

Resource type: Site

Age: Prehistoric Information base: Survey

Attribute codes: AP02 (Lithic scatter); AP04 (Bedrock milling feature)

Disclosure: Not for publication

Collections: No
Accession no(s):
Facility:

**General notes** 

**Recording events** 

Date Recorder(s) Affiliation Notes

1/1/1992 Ronald M. Bissell RMW Paleo Associates, Incorporated, 23352 Madero,

Suite J Mission Viejo, CA 92691

(714) 770-8042

1/1/1989 Kenneth M. Becker RMW Paleo Associates,

Incorporated, 23352 Madero, Suite J Mission Viejo, CA 92691

**RMW PALEO ASSOCIATES** 

(714) 770-8042

**Associated reports** 

Report No. Year Title Affiliation

RI-03676 1989 CULTURAL RESOURCES RMW PALEO ASSOCIATES, Mission Viejo, CA RECONNAISSANCE OF THE LAKE NUEVO

VILLAGE PROJECT, 62 ACRES NEAR PERRIS, RIVERSIDE COUNTY, CALIFORNIA

RI-03677 1992 ARCHAEOLOGICAL TEST EXCAVATION OF

FOUR SITES ON THE LAKE NUEVO VILLAGE PROPERTY, TENTATIVE TRACT 26976, WESTERN RIVERSIDE COUNTY,

**CALIFORNIA** 

**Location information** 

County: Riverside USGS quad(s): PERRIS

Address: PLSS: UTMs:

Management status

Database record metadata

Date User
Entered: 3/28/2007 jay
Last modified: 4/29/2021 eicadmin

IC actions: Date User Action taken

8/19/2010 Venessa Record entered into database.

Page 25 of 127 EIC 4/29/2021 10:30:51 AM

3/28/2007

jay

Added records from hard-copy list provided by EIC.

Record status:

Page 26 of 127 EIC 4/29/2021 10:30:51 AM

## Identifying information

Primary No.: P-33-004269 Trinomial: CA-RIV-004269

Name:

Other IDs: Type Name

Other LNV-4

Cross-refs:

**Attributes** 

Resource type: Site

Age: Prehistoric Information base: Survey

Attribute codes: AP02 (Lithic scatter); AP04 (Bedrock milling feature)

Disclosure: Not for publication

Collections: No Accession no(s): Facility:

**General notes** 

**Recording events** 

Recorder(s) Affiliation Date Notes

1/1/1992 Ronald M. Bissell RMW Paleo Associates. Incorporated, 23352 Madero,

Suite J, Mission Viejo, CA 92691

(714) 770-8042

RMW Paleo 1/1/1989 Kenneth M. Becker

Associates, Incorporated, 23352 Madero, Suite J, Mission Viejo, CA 92691 (714) 770-8042

**Associated reports** 

Report No. Year Affiliation Title

RI-03634 1992 SAN DIEGO PIPELINE NO.6 PROJECT. KELLER ENVIRONMENTAL ASSOCIATES

> **ENVIRONMENTAL PLANNING TECHNICAL** REPORT, CULTURAL AND ETHNOGRAPHIC

RESOURCES.

RI-03676 1989 **CULTURAL RESOURCES** RMW PALEO ASSOCIATES, Mission Viejo, CA

RECONNAISSANCE OF THE LAKE NUEVO VILLAGE PROJECT, 62 ACRES NEAR PERRIS, RIVERSIDE COUNTY, CALIFORNIA

26976, WESTERN RIVERSIDE COUNTY,

RI-03677 1992 ARCHAEOLOGICAL TEST EXCAVATION OF

**RMW PALEO ASSOCIATES** FOUR SITES ON THE LAKE NUEVO VILLAGE PROPERTY, TENTATIVE TRACT

**CALIFORNIA** 

Location information

County: Riverside USGS quad(s): PERRIS

> Address: PLSS: UTMs:

Management status

Page 27 of 127 EIC 4/29/2021 10:30:51 AM

# Database record metadata

Date User
Entered: 3/28/2007 jay
Last modified: 4/29/2021 eicadmin

IC actions: Date User Action taken

8/31/2010 Venessa Records entered into database.

3/28/2007 jay Added records from hard-copy list provided by EIC.

Record status:

Page 28 of 127 EIC 4/29/2021 10:30:51 AM

# Identifying information

Primary No.: P-33-004719

Trinomial: CA-RIV-004719

Name:

Other IDs: Type Name

Other Perris #1

Cross-refs:

#### **Attributes**

Resource type: Structure

Age: Historic

Information base: Survey

Attribute codes: HP44 (Adobe building/structure)

Disclosure: Not for publication

Collections: No Accession no(s): Facility:

## **General notes**

# **Recording events**

Date Recorder(s) Affiliation Notes

1/1/1991 Lisa LeCount Chambers Group, Inc.

# **Associated reports**

## **Location information**

County: Riverside USGS quad(s): PERRIS

Address: PLSS: UTMs:

## Management status

# Database record metadata

Date User
Entered: 3/28/2007 jay
Last modified: 4/29/2021 eicadmin

IC actions: Date User Action taken

3/28/2007 jay Added records from hard-copy list provided by EIC.

2/4/2011 Gaby Entered record data

Record status:

Page 29 of 127 EIC 4/29/2021 10:30:51 AM

Identifying information

Primary No.: P-33-005779

Trinomial: Name:

Other IDs: Type Name

Other Perris Ranger Unit Headquarters

Cross-refs:

**Attributes** 

Resource type: Building

Age: Historic

Information base: Survey

Attribute codes: HP02 (Single family property)

Disclosure: Not for publication

Collections: No Accession no(s): Facility:

**General notes** 

**Recording events** 

Date Recorder(s) Affiliation Notes

1/1/1994 Mark V. Thornton Historian-Consultant

**Associated reports** 

Report No. Year Title Affiliation

RI-10814 2001 Management Plan for CDF's Historic Buildings California Department of Forestry and Fire

and Archaeological Sites Protection

Location information

County: Riverside USGS quad(s): PERRIS

Address: Address City Assessor's parcel no. Zip code

210 West San Jansinto Street Perris 92370

PLSS: T4S R3W SE1/4 of SE1/4 of Sec. 30 SBBM

UTMs:

Management status

Database record metadata

Date User
Entered: 3/28/2007 jay
Last modified: 4/29/2021 eicadmin

IC actions: Date User Action taken

3/28/2007 jay Added records from hard-copy list provided by EIC.

2/25/2011 gaby Entered and updated record data

Record status:

Page 30 of 127 EIC 4/29/2021 10:30:51 AM

Identifying information

Primary No.: P-33-007587

Trinomial: Name:

Other IDs: Type Name

Other City of Perris, West 4th St. Historic District

Cross-refs:

**Attributes** 

Resource type: District

Age: Historic

Information base: Survey

Attribute codes: AH07 (Roads/trails/railroad grades); HP02 (Single family property); HP17 (Railroad depot)

Disclosure: Not for publication

Collections: No Accession no(s): Facility:

**General notes** 

**Recording events** 

Date Recorder(s) Affiliation Notes

1/1/1982 Riverside County Historical

Commission

2/13/2003 Carrie Chasteen Myra L. Frank & Associates

**Associated reports** 

Report No. Year Title Affiliation

RI-04404 2000 FINAL CULTURAL RESOURCES INVENTORY JONES AND STOKES ASSOCIATES, INC.

REPORT FOR THE WILLIAMS

COMMUNICATIONS, INC., FIBER OPTIC CABLE SYSTEM INSTALLATION PROJECT, RIVERSIDE TO SAN DIEGO, CALIFORNIA

VOL I-IV.

Location information

County: Riverside USGS quad(s): PERRIS

Address: Address City Assessor's parcel no. Zip code
West 4th St. Perris 92370

PLSS: UTMs:

Management status

Database record metadata

Date User
Entered: 3/28/2007 jay

Last modified: 5/2/2019 studenteic

IC actions: Date User Action taken

4/5/2011 isaiah Information entered into database.

3/28/2007 jay Added records from hard-copy list provided by EIC.

5/2/2019 studenteic Update entered by Kimberly Lai

Record status:

Page 31 of 127 EIC 4/29/2021 10:30:52 AM

## Identifying information

Primary No.: P-33-007600

Trinomial:

Name: German ME Church

Other IDs: Type Name

Resource Name German ME Church

Cross-refs:

### **Attributes**

Resource type: Building Age: Historic

Information base: Survey

Attribute codes: HP06 (1-3 story commercial building); HP16 (Religious building)

Disclosure: Not for publication

Collections: Unknown

Accession no(s): Facility:

### **General notes**

# **Recording events**

Date Recorder(s) Affiliation Notes

1/1/1982 D. Cross Riverside County Historical

Comm.

## **Associated reports**

### Location information

County: Riverside

USGS quad(s): PERRIS

Address: Address City Assessor's parcel no. Zip code

260 W. 3rd St. Perris 92370

PLSS: UTMs:

## Management status

# Database record metadata

Date User
Entered: 3/28/2007 jay
Last modified: 4/29/2021 eicadmin

IC actions: Date User Action taken

4/6/2011 Ramon Entered and updated record information

3/28/2007 jay Added records from hard-copy list provided by EIC.

Record status:

Page 32 of 127 EIC 4/29/2021 10:30:52 AM

### Identifying information

Primary No.: P-33-007601

Trinomial:

Name: Perris Depot

Other IDs: Type Name

Resource Name Perris Depot
Other Santa Fe Depot

Cross-refs:

### **Attributes**

Resource type: Building

Age: Historic

Information base: Survey

Attribute codes: HP17 (Railroad depot)

Disclosure: Not for publication

Collections: Unknown

Accession no(s):

Facility:

### **General notes**

## **Recording events**

DateRecorder(s)AffiliationNotes1/1/1994I. MinnichOrange Empire Railway Museum1/1/1987R. Mason/R. HathewayScietific Resource Surveys1/1/1982R. KnightRiverside County Historical Comm

2/13/2003 Carrie Chasteen Myra L. Frank & Associates

# **Associated reports**

Report No. Year Title Affiliation

RI-02324 1987 HISTORIC PROPERTY SURVEY REPORT, SCIENTIFIC RESOURCE SURVEYES, INC.,

HIGHWAY 74 (FOURTH STREET) HUNTINGTON BEACH, CA

FINAL CULTURAL RESOURCES INVENTORY JONES AND STOKES ASSOCIATES, INC.

WIDENING, CITY OF PERRIS, CALIFORNIA

REPORT FOR THE WILLIAMS

COMMUNICATIONS, INC., FIBER OPTIC CABLE SYSTEM INSTALLATION PROJECT,

RIVERSIDE TO SAN DIEGO, CALIFORNIA

VOL I-IV.

### Location information

County: Riverside USGS quad(s): PERRIS

RI-04404

2000

Address: Address City Assessor's parcel no. Zip code

120 W. Fourth Street Perris 92570

PLSS: UTMs:

### Management status

# Database record metadata

Date User
Entered: 3/28/2007 jay
Last modified: 5/2/2019 studenteic

IC actions: Date User Action taken

4/6/2011 Ramon Entered and updated record information

Page 33 of 127 EIC 4/29/2021 10:30:52 AM

3/28/2007 5/2/2019 jay studenteic Added records from hard-copy list provided by EIC. Update entered by Kimberly Lai

Record status:

Page 34 of 127 EIC 4/29/2021 10:30:52 AM

## Identifying information

Primary No.: P-33-007602

Trinomial: Name: Other IDs: Cross-refs:

### **Attributes**

Resource type: Site

Age: Historic Information base: Survey

Attribute codes: HP02 (Single family property)

Disclosure: Not for publication

Collections: Unknown

Accession no(s): Facility:

### **General notes**

## **Recording events**

Date Recorder(s) Affiliation Notes

1/1/1987 R. Hatheway & Associates
1/1/1982 W. Hedges Riverside County Historical

Comm.

## **Associated reports**

Report No. Year Title Affiliation

WIDENING, CITY OF PERRIS, CALIFORNIA

RI-02324 1987 HISTORIC PROPERTY SURVEY REPORT, SCIENTIFIC RESOURCE SURVEYES, INC.,

HIGHWAY 74 (FOURTH STREET) HUNTINGTON BEACH, CA

### Location information

County: Riverside USGS quad(s): PERRIS

Address: Address City Assessor's parcel no. Zip code

326 W. Fourth Perris 92370

PLSS: UTMs:

### Management status

# Database record metadata

Date User
Entered: 3/28/2007 jay
Last modified: 4/29/2021 eicadmin

IC actions: Date User Action taken

3/28/2007 jay Added records from hard-copy list provided by EIC.

4/6/2011 Ramon Entered and updated record information

Record status:

Page 35 of 127 EIC 4/29/2021 10:30:52 AM

## Identifying information

Primary No.: P-33-007603

Trinomial: Name: Other IDs: Cross-refs:

### **Attributes**

Resource type: Building

Age: Historic Information base: Survey

Attribute codes: HP02 (Single family property)

Disclosure: Not for publication

Collections: Unknown

Accession no(s): Facility:

### **General notes**

## **Recording events**

Date Recorder(s) Affiliation Notes

1/1/1987R. HathewayHatheway & Associates1/1/1982B. HarmonRiverside County Historical

Comm.

## **Associated reports**

Report No. Year Title Affiliation

RI-02324 1987 HISTORIC PROPERTY SURVEY REPORT, SCIENTIFIC RESOURCE SURVEYES, INC.,

HIGHWAY 74 (FOURTH STREET) HUNTINGTON BEACH, CA WIDENING, CITY OF PERRIS, CALIFORNIA

### Location information

County: Riverside USGS quad(s): PERRIS

Address: PLSS:

UTMs:

# Management status

# Database record metadata

Date User

Entered: 3/28/2007 jay
Last modified: 4/29/2021 eicadmin

IC actions: Date User Action taken

4/6/2011 Ramon Entered and updated record information

3/28/2007 jay Added records from hard-copy list provided by EIC.

Record status:

Page 36 of 127 EIC 4/29/2021 10:30:52 AM

## Identifying information

Primary No.: P-33-007605

Trinomial: Name: Other IDs: Cross-refs:

### **Attributes**

Resource type: Building

Age: Historic

Information base: Survey

Attribute codes: HP02 (Single family property)

Disclosure: Not for publication

Collections: Unknown

Accession no(s): Facility:

### **General notes**

## Recording events

Date Recorder(s) Affiliation Notes

1/1/1982 W. Hedges Riverside County Historical

Comm.

## **Associated reports**

### **Location information**

County: Riverside USGS quad(s): PERRIS

Address: PLSS: UTMs:

## Management status

### Database record metadata

Date User
Entered: 3/28/2007 jay
Last modified: 4/29/2021 eicadmin

IC actions: Date User Action taken

4/6/2011 Ramon Entered and udpated record information

3/28/2007 jay Added records from hard-copy list provided by EIC.

Record status:

Page 37 of 127 EIC 4/29/2021 10:30:52 AM

## Identifying information

Primary No.: P-33-007606

Trinomial: Name: Other IDs: Cross-refs:

### **Attributes**

Resource type: Building

Age: Historic

Information base: Survey

Attribute codes: HP02 (Single family property)

Disclosure: Not for publication

Collections: Unknown

Accession no(s): Facility:

### **General notes**

## **Recording events**

Date Recorder(s) Affiliation Notes

1/1/1982 K. Kedges Riverside County Historical

Comm.

## **Associated reports**

### **Location information**

County: Riverside USGS quad(s): PERRIS

Address: PLSS: UTMs:

## Management status

### Database record metadata

Date User
Entered: 3/28/2007 jay
Last modified: 4/29/2021 eicadmin

IC actions: Date User Action taken

4/6/2011 Ramon Entered and updated record information

3/28/2007 jay Added records from hard-copy list provided by EIC.

Record status:

Page 38 of 127 EIC 4/29/2021 10:30:52 AM

## Identifying information

Primary No.: P-33-007607

Trinomial: Name: Other IDs: Cross-refs:

### **Attributes**

Resource type: Building

Age: Historic

Information base: Survey

Attribute codes: HP02 (Single family property)

Disclosure: Not for publication

Collections: Unknown

Accession no(s): Facility:

### **General notes**

## Recording events

Date Recorder(s) Affiliation Notes

1/1/1982 R. Knight Riverside County Historical

Comm.

## **Associated reports**

### **Location information**

County: Riverside USGS quad(s): PERRIS

Address: PLSS: UTMs:

## Management status

### Database record metadata

Date User
Entered: 3/28/2007 jay
Last modified: 4/29/2021 eicadmin

IC actions: Date User Action taken

4/6/2011 Ramon Entered and updated record information

3/28/2007 jay Added records from hard-copy list provided by EIC.

Record status:

Page 39 of 127 EIC 4/29/2021 10:30:52 AM

## Identifying information

Primary No.: P-33-007608

Trinomial: Name: Other IDs: Cross-refs:

### **Attributes**

Resource type: Building

Age: Historic

Information base: Survey

Attribute codes: HP16 (Religious building)

Disclosure: Not for publication

Collections: Unknown

Accession no(s): Facility:

### **General notes**

## **Recording events**

Date Recorder(s) Affiliation Notes

1/1/1982 K. Hedges Riverside County Historical

Comm.

## **Associated reports**

### **Location information**

County: Riverside

USGS quad(s): PERRIS
Address:

PLSS: UTMs:

## Management status

### Database record metadata

Date User
Entered: 3/28/2007 jay
Last modified: 4/29/2021 eicadmin

IC actions: Date User Action taken

3/28/2007 jay Added records from hard-copy list provided by EIC.

4/6/2011 Ramon Entered and updated record information

Record status:

Page 40 of 127 EIC 4/29/2021 10:30:52 AM

## Identifying information

Primary No.: P-33-007609

Trinomial: Name: Other IDs: Cross-refs:

### **Attributes**

Resource type: Building

Age: Historic

Information base: Survey

Attribute codes: HP06 (1-3 story commercial building)

Disclosure: Not for publication

Collections: Unknown

Accession no(s): Facility:

### **General notes**

## **Recording events**

Date Recorder(s) Affiliation Notes

1/1/1982 D. Cross Riverside County Historical

Comm.

## **Associated reports**

### **Location information**

County: Riverside USGS quad(s): PERRIS

Address: PLSS: UTMs:

## Management status

### Database record metadata

Date User
Entered: 3/28/2007 jay
Last modified: 4/29/2021 eicadmin

IC actions: Date User Action taken

3/28/2007 jay Added records from hard-copy list provided by EIC.

4/6/2011 Ramon Entered and updated record information

Record status:

Page 41 of 127 EIC 4/29/2021 10:30:52 AM

## Identifying information

Primary No.: P-33-007610

Trinomial: Name: Other IDs: Cross-refs:

### **Attributes**

Resource type: Building

Age: Historic

Information base: Survey

Attribute codes: HP02 (Single family property)

Disclosure: Not for publication

Collections: Unknown

Accession no(s):
Facility:

### **General notes**

## **Recording events**

Date Recorder(s) Affiliation Notes

1/1/1982 B. Harmon Riverside County Historical

Comm.

## **Associated reports**

### **Location information**

County: Riverside USGS quad(s): PERRIS

Address: PLSS: UTMs:

## Management status

### Database record metadata

Date User
Entered: 3/28/2007 jay
Last modified: 4/29/2021 eicadmin

IC actions: Date User Action taken

4/6/2011 Ramon Entered and updated record information

3/28/2007 jay Added records from hard-copy list provided by EIC.

Record status:

Page 42 of 127 EIC 4/29/2021 10:30:52 AM

## Identifying information

Primary No.: P-33-007611

Trinomial: Name: Other IDs: Cross-refs:

### **Attributes**

Resource type: Building

Age: Historic

Information base: Survey

Attribute codes: HP02 (Single family property)

Disclosure: Not for publication

Collections: Unknown

Accession no(s): Facility:

### **General notes**

## **Recording events**

Date Recorder(s) Affiliation Notes

1/1/1982 B. Harmon Riverside County Historical

Comm.

## **Associated reports**

### **Location information**

County: Riverside USGS quad(s): PERRIS

Address: PLSS: UTMs:

## Management status

### Database record metadata

Date User
Entered: 3/28/2007 jay
Last modified: 4/29/2021 eicadmin

IC actions: Date User Action taken

4/6/2011 Ramon Entered and updated record information

3/28/2007 jay Added records from hard-copy list provided by EIC.

Record status:

Page 43 of 127 EIC 4/29/2021 10:30:52 AM

## Identifying information

Primary No.: P-33-007613

Trinomial: Name: Other IDs: Cross-refs:

### **Attributes**

Resource type: Building

Age: Historic Information base: Survey

Attribute codes: HP02 (Single family property)

Disclosure: Not for publication

Collections: Unknown

Accession no(s): Facility:

### **General notes**

## **Recording events**

Date Recorder(s) Affiliation Notes

1/1/1982 K. Hedges Riverside County Historical

Comm.

1/1/1987 R. Hatheway Associates

## **Associated reports**

Report No. Year Title Affiliation

RI-02324 1987 HISTORIC PROPERTY SURVEY REPORT, SCIENTIFIC RESOURCE SURVEYES, INC.,

HIGHWAY 74 (FOURTH STREET) HUNTINGTON BEACH, CA WIDENING, CITY OF PERRIS, CALIFORNIA

### Location information

County: Riverside

USGS quad(s): PERRIS
Address:
PLSS:

UTMs:

# Management status

# Database record metadata

Date User

Entered: 3/28/2007 jay
Last modified: 4/29/2021 eicadmin

IC actions: Date User Action taken

4/6/2011 Ramon Entered and updated record information

3/28/2007 jay Added records from hard-copy list provided by EIC.

Record status:

Page 44 of 127 EIC 4/29/2021 10:30:52 AM

## Identifying information

Primary No.: P-33-007614

Trinomial: Name: Other IDs: Cross-refs:

### **Attributes**

Resource type: Building

Age: Historic Information base: Survey

Attribute codes: HP02 (Single family property); HP05 (Hotel/motel)

Disclosure: Not for publication

Collections: Unknown

Accession no(s): Facility:

### **General notes**

## **Recording events**

Date Recorder(s) Affiliation Notes

1/1/1982 W. Hedges Riverside County Historical

Comm.

## **Associated reports**

### **Location information**

County: Riverside USGS quad(s): PERRIS

Address: PLSS: UTMs:

## Management status

### Database record metadata

Date User
Entered: 3/28/2007 jay
Last modified: 4/29/2021 eicadmin

IC actions: Date User Action taken

3/28/2007 jay Added records from hard-copy list provided by EIC.

4/6/2011 Ramon Entered and updated record information

Record status:

Page 45 of 127 EIC 4/29/2021 10:30:52 AM

## Identifying information

Primary No.: P-33-007615

Trinomial: Name: Other IDs: Cross-refs:

### **Attributes**

Resource type: Building

Age: Historic

Information base: Survey

Attribute codes: HP05 (Hotel/motel)

Disclosure: Not for publication

Collections: Unknown

Accession no(s): Facility:

### **General notes**

## **Recording events**

Date Recorder(s) Affiliation Notes

1/1/1992V. BautistaSmith, Peroni, & Fox1/1/1982B. HarmonRiverside County Historical

Comm.

## **Associated reports**

#### Location information

County: Riverside USGS quad(s): PERRIS

Address: PLSS: UTMs:

# Management status

### Database record metadata

Date User
Entered: 3/28/2007 jay
Last modified: 4/29/2021 eicadmin

IC actions: Date User Action taken

4/6/2011 Ramon Entered and updated record information

3/28/2007 jay Added records from hard-copy list provided by EIC.

Record status:

Page 46 of 127 EIC 4/29/2021 10:30:52 AM

Identifying information

Primary No.: P-33-007616

Trinomial: Name:

Other IDs: Type Name

> Other Bank of Perris

Cross-refs:

**Attributes** 

Resource type: Building Age: Historic

Information base: Survey

Attribute codes: HP06 (1-3 story commercial building)

Disclosure: Not for publication

Collections: Unknown

Accession no(s): Facility:

**General notes** 

**Recording events** 

Recorder(s) Affiliation Date Notes

1/1/1987 R. Mason/R. Hatheway Scietific Resource Surveys 1/1/1982 Riverside County Historical B. Harmon

Comm.

Carrie Chasteen 2/13/2003 Myra L. Frank & Associates

**Associated reports** 

Report No. Year Title Affiliation

HISTORIC PROPERTY SURVEY REPORT. SCIENTIFIC RESOURCE SURVEYES, INC., RI-02324 1987 HUNTINGTON BEACH, CA

**HIGHWAY 74 (FOURTH STREET)** 

WIDENING, CITY OF PERRIS, CÁLIFORNIA

Location information

County: Riverside

USGS quad(s): PERRIS

Address: Address City Assessor's parcel no. Zip code

400 S. D St. Perris 313-112-011 92570

PLSS: UTMs:

Management status

Database record metadata

Date User Entered: 3/28/2007 jay Last modified: 5/2/2019 studenteic

IC actions: Date User Action taken

> 4/6/2011 Ramon Entered and updated record information

3/28/2007 Added records from hard-copy list provided by EIC. jay

5/2/2019 studenteic Update entered by Kimberly Lai

Record status:

Page 47 of 127 EIC 4/29/2021 10:30:52 AM

## Identifying information

Primary No.: P-33-007618

Trinomial: Name: Other IDs: Cross-refs:

### **Attributes**

Resource type: Building

Age: Historic

Information base: Survey

Attribute codes: HP02 (Single family property)

Disclosure: Not for publication

Collections: Unknown

Accession no(s): Facility:

### **General notes**

## **Recording events**

Date Recorder(s) Affiliation Notes

1/1/1982 B. Harmon Riverside County Historical

Comm.

## **Associated reports**

### **Location information**

County: Riverside USGS quad(s): PERRIS

Address: PLSS: UTMs:

## Management status

### Database record metadata

Date User
Entered: 3/28/2007 jay
Last modified: 4/29/2021 eicadmin

IC actions: Date User Action taken

4/5/2011 Ramon Entered and updated record information

3/28/2007 jay Added records from hard-copy list provided by EIC.

Record status:

Page 48 of 127 EIC 4/29/2021 10:30:52 AM

## Identifying information

Primary No.: P-33-007624

Trinomial: Name: Other IDs: Cross-refs:

### **Attributes**

Resource type: Building

Age: Historic

Information base: Survey

Attribute codes: HP29 (Landscape architecture)

Disclosure: Not for publication

Collections: Unknown

Accession no(s): Facility:

### **General notes**

## Recording events

Date Recorder(s) Affiliation Notes

1/1/1982 B. Harmon Riverside County Historical

Comm.

## **Associated reports**

### **Location information**

County: Riverside USGS quad(s): PERRIS

Address: PLSS: UTMs:

## Management status

### Database record metadata

Date User
Entered: 3/28/2007 jay
Last modified: 4/29/2021 eicadmin

IC actions: Date User Action taken

3/28/2007 jay Added records from hard-copy list provided by EIC.

4/5/2011 Ramon Entered and updated record information

Record status:

Page 49 of 127 EIC 4/29/2021 10:30:52 AM

## Identifying information

Primary No.: P-33-007629

Trinomial: Name: Other IDs: Cross-refs:

### **Attributes**

Resource type: Building

Age: Historic

Information base: Survey

Attribute codes: HP02 (Single family property); HP33 (Farm/ranch)

Disclosure: Not for publication

Collections: Unknown

Accession no(s): Facility:

### **General notes**

## **Recording events**

Date Recorder(s) Affiliation Notes

1/1/1982 B. Harmon Riverside County Historical

Comm.

## **Associated reports**

### **Location information**

County: Riverside USGS quad(s): PERRIS

Address: PLSS: UTMs:

## Management status

### Database record metadata

Date User
Entered: 3/28/2007 jay
Last modified: 4/29/2021 eicadmin

IC actions: Date User Action taken

3/28/2007 jay Added records from hard-copy list provided by EIC.

4/5/2011 Ramon Entered and updated record information

Record status:

Page 50 of 127 EIC 4/29/2021 10:30:52 AM

## Identifying information

Primary No.: P-33-007631

Trinomial: Name: Other IDs: Cross-refs:

### **Attributes**

Resource type: Building

Age: Historic

Information base: Survey

Attribute codes: HP07 (3+ story commercial building)

Disclosure: Not for publication

Collections: Unknown

Accession no(s): Facility:

### **General notes**

## **Recording events**

Date Recorder(s) Affiliation Notes

1/1/1982 B. Harmon Riverside County Historical

Comm.

## **Associated reports**

### **Location information**

County: Riverside USGS quad(s): PERRIS

Address: PLSS: UTMs:

## Management status

### Database record metadata

Date User
Entered: 3/28/2007 jay
Last modified: 4/29/2021 eicadmin

IC actions: Date User Action taken

4/5/2011 Ramon Entered and updated record information

3/28/2007 jay Added records from hard-copy list provided by EIC.

Record status:

Page 51 of 127 EIC 4/29/2021 10:30:52 AM

## Identifying information

Primary No.: P-33-007632

Trinomial: Name: Other IDs: Cross-refs:

### **Attributes**

Resource type: Building

Age: Historic

Information base: Survey

Attribute codes: HP13 (Community center/social hall); HP15 (Educational building)

Disclosure: Not for publication

Collections: Unknown

Accession no(s): Facility:

## General notes

## **Recording events**

Date Recorder(s) Affiliation Notes

1/1/1982 B. Harmon Riverside County Historical

Comm.

## **Associated reports**

### **Location information**

County: Riverside USGS quad(s): PERRIS

Address: PLSS: UTMs:

## Management status

### Database record metadata

Date User
Entered: 3/28/2007 jay
Last modified: 4/29/2021 eicadmin

IC actions: Date User Action taken

3/28/2007 jay Added records from hard-copy list provided by EIC.

4/5/2011 Ramon Entered and updated record information

Record status:

Page 52 of 127 EIC 4/29/2021 10:30:52 AM

## Identifying information

Primary No.: P-33-007633

Trinomial: Name: Other IDs: Cross-refs:

### **Attributes**

Resource type: Building

Age: Historic

Information base: Survey

Attribute codes: HP14 (Government building); HP15 (Educational building)

Disclosure: Not for publication

Collections: Unknown

Accession no(s): Facility:

### **General notes**

## **Recording events**

Date Recorder(s) Affiliation Notes

1/1/1982 B. Harmon Riverside County Historical

Comm.

## **Associated reports**

### **Location information**

County: Riverside USGS quad(s): PERRIS

Address: PLSS: UTMs:

## Management status

### Database record metadata

Date User
Entered: 3/28/2007 jay
Last modified: 4/29/2021 eicadmin

IC actions: Date User Action taken

3/28/2007 jay Added records from hard-copy list provided by EIC.

4/5/2011 Ramon Entered and updated record information

Record status:

Page 53 of 127 EIC 4/29/2021 10:30:52 AM

## Identifying information

Primary No.: P-33-007634

Trinomial: Name: Other IDs: Cross-refs:

### **Attributes**

Resource type: Building

Age: Historic

Information base: Survey

Attribute codes: HP14 (Government building); HP15 (Educational building)

Disclosure: Not for publication

Collections: Unknown

Accession no(s): Facility:

### **General notes**

## **Recording events**

Date Recorder(s) Affiliation Notes

1/1/1982 B. Harmon Riverside County Historical

Comm.

## **Associated reports**

### **Location information**

County: Riverside USGS quad(s): PERRIS

Address: PLSS: UTMs:

## Management status

### Database record metadata

Date User
Entered: 3/28/2007 jay
Last modified: 4/29/2021 eicadmin

IC actions: Date User Action taken

4/5/2011 Ramon Entered and updated record information

3/28/2007 jay Added records from hard-copy list provided by EIC.

Record status:

Page 54 of 127 EIC 4/29/2021 10:30:52 AM

## Identifying information

Primary No.: P-33-007635

Trinomial: Name: Other IDs: Cross-refs:

### **Attributes**

Resource type: Building

Age: Historic Information base: Survey

Attribute codes: HP14 (Government building); HP15 (Educational building)

Disclosure: Not for publication

Collections: Unknown

Accession no(s): Facility:

### **General notes**

## **Recording events**

Date Recorder(s) Affiliation Notes

1/1/1982 B. Harmon Riverside County Historical

Comm.

## **Associated reports**

### **Location information**

County: Riverside USGS quad(s): PERRIS

Address: PLSS: UTMs:

## Management status

### Database record metadata

Date User
Entered: 3/28/2007 jay
Last modified: 4/29/2021 eicadmin

IC actions: Date User Action taken

3/28/2007 jay Added records from hard-copy list provided by EIC.

4/5/2011 Ramon Entered and updated record information

Record status:

Page 55 of 127 EIC 4/29/2021 10:30:52 AM

Identifying information

Primary No.: P-33-007645

Trinomial: Name:

Other IDs: Type Name

Other 246 Lomita Dr.

Cross-refs:

**Attributes** 

Resource type: Building Age: Historic

Information base: Survey

Attribute codes: HP02 (Single family property)

Disclosure: Not for publication

Collections: Unknown

Accession no(s): Facility:

**General notes** 

**Recording events** 

Date Recorder(s) Affiliation Notes

1/1/1982 W. Hedges Riverside County Historical

Comm.

2/13/2003 Carrie Chasteen Myra L. Frank & Associates

**Associated reports** 

Report No. Year Title Affiliation

RI-10652 2003 San Jacinto Branch Line Riverside County, Myra L. Frank & Associates, Inc

California Determination of Eligibility and

Effects Report

**Location information** 

County: Riverside USGS quad(s): PERRIS

Address: Address City Assessor's parcel no. Zip code

246 Lomita Dr. Perris 311-100-023 92570

PLSS: UTMs:

Management status

Database record metadata

Date User
Entered: 3/28/2007 jay
Last modified: 5/2/2019 studenteic

IC actions: Date User Action taken

3/28/2007 jay Added records from hard-copy list provided by EIC.

4/5/2011 Ramon Entered and updated record information

5/2/2019 studenteic Update entered by Kimberly Lai

Record status:

Page 56 of 127 EIC 4/29/2021 10:30:52 AM

## Identifying information

Primary No.: P-33-007651

Trinomial: Name: Other IDs: Cross-refs:

### **Attributes**

Resource type: Building

Age: Historic

Information base: Survey

Attribute codes: HP02 (Single family property)

Disclosure: Not for publication

Collections: Unknown

Accession no(s):
Facility:

### **General notes**

## **Recording events**

Date Recorder(s) Affiliation Notes

1/1/1982 W. Hedges Riverside County Historical

Comm.

## **Associated reports**

### **Location information**

County: Riverside

USGS quad(s): PERRIS

Address: PLSS: UTMs:

## Management status

### Database record metadata

Date User
Entered: 3/28/2007 jay
Last modified: 4/29/2021 eicadmin

IC actions: Date User Action taken

4/5/2011 Ramon Entered and updated record information

3/28/2007 jay Added records from hard-copy list provided by EIC.

Record status:

Page 57 of 127 EIC 4/29/2021 10:30:52 AM

## Identifying information

Primary No.: P-33-007654

Trinomial: Name: Other IDs: Cross-refs:

### **Attributes**

Resource type: Building

Age: Historic

Information base: Survey

Attribute codes: HP02 (Single family property)

Disclosure: Not for publication

Collections: Unknown

Accession no(s): Facility:

### **General notes**

## Recording events

Date Recorder(s) Affiliation Notes

1/1/1982 B. Harmon Riverside County Historical

Comm.

## **Associated reports**

### **Location information**

County: Riverside USGS quad(s): PERRIS

Address: PLSS: UTMs:

## Management status

### Database record metadata

Date User
Entered: 3/28/2007 jay
Last modified: 4/29/2021 eicadmin

IC actions: Date User Action taken

4/5/2011 Ramon Entered and updated record information

3/28/2007 jay Added records from hard-copy list provided by EIC.

Record status:

Page 58 of 127 EIC 4/29/2021 10:30:52 AM

## Identifying information

Primary No.: P-33-007655

Trinomial: Name: Other IDs: Cross-refs:

### **Attributes**

Resource type: Building

Age: Historic

Information base: Survey

Attribute codes: HP02 (Single family property)

Disclosure: Not for publication

Collections: Unknown

Accession no(s): Facility:

### **General notes**

## Recording events

Date Recorder(s) Affiliation Notes

1/1/1982 W. Hedges Riverside County Historical

Comm.

## **Associated reports**

### **Location information**

County: Riverside USGS quad(s): PERRIS

Address: PLSS: UTMs:

## Management status

### Database record metadata

Date User
Entered: 3/28/2007 jay
Last modified: 4/29/2021 eicadmin

IC actions: Date User Action taken

4/5/2011 Ramon Entered and updated record information

3/28/2007 jay Added records from hard-copy list provided by EIC.

Record status:

Page 59 of 127 EIC 4/29/2021 10:30:52 AM

## Identifying information

Primary No.: P-33-007656

Trinomial: Name: Other IDs: Cross-refs:

### **Attributes**

Resource type: Building

Age: Historic

Information base: Survey

Attribute codes: HP02 (Single family property)

Disclosure: Not for publication

Collections: Unknown

Accession no(s): Facility:

### **General notes**

## Recording events

Date Recorder(s) Affiliation Notes

1/1/1982 W. Hedges Riverside County Historical

Comm.

## **Associated reports**

### **Location information**

County: Riverside USGS quad(s): PERRIS

Address: PLSS: UTMs:

## Management status

### Database record metadata

Date User
Entered: 3/28/2007 jay
Last modified: 4/29/2021 eicadmin

IC actions: Date User Action taken

3/28/2007 jay Added records from hard-copy list provided by EIC.

4/5/2011 Ramon Entered and updated record information

Record status:

Page 60 of 127 EIC 4/29/2021 10:30:52 AM

## Identifying information

Primary No.: P-33-007662

Trinomial: Name: Other IDs: Cross-refs:

### **Attributes**

Resource type: Building

Age: Historic

Information base: Survey

Attribute codes: HP02 (Single family property)

Disclosure:

Collections: Unknown

Accession no(s): Facility:

### **General notes**

## Recording events

Date Recorder(s) Affiliation Notes

1/1/1982 B. Harmon Riverside County Historical

Comm.

## **Associated reports**

## **Location information**

County: Riverside USGS quad(s): PERRIS

Address: PLSS: UTMs:

## Management status

### Database record metadata

Date User
Entered: 3/28/2007 jay
Last modified: 4/29/2021 eicadmin

IC actions: Date User Action taken

4/5/2011 Ramon Entered and updated record information

3/28/2007 jay Added records from hard-copy list provided by EIC.

Record status:

Page 61 of 127 EIC 4/29/2021 10:30:52 AM

## Identifying information

Primary No.: P-33-007663

Trinomial: Name: Other IDs: Cross-refs:

### **Attributes**

Resource type: Building

Age: Historic

Information base: Survey

Attribute codes: HP06 (1-3 story commercial building)

Disclosure: Not for publication

Collections: Unknown

Accession no(s): Facility:

### **General notes**

## Recording events

Date Recorder(s) Affiliation Notes

1/1/1982 K. Hedges Riverside County Historical

Comm.

## **Associated reports**

### **Location information**

County: Riverside USGS quad(s): PERRIS

Address: PLSS: UTMs:

## Management status

### Database record metadata

Date User
Entered: 3/28/2007 jay
Last modified: 4/29/2021 eicadmin

IC actions: Date User Action taken

3/28/2007 jay Added records from hard-copy list provided by EIC.

4/5/2011 Ramon Entered and updated record information

Record status:

Page 62 of 127 EIC 4/29/2021 10:30:52 AM

## Identifying information

Primary No.: P-33-007664

Trinomial: Name:

Other IDs: Type Name

Other 602 S. C St.

Cross-refs:

### **Attributes**

Resource type: Building Age: Historic

Information base: Survey

Attribute codes: HP02 (Single family property)

Disclosure: Not for publication

Collections: Unknown

Accession no(s): Facility:

### **General notes**

# **Recording events**

Date Recorder(s) Affiliation Notes

1/1/1982 B. Harmon Riverside County Historical

Comm.

2/13/2003 Carrie Chasteen Myra L. Frank & Associates

## **Associated reports**

## **Location information**

County: Riverside

USGS quad(s): PERRIS

Address: Address City Assessor's parcel no. Zip code 602 S. C St. Perris 313-124-025 92570

PLSS: UTMs:

### Management status

### Database record metadata

Date User
Entered: 3/28/2007 jay
Last modified: 5/2/2019 studenteic

IC actions: Date User Action taken

4/5/2011 Ramon Entered and updated record information

3/28/2007 jay Added records from hard-copy list provided by EIC.

5/2/2019 studenteic Update entered by Kimberly Lai

Record status:

Page 63 of 127 EIC 4/29/2021 10:30:52 AM

## Identifying information

Primary No.: P-33-007665

Trinomial: Name: Other IDs: Cross-refs:

### **Attributes**

Resource type: Building

Age: Historic

Information base: Survey

Attribute codes: HP09 (Public utility building); HP10 (Theater)

Disclosure: Not for publication

Collections: Unknown

Accession no(s): Facility:

### **General notes**

## **Recording events**

Date Recorder(s) Affiliation Notes

1/1/1982 B. Harmon Riverside County Historical

Comm.

## **Associated reports**

### **Location information**

County: Riverside USGS quad(s): PERRIS

Address: PLSS: UTMs:

## Management status

### Database record metadata

Date User
Entered: 3/28/2007 jay
Last modified: 4/29/2021 eicadmin

IC actions: Date User Action taken

4/5/2011 Ramon Entered and updated record information

3/28/2007 jay Added records from hard-copy list provided by EIC.

Record status:

Page 64 of 127 EIC 4/29/2021 10:30:52 AM

Identifying information

Primary No.: P-33-007666

Trinomial: Name:

Other IDs: Type Name

Other Globe Grain & Milling Co.

Cross-refs:

**Attributes** 

Resource type: Building Age: Historic

Information base: Survey

Attribute codes: HP06 (1-3 story commercial building)

Disclosure: Not for publication

Collections: Unknown

Accession no(s): Facility:

**General notes** 

**Recording events** 

Date Recorder(s) Affiliation Notes

1/1/1982 B. Harmon Riverside County Historical

Comm.

2/13/2003 Carrie Chasteen Myra L. Frank & Associates

**Associated reports** 

Report No. Year Title Affiliation

RI-10652 2003 San Jacinto Branch Line Riverside County, Myra L. Frank & Associates, Inc

California Determination of Eligibility and

Effects Report

**Location information** 

County: Riverside USGS quad(s): PERRIS

Address: Address City Assessor's parcel no. Zip code

318 S. D St. Perris 313-111-001 92570

PLSS: UTMs:

Management status

Database record metadata

Date User
Entered: 3/28/2007 jay
Last modified: 5/2/2019 studenteic

IC actions: Date User Action taken

4/5/2011 Ramon Entered and updated record information

3/28/2007 jay Added records from hard-copy list provided by EIC.

5/2/2019 studenteic Update entered by Kimberly Lai

Record status:

Page 65 of 127 EIC 4/29/2021 10:30:52 AM

## Identifying information

Primary No.: P-33-007667

Trinomial: Name: Other IDs: Cross-refs:

### **Attributes**

Resource type: Building, Structure

Age: Historic Information base: Survey

Attribute codes: HP06 (1-3 story commercial building)

Disclosure: Not for publication

Collections: Unknown

Accession no(s): Facility:

### **General notes**

## **Recording events**

Date Recorder(s) Affiliation Notes

1/1/1982 B. Harmon Riverside County Historical

Comm.

1/1/1982 R. Hatheway Hatheway & Associates

## **Associated reports**

Report No. Year Title Affiliation

RI-02324 1987 HISTORIC PROPERTY SURVEY REPORT, SCIENTIFIC RESOURCE SURVEYES, INC.,

HIGHWAY 74 (FOURTH STREET) HUNTINGTON BEACH, CA WIDENING, CITY OF PERRIS, CALIFORNIA

### Location information

County: Riverside

USGS quad(s): PERRIS
Address:

PLSS: UTMs:

### Management status

# Database record metadata

Date User

Entered: 3/28/2007 jay
Last modified: 4/29/2021 eicadmin

IC actions: Date User Action taken

4/5/2011 Ramon Entered and updated record information

3/28/2007 jay Added records from hard-copy list provided by EIC.

Record status:

Page 66 of 127 EIC 4/29/2021 10:30:52 AM

### Identifying information

Primary No.: P-33-007668

Trinomial: Name: Other IDs: Cross-refs:

#### **Attributes**

Resource type: Building

Age: Historic

Information base: Survey

Attribute codes: HP05 (Hotel/motel); HP06 (1-3 story commercial building)

Disclosure: Not for publication

Collections: Unknown

Accession no(s): Facility:

#### **General notes**

### Recording events

Date Recorder(s) Affiliation Notes

1/1/1982 B. Harmon Riverside County Historical

Comm.

### **Associated reports**

#### **Location information**

County: Riverside USGS quad(s): PERRIS

Address: PLSS: UTMs:

### Management status

#### Database record metadata

Date User
Entered: 3/28/2007 jay
Last modified: 4/29/2021 eicadmin

IC actions: Date User Action taken

3/28/2007 jay Added records from hard-copy list provided by EIC.

4/5/2011 Ramon Entered and updated record information

Record status:

Page 67 of 127 EIC 4/29/2021 10:30:53 AM

### Identifying information

Primary No.: P-33-007669

Trinomial:

Name: Hook's Grain Yard

Other IDs: Type Name

Resource Name Hook's Grain Yard

Cross-refs:

#### **Attributes**

Resource type: Building Age: Historic

Information base: Survey

Attribute codes: HP06 (1-3 story commercial building)

Disclosure: Not for publication

Collections: Unknown

Accession no(s): Facility:

# General notes

# **Recording events**

Date Recorder(s) Affiliation Notes

1/1/1982 B. Harmon Riverside County Historical

Comm.

# **Associated reports**

#### Location information

County: Riverside

USGS quad(s): PERRIS

Address: Address City Assessor's parcel no. Zip code

832 S. D St. Perris 92370

PLSS: UTMs:

### Management status

# Database record metadata

Date User
Entered: 3/28/2007 jay
Last modified: 4/29/2021 eicadmin

IC actions: Date User Action taken

3/28/2007 jay Added records from hard-copy list provided by EIC.

4/5/2011 Ramon Entered and updated record information

Record status:

Page 68 of 127 EIC 4/29/2021 10:30:53 AM

### Identifying information

Primary No.: P-33-007670

Trinomial: Name: Other IDs: Cross-refs:

#### **Attributes**

Resource type: Building

Age: Historic

Information base: Survey

Attribute codes: HP02 (Single family property); HP33 (Farm/ranch)

Disclosure: Not for publication

Collections: Unknown

Accession no(s): Facility:

## General notes

### Recording events

Date Recorder(s) Affiliation Notes

1/1/1982 B. Harmon Riverside County Historical

Comm.

### **Associated reports**

### **Location information**

County: Riverside USGS quad(s): PERRIS

Address: PLSS: UTMs:

### Management status

### Database record metadata

Date User
Entered: 3/28/2007 jay
Last modified: 4/29/2021 eicadmin

IC actions: Date User Action taken

4/5/2011 Ramon Entered and updated record information

3/28/2007 jay Added records from hard-copy list provided by EIC.

Record status:

Page 69 of 127 EIC 4/29/2021 10:30:53 AM

### Identifying information

Primary No.: P-33-007672

Trinomial: Name: Other IDs: Cross-refs:

#### **Attributes**

Resource type: Building

Age: Historic

Information base: Survey

Attribute codes: HP02 (Single family property)

Disclosure: Not for publication

Collections: Unknown

Accession no(s): Facility:

#### **General notes**

### Recording events

Date Recorder(s) Affiliation Notes

1/1/1982 B. Harmon Riverside County Historical

Comm.

### **Associated reports**

#### **Location information**

County: Riverside USGS quad(s): PERRIS

Address: PLSS: UTMs:

### Management status

#### Database record metadata

Date User
Entered: 3/28/2007 jay
Last modified: 4/29/2021 eicadmin

IC actions: Date User Action taken

3/28/2007 jay Added records from hard-copy list provided by EIC.

4/5/2011 Ramon Entered and updated record information

Record status:

Page 70 of 127 EIC 4/29/2021 10:30:53 AM

Identifying information

Primary No.: P-33-009776 Trinomial: CA-RIV-005667H

Name:

Other IDs: Type Name

Other AT & SF/ BNSF Railroad

Cross-refs:

**Attributes** 

Resource type: Structure, Other

Age: Historic
Information base: Survey
Attribute codes: HP39 (Other)
Disclosure: Unrestricted

Collections: No Accession no(s): NA Facility: NA

**General notes** 

**Recording events** 

Date Recorder(s) Affiliation Notes

2/13/2003 Carrie Chasteen Myra L. Frank & Associates

**Associated reports** 

Report No. Year Title Affiliation

RI-04404 2000 FINAL CULTURAL RESOURCES INVENTORY JONES AND STOKES ASSOCIATES, INC.

REPORT FOR THE WILLIAMS

COMMUNICATIONS, INC., FIBER OPTIC CABLE SYSTEM INSTALLATION PROJECT, RIVERSIDE TO SAN DIEGO, CALIFORNIA

VOL I-IV.

RI-10652 2003 San Jacinto Branch Line Riverside County, Myra L. Frank & Associates, Inc

California Determination of Eligibility and

Effects Report

Location information

County: Riverside USGS quad(s): PERRIS

Address: Address City Assessor's parcel no. Zip code

NA NA NA NA

PLSS: UTMs:

Management status

Database record metadata

Date User
Entered: 3/28/2007 jay
Last modified: 6/4/2019 aruadmin

IC actions: Date User Action taken

3/28/2007 jay Added records from hard-copy list provided by EIC.

8/8/2013 rachel TLR-Entered quad

5/23/2019 studenteic Entered update by Sabrina Fajardo

Record status:

Page 71 of 127 EIC 4/29/2021 10:30:53 AM

### Identifying information

Primary No.: P-33-013494

Trinomial: Name: Other IDs: Cross-refs:

#### **Attributes**

Resource type: Building

Age: Historic

Information base: Survey

Attribute codes: HP02 (Single family property)

Disclosure: Unrestricted

Collections: No Accession no(s): Facility:

#### **General notes**

### Recording events

Date Recorder(s) Affiliation Notes

2/25/1987 Roger Hatheway Organization Hatheway & Assoc.

### **Associated reports**

Report No. Year Title Affiliation

RI-02324 1987 HISTORIC PROPERTY SURVEY REPORT, SCIENTIFIC RESOURCE SURVEYES, INC.,

HIGHWAY 74 (FOURTH STREET) HUNTINGTON BEACH, CA WIDENING, CITY OF PERRIS, CALIFORNIA

#### Location information

County: Riverside USGS quad(s): PERRIS

Address: PLSS: UTMs:

# Management status

#### Database record metadata

Date User
Entered: 3/28/2007 jay
Last modified: 4/29/2021 eicadmin

IC actions: Date User Action taken

3/28/2007 jay Added records from hard-copy list provided by EIC.

8/20/2013 gaby sh-entered location

Record status:

Page 72 of 127 EIC 4/29/2021 10:30:53 AM

Identifying information

Primary No.: P-33-013495

Trinomial: Name:

Other IDs: Type Name

> Other ACS-FZ-1

Cross-refs:

**Attributes** 

Resource type: Building, Site

Age: Historic Information base: Other

Attribute codes: AH02 (Foundations/structure pads); AH04 (Privies/dumps/trash scatters); HP02 (Single family property); HP29

(Landscape architecture)

Disclosure: Not for publication

Collections: Yes Accession no(s):

Facility:

**General notes** 

Recording events

Date Recorder(s) Affiliation Notes

1/25/2007 J.S. and I.C. Alexandrowicz Archaeological Consulting

Services, ACS,

**Associated reports** 

Report No. Year Title Affiliation

HISTORIC PROPERTY SURVEY REPORT, RI-02324 SCIENTIFIC RESOURCE SURVEYES, INC., 1987

**HIGHWAY 74 (FOURTH STREET)** HUNTINGTON BEACH, CA

WIDENING, CÎTY OF PERRIS, CÁLIFORNIA

Location information

County: Riverside USGS quad(s): PERRIS

> Address: Address City Assessor's parcel no. Zip code

92370 345 East Fourth Street Perris

PLSS: T4S R3W E1/2 of SW1/4 of Sec. 32 SBBM

UTMs:

Management status

Database record metadata

Date User Entered: 3/28/2007 jay Last modified: 3/24/2015 studenteic

IC actions: Date User Action taken

> 3/28/2007 jay Added records from hard-copy list provided by EIC.

8/20/2013 sh-entered location gaby

Record status:

Page 73 of 127 EIC 4/29/2021 10:30:53 AM

### Identifying information

Primary No.: P-33-013500

Trinomial: Name: Other IDs: Cross-refs:

#### **Attributes**

Resource type: Building

Age: Historic

Information base: Survey

Attribute codes: HP02 (Single family property)

Disclosure: Restricted
Collections: No
Accession no(s):

Facility:

#### **General notes**

### **Recording events**

Date Recorder(s) Affiliation Notes

2/25/1987 Roger Hatheway Organization Hatheway & Assoc.

**Associated reports** 

Report No. Year Title Affiliation

RI-02324 1987 HISTORIC PROPERTY SURVEY REPORT, SCIENTIFIC RESOURCE SURVEYES, INC.,

HIGHWAY 74 (FOURTH STREET) HUNTINGTON BEACH, CA

WIDENING, CÎTY OF PERRIS, CÁLIFORNIA

#### Location information

County: Riverside USGS quad(s): PERRIS

Address: Address City Assessor's parcel no. Zip code

378 W. Fourth Perris 92370

PLSS: UTMs:

# Management status

#### Database record metadata

Date User
Entered: 3/28/2007 jay
Last modified: 1/14/2020 aruadmin

IC actions: Date User Action taken

3/28/2007 jay Added records from hard-copy list provided by EIC.

8/20/2013 gaby sh-entered location

Record status:

Page 74 of 127 EIC 4/29/2021 10:30:53 AM

### Identifying information

Primary No.: P-33-014773

Trinomial: CA-RIV-007863

Name: Other IDs: Cross-refs:

#### **Attributes**

Resource type: Site

Age: Historic Information base: Survey

Attribute codes: AH05 (Wells/cisterns); AH06 (Water conveyance system)

Disclosure: Not for publication

Collections: No Accession no(s): Facility:

#### **General notes**

### Recording events

Date Recorder(s) Affiliation Notes

1/1/2004 Cotterman, Cary D. ECORP Consulting, Inc.

# **Associated reports**

Report No. Year Title Affiliation

RI-05361 2004 CULTURAL RESOURCES SURVEY REPORT ECORP CONSULTING, INC.

FOR THE PERRIS 50 PROJECT RIVERSIDE

COUNTY, CALIFORNIA

# Location information

County: Riverside USGS quad(s): PERRIS

Address: PLSS: UTMs:

# Management status

#### Database record metadata

Date User
Entered: 3/28/2007 jay
Last modified: 4/29/2021 eicadmin

IC actions: Date User Action taken

3/28/2007 jay Added records from hard-copy list provided by EIC.

1/9/2008 Emma Record entered into database

Record status:

Page 75 of 127 EIC 4/29/2021 10:30:53 AM

### Identifying information

Primary No.: P-33-014774 Trinomial: CA-RIV-007864

Name: Other IDs: Cross-refs:

#### **Attributes**

Resource type: Site

Age: Historic Information base: Survey

Attribute codes: AH02 (Foundations/structure pads)

Disclosure: Not for publication

Collections: No Accession no(s): Facility:

#### **General notes**

### Recording events

Date Recorder(s) Affiliation Notes

1/1/2004 Cotterman, Cary D. ECORP Consulting, Inc.

# **Associated reports**

Report No. Year Title Affiliation

RI-05361 2004 CULTURAL RESOURCES SURVEY REPORT ECORP CONSULTING, INC.

FOR THE PERRIS 50 PROJECT RIVERSIDE

COUNTY, CALIFORNIA

# Location information

County: Riverside USGS quad(s): PERRIS

Address: PLSS: UTMs:

# Management status

#### Database record metadata

Date User
Entered: 3/28/2007 jay
Last modified: 4/29/2021 eicadmin

IC actions: Date User Action taken

3/28/2007 jay Added records from hard-copy list provided by EIC.

1/9/2008 Emma Record entered into database

Record status:

Page 76 of 127 EIC 4/29/2021 10:30:53 AM

### Identifying information

Primary No.: P-33-014775

Trinomial: Name: Other IDs: Cross-refs:

#### **Attributes**

Resource type: Building

Age: Historic Information base: Survey

Attribute codes: HP02 (Single family property)

Disclosure: Not for publication

Collections: No Accession no(s): Facility:

#### **General notes**

### Recording events

Date Recorder(s) Affiliation Notes

1/1/2004 Cotterman, Cary D. ECORP Consulting, Inc.

# **Associated reports**

Report No. Year Title Affiliation

RI-05361 2004 CULTURAL RESOURCES SURVEY REPORT ECORP CONSULTING, INC.

FOR THE PERRIS 50 PROJECT RIVERSIDE

COUNTY, CALIFORNIA

# Location information

County: Riverside USGS quad(s): PERRIS

Address: PLSS: UTMs:

# Management status

#### Database record metadata

Date User
Entered: 3/28/2007 jay
Last modified: 4/29/2021 eicadmin

IC actions: Date User Action taken

3/28/2007 jay Added records from hard-copy list provided by EIC.

1/9/2008 Emma Record entered into database

Record status:

Page 77 of 127 EIC 4/29/2021 10:30:53 AM

### Identifying information

Primary No.: P-33-015115

Trinomial: Name: Other IDs: Cross-refs:

#### **Attributes**

Resource type: Other

Age: Historic Information base: Survey

Attribute codes: AH06 (Water conveyance system)

Disclosure: Not for publication

Collections: No Accession no(s): Facility:

#### **General notes**

### **Recording events**

### **Associated reports**

Report No. Year Title Affiliation

RI-06745 2006 CULTURAL RESOURCES ASSESSMENT: LSA ASSOCIATES, INC.

CITRUS ESTATES, CITY OF PERRIS, RIVERSIDE COUNTY, CALIFORNIA

RI-06957 2006 Cultural Resources Inventory of, 5.6 Acres: Chambers Group, Inc.

APNs 311-180-18, 25, 46, and 47, Perris,

Riverside County, California.

#### Location information

County: Riverside USGS quad(s): PERRIS

Address:
PLSS:
UTMs:

### Management status

#### Database record metadata

Date User
Entered: 3/28/2007 jay
Last modified: 4/29/2021 eicadmin

IC actions: Date User Action taken

3/28/2007 jay Added records from hard-copy list provided by EIC.

Record status:

Page 78 of 127 EIC 4/29/2021 10:30:53 AM

### Identifying information

Primary No.: P-33-015743 *Trinomial:* CA-RIV-008196

Name:

Other IDs: Type Name

National Register 6Z

Other BNSF Railroad

Other San Jacinto Valley Railway
Other Santa Fe Valley Railroad
Other CRM TECH 2225-1H

Other Burlington Northern Santa Fe Railroad

Other 3CS Other SJ-32

Other CRM TECH 2917-1
Other CRM TECH 3084
Other SRI-3145

Cross-refs:

### **Attributes**

Resource type: Site

Age: Historic

Information base: Survey

Attribute codes: AH07 (Roads/trails/railroad grades)

Disclosure: Not for publication

Collections: No Accession no(s): n/a

Facility: n/a

### **General notes**

### Recording events

Date	Recorder(s)	Affiliation	Notes
5/2/2005	P.Easter. And P. Beedle	Applied EarthWorks, Inc.	none
3/29/2006	Peggy Beedle	Applied EarthWorks, Inc.	none
12/26/2007	Craft, Andrea	Jones and Stokes	none
1/11/2007	Theordore Cooley	Jones & Stokes	none
7/18/2008	Daniel Ballester	CRM TECH	none
2/18/2009	M.C. Hamilton, J. George	Applied EarthWorks, Inc.	none
4/30/2010	S. Justus and A. Giacinto	ASM Affiliates	none
4/5/2012	Stacie Wilson and Jill Gibson	AECOM	none
12/6/2012	C. Cotterman, E. Denniston	ECORP Consulting	none
4/14/2015	Daniel Ballester	CRM TECH	none
6/24/2016	Michael Hogan	CRM TECH	none
4/20/2011	Joshua Trampier	Statistical Research, Inc.	none

# **Associated reports**

Report No.	Year	Title	Affiliation
RI-07528	2008	Archaeological Survey Report for Southern California Edison Company Livermore 12 kV DSP Project, Riverside County, California (WO#6577-5345, Al#6-5350)	Jones and Stokes
RI-07833	2008	Archaeological Survey Report for Southern California Edison Company Avenger 12kV DSP Project, Riverside County, California (WO #6577-5344, Al#6-5347 and WO#6177-5355, Al#6-5348)	Jones & Stokes

Page 79 of 127 EIC 4/29/2021 10:30:53 AM

RI-08955	2015	Cultural Resources Survey Report For The Proposed Southern California Edison Valley South 115 KV Subtransmission Project, Riverside County, California	AECOM
RI-08980	2010	Final: Cultural Resources Inventory Of The Proposed DPV2 Construction Yards Riverside County California	ASM Affiliates
RI-09002	2014	Letter Report: Update to Historical/ Archaeological Resources Survey Report: Menifee Valley North Drainage Facilities Project, Cities of Menifee and Perris; Unincorporated Homeland and Romoland Areas, Riverside County, California, CRM TECH Contract No. 1104/2771	CRM TECH
RI-09021	2013	Cultural Resources Investigation Results of the Marshalling Yard Survey, Access Road Survey, and Supplemental 115kV Transmission Line Survey in Support of the Alberhill Substation, Riverside County, California	ECORP CONSULTING, INC.
RI-09364	2015	Phase I Historical/Archaeological Resources Survey Sycamore 215 Cross Dock Project City of Riverside Riverside County, California	CRM Tech
RI-10069	2015	Phase I Investigation for the Verizon Wireless Islander Tower Installation Project, Riverside, Riverside County, California	NWB Enviormental Services, LLC
RI-10160	2016	Phase I Historical/Archaeological Resource Survey Old 215 Frontage Business Park Phases II & III Parce Map No.36888, City of Riverside Riverside County, California	CRM TECH

#### Location information

County: Riverside

USGS quad(s): HEMET, PERRIS, RIVERSIDE EAST, ROMOLAND, SAN BERNARDINO SOUTH, SAN JACINTO, STEELE PEAK,

WINCHESTER

Address: Address City Assessor's parcel no. Zip code mulitple multiple n/a multiple

PLSS: T5S R2W Sec. 19 SBBM

T5S R3W NE14 of SE14 of Sec. 14 SBBM T5S R3W NW1/4 of SE1/4 of Sec. 13 SBBM

T2S R4W Sec. 7 SBBM T2S R4W Sec. 18 SBBM T2S R4W Sec. 19 SBBM

UTMs: Zone 11 497841mE 3731819mN NAD27 (Culvert #1) Zone 11 496340mE 3731152mN NAD27 (Culvert #2)

Zone 11 485815mE 3732415mN NAD83 (1/11/2007 T.C. update)

Zone 11 485551mE 3732804mN NAD83 (4/30/2010 S.J. and A.G. update)

Zone 11 483286mE 3734165mN NAD27 (J.T. 4/20/2011 update) Zone 11 488857mE 3728234mN NAD27 (4/5/2012 AECOM update)

### Management status

# Database record metadata

Date User Entered: 4/4/2007 Last modified: 10/20/2020 eicadmin

IC actions: Date User Action taken

> 4/4/2007 Added identifier from hard copy log book. jay 10/24/2007 eickw ELB, Record entered into database

2/20/2008 Emma Updates added 11/6/2008 Michelle Update assed

Page 80 of 127 EIC 4/29/2021 10:30:53 AM

4/7/2009	Andrew	Update added to database
10/2/2012	kimi	Entered update.
7/29/2013	gaby	JL-Updated into DB
2/12/2018	studenteic	Amairani Ramirez-Undate Adde

Record status:

Page 81 of 127 EIC 4/29/2021 10:30:53 AM

Identifying information

Primary No.: P-33-017284

Trinomial: Name:

Other IDs: Type Name

Other Sunset Avenue Temp 1

Cross-refs:

**Attributes** 

Resource type: Structure

Age: Historic

Information base: Survey

Attribute codes: AH02 (Foundations/structure pads)

Disclosure: Not for publication

Collections: No Accession no(s): Facility:

**General notes** 

**Recording events** 

Date Recorder(s) Affiliation Notes

1/1/2008 Brian F. Smith and Associates

**Associated reports** 

Report No. Year Title Affiliation

RI-07985 2008 A Phase I Archaeological Assessment for the Brian F. Smith and Associates

TPM 35868

**Location information** 

County: Riverside USGS quad(s): PERRIS

Address: PLSS: UTMs:

Management status

Database record metadata

Date User
Entered: 9/17/2008 Megan
Last modified: 4/29/2021 eicadmin

IC actions: Date User Action taken

9/17/2008 Megan Input Record Into Database

Record status:

Page 82 of 127 EIC 4/29/2021 10:30:53 AM

### Identifying information

Primary No.: P-33-023881

Trinomial: Name:

Other IDs: Type Name

Other NR-1

Cross-refs:

**Attributes** 

Resource type: Object

Age: Prehistoric

Information base: Survey
Attribute codes: AP16 (Other)
Disclosure: Not for publication

Collections: Unknown

Accession no(s): Facility:

**General notes** 

**Recording events** 

Date Recorder(s) Affiliation Notes

1/1/2006 K.Garcia, M.Vader, PCR Services Corporation

C.McMahon, M.Gonzales

**Associated reports** 

Report No. Year Title Affiliation

RI-10659 2015 Phase I Cultural Resources Assessment for the PCR Services Corporation

Proposed Rio Vista Project, County of

Riverside, California

Location information

County: Riverside USGS quad(s): PERRIS

Address:
PLSS:
UTMs:

Management status

Database record metadata

Date User
Entered: 2/19/2014 Jackson
Last modified: 4/29/2021 eicadmin

IC actions: Date User Action taken

2/19/2014 Jackson Entered into DB

Record status:

Page 83 of 127 EIC 4/29/2021 10:30:53 AM

### Identifying information

Primary No.: P-33-023882

Trinomial: Name:

Other IDs: Type Name

Other NR-2

Cross-refs:

**Attributes** 

Resource type: Object

Age: Prehistoric

Information base: Survey
Attribute codes: AP16 (Other)
Disclosure: Not for publication

Collections: Unknown

Accession no(s): Facility:

**General notes** 

**Recording events** 

Date Recorder(s) Affiliation Notes

1/1/2006 K.Garcia, M.Vader, PCR Services Corporation

C.McMahon, M.Gonzales

**Associated reports** 

Report No. Year Title Affiliation

RI-10659 2015 Phase I Cultural Resources Assessment for the PCR Services Corporation

Proposed Rio Vista Project, County of

Riverside, California

Location information

County: Riverside USGS quad(s): PERRIS

Address:
PLSS:
UTMs:

Management status

Database record metadata

Date User
Entered: 2/19/2014 Jackson
Last modified: 4/29/2021 eicadmin

IC actions: Date User Action taken

2/19/2014 Jackson Entered into DB

Record status:

Page 84 of 127 EIC 4/29/2021 10:30:53 AM

### Identifying information

Primary No.: P-33-023883

Trinomial: Name:

Other IDs: Type Name
Other NR-5

Cross-refs:

#### **Attributes**

Resource type: Object

Age: Prehistoric

Information base: Survey
Attribute codes: AP16 (Other)
Disclosure: Not for publication

Collections: Unknown

Accession no(s): Facility:

#### **General notes**

# **Recording events**

Date Recorder(s) Affiliation Notes

1/1/2006 K.Garcia, M.Vader, PCR Services Corporation

C.McMahon, M.Gonzalez

### **Associated reports**

Report No. Year Title Affiliation

RI-10659 2015 Phase I Cultural Resources Assessment for the PCR Services Corporation

Proposed Rio Vista Project, County of

Riverside, California

#### Location information

County: Riverside USGS quad(s): PERRIS

Address: PLSS: UTMs:

# Management status

#### Database record metadata

Date User
Entered: 2/19/2014 Jackson
Last modified: 4/29/2021 eicadmin

IC actions: Date User Action taken

2/19/2014 Jackson Entered into DB

Record status:

Page 85 of 127 EIC 4/29/2021 10:30:53 AM

### Identifying information

Primary No.: P-33-023884

Trinomial: Name:

Other IDs: Type Name
Other NR-6

Cross-refs:

**Attributes** 

Resource type: Object

Age: Prehistoric

Information base: Survey
Attribute codes: AP16 (Other)
Disclosure: Not for publication

Collections: Unknown

Accession no(s): Facility:

**General notes** 

**Recording events** 

Date Recorder(s) Affiliation Notes

1/1/2006 K.Garcia, M.Vader, PCR Services Corporation

C.McMahon, M.Gonzalez

**Associated reports** 

Report No. Year Title Affiliation

RI-10659 2015 Phase I Cultural Resources Assessment for the PCR Services Corporation

Proposed Rio Vista Project, County of

Riverside, California

Location information

County: Riverside USGS quad(s): PERRIS

Address: PLSS: UTMs:

Management status

Database record metadata

Date User
Entered: 2/19/2014 Jackson
Last modified: 4/29/2021 eicadmin

IC actions: Date User Action taken
2/19/2014 Jackson Entered into DB

Record status:

Page 86 of 127 EIC 4/29/2021 10:30:53 AM

#### Identifying information

Primary No.: P-33-023885 Trinomial: CA-RIV-011727

Name:

Other IDs: Type Name
Other NR-7

Cross-refs:

**Attributes** 

Resource type: Site

Age: Prehistoric

Information base: Survey
Attribute codes: AP16 (Other) - Ground Stone Scatter

Disclosure: Not for publication

Collections: Yes
Accession no(s): NA
Facility: NA

**General notes** 

Recording events

Date Recorder(s) Affiliation Notes

1/1/2006 K.Garcia, M.Vader, PCR Services Corporation

C.McMahon, M.Gonzalez

3/7/2014 K.Garcia, M.Vader, PCR Services Corporation

C.McMahon, M.Gonzalez

**Associated reports** 

Report No. Year Title Affiliation

RI-10659 2015 Phase I Cultural Resources Assessment for the PCR Services Corporation

Proposed Rio Vista Project, County of

Riverside, California

RI-10660 2016 Phase II Archaeological Resource Assessment PCR Services Corporation

for the Proposed Rio Vista Project, County of

Riverside, California

Location information

County: Riverside USGS quad(s): PERRIS

Address: Address City Assessor's parcel no. Zip code NA NA NA NA

PLSS: T4S R3W NW¼ of NE¼ of Sec. 27 SBBM UTMs: Zone 11 483203mE 3739896mN NAD83

Management status

Database record metadata

Date User
Entered: 2/19/2014 Jackson
Last modified: 5/30/2019 studenteic

IC actions: Date User Action taken

2/19/2014 Jackson Entered into DB 5/30/2019 studenteic Updated added - Crystal S.

Record status:

Page 87 of 127 EIC 4/29/2021 10:30:53 AM

### Identifying information

Primary No.: P-33-025152 Trinomial: CA-RIV-012374

Name:

Other IDs: Type Name
Other Site-1

Cross-refs:

**Attributes** 

Resource type: Site

Age: Prehistoric

Information base: Survey

Attribute codes: AP04 (Bedrock milling feature)

Disclosure: Not for publication

Collections: No Accession no(s): Facility:

**General notes** 

**Recording events** 

Date Recorder(s) Affiliation Notes

7/12/2016 Fatima Clark and Kyle Garcia ESA

**Associated reports** 

**Location information** 

County: Riverside

USGS quad(s): PERRIS

Address: Address City Assessor's parcel no. Zip code
N/A N/A N/A N/A

PLSS: T4S R3W NW1/4 of NE1/4 of Sec. 27 SBBM

UTMs:

Management status

Database record metadata

Date User
Entered: 7/29/2016 studenteic
Last modified: 8/4/2016 studenteic

IC actions: Date User Action taken

7/29/2016 studenteic Amairani Ramirez- put into database

Record status:

Page 88 of 127 EIC 4/29/2021 10:30:53 AM

### Identifying information

Primary No.: P-33-025153

Trinomial: CA-RIV-012375

Name:

Other IDs: Type Name
Other Site-2

Cross-refs:

#### **Attributes**

Resource type: Site

Age: Prehistoric

Information base: Survey

Attribute codes: AP04 (Bedrock milling feature)

Disclosure: Not for publication

Collections: No Accession no(s): Facility:

#### **General notes**

# **Recording events**

Date Recorder(s) Affiliation Notes

7/12/2016 Fatima Clark and Kyle Garcia ESA

### **Associated reports**

#### **Location information**

County: Riverside

USGS quad(s): PERRIS

Address: Address City Assessor's parcel no. Zip code
N/A N/A N/A N/A N/A

PLSS: T2S R3W NW1/4 of NE1/4 of Sec. 27 SBBM

UTMs:

# Management status

# Database record metadata

Date User
Entered: 7/29/2016 studenteic
Last modified: 8/4/2016 studenteic

IC actions: Date User Action taken

7/29/2016 studenteic Amairani Ramirez- Put into database

Record status:

Page 89 of 127 EIC 4/29/2021 10:30:53 AM

### Identifying information

Primary No.: P-33-025248 *Trinomial:* CA-RIV-012376

Name:

Other IDs: Type Name

Other Site-3

Cross-refs:

**Attributes** 

Resource type: Site

Age: Prehistoric

Information base: Survey

Attribute codes: AP04 (Bedrock milling feature)

Disclosure: Not for publication

Collections: No Accession no(s): Facility:

**General notes** 

**Recording events** 

Date Recorder(s) Affiliation Notes

7/12/2016 Fatima Clark and Kyle Garcia ESA

**Associated reports** 

**Location information** 

County: Riverside

USGS quad(s): PERRIS

Address: Address City Assessor's parcel no. Zip code
N/A N/A N/A N/A N/A

PLSS: T2S R3W NE1/4 of NW1/4 of Sec. 27 SBBM

UTMs:

Management status

Database record metadata

Date User
Entered: 7/29/2016 studenteic
Last modified: 8/4/2016 studenteic

IC actions: Date User Action taken

7/29/2016 studenteic Amairani Ramirez- Put into database

Record status:

Page 90 of 127 EIC 4/29/2021 10:30:53 AM

### Identifying information

Primary No.: P-33-025249 *Trinomial:* CA-RIV-012377

Name:

Other IDs: Type Name
Other Site-4

Cross-refs:

#### **Attributes**

Resource type: Site

Age: Prehistoric Information base: Survey

Attribute codes: AP04 (Bedrock milling feature)

Disclosure: Not for publication

Collections: No Accession no(s): Facility:

#### **General notes**

# **Recording events**

Date Recorder(s) Affiliation Notes

7/12/2016 Fatima Clark and Kyle Garcia ESA

### **Associated reports**

#### **Location information**

County: Riverside

USGS quad(s): PERRIS

Address: Address City Assessor's parcel no. Zip code N/A N/A N/A N/A

PLSS: T2S R3W NE1/4 of NW1/4 of Sec. 27 SBBM

UTMs:

# Management status

# Database record metadata

Date User
Entered: 7/29/2016 studenteic
Last modified: 8/4/2016 studenteic

IC actions: Date User Action taken

7/29/2016 studenteic Amairani Ramirez- Put into database

Record status:

Page 91 of 127 EIC 4/29/2021 10:30:53 AM

### Identifying information

Primary No.: P-33-026644

Trinomial: Name:

Other IDs: Type Name

Other 120 East 3rd Street

Cross-refs:

#### **Attributes**

Resource type: Building Age: Historic

Information base: Survey

Attribute codes: HP06 (1-3 story commercial building)

Disclosure: Unrestricted

Collections: No Accession no(s): Facility:

#### **General notes**

# **Recording events**

Date Recorder(s) Affiliation Notes

11/14/2014 Justin Castells EBI Consulting Justin Castells is an architectural

historian.

# **Associated reports**

#### Location information

County: Riverside USGS quad(s): PERRIS

Address: Address City Assessor's parcel no. Zip code
120 East 3rd Street Perris 313-093-023 92570

PLSS:

UTMs: Zone 10 478964mE 3738166mN NAD83 (GPS)

### Management status

# Database record metadata

Date User
Entered: 2/16/2017 studenteic
Last modified: 2/16/2017 studenteic

IC actions: Date User Action taken

2/16/2017 studenteic Entered by Michael Amorelli

Record status:

Page 92 of 127 EIC 4/29/2021 10:30:53 AM

#### Identifying information

Primary No.: P-33-026829 Trinomial: CA-RIV-012611

Name:

Other IDs: Type Name

Other St. James Church Site Temp-1

Cross-refs:

**Attributes** 

Resource type: Site

Age: Historic

Information base: Excavation, Other

Attribute codes: AH04 (Privies/dumps/trash scatters)

Disclosure: Not for publication

Collections: Yes
Accession no(s):
Facility:

#### **General notes**

ALL IDENTIFIABLE ARTIFACTS RECOVERED WERE IDENTIFIABLE TO VARIOUS FUNCTIONAL CATEGORIES

Recording events

Date Recorder(s) Affiliation Notes

6/14/2017 Jillian L. Hahnlen Brian F. Smith & Associates, Inc

10/17/2017 COURTNEY J. ACCARDY

**Associated reports** 

Report No. Year Title Affiliation

RI-10382 2018 Cultural Resources Mitigation Monitoring Brian F. Smith and Associates, Inc.

Report for the St. James Church Project

**Location information** 

County: Riverside USGS quad(s): PERRIS

Address:

PLSS: T4S R3W Sec. 27 SBBM

UTMs: Zone 11 482358mE 3739766mN NAD83

Management status

Database record metadata

Date User
Entered: 8/4/2017 studenteic
Last modified: 8/21/2018 studenteic

IC actions: Date User Action taken

8/4/2017 studenteic Sabrina Fajardo

8/21/2018 studenteic UPDATED BY KIMBERLY LAI

Record status:

Page 93 of 127 EIC 4/29/2021 10:30:53 AM

### Identifying information

Primary No.: P-33-026835

Trinomial: Name:

Other IDs: Type Name

Other Lakeview Line of the California Southern Railway

Cross-refs:

#### **Attributes**

Resource type: Structure
Age: Historic

Information base: Survey

Attribute codes: AH16 (Other) - Railroad Spur

Disclosure: Not for publication

Collections: No Accession no(s): Facility:

#### **General notes**

# **Recording events**

Date Recorder(s) Affiliation Notes

8/1/2017 Stacie Wilson HELIX Enviromental Planning

#### **Associated reports**

#### Location information

County: Riverside USGS quad(s): PERRIS

Address:

PLSS: T4S R3W Sec. 12 SBBM
T4S R3W Sec. 13 SBBM
T4S R3W Sec. 14 SBBM
T4S R3W Sec. 23 SBBM
T4S R3W Sec. 26 SBBM
T4S R3W Sec. 27 SBBM
T4S R3W Sec. 28 SBBM
T4S R3W Sec. 29 SBBM
T4S R3W Sec. 30 SBBM
T4S R3W Sec. 7 SBBM
T4S R2W Sec. 7 SBBM

UTMs:

## Management status

# Database record metadata

Date User
Entered: 8/4/2017 studenteic
Last modified: 7/16/2019 studenteic

IC actions: Date User Action taken 8/4/2017 studenteic Sabrina Fajardo

7/16/2019 studenteic basemap shape edited by kimberly lai

Record status:

Page 94 of 127 EIC 4/29/2021 10:30:53 AM

### Identifying information

Primary No.: P-33-028559 Trinomial: CA-RIV-012867

Name:

Other IDs: Type Name

Other PHUD-S-1

Cross-refs:

#### **Attributes**

Resource type: Site

Age: Historic

Information base: Survey

Attribute codes: AH04 (Privies/dumps/trash scatters)

Disclosure: Not for publication

Collections: Yes Accession no(s): N/A

Facility: Red Tail Environmental archaeological lab

#### **General notes**

# **Recording events**

Date Recorder(s) Affiliation Notes

11/8/2018 S. Bietz and J. DiCenzo Red Tail Environmental

### **Associated reports**

#### Location information

County: Riverside USGS quad(s): PERRIS

Address: Address City Assessor's parcel no. Zip code
215 N A Street Perris N/A 92570

PLSS: T4S R3W SW¼ of SE¼ of Sec. 30 SBBM UTMs: Zone 11 478417mE 3738558mN NAD83

#### Management status

#### Database record metadata

Date User
Entered: 12/5/2018 studenteic
Last modified: 12/5/2018 studenteic

IC actions: Date User Action taken

12/5/2018 studenteic ENTERED BY KIMBERLY LAI

Record status:

Page 95 of 127 EIC 4/29/2021 10:30:53 AM

### Identifying information

Primary No.: P-33-028560 Trinomial: CA-RIV-012868

Name:

Other IDs: Type Name

Other PHUD-S-2

Cross-refs:

**Attributes** 

Resource type: Site

Age: Historic

Information base: Survey

Attribute codes: AH04 (Privies/dumps/trash scatters)

Disclosure: Not for publication

Collections: Yes Accession no(s): N/A

Facility: Red Tail Environmental archaeological lab

**General notes** 

**Recording events** 

Date Recorder(s) Affiliation Notes

11/8/2018 S. Bietz and J. DiCenzo Red Tail Environmental

**Associated reports** 

Location information

County: Riverside USGS quad(s): PERRIS

Address: Address City Assessor's parcel no. Zip code
215 N A Street Perris N/A 92570

PLSS: T4S R3W SW¼ of SE¼ of Sec. 30 SBBM UTMs: Zone 11 478436mE 3738746mN NAD83

Management status

Database record metadata

Date User
Entered: 12/5/2018 studenteic
Last modified: 12/5/2018 studenteic

IC actions: Date User Action taken

12/5/2018 studenteic entered by kimberly lai

Record status:

Page 96 of 127 EIC 4/29/2021 10:30:53 AM

### Identifying information

Primary No.: P-33-028561 Trinomial: CA-RIV-012869

Name:

Other IDs: Type Name

Other PHUD-S-3

Cross-refs:

**Attributes** 

Resource type: Site

Age: Historic

Information base: Survey

Attribute codes: AH04 (Privies/dumps/trash scatters)

Disclosure: Not for publication

Collections: Yes Accession no(s): N/A

Facility: Red Tail Environmental archaeological lab

**General notes** 

**Recording events** 

Date Recorder(s) Affiliation Notes

11/8/2018 S. Bietz and J. DiCenzo Red Tail Environmental

**Associated reports** 

Location information

County: Riverside

USGS quad(s): PERRIS

Address: Address City Assessor's parcel no. Zip code
215 N A Street Perris N/A 92570

PLSS: T4S R3W SW¼ of SE¼ of Sec. 30 SBBM UTMs: Zone 11 478333mE 3738590mN NAD83

Management status

Database record metadata

Date User
Entered: 12/5/2018 studenteic
Last modified: 12/5/2018 studenteic

IC actions: Date User Action taken

12/5/2018 studenteic entered by kimberly lai

Record status:

Page 97 of 127 EIC 4/29/2021 10:30:53 AM

### Identifying information

Primary No.: P-33-028756

Trinomial: Name:

Other IDs: Type Name

Other 214 W. 6TH St.

Cross-refs:

#### **Attributes**

Resource type: Building Age: Historic

Information base: Survey

Attribute codes: HP02 (Single family property)

Disclosure: Unrestricted

Collections: No Accession no(s): NA Facility: NA

#### **General notes**

# **Recording events**

Date Recorder(s) Affiliation Notes

2/13/2003 Carrie Chasteen Myra L. Frank & Associates

### **Associated reports**

#### **Location information**

County: Riverside

USGS quad(s): PERRIS

Address: Address City Assessor's parcel no. Zip code 214 W. 6th St. Perris 313-123-014 92570

PLSS: T4S R3W NA of NA of Sec. 31 SBBM

UTMs: Zone mE mN NAD83

#### Management status

#### Database record metadata

Date User
Entered: 4/25/2019 studenteic
Last modified: 4/25/2019 studenteic

IC actions: Date User Action taken

4/25/2019 studenteic Entered by Sabrina Fajardo

Record status:

Page 98 of 127 EIC 4/29/2021 10:30:53 AM

### Identifying information

Primary No.: P-33-028764

Trinomial: Name:

Other IDs: Type Name

Other 16 C St.

Cross-refs:

#### **Attributes**

Resource type: Building Age: Historic

Information base: Survey

Attribute codes: HP02 (Single family property)

Disclosure: Unrestricted

Collections: No Accession no(s): NA Facility: NA

#### **General notes**

# **Recording events**

Date Recorder(s) Affiliation Notes

2/13/2003 Carrie Chasteen Myra L. Frank & Associates

### **Associated reports**

#### **Location information**

County: Riverside

USGS quad(s): PERRIS

Address: Address City Assessor's parcel no. Zip code 16 C St. Perris 313-071-030 92570

PLSS: T4S R3W Sec. 31 SBBM

UTMs:

# Management status

# Database record metadata

Date User
Entered: 4/25/2019 studenteic
Last modified: 4/25/2019 studenteic

IC actions: Date User Action taken

4/25/2019 studenteic Entered by Sabrina Fajardo

Record status:

Page 99 of 127 EIC 4/29/2021 10:30:53 AM

### Identifying information

Primary No.: P-33-028765

Trinomial: Name:

Other IDs: Type Name

Other 30 C St.

Cross-refs:

#### **Attributes**

Resource type: Building Age: Historic

Information base: Survey

Attribute codes: HP02 (Single family property)

Disclosure: Unrestricted

Collections: No Accession no(s): NA Facility: NA

#### **General notes**

# **Recording events**

Date Recorder(s) Affiliation Notes

2/13/2003 Carrie Chasteen Myra L. Frank & Associates

### **Associated reports**

#### **Location information**

County: Riverside

USGS quad(s): PERRIS

Address: Address City Assessor's parcel no. Zip code 30 C St. Perris 313-071-012 92570

PLSS: UTMs:

### Management status

# Database record metadata

Date User
Entered: 4/26/2019 studenteic
Last modified: 4/26/2019 studenteic

IC actions: Date User Action taken

4/26/2019 studenteic Entered by Sabrina Fajardo

Record status:

Page 100 of 127 EIC 4/29/2021 10:30:53 AM

### Identifying information

Primary No.: P-33-028766

Trinomial: Name:

Other IDs: Type Name

Other 104 S. C St

Cross-refs:

#### **Attributes**

Resource type: Building Age: Historic

Information base: Survey

Attribute codes: HP02 (Single family property)

Disclosure: Unrestricted

Collections: No Accession no(s): Facility:

### **General notes**

# **Recording events**

Date Recorder(s) Affiliation Notes

2/13/2003 Carrie Chasteen Myra L. Frank & Associates

### **Associated reports**

#### **Location information**

County: Riverside

USGS quad(s): PERRIS

Address: Address City Assessor's parcel no. Zip code 104 S. C St Perris 313-072-011 92570

PLSS: UTMs:

### Management status

# Database record metadata

Date User
Entered: 5/1/2019 studenteic
Last modified: 10/4/2019 studenteic

IC actions: Date User Action taken

5/1/2019 studenteic record entered by Kimberly Lai

Record status:

Page 101 of 127 EIC 4/29/2021 10:30:53 AM

### Identifying information

Primary No.: P-33-028767

Trinomial: Name:

Other IDs: Type Name

Other 124 S. C St.

Cross-refs:

#### **Attributes**

Resource type: Building Age: Historic

Information base: Survey

Attribute codes: HP02 (Single family property)

Disclosure: Unrestricted

Collections: No Accession no(s): NA Facility: NA

#### **General notes**

# **Recording events**

Date Recorder(s) Affiliation Notes

2/13/2003 Carrie Chasteen Myra L. Frank & Associates

### **Associated reports**

#### **Location information**

County: Riverside

USGS quad(s): PERRIS

Address: Address City Assessor's parcel no. Zip code 124 S. C St. Perris 313-072-032 92570

PLSS: UTMs:

### Management status

# Database record metadata

Date User
Entered: 4/26/2019 studenteic
Last modified: 4/26/2019 studenteic

IC actions: Date User Action taken

4/26/2019 studenteic Entered by Sabrina Fajardo

Record status:

Page 102 of 127 EIC 4/29/2021 10:30:54 AM

#### Identifying information

Primary No.: P-33-028768

Trinomial: Name:

Other IDs: Type Name

Other 222 S C St.

Cross-refs:

#### **Attributes**

Resource type: Building Age: Historic

Information base: Survey

Attribute codes: HP02 (Single family property)

Disclosure: Unrestricted

Collections: No Accession no(s): NA Facility: NA

#### **General notes**

# **Recording events**

Date Recorder(s) Affiliation Notes

2/13/2003 Carrie Chasteen Myra L. Frank & Associates

#### **Associated reports**

#### **Location information**

County: Riverside

USGS quad(s): PERRIS

Address: Address City Assessor's parcel no. Zip code 222 S C St. Perris 313-073-013 92570

PLSS: UTMs:

#### Management status

# Database record metadata

Date User
Entered: 4/26/2019 studenteic
Last modified: 4/26/2019 studenteic

IC actions: Date User Action taken

4/26/2019 studenteic Entered by Sabrina Fajardo

Record status:

Page 103 of 127 EIC 4/29/2021 10:30:54 AM

#### Identifying information

Primary No.: P-33-028769

Trinomial: Name:

Other IDs: Type Name

Other 290 S. C St.

Cross-refs:

#### **Attributes**

Resource type: Building Age: Historic

Information base: Survey

Attribute codes: HP02 (Single family property)

Disclosure: Unrestricted

Collections: No Accession no(s): NA Facility: NA

#### **General notes**

# **Recording events**

Date Recorder(s) Affiliation Notes

2/13/2003 Carrie Chasteen Myra L. Frank & Associates

#### **Associated reports**

#### **Location information**

County: Riverside

USGS quad(s): PERRIS

Address: Address City Assessor's parcel no. Zip code 290 S. C St. Perris 313-073-017 92570

PLSS: UTMs:

#### Management status

# Database record metadata

Date User
Entered: 4/26/2019 studenteic
Last modified: 4/26/2019 studenteic

IC actions: Date User Action taken

4/26/2019 studenteic Entered by Sabrina Fajardo

Record status:

Page 104 of 127 EIC 4/29/2021 10:30:54 AM

#### Identifying information

Primary No.: P-33-028770

Trinomial: Name:

Other IDs: Type Name

Other 422 S. C St.

Cross-refs:

#### **Attributes**

Resource type: Building Age: Historic

Information base: Survey

Attribute codes: HP02 (Single family property)

Disclosure: Unrestricted

Collections: No Accession no(s): NA Facility: NA

#### **General notes**

# **Recording events**

Date Recorder(s) Affiliation Notes

2/13/2003 Carrie Chasteen Myra L. Frank & Associates

#### **Associated reports**

#### **Location information**

County: Riverside

USGS quad(s): PERRIS

Address: Address City Assessor's parcel no. Zip code 422 S. C St. Perris 313-122-028 92570

PLSS: UTMs:

#### Management status

# Database record metadata

Date User
Entered: 4/26/2019 studenteic
Last modified: 4/26/2019 studenteic

IC actions: Date User Action taken

4/26/2019 studenteic Entered by Sabrina Fajardo

Record status:

Page 105 of 127 EIC 4/29/2021 10:30:54 AM

#### Identifying information

Primary No.: P-33-028771

Trinomial: Name:

Other IDs: Type Name

Other 430 S. C St.

Cross-refs:

#### **Attributes**

Resource type: Building Age: Historic

Information base: Survey

Attribute codes: HP02 (Single family property)

Disclosure: Unrestricted

Collections: No Accession no(s): NA Facility: NA

#### **General notes**

# **Recording events**

Date Recorder(s) Affiliation Notes

2/13/2003 Carrie Chasteen Myra L. Frank & Associates

#### **Associated reports**

#### **Location information**

County: Riverside

USGS quad(s): PERRIS

Address: Address City Assessor's parcel no. Zip code 430 S. C St. Perris 313-122-017 92570

PLSS: UTMs:

#### Management status

# Database record metadata

Date User
Entered: 4/26/2019 studenteic
Last modified: 4/26/2019 studenteic

IC actions: Date User Action taken

4/26/2019 studenteic Entered by Sabrina Fajardo

Record status:

Page 106 of 127 EIC 4/29/2021 10:30:54 AM

#### Identifying information

Primary No.: P-33-028772

Trinomial: Name:

Other IDs: Type Name

Other 504 S. C St.

Cross-refs:

#### **Attributes**

Resource type: Building Age: Historic

Information base: Survey

Attribute codes: HP02 (Single family property)

Disclosure: Not for publication

Collections: No Accession no(s): Facility:

#### **General notes**

# **Recording events**

Date Recorder(s) Affiliation Notes

2/13/2003 Carrie Chasteen Myra L. Frank & Associates

#### **Associated reports**

#### **Location information**

County: Riverside

USGS quad(s): PERRIS

Address: Address City Assessor's parcel no. Zip code 504 S C St. Perris 313-123-008 92570

PLSS: UTMs:

#### Management status

# Database record metadata

Date User
Entered: 4/26/2019 studenteic
Last modified: 4/26/2019 studenteic

IC actions: Date User Action taken

4/26/2019 studenteic Entered by Sabrina Fajardo

Record status:

Page 107 of 127 EIC 4/29/2021 10:30:54 AM

#### Identifying information

Primary No.: P-33-028773

Trinomial: Name:

Other IDs: Type Name

Other 40 S D St.

Cross-refs:

#### **Attributes**

Resource type: Building Age: Historic

Information base: Survey

Attribute codes: HP03 (Multiple family property)

Disclosure: Unrestricted

Collections: No Accession no(s): NA Facility: NA

#### **General notes**

# **Recording events**

Date Recorder(s) Affiliation Notes

2/13/2003 Carrie Chasteen Myra L. Frank & Associates

#### **Associated reports**

#### **Location information**

County: Riverside

USGS quad(s): PERRIS

Address: Address City Assessor's parcel no. Zip code
40 S D St Perris 313-081-009 92507

PLSS: UTMs:

#### Management status

# Database record metadata

Date User
Entered: 4/26/2019 studenteic
Last modified: 4/26/2019 studenteic

IC actions: Date User Action taken

4/26/2019 studenteic Entered by Sabrina Fajardo

Record status:

Page 108 of 127 EIC 4/29/2021 10:30:54 AM

#### Identifying information

Primary No.: P-33-028774

Trinomial: Name:

Other IDs: Type Name

Other Home Oil Company

Cross-refs:

**Attributes** 

Resource type: Building Age: Historic

Information base: Survey

Attribute codes: HP06 (1-3 story commercial building)

Disclosure: Unrestricted

Collections: No Accession no(s): Facility:

**General notes** 

**Recording events** 

Date Recorder(s) Affiliation Notes

2/13/2003 Carrie Chasteen Myra L. Frank & Associates

**Associated reports** 

**Location information** 

County: Riverside

USGS quad(s): PERRIS

Address: Address City Assessor's parcel no. Zip code 102 S. D St. Perris 313-081-004 92570

PLSS: UTMs:

Management status

Database record metadata

Date User
Entered: 5/1/2019 studenteic
Last modified: 5/1/2019 studenteic

IC actions: Date User Action taken

5/1/2019 studenteic Record entered by Kimberly Lai

Record status:

Page 109 of 127 EIC 4/29/2021 10:30:54 AM

#### Identifying information

Primary No.: P-33-028775

Trinomial: Name:

Other IDs: Type Name

Other Perris Valley Ice & Cold Storage

Cross-refs:

#### **Attributes**

Resource type: Building Age: Historic

Information base: Survey

Attribute codes: HP06 (1-3 story commercial building)

Disclosure: Unrestricted

Collections: No Accession no(s): NA Facility: NA

#### **General notes**

# **Recording events**

Date Recorder(s) Affiliation Notes

2/13/2003 Carrie Chasteen Myra L. Frank & Associates

#### **Associated reports**

#### **Location information**

County: Riverside

USGS quad(s): PERRIS

Address: Address City Assessor's parcel no. Zip code
118 S. D St. Perris 313-081-005 92570

PLSS: UTMs:

#### Management status

# Database record metadata

Date User
Entered: 4/26/2019 studenteic
Last modified: 4/26/2019 studenteic

IC actions: Date User Action taken

4/26/2019 studenteic Entered by Sabrina Fajardo

Record status:

Page 110 of 127 EIC 4/29/2021 10:30:54 AM

#### Identifying information

Primary No.: P-33-028776

Trinomial: Name:

Other IDs: Type Name

Other George & Violet Farmer

Cross-refs:

#### **Attributes**

Resource type: Building Age: Historic

Information base: Survey

Attribute codes: HP06 (1-3 story commercial building)

Disclosure: Unrestricted

Collections: No Accession no(s): NA Facility: NA

#### **General notes**

# **Recording events**

Date Recorder(s) Affiliation Notes

2/13/2003 Carrie Chasteen Myra L. Frank & Associates

#### **Associated reports**

#### **Location information**

County: Riverside

USGS quad(s): PERRIS

Address: Address City Assessor's parcel no. Zip code 140 S.D St. Perris 313-081-007 92570

PLSS: UTMs:

#### Management status

# Database record metadata

Date User
Entered: 4/26/2019 studenteic
Last modified: 4/26/2019 studenteic

IC actions: Date User Action taken

4/26/2019 studenteic Entered by Sabrina Fajardo

Record status:

Page 111 of 127 EIC 4/29/2021 10:30:54 AM

#### Identifying information

Primary No.: P-33-028777

Trinomial: Name:

Other IDs: Type Name

Other Perris Vocational School

Cross-refs:

#### **Attributes**

Resource type: Building Age: Historic

Information base: Survey

Attribute codes: AH06 (Water conveyance system)

Disclosure: Unrestricted

Collections: No Accession no(s): NA Facility: NA

#### **General notes**

# **Recording events**

Date Recorder(s) Affiliation Notes

2/13/2003 Carrie Chasteen Myra L. Frank & Associates

#### **Associated reports**

#### **Location information**

County: Riverside

USGS quad(s): PERRIS

Address: Address City Assessor's parcel no. Zip code 234 S. D St. Perris 313-082-002 92570

PLSS: UTMs:

#### Management status

# Database record metadata

Date User
Entered: 4/26/2019 studenteic
Last modified: 4/26/2019 studenteic

IC actions: Date User Action taken
4/26/2019 studenteic Sabrina Fajardo

Record status:

Page 112 of 127 EIC 4/29/2021 10:30:54 AM

#### Identifying information

Primary No.: P-33-028778

Trinomial: Name:

Other IDs: Type Name

Other 304 D St.

Cross-refs:

#### **Attributes**

Resource type: Building Age: Historic

Information base: Survey

Attribute codes: HP06 (1-3 story commercial building)

Disclosure: Unrestricted

Collections: No Accession no(s): Facility:

#### **General notes**

# **Recording events**

Date Recorder(s) Affiliation Notes

2/13/2003 Carrie Chasteen Myra L. Frank & Associates

#### **Associated reports**

#### **Location information**

County: Riverside

USGS quad(s): PERRIS

Address: Address City Assessor's parcel no. Zip code 304 S. D St. Perris 313-082-008 92570

PLSS: UTMs:

#### Management status

# Database record metadata

Date User
Entered: 5/2/2019 studenteic
Last modified: 5/2/2019 studenteic

IC actions: Date User Action taken

5/2/2019 studenteic Record entered by Kimberly Lai

Record status:

Page 113 of 127 EIC 4/29/2021 10:30:54 AM

#### Identifying information

Primary No.: P-33-028779

Trinomial: Name:

Other IDs: Type Name

Other J & H Kirkpatrick

Cross-refs:

#### **Attributes**

Resource type: Building Age: Historic

Information base: Survey

Attribute codes: HP06 (1-3 story commercial building)

Disclosure: Unrestricted

Collections: No Accession no(s): Facility:

#### **General notes**

# **Recording events**

Date Recorder(s) Affiliation Notes

2/13/2003 Carrie Chasteen Myra L. Frank & Associates

#### **Associated reports**

#### **Location information**

County: Riverside

USGS quad(s): PERRIS

Address: Address City Assessor's parcel no. Zip code 406 S. D St Perris 313-112-002 92570

PLSS: UTMs:

#### Management status

# Database record metadata

Date User
Entered: 5/2/2019 studenteic
Last modified: 5/2/2019 studenteic

IC actions: Date User Action taken

5/2/2019 studenteic Record entered by Kimberly Lai

Record status:

Page 114 of 127 EIC 4/29/2021 10:30:54 AM

#### Identifying information

Primary No.: P-33-028780

Trinomial: Name:

Other IDs: Type Name

Other 418 S. D St.

Cross-refs:

#### **Attributes**

Resource type: Building Age: Historic

Information base: Survey

Attribute codes: HP06 (1-3 story commercial building)

Disclosure: Unrestricted

Collections: No Accession no(s): Facility:

#### **General notes**

# **Recording events**

Date Recorder(s) Affiliation Notes

2/13/2003 Carrie Chasteen Myra L. Frank & Associates

#### **Associated reports**

#### **Location information**

County: Riverside

USGS quad(s): PERRIS

Address: Address City Assessor's parcel no. Zip code
418 S. D St. Perris 313-112-005 92570

PLSS: UTMs:

#### Management status

# Database record metadata

Date User
Entered: 5/1/2019 studenteic
Last modified: 5/1/2019 studenteic

IC actions: Date User Action taken

5/1/2019 studenteic Record entered by Kimberly Lai

Record status:

Page 115 of 127 EIC 4/29/2021 10:30:54 AM

#### Identifying information

Primary No.: P-33-028788

Trinomial: Name:

Other IDs: Type Name

Other 422 S. D St

Cross-refs:

#### **Attributes**

Resource type: Building Age: Historic

Information base: Survey

Attribute codes: HP06 (1-3 story commercial building)

Disclosure: Unrestricted

Collections: No Accession no(s): Facility:

#### **General notes**

# **Recording events**

Date Recorder(s) Affiliation Notes

2/13/2003 Carrie Chasteen Myra L. Frank & Associates

#### **Associated reports**

#### **Location information**

County: Riverside

USGS quad(s): PERRIS

Address: Address City Assessor's parcel no. Zip code 422 S. D St. Perris 313-112-006 92570

PLSS: UTMs:

#### Management status

# Database record metadata

Date User
Entered: 5/1/2019 studenteic
Last modified: 5/1/2019 studenteic

IC actions: Date User Action taken

5/1/2019 studenteic Record entered by Kimberly Lai

Record status:

Page 116 of 127 EIC 4/29/2021 10:30:54 AM

#### Identifying information

Primary No.: P-33-028792

Trinomial: Name:

Other IDs: Type Name

Other Stewart Building

Cross-refs:

#### **Attributes**

Resource type: Building Age: Historic

Information base: Survey

Attribute codes: HP06 (1-3 story commercial building)

Disclosure: Not for publication

Collections: No Accession no(s): Facility:

#### **General notes**

# **Recording events**

Date Recorder(s) Affiliation Notes

2/13/2003 Carrie Chasteen Myra L. Frank & Associates

#### **Associated reports**

#### **Location information**

County: Riverside

USGS quad(s): PERRIS

Address: Address City Assessor's parcel no. Zip code 600 S. D St. Perris 313-114-004 92570

PLSS: UTMs:

#### Management status

# Database record metadata

Date User
Entered: 5/1/2019 studenteic
Last modified: 5/1/2019 studenteic

IC actions: Date User Action taken

5/1/2019 studenteic Record entered by Kimberly Lai

Record status:

Page 117 of 127 EIC 4/29/2021 10:30:54 AM

#### Identifying information

Primary No.: P-33-028793

Trinomial: Name:

Other IDs: Type Name

Other 610 S. C St.

Cross-refs:

#### **Attributes**

Resource type: Building Age: Historic

Information base: Survey

Attribute codes: HP02 (Single family property)

Disclosure: Unrestricted

Collections: No Accession no(s): Facility:

#### **General notes**

# **Recording events**

Date Recorder(s) Affiliation Notes

2/13/2003 Carrie Chasteen Myra L. Frank & Associates

#### **Associated reports**

#### **Location information**

County: Riverside

USGS quad(s): PERRIS

Address: Address City Assessor's parcel no. Zip code 610 S. C St. Perris 313-124-001 92570

PLSS:

#### Management status

# Database record metadata

UTMs:

Date User
Entered: 5/1/2019 studenteic
Last modified: 5/1/2019 studenteic

IC actions: Date User Action taken

5/1/2019 studenteic Record entered by Kimberly Lai

Record status:

Page 118 of 127 EIC 4/29/2021 10:30:54 AM

#### Identifying information

Primary No.: P-33-028794

Trinomial: Name:

Other IDs: Type Name

Other 424 S. D St.

Cross-refs:

#### **Attributes**

Resource type: Building Age: Historic

Information base: Survey

Attribute codes: HP16 (Religious building)

Disclosure: Unrestricted

Collections: No Accession no(s): Facility:

#### **General notes**

# **Recording events**

Date Recorder(s) Affiliation Notes

2/13/2003 Carrie Chasteen Myra L. Frank & Associates

#### **Associated reports**

#### **Location information**

County: Riverside

USGS quad(s): PERRIS

Address: Address City Assessor's parcel no. Zip code 424 S. D St. Perris 313-112-007 92570

PLSS: UTMs:

#### Management status

# Database record metadata

Date User
Entered: 5/1/2019 studenteic
Last modified: 5/1/2019 studenteic

IC actions: Date User Action taken

5/1/2019 studenteic Record entered by Kimberly Lai

Record status:

Page 119 of 127 EIC 4/29/2021 10:30:54 AM

#### Identifying information

Primary No.: P-33-028795

Trinomial: Name:

Other IDs: Type Name

Other 426 S. D St.

Cross-refs:

#### **Attributes**

Resource type: Building

Age: Historic

Information base: Survey

Attribute codes: HP06 (1-3 story commercial building)

Disclosure: Unrestricted

Collections: No Accession no(s): Facility:

#### **General notes**

# **Recording events**

Date Recorder(s) Affiliation Notes

2/13/2003 Carrie Chasteen Myra L. Frank & Associates

#### **Associated reports**

#### **Location information**

County: Riverside

USGS quad(s): PERRIS

Address: Address City Assessor's parcel no. Zip code 426 S. D St. Perris 313-112-008(A) 92570

PLSS: UTMs:

#### Management status

# Database record metadata

Date User
Entered: 5/1/2019 studenteic
Last modified: 5/1/2019 studenteic

IC actions: Date User Action taken

5/1/2019 studenteic Record entered by Kimberly Lai

Record status:

Page 120 of 127 EIC 4/29/2021 10:30:54 AM

#### Identifying information

Primary No.: P-33-028796

Trinomial: Name:

Other IDs: Type Name

Other Creative Printing

Cross-refs:

#### **Attributes**

Resource type: Building Age: Historic

Information base: Survey

Attribute codes: HP06 (1-3 story commercial building)

Disclosure: Unrestricted

Collections: No Accession no(s): Facility:

#### **General notes**

# **Recording events**

Date Recorder(s) Affiliation Notes

2/13/2003 Carrie Chasteen Myra L. Frank & Associates

#### **Associated reports**

#### **Location information**

County: Riverside

USGS quad(s): PERRIS

Address: Address City Assessor's parcel no. Zip code 428 S. D St. Perris 313-112-008(B) 92570

PLSS: UTMs:

#### Management status

# Database record metadata

Date User
Entered: 5/1/2019 studenteic
Last modified: 5/1/2019 studenteic

IC actions: Date User Action taken

5/1/2019 studenteic Record entered by Kimberly Lai

Record status:

Page 121 of 127 EIC 4/29/2021 10:30:54 AM

Identifying information

Primary No.: P-33-028797

Trinomial: Name:

Other IDs: Type Name

Other Free Indeed Christian Fellowship

Cross-refs:

**Attributes** 

Resource type: Building Age: Historic

Information base: Survey

Attribute codes: HP16 (Religious building)

Disclosure: Unrestricted

Collections: No Accession no(s): Facility:

**General notes** 

**Recording events** 

Date Recorder(s) Affiliation Notes

2/13/2003 Carrie Chasteen Myra L. Frank & Associates

**Associated reports** 

**Location information** 

County: Riverside

USGS quad(s): PERRIS

 Address:
 Address
 City
 Assessor's parcel no.
 Zip code

 430 S. D St.
 Perris
 313-112-008©
 92570

PLSS: UTMs:

Management status

Database record metadata

Date User
Entered: 5/1/2019 studenteic
Last modified: 5/1/2019 studenteic

IC actions: Date User Action taken

5/1/2019 studenteic Record entered by Kimberly Lai

Record status:

Page 122 of 127 EIC 4/29/2021 10:30:54 AM

#### Identifying information

Primary No.: P-33-028799

Trinomial: Name:

Other IDs: Type Name

Other 619 S. C St.

Cross-refs:

#### **Attributes**

Resource type: Building Age: Historic

Information base: Survey

Attribute codes: HP02 (Single family property)

Disclosure: Unrestricted

Collections: No Accession no(s): Facility:

#### **General notes**

# **Recording events**

Date Recorder(s) Affiliation Notes

2/13/2003 Carrie Chasteen Myra L. Frank & Associates

#### **Associated reports**

#### **Location information**

County: Riverside

USGS quad(s): PERRIS

Address: Address City Assessor's parcel no. Zip code 619 S. C St. Perris 313-114-001 92570

PLSS: UTMs:

#### Management status

# Database record metadata

Date User
Entered: 5/1/2019 studenteic
Last modified: 5/1/2019 studenteic

IC actions: Date User Action taken

5/1/2019 studenteic Record input by Kimberly Lai

Record status:

Page 123 of 127 EIC 4/29/2021 10:30:54 AM

#### Identifying information

Primary No.: P-33-028800

Trinomial: Name:

Other IDs: Type Name

Other 620 S. C St.

Cross-refs:

#### **Attributes**

Resource type: Building Age: Historic

Information base: Survey

Attribute codes: HP02 (Single family property)

Disclosure: Unrestricted

Collections: No Accession no(s): Facility:

#### **General notes**

# **Recording events**

Date Recorder(s) Affiliation Notes

2/13/2003 Carrie Chasteen Myra L. Frank & Associates

#### **Associated reports**

#### **Location information**

County: Riverside

USGS quad(s): PERRIS

Address: Address City Assessor's parcel no. Zip code 620 S. C St. Perris 313-124-012 92570

PLSS: UTMs:

#### Management status

# Database record metadata

Date User
Entered: 5/1/2019 studenteic
Last modified: 5/1/2019 studenteic

IC actions: Date User Action taken

5/1/2019 studenteic Record input by kimberly lai

Record status:

Page 124 of 127 EIC 4/29/2021 10:30:54 AM

#### Identifying information

Primary No.: P-33-028803

Trinomial: Name:

Other IDs: Type Name

Other 628 S. C St.

Cross-refs:

#### **Attributes**

Resource type: Building Age: Historic

Information base: Survey

Attribute codes: HP02 (Single family property)

Disclosure: Unrestricted

Collections: No Accession no(s): Facility:

#### **General notes**

# **Recording events**

Date Recorder(s) Affiliation Notes

2/13/2003 Carrie Chasteen Myra L. Frank & Associates

#### **Associated reports**

#### **Location information**

County: Riverside

USGS quad(s): PERRIS

Address: Address City Assessor's parcel no. Zip code 628 S. C St. Perris 313-124-026 92570

PLSS: UTMs:

#### Management status

# Database record metadata

Date User
Entered: 5/1/2019 studenteic
Last modified: 5/1/2019 studenteic

IC actions: Date User Action taken

5/1/2019 studenteic Record entered by Kimberly Lai

Record status:

Page 125 of 127 EIC 4/29/2021 10:30:54 AM

#### Identifying information

Primary No.: P-33-028813

Trinomial: Name:

Other IDs: Type Name
Other 8 C St.

Cross-refs:

#### **Attributes**

Resource type: Building Age: Historic

Information base: Survey

Attribute codes: HP02 (Single family property)

Disclosure: Unrestricted

Collections: No Accession no(s): Facility:

#### **General notes**

# **Recording events**

Date Recorder(s) Affiliation Notes

2/13/2003 Carrie Chasteen Myra L. Frank & Associates

#### **Associated reports**

#### **Location information**

County: Riverside

USGS quad(s): PERRIS

Address: Address City Assessor's parcel no. Zip code 8 C St. Perris 313-071-009 92570

PLSS: UTMs:

#### Management status

# Database record metadata

Date User
Entered: 5/2/2019 studenteic
Last modified: 5/2/2019 studenteic

IC actions: Date User Action taken

5/2/2019 studenteic Record entered by Kimberly Lai

Record status:

Page 126 of 127 EIC 4/29/2021 10:30:54 AM

#### Identifying information

Primary No.: P-33-028888

Trinomial: Name:

Other IDs: Type Name

Other RI-01

Cross-refs:

#### **Attributes**

Resource type: Other

Age: Prehistoric

Information base: Survey

Attribute codes: AP04 (Bedrock milling feature)

Disclosure: Not for publication

Collections: No Accession no(s): NA Facility: NA

#### **General notes**

# **Recording events**

Date Recorder(s) Affiliation Notes

11/28/2018 Lindsay Porras Rincon Consultants, Inc

#### **Associated reports**

#### **Location information**

County: Riverside USGS quad(s): PERRIS

Address:AddressCityAssessor's parcel no.Zip codeDunlap DrivePerrisNA92571Lemon AvenuePerrisNA92571

PLSS: T4S R3W Sec. 22 SBBM

UTMs: Zone 11 482313mE 3741345mN NAD83

#### Management status

#### Database record metadata

Date User
Entered: 6/26/2019 studenteic
Last modified: 6/26/2019 studenteic

IC actions: Date User Action taken

6/26/2019 studenteic Entered by Sabrina Fajardo

Record status:

Page 127 of 127 EIC 4/29/2021 10:30:54 AM

Primary No.	Trinomial	Other IDs	Туре	Age	Attribute codes	Recorded by	Reports
P-33-000706	CA-RIV-000706	Other - LSA - E/E -1		Historic	AH04	1993 (D. McLean, S. Schneeberger, D. Taylor, LSA)	RI-00534, RI-03834
P-33-001058	CA-RIV-001058		Site	Prehistoric	AP06	1979 (Eastvold, n/a); 1987 (Daniel F. McCarthy, ARU, UCR)	RI-00534, RI-02444, RI-03676, RI-04417
P-33-003389	CA-RIV-003389		Site	Prehistoric	AP02; AP03; AP04; AP06; AP14; AP15	1989 (Melinda C. Romano, Hatheway & McKenna, Mission Viejo, CA.); 1999 (James Workman, Volunteer- Lake Perris State Recreation Area, Los Lagos District, Perris, CA.)	RI-02444, RI-03676
P-33-003736	CA-RIV-003736	Other - H&M #9-24		Prehistoric	AP04	1989 (Melinda C. Romano, Hatheway & McKenna, Mission Viejo, CA.)	RI-02444
P-33-003737	CA-RIV-003737	Other - H&M #9-25		Prehistoric	AP04	1989 (Melina C. Romano, Hatheway & McKenna, Mission Viejo, CA.)	RI-02444
P-33-003738	CA-RIV-003738	Other - H&M # 9-26		Prehistoric	AP04	1989 (Melina C. Romano, Hatheway & McKenna, Mission Viejo, CA.)	RI-02444
P-33-003748	CA-RIV-003748	Other - H&M #9-37	Site	Prehistoric	AP04	1989 (Melinda C. Romano, Hatheway & McKenna, Mission Viejo, CA.)	RI-02444
P-33-003749	CA-RIV-003749	Other - H&M #9-38	Site	Prehistoric	AP04	1989 (Melinda C. Romano, Hatheway & McKenna, Mission Viejo, CA.)	RI-02444
P-33-003755	CA-RIV-003755	Other - H&M #9-44	Site	Historic	AH04	1989 (Melinda C. Romano, Hatheway & McKenna, Mission Viejo, CA.)	RI-02444
P-33-003975	CA-RIV-003975	Other - McKenna-FMA-1	Site	Prehistoric	AP04	1990 (J. McKenna, C. Reeves, D. Reeves, McKenna et al.)	RI-02988, RI-10659, RI-10660
P-33-003976	CA-RIV-003976	Other - McKenna-FMA-2	Site	Prehistoric	AP04	1990 (J. McKenna, C. Reeves, D. Reeves, McKenna, et al.)	RI-02988, RI-10659, RI-10660
P-33-003977	CA-RIV-003977	Other - McKenna-FMA-3	Site	Prehistoric	AP04	1990 (J. McKenna, D. Reeves, C. Reeves, McKenna et al.); 2006 (K. Garcia, M. Vader, C. McMahon, M. Gonzalez, PCR Servoces Corporation)	RI-02988, RI-10659, RI-10660

Page 1 of 9 EIC 4/29/2021 10:30:46 AM

Primary No.	Trinomial	Other IDs	Туре	Age	Attribute codes	Recorded by	Reports
P-33-003978	CA-RIV-003978	Other - McKenna-FMA-4	Site	Prehistoric	AP04	1990 (J. McKenna, D. Reeves, C. Reeves, McKenna et al.); 2006 (K. Garcia, M.Vader, C. McMahon, M. Gonzalez, PCR Services Corporations)	RI-02988, RI-10659, RI-10660
P-33-003979	CA-RIV-003979	Other - McKenna-FMA-5	Site	Prehistoric	AP04	1990 (J. McKenna, D. Reeves, C. Reeves, McKenna et al.)	RI-02988, RI-10659, RI-10660
P-33-004266	CA-RIV-004266	Other - LNV-1	Site	Prehistoric	AP02; AP04	1989 (Kenneth M. Becker, RMW Paleo Associates, Incorporated, 23352 Madero, Suite J Mission Viejo, CA 92691 (714) 770-8042); 1992 (Ronald M. Bissell, RMW Paleo Associates, Incorporated, 23352 Madero, Suite J Mission Viejo, CA 92691 (714) 770-8042)	RI-03676, RI-03677
P-33-004267	CA-RIV-004267	Other - LNV-2	Site	Prehistoric	AP04	1989 (Kenneth M. Becker, RMW Paleo Associates, Incorporated, 23352 Madero, Suite J, Mission Viejo, CA 92691 (714) 770-8042); 1992 (Ronald M. Bissel, RMW Paleo Associates, Incorporated, 23352 Madero, Suite J, Mission Viejo, CA 92691 (714) 770-8042)	RI-03676, RI-03677
P-33-004268	CA-RIV-004268	Other - LNV-3	Site	Prehistoric	AP02; AP04	1989 (Kenneth M. Becker, RMW Paleo Associates, Incorporated, 23352 Madero, Suite J Mission Viejo, CA 92691 (714) 770-8042); 1992 (Ronald M. Bissell, RMW Paleo Associates, Incorporated, 23352 Madero, Suite J Mission Viejo, CA 92691 (714) 770-8042)	RI-03676, RI-03677
P-33-004269	CA-RIV-004269	Other - LNV-4	Site	Prehistoric	AP02; AP04	1989 (Kenneth M. Becker, RMW Paleo Associates,Incorporated, 23352 Madero, Suite J, Mission Viejo, CA 92691 (714) 770-8042); 1992 (Ronald M. Bissell, RMW Paleo Associates, Incorporated, 23352 Madero, Suite J, Mission Viejo, CA 92691 (714) 770-8042)	RI-03634, RI-03676, RI-03677
P-33-004719	CA-RIV-004719	Other - Perris #1	Structure	Historic	HP44	1991 (Lisa LeCount, Chambers Group, Inc.)	

Page 2 of 9 EIC 4/29/2021 10:30:46 AM

Primary No.	Trinomial	Other IDs	Туре	Age	Attribute codes	Recorded by	Reports
P-33-005779		Other - Perris Ranger Unit Headquarters	Building	Historic	HP02	1994 (Mark V. Thornton, Historian- Consultant)	RI-10814
P-33-007587		Other - City of Perris, West 4th St. Historic District	District	Historic	AH07; HP02; HP17	1982; 2003 (Carrie Chasteen, Myra L. Frank & Associates)	RI-04404
P-33-007600		Resource Name - German ME Church	Building	Historic	HP06; HP16	1982 (D. Cross, Riverside County Historical Comm.)	
P-33-007601		Resource Name - Perris Depot; Other - Santa Fe Depot	Building	Historic	HP17	1982 (R. Knight, Riverside County Historical Comm); 1987 (R. Mason/R. Hatheway, Scietific Resource Surveys); 1994 (I. Minnich, Orange Empire Railway Museum); 2003 (Carrie Chasteen, Myra L. Frank & Associates)	RI-02324, RI-04404
P-33-007602			Site	Historic	HP02	1982 (W. Hedges, Riverside County Historical Comm.); 1987 (R. Hatheway, Hatheway & Associates)	RI-02324
P-33-007603			Building	Historic	HP02	1982 (B. Harmon, Riverside County Historical Comm.); 1987 (R. Hatheway, Hatheway & Associates)	RI-02324
P-33-007605			Building	Historic	HP02	1982 (W. Hedges, Riverside County Historical Comm.)	
P-33-007606			Building	Historic	HP02	1982 (K. Kedges, Riverside County Historical Comm.)	
P-33-007607			Building	Historic	HP02	1982 (R. Knight, Riverside County Historical Comm.)	
P-33-007608			Building	Historic	HP16	1982 (K. Hedges, Riverside County Historical Comm.)	
P-33-007609			Building	Historic	HP06	1982 (D. Cross, Riverside County Historical Comm.)	
P-33-007610			Building	Historic	HP02	1982 (B. Harmon, Riverside County Historical Comm.)	
P-33-007611			Building	Historic	HP02	1982 (B. Harmon, Riverside County Historical Comm.)	

Page 3 of 9 EIC 4/29/2021 10:30:46 AM

Primary No.	Trinomial	Other IDs	Туре	Age	Attribute codes	Recorded by	Reports
P-33-007613			Building	Historic	HP02	1982 (K. Hedges, Riverside County Historical Comm.); 1987 (R. Hatheway, Hatheway & Associates)	RI-02324
P-33-007614			Building	Historic	HP02; HP05	1982 (W. Hedges, Riverside County Historical Comm.)	
P-33-007615			Building	Historic	HP05	1982 (B. Harmon, Riverside County Historical Comm.); 1992 (V. Bautista, Smith, Peroni, & Fox)	
P-33-007616		Other - Bank of Perris	Building	Historic	HP06	1982 (B. Harmon, Riverside County Historical Comm.); 1987 (R. Mason/R. Hatheway, Scietific Resource Surveys); 2003 (Carrie Chasteen, Myra L. Frank & Associates)	RI-02324
P-33-007618			Building	Historic	HP02	1982 (B. Harmon, Riverside County Historical Comm.)	
P-33-007624			Building	Historic	HP29	1982 (B. Harmon, Riverside County Historical Comm.)	
P-33-007629			Building	Historic	HP02; HP33	1982 (B. Harmon, Riverside County Historical Comm.)	
P-33-007631			Building	Historic	HP07	1982 (B. Harmon, Riverside County Historical Comm.)	
P-33-007632			Building	Historic	HP13; HP15	1982 (B. Harmon, Riverside County Historical Comm.)	
P-33-007633			Building	Historic	HP14; HP15	1982 (B. Harmon, Riverside County Historical Comm.)	
P-33-007634			Building	Historic	HP14; HP15	1982 (B. Harmon, Riverside County Historical Comm.)	
P-33-007635			Building	Historic	HP14; HP15	1982 (B. Harmon, Riverside County Historical Comm.)	
P-33-007645		Other - 246 Lomita Dr.	Building	Historic	HP02	1982 (W. Hedges, Riverside County Historical Comm.); 2003 (Carrie Chasteen, Myra L. Frank & Associates)	RI-10652
P-33-007651			Building	Historic	HP02	1982 (W. Hedges, Riverside County Historical Comm.)	

Page 4 of 9 EIC 4/29/2021 10:30:47 AM

Primary No.	Trinomial	Other IDs	Туре	Age	Attribute codes	Recorded by	Reports
P-33-007654			Building	Historic	HP02	1982 (B. Harmon, Riverside County Historical Comm.)	
P-33-007655			Building	Historic	HP02	1982 (W. Hedges, Riverside County Historical Comm.)	
P-33-007656			Building	Historic	HP02	1982 (W. Hedges, Riverside County Historical Comm.)	
P-33-007662			Building	Historic	HP02	1982 (B. Harmon, Riverside County Historical Comm.)	
P-33-007663			Building	Historic	HP06	1982 (K. Hedges, Riverside County Historical Comm.)	
P-33-007664		Other - 602 S. C St.	Building	Historic	HP02	1982 (B. Harmon, Riverside County Historical Comm.); 2003 (Carrie Chasteen, Myra L. Frank & Associates)	
P-33-007665			Building	Historic	HP09; HP10	1982 (B. Harmon, Riverside County Historical Comm.)	
P-33-007666		Other - Globe Grain & Milling Co.	Building	Historic	HP06	1982 (B. Harmon, Riverside County Historical Comm.); 2003 (Carrie Chasteen, Myra L. Frank & Associates)	RI-10652
P-33-007667			Building, Structure	Historic	HP06	1982 (R. Hatheway, Hatheway & Associates); 1982 (B. Harmon, Riverside County Historical Comm.)	RI-02324
P-33-007668			Building	Historic	HP05; HP06	1982 (B. Harmon, Riverside County Historical Comm.)	
P-33-007669		Resource Name - Hook's Grain Yard	Building	Historic	HP06	1982 (B. Harmon, Riverside County Historical Comm.)	
P-33-007670			Building	Historic	HP02; HP33	1982 (B. Harmon, Riverside County Historical Comm.)	
P-33-007672			Building	Historic	HP02	1982 (B. Harmon, Riverside County Historical Comm.)	
P-33-009776	CA-RIV-005667H	Other - AT & SF/ BNSF Railroad	Structure, Other	Historic	HP39	2003 (Carrie Chasteen, Myra L. Frank & Associates)	RI-04404, RI-10652
P-33-013494			Building	Historic	HP02	1987 (Roger Hatheway, Organization Hatheway & Assoc.)	RI-02324

Page 5 of 9 EIC 4/29/2021 10:30:47 AM

Primary No.	Trinomial	Other IDs	Туре	Age	Attribute codes	Recorded by	Reports
P-33-013495		Other - ACS-FZ-1	Building, Site	Historic	AH02; AH04; HP02; HP29	2007 (J.S. and I.C. Alexandrowicz, Archaeological Consulting Services, ACS,)	RI-02324
P-33-013500			Building	Historic	HP02	1987 (Roger Hatheway, Organization Hatheway & Assoc.)	RI-02324
P-33-014773	CA-RIV-007863		Site	Historic	AH05; AH06	2004 (Cotterman, Cary D., ECORP Consulting, Inc.)	RI-05361
P-33-014774	CA-RIV-007864		Site	Historic	AH02	2004 (Cotterman, Cary D., ECORP Consulting, Inc.)	RI-05361
P-33-014775			Building	Historic	HP02	2004 (Cotterman, Cary D., ECORP Consulting, Inc.)	RI-05361
P-33-015115			Other	Historic	AH06		RI-06745, RI-06957
P-33-015743	CA-RIV-008196	National Register - 6Z; Other - BNSF Railroad; Other - San Jacinto Valley Railway; Other - Santa Fe Valley Railroad; Other - CRM TECH 2225-1H; Other - Burlington Northern Santa Fe Railroad; Other - 3CS; Other - SJ-32; Other - CRM TECH 2917-1; Other - CRM TECH 3084; Other - SRI-3145	Site	Historic	АН07	2005 (P.Easter. And P. Beedle, Applied EarthWorks, Inc.); 2006 (Peggy Beedle, Applied EarthWorks, Inc.); 2007 (Theordore Cooley, Jones & Stokes); 2007 (Craft, Andrea, Jones and Stokes); 2008 (Daniel Ballester, CRM TECH); 2009 (M.C. Hamilton, J. George, Applied EarthWorks, Inc.); 2010 (S. Justus and A. Giacinto, ASM Affiliates); 2011 (Joshua Trampier, Statistical Research, Inc.); 2012 (Stacie Wilson and Jill Gibson, AECOM); 2012 (C. Cotterman, E. Denniston, ECORP Consulting); 2015 (Daniel Ballester, CRM TECH); 2016 (Michael Hogan, CRM TECH)	
P-33-017284		Other - Sunset Avenue Temp 1	Structure	Historic	AH02	2008	RI-07985
P-33-023881		Other - NR-1	Object	Prehistoric	AP16	2006 (K.Garcia, M.Vader, C.McMahon, M.Gonzales, PCR Services Corporation)	RI-10659
P-33-023882		Other - NR-2	Object	Prehistoric	AP16	2006 (K.Garcia, M.Vader, C.McMahon, M.Gonzales, PCR Services Corporation)	RI-10659

Page 6 of 9 EIC 4/29/2021 10:30:48 AM

Primary No.	Trinomial	Other IDs	Туре	Age	Attribute codes	Recorded by	Reports
P-33-023883		Other - NR-5	Object	Prehistoric	AP16	2006 (K.Garcia, M.Vader, C.McMahon, M.Gonzalez, PCR Services Corporation)	RI-10659
P-33-023884		Other - NR-6	Object	Prehistoric	AP16	2006 (K.Garcia, M.Vader, C.McMahon, M.Gonzalez, PCR Services Corporation)	RI-10659
P-33-023885	CA-RIV-011727	Other - NR-7	Site	Prehistoric	AP16	2006 (K.Garcia, M.Vader, C.McMahon, M.Gonzalez, PCR Services Corporation); 2014 (K.Garcia, M.Vader, C.McMahon, M.Gonzalez, PCR Services Corporation)	RI-10659, RI-10660
P-33-025152	CA-RIV-012374	Other - Site-1	Site	Prehistoric	AP04	2016 (Fatima Clark and Kyle Garcia, ESA)	
P-33-025153	CA-RIV-012375	Other - Site-2	Site	Prehistoric	AP04	2016 (Fatima Clark and Kyle Garcia, ESA)	
P-33-025248	CA-RIV-012376	Other - Site-3	Site	Prehistoric	AP04	2016 (Fatima Clark and Kyle Garcia, ESA)	
P-33-025249	CA-RIV-012377	Other - Site-4	Site	Prehistoric	AP04	2016 (Fatima Clark and Kyle Garcia, ESA)	
P-33-026644		Other - 120 East 3rd Street	Building	Historic	HP06	2014 (Justin Castells, EBI Consulting)	
P-33-026829	CA-RIV-012611	Other - St. James Church Site Temp-1	Site	Historic	AH04	2017 (Jillian L. Hahnlen, Brian F. Smith & Associates, Inc); 2017 (COURTNEY J. ACCARDY)	RI-10382
P-33-026835		Other - Lakeview Line of the California Southern Railway	Structure	Historic	AH16	2017 (Stacie Wilson, HELIX Enviromental Planning)	
P-33-028559	CA-RIV-012867	Other - PHUD-S-1	Site	Historic	AH04	2018 (S. Bietz and J. DiCenzo, Red Tail Environmental)	
P-33-028560	CA-RIV-012868	Other - PHUD-S-2	Site	Historic	AH04	2018 (S. Bietz and J. DiCenzo, Red Tail Environmental)	
P-33-028561	CA-RIV-012869	Other - PHUD-S-3	Site	Historic	AH04	2018 (S. Bietz and J. DiCenzo, Red Tail Environmental)	
P-33-028756		Other - 214 W. 6TH St.	Building	Historic	HP02	2003 (Carrie Chasteen, Myra L. Frank & Associates)	
P-33-028764		Other - 16 C St.	Building	Historic	HP02	2003 (Carrie Chasteen, Myra L. Frank & Associates)	


Page 7 of 9 EIC 4/29/2021 10:30:48 AM

Primary No.	Trinomial	Other IDs	Туре	Age	Attribute codes	Recorded by	Reports
P-33-028765		Other - 30 C St.	Building	Historic	HP02	2003 (Carrie Chasteen, Myra L. Frank & Associates)	
P-33-028766		Other - 104 S. C St	Building	Historic	HP02	2003 (Carrie Chasteen, Myra L. Frank & Associates)	
P-33-028767		Other - 124 S. C St.	Building	Historic	HP02	2003 (Carrie Chasteen, Myra L. Frank & Associates)	
P-33-028768		Other - 222 S C St.	Building	Historic	HP02	2003 (Carrie Chasteen, Myra L. Frank & Associates)	
P-33-028769		Other - 290 S. C St.	Building	Historic	HP02	2003 (Carrie Chasteen, Myra L. Frank & Associates)	
P-33-028770		Other - 422 S. C St.	Building	Historic	HP02	2003 (Carrie Chasteen, Myra L. Frank & Associates)	
P-33-028771		Other - 430 S. C St.	Building	Historic	HP02	2003 (Carrie Chasteen, Myra L. Frank & Associates)	
P-33-028772		Other - 504 S. C St.	Building	Historic	HP02	2003 (Carrie Chasteen, Myra L. Frank & Associates)	
P-33-028773		Other - 40 S D St.	Building	Historic	HP03	2003 (Carrie Chasteen, Myra L. Frank & Associates)	
P-33-028774		Other - Home Oil Company	Building	Historic	HP06	2003 (Carrie Chasteen, Myra L. Frank & Associates)	
P-33-028775		Other - Perris Valley Ice & Cold Storage	Building	Historic	HP06	2003 (Carrie Chasteen, Myra L. Frank & Associates)	
P-33-028776		Other - George & Violet Farmer	Building	Historic	HP06	2003 (Carrie Chasteen, Myra L. Frank & Associates)	
P-33-028777		Other - Perris Vocational School	Building	Historic	AH06	2003 (Carrie Chasteen, Myra L. Frank & Associates)	
P-33-028778		Other - 304 D St.	Building	Historic	HP06	2003 (Carrie Chasteen, Myra L. Frank & Associates)	
P-33-028779		Other - J & H Kirkpatrick	Building	Historic	HP06	2003 (Carrie Chasteen, Myra L. Frank & Associates)	
P-33-028780		Other - 418 S. D St.	Building	Historic	HP06	2003 (Carrie Chasteen, Myra L. Frank & Associates)	
P-33-028788		Other - 422 S. D St	Building	Historic	HP06	2003 (Carrie Chasteen, Myra L. Frank & Associates)	
P-33-028792		Other - Stewart Building	Building	Historic	HP06	2003 (Carrie Chasteen, Myra L. Frank & Associates)	

Page 8 of 9 EIC 4/29/2021 10:30:49 AM

Primary No. Trino	omial Other IDs	Туре	Age	Attribute codes	Recorded by	Reports
P-33-028793	Other - 610 S. C	St. Building	Historic	HP02	2003 (Carrie Chasteen, Myra L. Frank & Associates)	_
P-33-028794	Other - 424 S. D	St. Building	Historic	HP16	2003 (Carrie Chasteen, Myra L. Frank & Associates)	
P-33-028795	Other - 426 S. D	St. Building	Historic	HP06	2003 (Carrie Chasteen, Myra L. Frank & Associates)	
P-33-028796	Other - Creative	Printing Building	Historic	HP06	2003 (Carrie Chasteen, Myra L. Frank & Associates)	
P-33-028797	Other - Free Ind Fellowship	eed Christian Building	Historic	HP16	2003 (Carrie Chasteen, Myra L. Frank & Associates)	
P-33-028799	Other - 619 S. C	St. Building	Historic	HP02	2003 (Carrie Chasteen, Myra L. Frank & Associates)	
P-33-028800	Other - 620 S. C	St. Building	Historic	HP02	2003 (Carrie Chasteen, Myra L. Frank & Associates)	
P-33-028803	Other - 628 S. C	St. Building	Historic	HP02	2003 (Carrie Chasteen, Myra L. Frank & Associates)	
P-33-028813	Other - 8 C St.	Building	Historic	HP02	2003 (Carrie Chasteen, Myra L. Frank & Associates)	
P-33-028888	Other - RI-01	Other	Prehistoric	AP04	2018 (Lindsay Porras, Rincon Consultants, Inc)	

Page 9 of 9 EIC 4/29/2021 10:30:49 AM





# NATIVE AMERICAN HERITAGE COMMISSION

Re: Stoneridge Intersection Improvements Project, Riverside County

March 17, 2021

Shannon Joy ECORP Consulting, Inc.

Via Email to: sjoy@ecorpconsulting.com

VICE CHAIRPERSON
Reginald Pagaling

Chumash

CHAIRPERSON

**Laura Miranda** Luiseño

SECRETARY

Merri Lopez-Keifer

Luiseño

Parliamentarian Russell Attebery Karuk

COMMISSIONER
William Mungary
Paiute/White Mountain
Apache

COMMISSIONER
Julie TumamaitStenslie
Chumash

COMMISSIONER [Vacant]

COMMISSIONER [Vacant]

COMMISSIONER [Vacant]

EXECUTIVE SECRETARY

Christina Snider

Pomo

NAHC HEADQUARTERS

1550 Harbor Boulevard Suite 100 West Sacramento, California 95691 (916) 373-3710 nahc@nahc.ca.gov NAHC.ca.gov Dear Ms. Joy:

A record search of the Native American Heritage Commission (NAHC) Sacred Lands File (SLF) was completed for the information you have submitted for the above referenced project. The results were <u>negative</u>. However, the absence of specific site information in the SLF does not indicate the absence of cultural resources in any project area. Other sources of cultural resources should also be contacted for information regarding known and recorded sites.

Attached is a list of Native American tribes who may also have knowledge of cultural resources in the project area. This list should provide a starting place in locating areas of potential adverse impact within the proposed project area. I suggest you contact all of those indicated; if they cannot supply information, they might recommend others with specific knowledge. By contacting all those listed, your organization will be better able to respond to claims of failure to consult with the appropriate tribe. If a response has not been received within two weeks of notification, the Commission requests that you follow-up with a telephone call or email to ensure that the project information has been received.

If you receive notification of change of addresses and phone numbers from tribes, please notify me. With your assistance, we can assure that our lists contain current information.

If you have any questions or need additional information, please contact me at my email address: <a href="mailto:Andrew.Green@nahc.ca.gov">Andrew.Green@nahc.ca.gov</a>.

Sincerely,

Andrew Green

Cultural Resources Analyst

Indrew Green.

**Attachment** 

#### Native American Heritage Commission Native American Contact List Riverside County 3/17/2021

# Agua Caliente Band of Cahuilla Indians

Jeff Grubbe, Chairperson 5401 Dinah Shore Drive Palm Springs, CA, 92264

Phone: (760) 699 - 6800 Fax: (760) 699-6919

# Cahuilla

Cahuilla

Cahuilla

Cahuilla

Cahuilla

### Agua Caliente Band of Cahuilla Indians

Patricia Garcia-Plotkin, Director 5401 Dinah Shore Drive

Palm Springs, CA, 92264 Phone: (760) 699 - 6907 Fax: (760) 699-6924

ACBCI-THPO@aguacaliente.net

#### Augustine Band of Cahuilla Mission Indians

Amanda Vance, Chairperson P.O. Box 846

Coachella, CA, 92236 Phone: (760) 398 - 4722 Fax: (760) 369-7161

hhaines@augustinetribe.com

#### Cabazon Band of Mission Indians

Doug Welmas, Chairperson 84-245 Indio Springs Parkway

Indio, CA, 92203

Phone: (760) 342 - 2593 Fax: (760) 347-7880

jstapp@cabazonindians-nsn.gov

#### Cahuilla Band of Indians

Daniel Salgado, Chairperson 52701 U.S. Highway 371

Anza, CA, 92539 Phone: (951) 763 - 5549 Fax: (951) 763-2808

Chairman@cahuilla.net

# Los Coyotes Band of Cahuilla and Cupeño Indians

Ray Chapparosa, Chairperson

P.O. Box 189

Cahuilla

Cahuilla

Serrano

Warner Springs, CA, 92086-0189

Phone: (760) 782 - 0711 Fax: (760) 782-0712

#### Morongo Band of Mission Indians

Denisa Torres, Cultural Resources

Manager

12700 Pumarra Road Banning, CA, 92220

Phone: (951) 849 - 8807 Fax: (951) 922-8146

dtorres@morongo-nsn.gov

#### Morongo Band of Mission Indians

Robert Martin, Chairperson 12700 Pumarra Road

12700 Pumarra Road Cahuilla Banning, CA, 92220 Serrano

Phone: (951) 849 - 8807 Fax: (951) 922-8146 dtorres@morongo-nsn.gov

#### Pala Band of Mission Indians

Shasta Gaughen, Tribal Historic

**Preservation Officer** 

PMB 50, 35008 Pala Temecula

Rd.

Pala, CA, 92059

Phone: (760) 891 - 3515 Fax: (760) 742-3189 sgaughen@palatribe.com

#### Pechanga Band of Luiseno Indians

Mark Macarro, Chairperson

P.O. Box 1477

Temecula, CA, 92593 Phone: (951) 770 - 6000

Fax: (951) 695-1778

epreston@pechanga-nsn.gov

Luiseno

Cupeno

Luiseno

This list is current only as of the date of this document. Distribution of this list does not relieve any person of statutory responsibility as defined in Section 7050.5 of the Health and Safety Code, Section 5097.94 of the Public Resource Section 5097.98 of the Public Resource Code.

This list is only applicable for contacting local Native Americans with regard to cultural resources assessment for the proposed Stoneridge Intersection Improvements Project, Riverside County.

#### **Native American Heritage Commission Native American Contact List Riverside County** 3/17/2021

#### Pechanga Band of Luiseno Indians

Paul Macarro, Cultural Resources Coordinator

P.O. Box 1477

Luiseno

Quechan

Cahuilla

Cahuilla

Temecula, CA, 92593 Phone: (951) 770 - 6306 Fax: (951) 506-9491

pmacarro@pechanga-nsn.gov

#### Quechan Tribe of the Fort Yuma Reservation

Manfred Scott, Acting Chairman Kw'ts'an Cultural Committee

P.O. Box 1899

Yuma, AZ, 85366 Phone: (928) 750 - 2516 scottmanfred@yahoo.com

#### Quechan Tribe of the Fort Yuma Reservation

Jill McCormick, Historic Preservation Officer

P.O. Box 1899 Quechan

Yuma, AZ, 85366 Phone: (760) 572 - 2423

historicpreservation@quechantrib

e.com

#### Ramona Band of Cahuilla

John Gomez, Environmental Coordinator

P. O. Box 391670

Anza, CA, 92539

Phone: (951) 763 - 4105

Fax: (951) 763-4325 igomez@ramona-nsn.gov

#### Ramona Band of Cahuilla

Joseph Hamilton, Chairperson

P.O. Box 391670 Anza, CA, 92539

Phone: (951) 763 - 4105

Fax: (951) 763-4325 admin@ramona-nsn.gov

#### Rincon Band of Luiseno Indians

Luiseno

Luiseno

Cahuilla

Cahuilla

Luiseno

Cahuilla

Luiseno

Cheryl Madrigal, Tribal Historic

Preservation Officer

One Government Center Lane

Valley Center, CA, 92082 Phone: (760) 297 - 2635

crd@rincon-nsn.gov

#### Rincon Band of Luiseno Indians

Bo Mazzetti, Chairperson

One Government Center Lane

Valley Center, CA, 92082

Phone: (760) 749 - 1051 Fax: (760) 749-5144

bomazzetti@aol.com

#### Santa Rosa Band of Cahuilla Indians

Lovina Redner, Tribal Chair

P.O. Box 391820

Anza, CA, 92539

Phone: (951) 659 - 2700

Fax: (951) 659-2228

Isaul@santarosa-nsn.gov

#### Soboba Band of Luiseno Indians

Joseph Ontiveros, Cultural

Resource Department

P.O. BOX 487

San Jacinto, CA, 92581

Phone: (951) 663 - 5279

Fax: (951) 654-4198

jontiveros@soboba-nsn.gov

#### Soboba Band of Luiseno Indians

Isaiah Vivanco, Chairperson

P. O. Box 487

San Jacinto, CA, 92581

Phone: (951) 654 - 5544

Fax: (951) 654-4198

ivivanco@soboba-nsn.gov

This list is current only as of the date of this document. Distribution of this list does not relieve any person of statutory responsibility as defined in Section 7050.5 of the Health and Safety Code, Section 5097.94 of the Public Resource Section 5097.98 of the Public Resources Code.

This list is only applicable for contacting local Native Americans with regard to cultural resources assessment for the proposed Stoneridge Intersection Improvements Project, Riverside County.

### Native American Heritage Commission Native American Contact List Riverside County 3/17/2021

Torres-Martinez Desert Cahuilla Indians


Michael Mirelez, Cultural Resource Coordinator P.O. Box 1160 Thermal, CA, 92274

Cahuilla

Phone: (760) 399 - 0022 Fax: (760) 397-8146 mmirelez@tmdci.org

This list is current only as of the date of this document. Distribution of this list does not relieve any person of statutory responsibility as defined in Section 7050.5 of the Health and Safety Code, Section 5097.94 of the Public Resource Section 5097.98 of the Public Resource Code.

This list is only applicable for contacting local Native Americans with regard to cultural resources assessment for the proposed Stoneridge Intersection Improvements Project, Riverside County.



# LEVEL OF SIGNIFICANCE CHECKLIST For Archaeological Resources

(Must be attached to report)

APN: N/A	Project No: SP239A1	EA Number:	
☐ Potentially Significant Impact	X Less than Significant     With Mitigation Incorporated	☐ Less than Significant Impact	X No Impact

(Check the level of significance that applies)

#### **Historic Resources**

Would the project:

- a) Alter or destroy a historic site? No
- b) Cause a substantial adverse change in the significance of a historical resource as defined in California Code of Regulations §15064.5? No
- c) Is the resource listed in, or determined to be eligible by the State Resources Commission, for listing in the California Register of Historical Resources (Pub. Res. Code §5024.1)? No

Findings of Fact: No Resources have been previously recorded. APEs are paved roadways.

Proposed Mitigation: None

Monitoring: No

# **Archaeological Resources**

Would the project:

- a) Alter or destroy an archaeological site? No
- b) Cause a substantial adverse change in the significance of an archaeological resource pursuant to California Code of Regulations §15064.5? No
- c) Disturb and human remains, including those interred outside of formal cemeteries? No
- d) Restrict existing religious or sacred uses within the potential impact area? No

Findings of Fact: No archaeological sites were identified within the intersections.

Proposed Mitigation: None		
Monitoring Proposed: The interse	ections have a moderate potential to contain buri	ied archaeological
resources; Prepared By: Lisa Westwood, RPA	monitoring is recommended.  Date: May 7, 20	)21
	County Use Only	
Received By:	Date:	
PD-A#	Related Case#	