### LAKELAND VILLAGE COMMUNITY PLAN

DRAFT LAND USE, ZONING AND POLICY RECOMMENDATIONS

LAKELAND VILLAGE COMMUNITY ADVISORY COUNCIL

AUGUST 23, 2017



### PROJECT TEAM

- County of Riverside, Planning Department
  - Robert Flores Project Manager
  - Phayvanh Nanthavongdouangsy Principal Planner
- Consultant Michael Baker International
  - Chip Leslie Planning Manager
  - Peter Minegar Planner





#### LAKELAND VILLAGE COMMUNITY PLANNING

- General Plan Amendment (GPA) No. 618 (Riverside County Integrated Project or "RCIP)- Approved October, 2003
- Lakeland Village and Wildomar Design Guidelines- Completed in 2005
- General Plan Amendment (GPA) No. 960- Approved December, 2015
- General Plan Amendment (GPA) No. 1156- Approved April, 2017
- General Plan Amendment (GPA) No. 1208, which includes
  - Further refined land uses within the Lakeland Village Policy Area
  - Further policy development related to Lakeland Village Policy Area
  - Includes consistency zoning analysis within Lakeland Village Policy Area

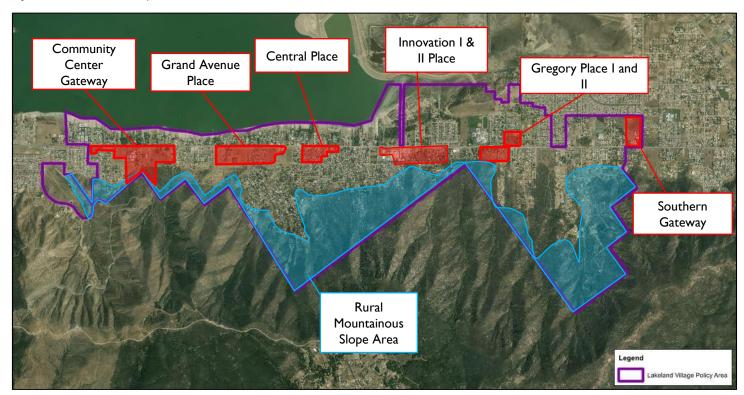
#### COMMUNITY OUTREACH

- **February 22, 2017:** CAC Presentation #1 (Project Introduction)
- March 22, 2017: Community Workshop (Community Input on Land Use and Policies)
- June 21, 2017: Community Meeting (Community Input on draft Land Use and Policy Revisions)
- August 23, 2017: CAC Presentation #2 (Presentation of Draft Land Use and Policy Revisions, as well as Zoning Consistency Analysis)

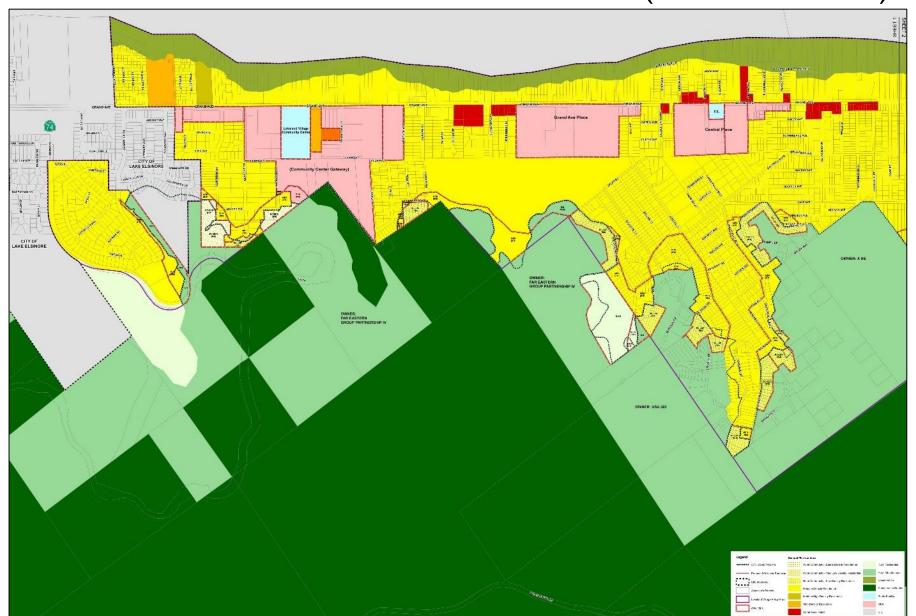


#### GENERAL PLAN LAND USE UPDATES

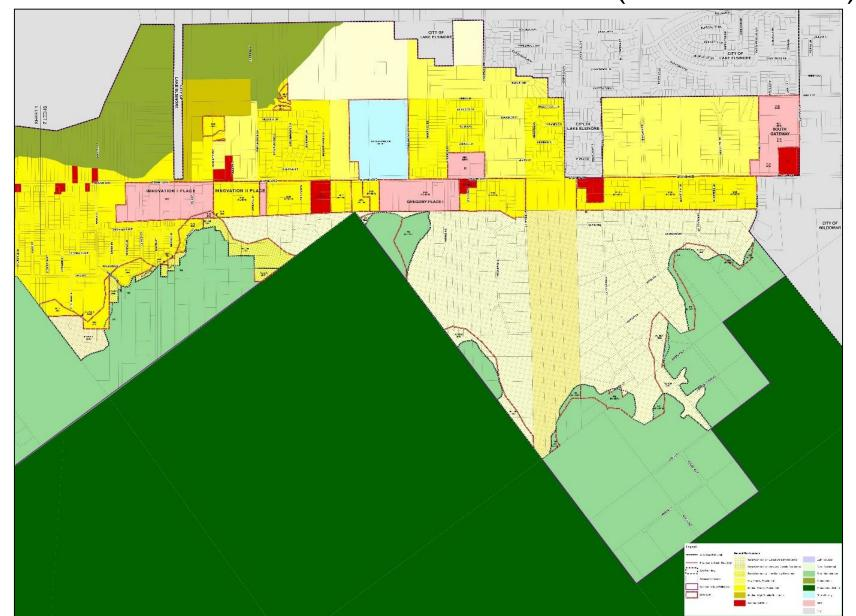
- Land Use refinements focused on certain key areas in the Lakeland Village Policy Area, including:
  - Gateways and Places
  - Rural Mountainous slope limits and adjacent land use



# GENERAL PLAN LAND USE UPDATES (NORTH AREA)

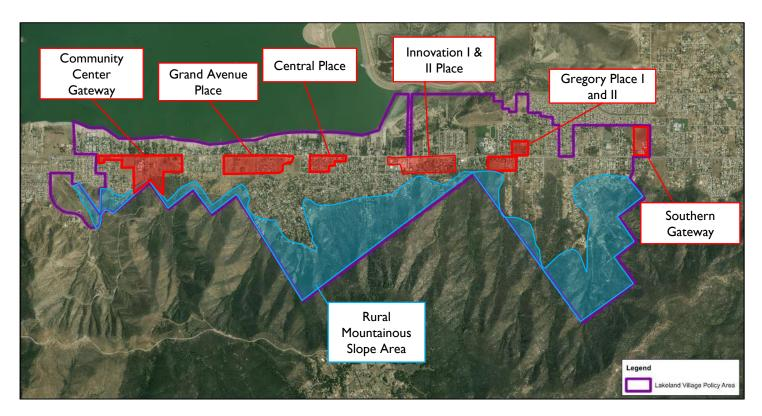


## GENERAL PLAN LAND USE UPDATES (SOUTH AREA)



#### GENERAL PLAN POLICY REVISIONS

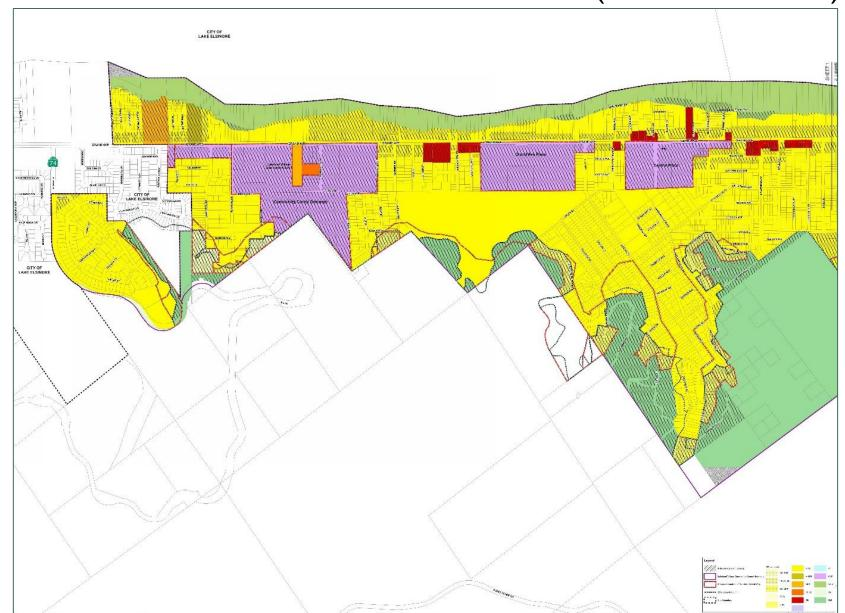
- Policies focused on the following topics:
  - Policy Area general policies
  - Gateways and Places
    - Site configuration and design
    - Circulation, connectivity and parking
    - Open space
    - Economic Vitality



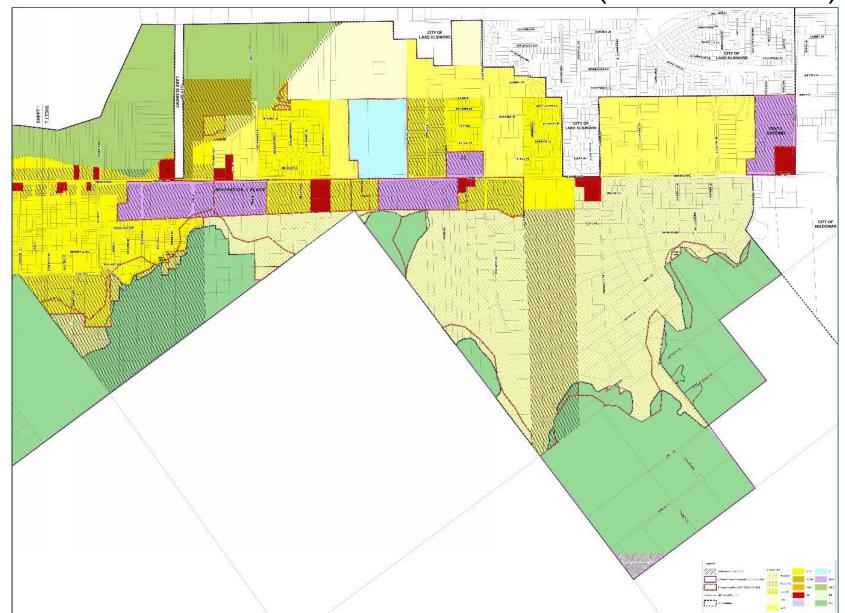
#### ZONING CONSISTENCY ANALYSIS

- Analysis of existing zoning classifications of parcels within the Policy Area for consistency to General Plan land use designations
- Key areas of consistency considerations were along Grand Avenue, mainly within Gateways and Places, and along the hillside and lake edges
- Refer to County project website to view current/proposed land use, current/proposed zoning on a parcel by parcel basis, and provide comments on the site as needed

## ZONING CONSISTENCY ANALYSIS (NORTH AREA)



# ZONING CONSISTENCY ANALYSIS (SOUTH AREA)



# PROJECT SCHEDULE

Task	Date
CAC Meeting #I- Introduce Project	February 22, 2017
Community Workshop	March 22, 2017
Land Use Revisions and Policy Updates	April-June 2017
Community Meeting	June 21, 2017
Finalize Land Use Changes and Policy Revisions	June-August 2017
CAC Meeting #2- Presentation of Proposed Land Use, Zoning and Policy Revisions	August 23, 2017
Finalize Land Uses/Zoning/Policy Revisions	September 2017
Initiate Environmental Review Process	September 2017
Planning Commission (Recommend Tentative Approval)	TBD 2018
Board of Supervisors (i.e. Tentative Approval)	TBD 2018
Final Plan Adoption	TBD 2018

### QUESTIONS, COMMENTS, CONCERNS?

Robert Flores – Project Manager

Riverside County Planning Department

4080 Lemon Street, I2th Floor

Riverside, CA 92501

(951) 955-1195

Rflores@RivCo.org

**Project Website:** 



http://planning.rctlma.org/AdvancedPlanning/LakelandVillageCommunityPlan.aspx